

DRAFT

PHASE I ENVIRONMENTAL SITE ASSESSMENT ENVIRONMENTAL ASSESSMENT AND PRELIMINARY DESIGN FOR DRAINAGE IMPROVEMENTS OF HIGHWAY 50 FROM MAYFIELD ROAD TO HEALEY ROAD TOWN OF CALEDON, ONTARIO

Report

to

R.V. Anderson Associates Limited

John Zoldy, B. Eng. Environmental E.I.T. Peter Mann, P.Eng., QP_{ESA} Review Engineer

Date: May 8, 2020 File: 28262-10



EXECUTIVE SUMMARY

Thurber Engineering Ltd. (Thurber) was retained by R.V. Anderson Associates Limited to prepare a Contamination Soil Assessment report in support of Stage I for the Schedule "B" Municipal Class Environmental Assessment study (Class EA) for proposed drainage improvements of Regional Road Highway 50 (Highway 50) between Mayfield Road and Healey Road in the Town of Caledon (Bolton), Ontario.

The "Site" consists of an approximate 2.4 kilometre (km) section of the Highway 50 right-of-way (ROW) that extends between Mayfield Road and Healey Road. A recent condition assessment of the drainage infrastructure along the Site has identified the need for rehabilitation of 17 entrance culverts (and crossings) on the east and west sides of Highway 50 within the Site limits.

The Contamination Soil Assessment was carried out through the completion of a Phase I Environmental Site Assessment (ESA) to identify evidence of actual and/or potential contamination at the Site and at adjacent properties within the Phase I Study Area which may pose implications on the management of materials generated during the proposed construction works. The Study Area for the Phase I ESA was considered to include surrounding properties within a 250 m buffer from the Site alignment.

The Phase I ESA was completed to provide preliminary information in support of the Class EA and was conducted in accordance with the general components of CSA Standard Z768-01 *Phase I Environmental Site Assessment* (April 2003, reaffirmed in 2016).

The Phase I ESA consisted of a desktop review and summary of select available historical records and a reconnaissance of the Site and Phase I Study Area from publicly accessible locations. The collected information was used to assess and evaluate past and present uses, and conditions and activities within the Phase I Study Area to identify potential sources of contamination that may impact the subsurface conditions along the Site alignment and the proposed construction works.

The findings of the Phase I ESA indicated that the Site existed as a two-lane roadway since at least 1946 (the first available aerial photograph) to approximately 1995 and 2005 when the road was widened in phases to four lanes to accommodate the development of the commercial and industrial operations within the surrounding area. The Phase I Study Area was developed to near its present configuration by 2015, with continual development of commercial and industrial facilities and transportation infrastructure to the current conditions since approximately 1960. Since at least 1985, the commercial / industrial properties have primarily included gas stations,

Client: R.V. Anderson Associates Limited

File No.: 28262-10



automotive repair and service garages, manufacturing operations, waste disposal facilities, commercial trucking facilities, retail stores and restaurants.

At the time of Site Reconnaissance, the Site was observed to comprise a four-lane roadway that was paved with asphalt within the travelled portion of the right-of-way. Gravel shoulders and vegetated roadside ditches and swales generally existed on both the east and west sides of the road. Properties adjacent to the Site were primarily observed to consist of multiple gas stations, autobody shops / car dealerships, commercial trucking terminals, retail stores and restaurants. Stormwater ponds with associated multi-use paths existed within the Phase I Study Area, as well as a CP Rail corridor which was observed near the northern portion of the Phase I Study Area. To a lesser extent, some institutional and community properties including churches, schools and education centers were observed, as well as parkland, and some residential and agricultural properties near the east limits of the Phase I Study Area.

Based on a review and evaluation of information obtained for the Phase I ESA, potential sources of contamination were identified at 75 locations on the Site alignment and within the Phase I Study Area. The historical and current contributors to potential sources of contamination at the Site generally involved the on-site presence of fill materials, typical vehicle spills within roadways and parking lots and the application of de-icing salts for the purposes of traffic and pedestrian safety.

A total of 74 potential sources of contamination were identified within the surrounding area that may have the potential for migration of contaminants onto the Site. The potential sources included gas stations; car dealerships and service garages; vehicle repair / autobody shops; vehicle storage/parking; car washes; underground and aboveground fuel storage tanks; transformers; printing and paint shops; various spills; multiple waste generators; lumber suppliers / factory / mills with potential wood preservation; chemical suppliers; testing laboratories; maintenance operations (equipment / vehicles); and the manufacturing of various products.

Forty-one of the potential sources of contamination were evaluated as a high risk for potential impact to the subsurface conditions underlying the Site.

The contaminants of potential concern generally included metals and inorganics, petroleum hydrocarbons (PHCs), benzene, toluene, ethylbenzene and xylenes (BTEX), polycyclic aromatic hydrocarbons (PAHs), volatile organic compounds (VOCs), polychlorinated biphenyls (PCBs) and organochlorine (OCs) pesticides.

Client: R.V. Anderson Associates Limited

File No.: 28262-10



A subsurface investigation involving sampling and analysis of soil and groundwater within the excavation depths for the proposed construction works would be required to confirm or refute the potential for contamination of the subsurface conditions underlying the Site.



Client: R.V. Anderson Associates Limited

File No.: 28262-10

Date: May 8, 2020

Page: iii of iii



TABLE OF CONTENTS

EXEC	UTIVE :	SUMMA	RY	1
1	INTRO	DUCTIO	DN	1
	1.1	•	of Work	
2	SITE	DESCRI	PTION	2
3			OF INFORMATION	
4	RECO		EVIEW	
	4.1		nmental & Geotechnical Reports	
	4.2		surance Plans	
	4.3	City Di	rectories	4
	4.4	EcoLo	g Environmental Risk Information Services	8
	4.5		Photographs	
	4.6	Munici	pal Land Use Plans	24
	4.7	Topogi	raphy, Hydrogeology, Geology	25
5	INTER	NIEWS.		25
6	SITE F		NAISSANCE	
	6.1	Genera	al	26
	6.2	Limitat	ions / Site Conditions	26
	6.3	Interior	Observations	26
	6.4	Exterio	or Observations	26
		6.4.1	Observations of Surrounding Properties	27
		6.4.2	Topographic, Geologic, and Hydrogeologic Conditions	30
		6.4.3	Utilities and Sewage Works	31
		6.4.4	Wells	31
		6.4.5	Stained Materials	32
		6.4.6	Stressed Vegetation	32
		6.4.7	Fill	32
		6.4.8	Watercourses, Ditches, or Standing Water	33
		6.4.9	Roads, Parking Facilities, and Rights of Way	33



	6.5	Hazardous Materials / Waste Disposal	33
	6.6	Aboveground and Underground Storage Tanks	34
	6.7	Storage Containers and Unidentified Substances	34
	6.8	Odours	35
	6.9	Potable Water Supply	. 35
	6.10	Special Attention Items	35
7	FINDII	NGS	35
8	CONC	CLUSIONS	46

STATEMENT OF LIMITATIONS AND CONDITIONS

TABLES WITHIN TEXT

Table A: Summary of Relevant City Directory Findings

Table B: Relevant Findings from EcoLog ERIS Report

Table C: Observations of Aerial Photographs

Table D: Summarized Contributors to Potential Sources of Contamination (PSC)

DRAWINGS

Drawing 28262-1 - Site Location Plan

Drawing 28262-2 - Site Plan

Drawing 28262-3 - Site and Surrounding Property Use

Drawing 28262-4 – Potential Sources of Contamination (PSC)

APPENDIX A – City Directory Report

APPENDIX B - EcoLog ERIS Report

APPENDIX C – Aerial Photographs

APPENDIX D - Site Photographs



1 INTRODUCTION

Thurber Engineering Ltd. (Thurber) was retained by R.V. Anderson Associates Limited to prepare a Contamination Soil Assessment report in support of Stage I for the Schedule "B" Municipal Class Environmental Assessment Study for proposed drainage improvements of Regional Road Highway 50 in the Town of Caledon (Bolton), Ontario.

The Site consists of an approximate 2.4 kilometre (km) section of the Highway 50 right-of-way (ROW) that extends between Mayfield Road and Healey Road. A recent condition assessment of the drainage infrastructure along the Site has identified the need for the rehabilitation of 17 entrance culverts (and crossings) on the east and west sides of Highway 50 within the Site limits.

The Contamination Soil Assessment was carried out through the completion of a Phase I Environmental Site Assessment (ESA) to identify evidence of actual and/or potential contamination at the Site and at adjacent properties within the Phase I Study Area which may pose implications on the management of materials generated during the proposed construction works.

The location and approximate limits of the Site are shown on Drawing 28262-1 and Drawing 28262-2.

The Study Area for the Phase I ESA was considered to include surrounding properties within a 250 m buffer from the Site alignment.

For discussion purposes in the report, the orientation of Highway 50 for the portion of the Site alignment is considered to be in a north to south orientation (i.e. Project North).

It is a condition of this report that Thurber's performance of its professional services is subject to the attached Statement of Limitations and Conditions.

This Report uses the International System of Units (SI Units).

1.1 Scope of Work

The Phase I ESA was conducted in accordance with the general components of CSA Standard Z768-01 *Phase I Environmental Site Assessment* (April 2003, reaffirmed in 2016). However, access to the adjoining properties was not provided and people with knowledge of the history of the adjacent sites with former or current potential sources of contamination were not available to interview. Therefore, the Phase I ESA involved the following tasks:

Client: R.V. Anderson Associates Limited Date: May 8, 2020 File No.: 28262-10 Page: 1 of 16



- Provide a general description of the Site;
- Conduct a desktop review of various historical records pertaining to the Site and surrounding properties within the Phase I Study Area, including an EcoLog database report from Environmental Risk Information Service (ERIS) to obtain an understanding of the Site, and past and present uses, conditions and activities within the Phase I Study Area:
- Conduct a "windshield-level" Site Reconnaissance to observe existing property uses and conditions at the Site and within the Phase I Study Area from publicly accessible areas;
- Review and evaluate the findings of the records review and Site Reconnaissance to identify properties within the Phase I Study Area with historical activities that may result in known or potential sources of contamination (PSC) at the Site and surrounding area; and,
- Prepare this Report documenting the activities, findings and conclusions of the Phase I ESA.

2 SITE DESCRIPTION

The approximate 2.4 km section of Highway 50 that comprises the Site extends between Mayfield Road and Healey Road in a northerly direction. The approximate project limits of the Site and the surrounding land uses are presented on Drawings 28262-2 and 28262-3.

The grade of the road alignment gently rises from the south to the north. The road surface near Mayfield Road is at approximate Elevation 226 m, and rises to approximate Elevation 238 m near the central portion of the Site. The surface of the road near Healey Road and the northern limit of the Site is at approximate Elevation 248 m. To the west of Highway 50 near the southern portion of the Site, the ground surface rises approximately 3 m from approximately Elevation 228 m to Elevation 231 m indicating a possible cut or fill placement.

At the time of the Site Reconnaissance, the Site was asphalt paved within the travelled portion of the ROW, with narrow gravel shoulders and grass, weeds and shrubs in the adjacent ditches and swales. The Phase I Study Area generally consisted of commercial and industrial use properties along the Highway 50 ROW with agricultural lands generally neighboring the commercial and industrial properties beyond the Phase I Study Area. A double track rail line operated and owned by Canadian Pacific (CP) Rail was observed to the north of the Site and the northern portion of the Phase I Study Area.

A review of the Natural Heritage Areas Map prepared by the Ministry of Natural Resources and Forestry identified that the Phase I Study Area exists within the Humber River watershed, which

 Client:
 R.V. Anderson Associates Limited
 Date: May 8, 2020

 File No.:
 28262-10
 Page: 2 of 46



is under the jurisdiction of the Toronto and Region Conservation Authority (TRCA). However, the Site and Phase I Study Area are not situated within the Oak Ridges Moraine or Green Belt, and no Areas of Natural and Scientific Interest (ANSI) were identified within the Phase I Study Area.

3 EVALUATION OF INFORMATION

The following factors were considered by Thurber during the records review and Site Reconnaissance to evaluate if an identified historical and current activity within the Phase I Study Area may be a contributor to a potential source of contamination at the Site, as well as the associated risk level for potential impact:

- Property use (i.e. agricultural/other, residential, parkland, institutional, industrial, commercial or community);
- Magnitude and nature of the activity [i.e. volume of spills, anticipated quantities of waste generation, presence of above ground storage tanks (ASTs) or underground storage tanks (USTs), quantities of polychlorinated biphenyls (PCB) storage, housekeeping practices, age of facility / operation, etc.];
- Duration of the activity (i.e. < 5 years, between 5 and 15 years, or > 20 years of operation);
- Location (i.e. hydraulically upgradient or downgradient from the Site);
- Contaminant characteristics (i.e. toxicity, mobility in the subsurface, etc.);
- Contaminant migration potential (i.e. soil stratigraphy, depth to groundwater, vapour intrusion, etc.); and,
- Exposure (i.e. anticipated receptor and distance from a potential source of contamination (PSC), transport pathways, residence time of contaminant in the subsurface, etc.).

4 RECORDS REVIEW

A records review was conducted by obtaining and reviewing the following information pertaining to the Site and surrounding properties located within the Phase I Study Area:

- Available past environmental and geotechnical reports pertaining to the Site or surrounding properties;
- Fire insurance records pertaining to the Site and surrounding properties from Opta Information Intelligence through ERIS, if any;
- City directories pertaining to the Site and selected surrounding properties from ERIS;
- An EcoLog database report from ERIS pertaining to the Site and surrounding properties
 which included searches of various federal, provincial and private source databases for
 records of potential environmental concern such as spills, former waste disposal sites,

 Client:
 R.V. Anderson Associates Limited
 Date: May 8, 2020

 File No.:
 28262-10
 Page: 3 of 46



registrations of underground/ above ground fuel storage tanks, environmental infractions and other relevant information in the Phase I Study Area;

- Aerial photographs pertaining to the Site and surrounding properties from ERIS and,
- Various topographic, geologic and hydrogeologic maps pertaining to the regional area that contains the Site.

The Phase I ESA did not include a chain-of-title search for any properties, detailed site inspections of each property, site interviews, or a Freedom of Information (FOI) request to the Ministry of Environment, Conservation, and Parks (MECP).

4.1 **Environmental & Geotechnical Reports**

No previous geotechnical or environmental reports were made available to Thurber for review. However, Thurber was involved in a limited geotechnical investigation for this project. At the time of this report, preliminary borehole information indicated that the travelled road consisted of approximately 0.2 m thick asphalt overlying road base materials of approximate 0.4 m thickness which were underlain by silty clay to clayey silt till-like soils.

4.2 Fire Insurance Plans

Fire Insurance Plans (FIPs) were requested from EcoLog ERIS at the time of record collection, however no FIPs were available for the Phase I Study Area. The Site and the surrounding area generally appeared to have been undeveloped or used for agricultural land, rural residential dwellings and farm structures until the mid-late 1980s. Publication of FIPs was discontinued in the 1970s.

4.3 **City Directories**

City Directories were reviewed to identify historical commercial and industrial businesses on properties within the Phase I Study Area. The reviewed directories covered the years of 2000/1999, 1994, 1989, 1984, 1977/78, 1972/73, 1965, and 1958. A copy of the City Directory Report is presented in Appendix A.

The listings provided in Table A may be associated with potential sources of contamination that were identified within the Phase I Study Area for the specified Directory years.

R.V. Anderson Associates Limited Client: Date: May 8, 2020 Page: 4 of 46

File No.: 28262-10



Table A: Summary of Relevant City Directory Findings

Table A: Sumn	City Directory Findings									
Municipal	Commercial Listing	Directory Voors			PSC ¹					
Address	Commercial Listing	Directory Years	Υ	N	Comments					
11221 Highway	Boltonview Dodge Chrysler Jeep	1999/2000	✓		Autobody repair, maintenance. sales and					
50	Hermann Motors	1999/2000	•		storage adjacent to the Site					
40040 Himburgu	Great Canadian Solid Wood Furniture Co	1999/2000			Dunnan of model foliation					
12249 Highway 50	Leaside Sheet Metal Inc	1999/2000	✓		Presence of metal fabrication shop adjacent to the Site					
	Rom-Tal Mechanical Inc	1999/2000	4		, ,					
12275 Highway	Cruise Canada Motorcycle Rentals	1999/2000			Motorcycle rentals and					
50	Cruise Canada RV Rental & Sales	1999/2000	√		repairs, RV sales and repairs adjacent to the Site					
	North Peel Laboratories	1984								
	Albion Radiology Associates	1989, 1994, 1999/2000								
	BCB Electronic Sales Ltd	1989			Possible pharmaceutical					
12295 Highway 50	Bolton Medical Centre Ltd	1989, 1994, 1999/2000	~		manufacturing and processing and storage, and storage of chemicals in bulk adjacent to					
	Country Pool and Patio	1989			the Site					
	Gamma North Peel Lab.	1989, 1994, 1999/2000								
	Attogram Corp	1994, 1999/2000								
12343 Highway 50	Fines Ford Mercury Sales Ltd Caledon Equipment Sales & Rental Ltd	1994 1999/2000	*		Autobody shop, vehicle sales, and sales and repair of small motors and construction equipment adjacent to the					
40202					Site.					
12393 Highway 50	Renegade Gas Bar	1999/2000	✓		Gas Station adjacent to the Site					
12420 Highway 50	Cedar Hills Pontiac Buick Cadillac Inc	1994, 1999/2000	✓		Autobody shop / car dealership adjacent to the Site					
12435 Highway 50	Fines Ford Mercury Sales Ltd	1999/2000	✓		Autobody shop / car dealership adjacent to the Site					
	King Cross Contracting Ltd	1989, 1994,			Office Space for Contracting					
12473 Highway 50		1999/2000		✓	Companies, storage of machinery and equipment not					
	Delmond Construction Co Ltd	1989			observed on aerial photos					
12500 Highway 50	Apple Auto Glass	1994		✓	Windshield repair shop, storage of glass but not manufacturing					
12525 Highway	Convenient Car & Truck Rental &	1994			Autobody shop and vehicle /					
50	Via Trailers	1999/2000	✓		trailer sales adjacent to the Site					
4074041114	Big Boys Toys	1994			Possible small motor / off road					
12543 Highway 50	Preferred Auto Collision Centre Ltd	1999/2000	✓		vehicle repairs and autobody					
12553 Highway					shop adjacent to the Site. Autobody shop adjacent to the					
50	Vince's Auto Body	1994, 1999/2000	✓		Site					
12563 Highway	U-Haul Co Ltd	1994	✓		Commercial trucking repair, maintenance and storage					
50	CMH Motorhome Rentals & Sales	1999/2000			located adjacent to the Site					
12599 Highway 50	Northpoint Motors Ltd	1999/2000	✓		Autobody shop / vehicle sales located adjacent to the Site					

Client: R.V. Anderson Associates Limited

File No.: 28262-10

Date: May 8, 2020 Page: 5 of 46



Municipal Address Commercial Listing Directory Years		City Directory Findings									
Apple Auto Glass Bargain Tire Auto Centres Gargain Transmission Dollar Truck Rentals Mac Mat Leasing & Sales 1999/2000 12621 Highway 50 Northpoint Motors Ltd 1994 Monterra Lumber Mills Peel Automotive Peel Auto Industrial UAP Auto Parts United Lumber Home Hardware United Lumber Home Hardware United Lumber Home Hardware United Lumber Home Hardware 11339 Albion Vaughn Road 11339 Albion Vaughn Road 1260 Hardwick Road 760 Hardwick Road Rexidale Iron Works Ltd 1994 Lose Glass Beverly Tire Bolton Truck Rentals Beverly Tire Bolton Truck Parts & Woodworkers Beverly Tire Bolton Truck Parts & Woodworkers 1999/2000 1994 1999/2000		Commercial Listing	Directory Years								
Bargain Tire Auto Centres Gargain Transmission Dollar Truck Rentals Mac Mat Leasing & Sales Mac Mat Leasing & Sales Monterra Lumber Mills Peel Automotive Peel	Address			Y	N	Comments					
12612 Highway											
Sargant Trainstastont Dollar Truck Rentals Mac Mat Leasing & Sales 1999/2000 12621 Highway 50 Northpoint Motors Ltd 1994 V Monterra Lumber Mills Peel Automotive Peel Auto. Industrial UAP Auto Parts United Lumber Home Hardware 1939/2000 11339 Albion Vaughn Road Vaughn Road Vaughn Road Value Sales Northpoint Motors Ltd Var Parts Bulk Transfer-Vaughan Tank Truck Transport Inc TransCandad Pipe Lines Ltd Transportation Services Co 1999/2000 760 Hardwick Road Value Road Va	12612 Highway	· ·		./		manufacturing, vehicle					
Mac Mat Leasing & Sales 1999/2000 Northpoint Motors Ltd 1994 Worthpoint Motors Ltd 1994, 1999/2000 Peel Automotive Peel Auton Industrial UAP Auto Parts United Lumber Home Hardware 1999/2000 Bolton Truck Parts & Service Muscillo Transport Ltd 1994, 1999/2000 11339 Albion Vaughn Road Trans Canada Pipe Lines Ltd Transportation Services Co 1999/2000 Teeving Lines Woodworkers Tro Hardwick Road Severity Tire Bolton Truc Ontario Satellite & Antenna Inc Trans Canada Automotive Centres Bolton Truc Ld Severity Tire Bolton Truc Ontario Satellite & Antenna Inc Trans Canada Pipe Lines Ltd 1999/2000 Tro Hardwick Road Tro Hardwic		· ·		•		storage and maintenance					
12621 Highway 50 Northpoint Motors Ltd Monterra Lumber Mills Peal Automotive Peal Auto. Industrial UAP Auto Parts United Lumber Home Hardware Bolton Truck Parts & Service Muscillo Transport Ltd 1994, 1999/2000 Ste. Bolton Truck Parts & Service Muscillo Transport Ltd 1994, 1999/2000 Ste. Autobody shop and vehicle sales located adjacent to the Site. Autobody shop and vehicle sales located adjacent to the Site. Autobody shop, and vehicle sales located adjacent to the Site. Autobody shop, and vehicle sales located adjacent to the Site. Autobody shop, and vehicle sales located adjacent to the Site. Autobody shop, and vehicle sales located adjacent to the Site. Autobody shop, and vehicle sales located adjacent to the Site. Autobody shop, and vehicle sales located adjacent to the Site. Autobody shop, trucking terminal, garage and maintenance of aviation vehicles, bulk storage of chemicals and petroleums 760 Hardwick Road Autobody shop, as well as sales located adjacent to the Site. Possible wood treating, 1999/2000 Floratric Satellite & Antenna Inc 1999/2000 Floratric Satellite & Antenna Inc 1999/2000 Autobody shop, as well as sales and service of electrical equipment Autobody shop, as well as sales and service of electrical equipment Firestone Tire and Automotive Centres 1984, 1989 Sheardown Tire Ltd 1984, 1989 Metal fabrication and metal working Autobody shop, electric motor sales and service / electronic equipment manufacturing, processing and processing and processing and processing, chemical manufacturing, processing and processing and processing and processing and processing and processing sales and service / electronic equipment manufacturing, processing and processing sales and service / electronic equipment manufacturing, processing and processing						located adjacent to the Site					
Northpoint Motors Ltd 1994 1995 1994 1995		Mac Mat Leasing & Sales	1999/2000			Autobody shap and vahiala					
Peel Automotive 1999/2000		Northpoint Motors Ltd	1994	~		sales located adjacent to the					
12833 Highway 50 Peel Auto. Industrial 1999/2000 1999/2		Monterra Lumber Mills	1994, 1999/2000								
Peel Auto. Industrial UAP Auto Parts United Lumber Home Hardware Bolton Truck Parts & Service Muscillo Transport Ltd National Helicopters Inc Superb Driver Service Ltd Bulk Transfer-Vaughan Trank Truck Transport Inc TransCanada Pipe Lines Ltd Transportation Services Co Possible wood treating, storage of themicals and petroleums TransCanada Pipe Lines Ltd Transportation Services Co 1999/2000 T60 Hardwick Road Reverly Tire Bolton Tire Ontario Satellite & Antenna Inc 780 Hardwick Road Sheardown Tire Ltd Sheardown Auto Tire & Supply Sheardown Auto Tire & Supply Sheardown Auto Tire & Supply Sheardown Molding Systems Ltd Mr. Running Board Jiebart Auto-Truck Rustproofing Java Hardware Jaya		Peel Automotive	1999/2000								
United Lumber Home Hardware United Lumber Home Hardware United Lumber Home Hardware Bolton Truck Parts & Service Muscillo Transport Ltd National Helicopters Inc Superb Driver Service Ltd Bulk Transfer-Vaughan Tank Truck Transport Inc TransCanada Pipe Lines Ltd Transportation Services Co Possible wood treating, storage of treated wood materials Beverty Tire Bolton Tire Ontario Satellite & Antenna Inc 1984, 1989, 1994, 1989, 1999/2000 760 Hardwick Road Rexdale Iron Works Ltd 1984, 1989, 1999/2000 780 Hardwick Road Rexdale Iron Works Ltd 1999/2000 780 Hardwick Road Rexdale Iron Works Ltd 1984, 1989, 1999/2000 780 Hardwick Road Rexdale Iron Works Ltd 1984, 1989, 1994, 1999/2000 Autobody shop, trucking terminal, garage and maintenance of aviation vehicles, bulk storage of chemicals and petroleums Possible wood treating, storage of treated wood materials Autobody shop, as well as sales and service of electrical equipment Autobody shop, as well as sales and service of electrical equipment Autobody shop, as well as sales and service of electrical equipment Beverty Tire Bolton Tire 1999/2000 780 Hardwick Road Rexdale Iron Works Ltd 1984, 1989, 1994, 1999/2000 Bolton Roofing acct. dept 1984, 1989, 1994, 1999/2000 Autobody shop, electric motor sales and service / electronic equipment manufacturing, processing, and bulk storage of chemicals, commercial trucking terminals, printing / coating operations, printing / coating operations, printing / coating operations, printing / coating operations.		Peel Auto. Industrial	1999/2000	✓		wood products, Autobody					
United Lumber Home Hardware Bolton Truck Parts & Service Muscillo Transport Ltd 1994, 1999/2000 1994, 1999/2000 1994, 1999/2000 1994, 1999/2000 1994, 1999/2000 1994, 1999/2000 1994 Superb Driver Service Ltd Bulk Transfer-Vaughan Tank Truck Transport Inc TransCanada Pipe Lines Ltd Transportation Services Co 1999/2000 760 Hardwick Road To Hardwick Road Beverly Tire Bolton Tire Ontario Satellite & Antenna Inc 1999/2000 780 Hardwick Road Sheardown Tire Ltd 1984, 1989, 1999/2000 Site. Autobody shop, trucking terminal, garage and maintenance of aviation vehicles, bulk storage of chemicals and petroleums Possible wood treating, storage of treated wood materials Autobody shop, as well as sales and service of electrical equipment Autobody shop, as well as sales and service of electrical equipment Autobody shop, as well as sales and service of electrical equipment Autobody shop, as well as sales and service of electrical equipment Autobody shop, as well as sales and service of electrical equipment Autobody shop, as well as sales and service of electrical equipment Autobody shop, as well as sales and service of electrical equipment Bolton Roofing acct. dept 1984, 1989 Sheardown Tire Ltd 1984, 1989 Sheardown Auto Tire & Glass Doerr Electric Motors 1984 Husky Injection Molding Systems Ltd Mr. Running Board 1984 Autobody shop, electric motor sales and service / electronic equipment manufacturing, processing, chemical manufacturing, processing, and bulk storage of chemicals, commercial trucking terminals, and processing animinal commercial trucking terminals, commercial trucking terminals, and processing animinal commercial trucking terminals, and proces		UAP Auto Parts	1999/2000			shop and vehicle parts and sales located adjacent to the					
Muscillo Transport Ltd National Helicopters Inc Superb Driver Service Ltd Bulk Transfer-Vaughan Tank Truck Transport Inc TransCanada Pipe Lines Ltd Road TransPortation Services Co Tonatrio Satellite & Antenna Inc Trand Hardwick Road Roa		United Lumber Home Hardware	1999/2000								
National Helicopters Inc Superb Driver Service Ltd Bulk Transfer-Vaughan Tank Truck Transport Inc TransCanada Pipe Lines Ltd Road Possible wood treating, storage of treated wood materials Beverly Tire Bolton Tire Ontario Satellite & Antenna Inc T80 Hardwick Road Rexdale Iron Works Ltd Sheardown Tire Ltd Bolton Roofing acct. dept Firestone Tire and Automotive Centres B W Office Furniture & Supply Sheardown Auto Tire & Glass Doerr Electric Motors Husky Injection Molding Systems Ltd Mr. Running Board Ziebart Auto-Truck Rustproofing National Helicopters Inc 1994, 1999/2000 1999/2000 1999/2000 1999/2000 Autobody shop, trucking terminal, garage and maintenance of aviation vehicles, bulk storage of chemicals and petroleums Possible wood treating, storage of treated wood materials sales and service of electrical equipment Autobody shop, as well as sales and service of electrical equipment Metal fabrication and metal working Metal fabrication and metal working Autobody shop, electric motor sales and service / electronic equipment manufacturing, plastics manufacturing and processing, chemical manufacturing, processing and bulk storage of chemicals, painting / coating operations		Bolton Truck Parts & Service	1994, 1999/2000								
Superb Driver Service Ltd 1994 1994 1999/2000		Muscillo Transport Ltd	1994								
Superb Driver Service Ltd 1994 1999/2000 1999/		National Helicopters Inc	1994, 1999/2000			Autobody shop trucking					
Vaugnn Road Bulk Transfer-Vaughan Tank Truck Transport Inc TransCanada Pipe Lines Ltd Transportation Services Co 760 Hardwick Road Lewis Novelties & Woodworkers Beverly Tire Bolton Tire Ontario Satellite & Antenna Inc 780 Hardwick Road Rexdale Iron Works Ltd 1999/2000 Tested on the processing and petroleums Possible wood treating, storage of treated wood materials Autobody shop, as well as sales and service of electrical equipment Autobody shop, as well as sales and service of electrical equipment Metal fabrication and metal working Sheardown Tire Ltd 1984, 1989 Sheardown Tire Ltd 1994, 1999/2000 B W Office Furniture & Supply Sheardown Auto Tire & Glass Doerr Electric Motors Husky Injection Molding Systems Ltd Mr. Running Board Ziebart Auto-Truck Rustproofing 1984 Jebart Auto-Truck Rustproofing Tested Possible wood treating, storage of treated wood material working Autobody shop, as well as sales and service of electrical equipment Autobody shop, as well as sales and service of electrical equipment Autobody shop, electric motor sales and service / electronic equipment manufacturing, plastics manufacturing, plastics manufacturing, processing and bulk storage of chemicals, commercial trucking terminals, painting / coating operations	11339 Albion	Superb Driver Service Ltd 1994		terminal, garage and							
TransCanada Pipe Lines Ltd 1999/2000 Transportation Services Co 1999/2000 Transportation Services Co 1999/2000 Transportation Services Co 1999/2000 Lewis Novelties & Woodworkers 1984, 1989, 1999/2000 Beverly Tire 1999/2000 Transportation Satellite & Antenna Inc 1999/2000 Transportation Satellite & Antenna Inc 1999/2000 Transportation Services Co 1984, 1989, 1999/2000 Transportation Services Co 1999/2000 Autobody shop, as well as sales and service of electrical equipment Autobody shop, as well as sales and service of electrical equipment Transportation Services Co 1999/2000 Autobody shop, electric motor sales and service / electronic equipment manufacturing, plastics manufacturing, plastics manufacturing and processing, chemical manufacturing, processing and bulk storage of chemicals, commercial trucking terminals, printing / coating operations	Vaughn Road	Bulk Transfer-Vaughan	sfer-Vaughan 1999/2000								
Transportation Services Co 1999/2000 1984, 1989, 1999/2000 Beverly Tire 1999/2000 770 Hardwick Road Beverly Tire Bolton Tire Ontario Satellite & Antenna Inc 1999/2000 780 Hardwick Road Rexdale Iron Works Ltd 1984, 1989 Sheardown Tire Ltd 1984, 1989 Sheardown Tire Ltd 1984, 1989 Sheardown Tire Ltd 1984, 1999/2000 Bolton Roofing acct. dept Firestone Tire and Automotive Centres Beverly Tire 1999/2000 Autobody shop, as well as sales and service of electrical equipment Metal fabrication and metal working Autobody shop Autobody shop Autobody shop Autobody shop Autobody shop Autobody shop, electric motor sales and service / electronic equipment manufacturing, plastics manufacturing, plastics manufacturing, plastics manufacturing, processing, chemical manufacturing, processing and bulk storage of chemicals, commercial trucking terminals, painting / coating operations						chemicals and petroleums					
To Hardwick Road Lewis Novelties & Woodworkers 1984, 1989, 1999/2000 Beverly Tire Bolton Tire Ontario Satellite & Antenna Inc 1999/2000 To Hardwick Road Rexdale Iron Works Ltd 1984, 1989 Sheardown Tire Ltd 1984, 1989 Sheardown Tire Ltd 1984, 1989 Sheardown Tire Ltd 1984, 1989 Firestone Tire and Automotive Centres Beverly Tire 1999/2000 Multiple Autobody shop, as well as sales and service of electrical equipment Metal fabrication and metal working Metal fabrication and metal working Multiple Autobody shop Metal fabrication and metal working Multiple Autobody shop Autobody shop Autobody shop Autobody shop, electric motor sales and service / electronic equipment manufacturing, plastics manufacturing, plastics manufacturing, plastics manufacturing, processing, chemical manufacturing, processing, and bulk storage of chemicals, commercial trucking terminals, painting / coating operations											
Lewis Novelties & Woodworkers 1994, 1999/2000 Storage of treated wood materials		Transportation Services Co	1999/2000								
770 Hardwick Road Bolton Tire Ontario Satellite & Antenna Inc 1999/2000 780 Hardwick Road Rexdale Iron Works Ltd 1984, 1989 Sheardown Tire Ltd Bolton Roofing acct. dept Firestone Tire and Automotive Centres B W Office Furniture & Supply Sheardown Auto Tire & Glass Doerr Electric Motors Husky Injection Molding Systems Ltd Mr. Running Board Ziebart Auto-Truck Rustproofing 1999/2000 1989 Autobody shop, as well as sales and service of electrical equipment Metal fabrication and metal working Autobody shop Autobody shop, electric motor sales and service / electronic equipment manufacturing, plastics manufacturing, plastics manufacturing, and processing, chemical manufacturing, processing and bulk storage of chemicals, commercial trucking terminals, painting / coating operations		Lewis Novelties & Woodworkers		√		storage of treated wood					
Bolton Tire		Beverly Tire	1999/2000			Autohody shop, as well as					
Ontario Satellite & Antenna Inc 1999/2000 Rexdale Iron Works Ltd 1984, 1989 Sheardown Tire Ltd 1984, 1989, 1994, 1999/2000 Bolton Roofing acct. dept Firestone Tire and Automotive Centres B W Office Furniture & Supply Sheardown Auto Tire & Glass Doerr Electric Motors Husky Injection Molding Systems Ltd Mr. Running Board Ziebart Auto-Truck Rustproofing Metal fabrication and metal working Autobody shop Autobody shop, electric motor sales and service / electronic equipment manufacturing, plastics manufacturing, processing and bulk storage of chemicals, commercial trucking terminals, painting / coating operations		Bolton Tire	1999/2000	✓		sales and service of electrical					
Road Rexdale Iron Works Ltd 1984, 1989 Sheardown Tire Ltd Bolton Roofing acct. dept Firestone Tire and Automotive Centres B W Office Furniture & Supply Sheardown Auto Tire & Glass Doerr Electric Motors Husky Injection Molding Systems Ltd Mr. Running Board Ziebart Auto-Truck Rustproofing Sheardown Tire Ltd 1984, 1989 Autobody shop Autobody shop, electric motor sales and service / electronic equipment manufacturing, plastics manufacturing, plastics manufacturing and processing, chemical manufacturing, processing and bulk storage of chemicals, commercial trucking terminals, painting / coating operations		Ontario Satellite & Antenna Inc	1999/2000			equipment					
Bolton Roofing acct. dept Firestone Tire and Automotive Centres B W Office Furniture & Supply Sheardown Auto Tire & Glass Doerr Electric Motors Husky Injection Molding Systems Ltd Mr. Running Board Ziebart Auto-Truck Rustproofing 1994, 1999/2000 1989 4 Autobody shop, electric motor sales and service / electronic equipment manufacturing, plastics manufacturing, plastics manufacturing and processing, chemical manufacturing, processing and bulk storage of chemicals, commercial trucking terminals, painting / coating operations		Rexdale Iron Works Ltd		✓							
Bolton Roofing acct. dept Firestone Tire and Automotive Centres B W Office Furniture & Supply Sheardown Auto Tire & Glass Doerr Electric Motors Husky Injection Molding Systems Ltd Mr. Running Board Ziebart Auto-Truck Rustproofing B W Office Furniture & Supply 1977-78 1984 1984 Autobody shop, electric motor sales and service / electronic equipment manufacturing, plastics manufacturing, plastics manufacturing and processing, chemical manufacturing, processing and bulk storage of chemicals, commercial trucking terminals, painting / coating operations		Sheardown Tire Ltd									
B W Office Furniture & Supply Sheardown Auto Tire & Glass Doerr Electric Motors Husky Injection Molding Systems Ltd Mr. Running Board Ziebart Auto-Truck Rustproofing 1977-78 1984 1984 1984 1984 Autobody shop, electric motor sales and service / electronic equipment manufacturing, plastics manufacturing and processing, chemical manufacturing, processing and bulk storage of chemicals, commercial trucking terminals, painting / coating operations	15 Healey Road	Bolton Roofing acct. dept		✓		Autobody shop					
Sheardown Auto Tire & Glass Doerr Electric Motors Husky Injection Molding Systems Ltd Mr. Running Board Ziebart Auto-Truck Rustproofing 1977-78 1984 1984 1984 1984 1984 1984 Autobody shop, electric motor sales and service / electronic equipment manufacturing, plastics manufacturing and processing, chemical manufacturing, processing and bulk storage of chemicals, commercial trucking terminals, painting / coating operations		Firestone Tire and Automotive Centres	1994, 1999/2000								
Sheardown Auto Tire & Glass Doerr Electric Motors Husky Injection Molding Systems Ltd Mr. Running Board Ziebart Auto-Truck Rustproofing Sheardown Auto Tire & Glass 1977-78 1984 1984 1984 1984 1984 1984 Sales and service / electronic equipment manufacturing, plastics manufacturing and processing, chemical manufacturing, processing and bulk storage of chemicals, commercial trucking terminals, painting / coating operations		B W Office Furniture & Supply	1977-78								
Doerr Electric Motors Husky Injection Molding Systems Ltd Mr. Running Board Ziebart Auto-Truck Rustproofing Doerr Electric Motors 1984 1984 1984 ✓ 1984 ✓ 1984 ✓ 1984 1984 ✓ 1984 1984 Fequipment manufacturing, plastics manufacturing and processing, chemical manufacturing, processing and bulk storage of chemicals, commercial trucking terminals, painting / coating operations		Sheardown Auto Tire & Glass	1977-78								
Husky Injection Molding Systems Ltd Mr. Running Board Ziebart Auto-Truck Rustproofing Husky Injection Molding Systems Ltd 1984 1984 1984 1984 1984 1984 1984 processing, chemical manufacturing, processing and bulk storage of chemicals, commercial trucking terminals, painting / coating operations		Doerr Electric Motors	1984			equipment manufacturing,					
Mr. Running Board Ziebart Auto-Truck Rustproofing 1984 manufacturing, processing and bulk storage of chemicals, commercial trucking terminals, painting / coating operations	55 Healey Road	Husky Injection Molding Systems Ltd	1984	✓							
Ziebart Auto-Truck Rustproofing 1984 commercial trucking terminals, painting / coating operations		Mr. Running Board	1984			manufacturing, processing					
painting / coating operations		Ziebart Auto-Truck Rustproofing	1984			commercial trucking terminals,					
		Barthorpes Auto Service	1989			painting / coating operations					

File No.: 28262-10

Date: May 8, 2020 Page: 6 of 46



	City Direc	tory Findings				
Municipal	Commercial Listing	Directory Years			PSC ¹	
Address			Υ	N	Comments	
	Bolton Gear & Bearings	1989, 1994				
	Exploranium G S Ltd	1989, 1994				
	Mike Austin S Master Mechanics	1989				
	Phelan Brothers Electrical Distributors Ltd	1989, 1994, 1999/2000		4		
	R A Henderson Transit Ltd	1989				
	Ziebart Auto-Truck Rustproofing	1989				
	Georbon Transportation Services Inc	1994				
	DLD Automotive Services	1999/2000				
	Killam Auto Centre	1999/2000				
	Red's Performance Motorcycles & Snowmobiles	1999/2000				
	Namaar Enterprises Inc Plant	1984, 1989				
	Tanco Chemical Ltd	1984, 1994, 1999/2000				
	Albion Rental & Repair	1989, 1994, 1999/2000			Possible plastics manufacturing and processing, chemical	
	Caledon Cleancar	1989			manufacturing, processing	
60 Healey Road	Hammersteel Rustorations	1989, 1994, 1999/2000	~		and bulk storage, autobody repair, small motor repair	
	Tan-Mach Equipment Ltd	1989, 1994, 1999/2000			shop, dye manufacturing, processing and bulk storage,	
	Tricana Food Ltd	1989			metals fabrication and manufacturing	
	CVM Valve MFG Inc	1999/2000			manaraotamig	
	Maratek Environmental Inc	1999/2000				
	Canadian Prefab. Structures Ltd Warehouse	1977-78				
	Donzi Canada	1977-78				
	Gun-Bri Tool Co.	1977-78, 1984			Possible concrete / cement	
	Maico Canada	1977-78			manufacturing, possible	
	Best Way Beauty Products Inc	1984			garage for maintenance and repair of marine vehicles /	
	Reinforced Fibre Products	1984			boat manufacturing, metal	
64 Healey Road	A MW Woodworking Ltd	1989	✓		fabrication, autobody shops, cosmetics manufacturing,	
	Caledon Precision Tooling Ltd	1989			plastics manufacturing (including fibreglass) and	
	Formgen Corp	1989			processing / possible wood	
	Sun-Glo Household Products Inc	1989			treating and preservation facility.	
	Imperial Threaded Products Ltd	1994				
	Maratek Environmental Inc	1994				
	RJS Metal Precision	1994, 1999/2000				
0011 1 7 :	Belco Electric Supply	1984, 1989	,		Electronic equipment	
68 Healey Road	Glassworks	1984	✓		manufacturing / electricity generation, glass	

File No.: 28262-10

Date: May 8, 2020 Page: 7 of 46



	City Direc	tory Findings			
Municipal	Commercial Listing	Directory Years			PSC ¹
Address	5		Υ	N	Comments
	Delta Glass Ltd.	1989			manufacturing, metals manufacturing
	Bolton Electric Co Inc	1994, 1999/2000			· ·
	Syntec Process Equipment Ltd	1994, 1999/2000			
	Deboer Tool	1999/2000			
	Watts Electrical Supplies	1999/2000			
	Chalet Body Shop	1977-78			
	Master Mechanical & Industrial Contractors Ltd	1984			
	King Cross Contracting Ltd	1984			Possible wood treating and
2 Industrial Road	Alltech Structural Wood Components Ltd	1989	✓		preservative facility, storage of commercial trucks /
	Carmen Contracting Ltd	1994, 1999/2000			equipment, possible maintenance yard, autobody
	Double T Crane Rental Ltd	1994			shop
	T & F Construction Equipment Rentals Ltd	1994			*
	Trendway Transportation Services Inc	1999/2000			
4 Industrial Road	Hi-Tek Engineered Design Transportation Inc	1999/2000	×		Commercial trucking yard, storage and possible
	Vast Trailer Rentals Inc	1999/2000			maintenance of RVs/Trailers
12 Industrial Road	Tye-Sil Corp	1989	Ý		Manufactured exercise equipment, metal fabrication
55 Industrial Road	Northern Aluminum & Glass Co	1999/2000	V		Glass Manufacturing / Metals Manufacturing
	Cathodic Technology Ltd	1994, 1999/2000			
	Interim Waste Authority	1994			
	Tony Grant S Automotive Ltd	1994			Calaa and stanana af
	Carquest Auto Parts	1999/2000			Sales and storage of electronic equipment, metal
10 McEwen Drive	Corrosion Free of North America	1999/2000	✓		fabrication, autobody shop, paints/sprays/coatings,
	Do It Industries 1999/2000				chemical manufacturing and
	Itech Core Inc	1999/2000			bulk storage
	Nut-Z-Lube of North American	1999/2000			
	Passcorr Cathodic System Ltd	1999/2000			
1- DCC Potential Co	yuraa of Contemination	l .	L		

¹⁻ PSC – Potential Sources of Contamination

EcoLog Environmental Risk Information Services

Various provincial, federal, and private databases were searched by ERIS to obtain information for the Site and surrounding properties within the Phase I Study Area. The complete EcoLog database report, including a description of the databases searched and records found, is presented in Appendix B. The locations and corresponding relevant activities that were identified within the Phase I Study Area are summarized in Table B.

Client: R.V. Anderson Associates Limited

File No.: 28262-10

Date: May 8, 2020

Page: 8 of 46



Table B: Relevant Findings from EcoLog ERIS Report

	EcoLog ERIS Database Findings							
Municipal	Database	EcoLog	Findings			PSC ¹		
Address	Database	Map Key	rinungs	Υ	N	Comments		
			Monterra Lumber Mills Ltd. Was listed as a manufacturer of various wood products / mill work. Established in 1991.					
			UNITED LUMBER HOME HARDWARE was registered as a pesticide's vendor.					
12833 Highway 50	SCT	175	Monterra Lumber Mills Ltd. Was listed as a waste generator (ON1764100) from 1999-2011. Wastes generated include waste oils and lubricants, paint/pigment/coating residues.	✓		A wood treating and bulk storage facility is located adjacent to the Site.		
			UNITED LUMBER HOME HARDWARE was registered as a waste generator (ON5134408) in 2006. Wastes generated include paint/pigment/coatings residues.					
12760 Highway 50	GEN, SPL, PES, ECA	164	The Home Depot Canada was listed as a waste generator (ON9149515) from 2007-2019. Wastes generated include waste oils/sludges (petroleum based), waste compressed gases including cylinders, alkaline solutions, waste oils and lubricants, light fuels, wastes from the use of pigments, coatings and paints, chemical fertilizer wastes, misc. wastes and inorganic chemicals, acid solutions, other specified inorganic sludges, slurries or solids, halogenated pesticides and herbicides. A spill occurred at this property in 2009, where an unknown quantity of fuel / hydrocarbons were released to a catch basin. The Home Depot Canada was listed as a pesticide vendor. The Home Depot of Canada received an environmental compliance approval for a 100 KW back up diesel generator.		~	The building is located approximately 240 m west of the Site and in the inferred hydraulically downgradient groundwater flow direction in relation to the Site.		
12730 Highway 50	GEN	148	THE FORZANI GROUP was listed as a waste generator (ON3628456) from 2014-2019. wastes generated include aliphatic solvents and residues.		✓	The building appears to be a commercial shopping center.		
			The Caledon Enterprise was listed as a newspaper publisher established in 1884 (later Metroland Printing, Publishing & Distribution).					
12612	SCT,		Flexopedic Mattress Inc was listed as a mattress manufacturer established in 1995.			A large spill of mineral oil to an underground structure was reported. as well as		
Highway 50	GEN, SPL	103	North Hill Animal Hospital Professional Corporation was listed as a waste generator (ON8051832) from 2009-2019. Wastes generated include pharmaceuticals and pathological wastes.	✓		printing and manufacturing operations on the property which is adjacent to the Site.		
			A spill of 1100 L of non-PCB mineral oil was made into a Hydro One transformer vault in 2015.					

Client: R.V. Anderson Associates Limited

File No.: 28262-10

Date: May 8, 2020 Page: 9 of 46



	EcoLog ERIS Database Findings							
Municipal	Database	EcoLog	Findings			PSC ¹		
Address	Dalabase	Map Key	riliuliigs	Υ	N	Comments		
12599 Highway 50	GEN	92	Northpoint Veterinary Hospital Professional Corp. was listed as a waste generator (ON4797449) in 2018 and 2019. Wastes generated include pathological wastes.		√	Animal health care clinic that is considered low risk to environmental impact.		
12563 Highway 50	GEN	84	Globetrotter RV Rentals and Sales was listed as a waste generator (ON5808793) from 2002-2006 and (ON7669488) in 2018. Wastes generated include waste oils and lubricants.	✓		Sales, storage and repair of RVs and trailers were noted at this property located adjacent to the Site.		
12553 Highway 50	EBR, CA, ECA	71	Vincent Dimauro was listed as approved for a commercial painting booth and associated discharge to the atmosphere in 2004.	>		A paint booth and storage of bulk paints and coatings were noted at this property located adjacent to the Site.		
12543 Highway 50	CA, ECA	68	Michael Mario Savo was given a new certificate of approval for an automotive paint spray booth for application of solvent based coatings.	~		A paint booth and storage of bulk paints and coatings were noted at this property located adjacent to the Site.		
12525 Highway 50	GEN	39	MapleCon Earthworks Ltd. Was listed as a waste generator (ON4156921) in 2009. Wastes generated include waste oils and lubricants.	✓		Possible laydown yard or servicing shop for equipment, located to the east and adjacent to the Site		
12500 Highway 50	GEN	17	Go Vacations was listed as a waste generator (ON0797500) from 1986-1994. Wastes generated were not defined.	✓		Go Vacations appeared to be a recreational vehicle sales and rental lot adjacent to the Site.		
12476 Highway 50	FSTH, FST	18	SRAA Inc. was listed as having three (3) underground double walled gasoline fuel tanks of 50,000L capacity and two (2) underground double walled diesel fuel tanks of 25,000L capacity. The tanks were installed in 2007.	√		Fuel storage tanks located adjacent to the Site.		
12465 Highway 50	EXP, SPL	13	Motor Home Vacations Canada was listed in the expired fuels safety facilities database. The location was previously a propane refill center.		√	Propane storage tanks were previously located adjacent to the Site. The spills reported were releases of gas to the atmosphere and are not likely to have impacts on soil or groundwater at the Site.		
12202	RST,		Shamrock Petroleum was listed as having four (4) underground single walled gasoline fuel tanks of 22,730 L capacity and one (1) underground single walled diesel fuel tank of 22,730 L capacity. The tanks were installed in 1985.			Multiple underground fuel storage tanks were present on the property located		
12393 Highway 50	FSTH, SPL, GEN, FST	26	An unspecified volume of diesel fuel was spilled onto gravel by a tow truck (2004).	✓		directly adjacent to the Site. Several spills of petroleum products were		
			Diamond Towing & Float Service Inc was listed as a waste generator (ON3276724) in 2010. Wastes generated include light fuels.			also reported.		

File No.: 28262-10

Date: May 8, 2020 Page: 10 of 46



			EcoLog ERIS Database Findings			
Municipal	Database	EcoLog	Findings			PSC ¹
Address	Database	Map Key	rinuligs	Υ	N	Comments
			Diamond Towing & Float Service Inc was listed as having one (1) underground single walled gasoline fuel tank of 22,700 L. The tank was installed in 1980.			
			An unspecified spill was reported in 2019.			
12380 Albion Vaughan Road	GEN	48	Banister Pipelines was listed as a waste generator (ON2881896) as of 2018. Wastes generated include aliphatic solvents and residues, light fuels and waste oils and lubricants.		~	The property appears to be located over 200 m from the Site, and review of aerial photos indicates it was used as a laydown yard for storage of new pipe segments prior to pipeline construction.
12373 Highway 50	SPL	40	Approximately 2 L of gasoline was reportedly spilled in a ditch due to a vehicle accident and fire.	√		The spill was reported to have occurred in the location of a proposed excavation on or adjacent to the Site.
12343 Highway 50	GEN, SPL	58	Caledon Equipment Ltd. was listed as a waste generator (ON2263500) from 1997-2001. Wastes generated include waste oils and lubricants. Aggmin Equipment Ltd. Was listed as a waste generator (ON4933000) for years 2006, 2009-2012. wastes generated include waste oils and lubricants. Top Lift Enterprises was listed as a waste generator (ON4488007), (ON8157996) from 2012-2019. Wastes generated include waste oils and lubricants and oil skimmings and sludges. A spill was reported at Top Lift Enterprises in 2019. No volume or material spilled was indicated.	~		Sales, storage and repair of heavy machinery occurred at this property, which included a reported spill.
12295 Highway 50	SCT, RST, GEN	89	ATTOGRAM Corp was listed as a manufacturer of pharmaceuticals and medicine. 12 Flags Developments Ltd. was listed as having a fuel storage tank on the site. Albion Radiological Associates was listed as a waste generator (ON1724800) from 1993-2004. Wastes generated include organic laboratory chemicals and photo processing wastes. Astra Fertility Group was listed as a waste generator (ON2692398) from 2007-2015. Wastes generated include pathological wastes. Dr Essam Michael Medicine Professional Corporation was listed as a waste generator (ON2692398) in 2016, 2018, 2019. wastes generated include pathological wastes.	·		A fuel storage tank of unknown capacity was reported at the property located adjacent to the Site. Waste generators, and manufacturers of pharmaceuticals were also noted at this property.

File No.: 28262-10 Date: May 8, 2020 Page: 11 of 46



			EcoLog ERIS Database Findings			
Municipal	Database	EcoLog	Findings			PSC ¹
Address	Database	Map Key	rinungs	Υ	N	Comments
			Dr. Pratibha Kankaria Medicine Professional Corporation was listed as a waste generator (ON9673615) in 2015, 2016, 2018, 2019. wastes generated include pathological wastes.	,		
			C.M. Weicker Medicine was listed as a waste generator (ON4443364) in 2018, 2019. wastes generated include pathological wastes.			
			Cruise Canada Inc. was listed as having a private fuel storage tank with capacity of 1000L on the property. The expiry date was reported as 1995. Cruise Canada Inc. was listed as a waste			
12275 Highway 50	PRT, PES, GEN, EXP	95	generator (ON1289801) from 1998-2019. Wastes generated include aliphatic solvents, aromatic solvents, petroleum distillates, waste oils and lubricants.	~		Sales, storage and repair of RVs and trailers as well as a fuel storage tank were noted at this property located adjacent to the
			Cruise Canada Inc. was listed as having expired propane fuel tanks on the property.			Site.
			UNITED LUMBER HOME HARDWARE was registered as a pesticide's vendor.			
12182 Highway 50	FST	136	Petro V Plus Ltd, was listed as having one (1) double walled gasoline storage tank of capacity 100,000 L and one (1) double walled gasoline storage tank of capacity 50,00 L. The tanks were installed in 2016.	✓		Fuel storage tanks located on the property directly adjacent to the Site.
Highway 50 South of Healey	SPL	168, 178	A natural gas leak was reported at the Consumers Gas CO. LTD. (1993).	√		The natural gas leak was reported as a gas release to the atmosphere (likely no impact to soil or
Road			Evidence of petroleum product within a bell manhole was reported in 2006. Origin of the product is unknown.			groundwater), however the source of the sheen observed was unknown.
Highway 50 and McEwan Drive	SPL	110	A spill of 15 L of engine oil occurred as a result of a vehicle accident in 2008. The oil was spilled into the drainage ditch.	~		A spill of petroleum products on the Site in the area of proposed excavations.
Highway 50 and Mayfield Road	SPL	190	A spill occurred as a result of a vehicle accident. 10 L of diesel was reported as spilled.	~		Spill may have impacted the soil / groundwater quality in the area of proposed excavations.
Albion Road and Mayfield Road	SPL	199	A spill of Hydro Transformer oil occurred as the result of a car accident in 1992.	✓		The location of oil spill is unknown, however Albion Vaughan Road is adjacent to the Site.

File No.: 28262-10 Date: May 8, 2020 Page: 12 of 46



			EcoLog ERIS Database Findings			
Municipal	Database	EcoLog	Eindings			PSC ¹
Address	Database	Map Key	Findings	Υ	N	Comments
			PHELAN BROS. ELECTRIC DIST. LTD. was listed as a waste generator (ON0692700) from 1986-1998. Wastes generated include petroleum distillates.			
			EXPLORANIUM G.S. LTD. was listed as a waste generator (ON1591600) from 1992-1998. Wastes generated include aliphatic solvents and halogenated solvents.			
			GEORBON was listed as a waste generator (ON1673500) from 1992-1998. Wastes generated include aliphatic solvents and waste oils and lubricants.			The building appears to be a commercial / industrial
55 Healey Road	GEN, SCT, SPL	170	Induclose Caps and Plugs Ltd. was listed as a manufacturer/wholesaler/distributor of industrial machinery, equipment and supplies, plastic products, and hardware.	✓ ·		space with garage / loading doors located at the rear. Waste generators, manufacturers, printing shops and spills were reported at the property.
			Charles Printing Company Ltd. was listed as a printing shop.			
			PHELAN BROS. ELECTRIC DIST. LTD. was listed as a wholesaler / distributer of industrial machinery, equipment and supplies, electrical wiring and construction supplies, new motor vehicle parts and accessories.			
			A spill was reported at this property as the result of a car fire that occurred in 2008. Water and fluids from the car / fire were discharged into the storm ditch.			
			Challenger Valve Manufacturing was listed as a waste generator (ON8661768) in 2014. Wastes generated include paint/pigment/coating residues, aromatic solvents, petroleum distillates.			
			TANCO CHEMICALS LTD. was listed as a manufacturer of synthetic dye, and pigments, other chemicals, gum and wood chemicals, cyclic organic crudes and intermediates. Established in 1972.	*		The building appears to be a commercial / industrial space with garage / loading
60 Healey Road	GEN, SCT, WDS	172, 174	Albion Rental was listed as a waste generator (ON1360800) from 1990-1998. Wastes generated include waste oils and lubricants.			doors located at the rear. Waste disposal sites, manufacturers, dye and
			Challenger Valve Manufacturing was listed as a waste generator (ON8661768) from 2002-2013 and 2018-2019. Wastes generated include paint/pigment/coating residues, aromatic solvents, petroleum distillates.			painting operations and waste generators were reported at the property.
			Accurate Acrylics was listed as a manufacturer of plastic products, showcase, partition, shelving and lockers, ornamental and architectural metal products. Established in 1989			

File No.: 28262-10

Date: May 8, 2020 Page: 13 of 46



			EcoLog ERIS Database Findings			
Municipal	Database	EcoLog	Findings			PSC ¹
Address	Database	Map Key	rinunigs	Υ	N	Comments
			Challenger Valve Manufacturing was listed as a manufacturer of general purpose machinery, measuring, medical and controlling devices and metal valves. Established in 1996.			
			Maratek Environmental Inc. was approved as a waste disposal site in 2006.			
			Challenger Valve Manufacturing received an approval for the installation and use of a paint spray booth in 2004.			
			Hammersteel Rustorations received an approval for the installation and use of a paint spray booth in 2004.			
			Maratek Environmental Inc. was approved for a smelting crucible and discharge to the atmosphere.			
			Maratek Environmental Inc. was approved for a waste disposal site in 2002.			
			Maratek Environmental Inc. was approved as a waste disposal site for hazardous waste materials including aromatic solvents, aliphatic solvents, petroleum distillates, halogenated solvents, waste oils and lubricants, photo processing wastes, paint/pigment/coating residues.			
64 Healey Road	CA, SCT, SPL, EBR, GEN	179, 181	Maratek Environmental Inc. was listed as a waste generator (ON1550700) from 1992-2019. Wastes generated include graphic arts waste, aliphatic solvents, alkaline wastes, pathological wastes, petroleum distillates, waste compressed gases, photo processing waste, polymeric wastes, inorganic acid wastes, inorganic laboratory chemicals, emulsified oils, aromatic solvents, reactive anion wastes, waste oils and lubricants, paint/pigment/coating residues.	✓		The building appears to be a commercial / industrial space with garage / loading doors located at the rear. Waste disposal sites, manufacturers, metal fabricators, multiple spills and waste generators, including halogenated solvents, were reported at
			R J S METAL PRECISION INC. was listed as a manufacturer of fabricated metal products, wood products, coating engraving and heat treating. Established in 1992.			the property.
			A spill of 4 L of Potassium Hydroxide occurred at Maratek Environmental Inc. in 1997: it was reported as cleaned up. A spill of 100 L of Photo Fixer occurred at Maratek			
			Environmental Inc. in 1998.			
			A spill of 50 L of Photo Fixer occurred at Maratek Environmental Inc. in 1998.			
			A spill of 50 L of Photo Developer occurred at Maratek Environmental Inc. in 1999.			

File No.: 28262-10

Date: May 8, 2020 Page: 14 of 46



EcoLog ERIS Database Findings						
Municipal Database		EcoLog			PSC ¹	
Address	Database	Map Key	Findings	Υ	N	Comments
68 Healey Road	SCT, GEN	186	Syntec Process Equipment Ltd. was listed as a wholesaler / distributor of industrial machinery, equipment and supplies and chemical and allied products. Established in 1993. JASNIL MFG. LIMITED was listed as a waste generator (ON1645700) from 1992-2001. Wastes generated include petroleum distillates.	√		The building appears to be a commercial / industrial space with garage / loading doors located at the rear. The operation included waste generation.
69 Healey Road	GEN	185	Pentad Construction Limited was listed as a waste generator (ON6136699) from 2009-2018. Wastes generated include waste oils and lubricants.	*		Review of aerial photos indicates that machinery, mobile servicing equipment and scrap metals are stored in the yard at this property. The operation included waste generation.
73 Healey Road	SCT, GEN, EBR, CA, ECA	191	Green Valley Woodworking Ltd. was listed as a manufacturer of furniture, wood cabinets / countertops and other mill work. Established in 1989. Green Valley Woodworking Ltd. was listed as a waste generator (ON5426259) in 2005. wastes generated include petroleum distillates. Green Valley Woodworking Ltd. Received approval for the installation and operation of a paint spraying booth.	*		A woodworking shop and waste generator with potential for wood treatment and coatings, as well as an approved paint spray booth and potential storage of bulk paints / coating materials.
81 Healey Road	SCT, GEN	200	4-Way Metal Fabricators Ltd. was listed as a manufacturer of sheet metal, ornamental and architectural metal products and general purpose machinery. Established in 1975. 4-Way Metal Fabricators Ltd. was listed as a waste generator (ON2464400) from 1999-2012. Wastes generated include aromatic solvents, alkaline wastes, waste oils and lubricants, paint/pigment/coating residues.	√		A metal-working shop was listed as a manufacturer of various metals and treated metals, as well as waste generation of paints, oils and solvents.
730 Hardwick Road	GEN	202	Premium Fine Foods was listed as a waste generator (ON8516867) from 1986-1994 and 2007-2008. Wastes generated were undefined until 2007 where they included paint/pigment/coating residues, acid wastes, alkaline phosphates, inorganic laboratory chemicals, aliphatic solvents, petroleum distillates, waste oils and lubricants, organic laboratory chemicals, and amines.	√		Commercial / Industrial building located adjacent to the Site. The operation included waste generation.
750 Hardwick Road	GEN	196	G. Cooper Equipment Rentals was listed as a waste generator (ON5440182) from 2015-2019. Wastes generated include petroleum distillates, waste oils and lubricants, aliphatic solvents, oil skimmings and sludges.	✓		Sales, storage and repair of heavy machinery occurred at this property located adjacent to the Site. The operation included waste generation.

File No.: 28262-10

Date: May 8, 2020 Page: 15 of 46



EcoLog ERIS Database Findings						
Municipal	Database	EcoLog	Findings			PSC ¹
Address	Dutubuse	Map Key	i ilidiligo	Υ	N	Comments
780			A spill occurred as the result of a transport truck incident where 30 L of motor oil was released onto the road and catch basins in 1999.			The location of oil spill in relation to the Site is
Hardwick Road	SPL, SCT	182	Tanmach Ltd. was listed as a wholesaler / distributor of industrial machinery, equipment and supplies and chemical and allied products. Established in 1972.	✓		unknown. Hardiwck Road is adjacent to the Site.
			LEWIS NOVELTIES & WOODWORKERS was listed as a manufacturer of wood household furniture. Established in 1967.			The building appears to be a commercial / industrial space with garage / loading
790 Hardwick Road	SCT, GEN	189	Viper Precision Inc. was listed as a machine shop. Established in 1991.	~		doors located at the rear. A manufacturer of wood items, a machine shop and
			Viper Precision Inc. was listed as a waste generator (ON2816280) from 2012-2019. wastes generated include oil skimmings and sludges.			waste generation of oils and sludges were noted at this property.
10 McEwan Drive			Corraudit Canada Limited. was listed as a manufacturer of computer storage devices, industrial instruments for measurement, display, and control of process variables, measuring and controlling devices. Established in 1980. Cathodic Technology Limited was listed as a			
	SCT, GEN 135	135	manufacturer of carbon and graphite products, electronic components, computer storage devices, industrial instruments for measurement, display, and control of process variables, measuring and controlling devices, on-ferrous metal smelting and refining, non-ferrous metal rolling, drawing, extruding and alloying, commercial and service industry machinery, semiconductor and other components, electrical equipment and components. Established in 1980.	✓		The building appears to be a commercial / industrial space with garage / truck loading doors located at the rear. The property appears to be approximately 100 m from the Site. The operations involved manufacturing and waste generation.
			Eaze Out was listed as a manufacturer of soap and cleaning compounds.			
			Exxoff Inc. was listed as a waste generator (ON2603600) in 2000 and 2001. Wastes generated include petroleum distillates and waste oils and lubricants.			
			Comco Petroleum Management Inc. was listed as a waste generator (ON4265870) from 2007-2009. Wastes generated include waste oils and lubricants and oil skimmings and sludges.			
40.14.5		GEN 145	Radio Shack was listed as a waste generator (ON7607560) in 2004. No details on wastes generated.			The building appears to be a commercial shopping center
40 McEwan Drive	GEN		The Source by Circuit City was listed as a waste generator (ON7607560) from 2005-2011. Wastes generated include other specified inorganics, alkaline wastes, acid wastes.		✓	

File No.: 28262-10

Date: May 8, 2020 Page: 16 of 46



EcoLog ERIS Database Findings							
Municipal	Database	EcoLog	Findings			PSC ¹	
Address		Map Key	i ilidilige	Υ	N	Comments	
			South Bolton Dental Centre was listed as a waste generator (ON4247842) from 2015-2019. Wastes generated include pathological wastes, miscellaneous wastes and inorganic chemicals, photo processing wastes.				
59 McEwan Drive	FSTH, FST	107	Canadian Tire Corporation Ltd. was listed as having three (3) underground double walled gasoline storage tanks of 50,000 L capacity and one (1) underground double walled diesel storage tank of 35,000L capacity. The tanks were installed in 2005.	,		Underground fuel storage tanks located on the property adjacent to the Site.	
			Canadian Tire (owner operator Hartwind Sales Limited) was listed as a limited pesticides vendor.				
99 McEwan Drive	PES, GEN, RST	97	Canadian Tire (owner operator Hartwind Sales Limited) was listed as a waste generator (ON9680138 and ON3707185) from 2005-2014 and 2018-2019. Wastes generated include acid waste, alkaline wastes, other specified inorganics, paint/pigment/coating residues, inorganic laboratory chemicals, petroleum distillates, light fuels, heavy fuels, halogenated pesticides, detergents/soaps, waste compressed gases, and chemical fertilizer wastes.	√		A Canadian Tire and associated auto repair shop and fuel outlet was located to the east and inferred upgradient groundwater flow direction in relation to the Site.	
			Canadian Tire was listed as having a retail fuel storage tank (gasoline and natural gas).				
5 Loring			Technical Mold Services Inc. was listed as a manufacturer of industrial molds.			A manufacturer of industrial molds, with waste	
5 Loring Drive SCT, GEN		104	Technical Mold Services Inc. was listed as a waste generator (ON7002486) from 2005-2016. Wastes generated include oil skimmings & sludges and emulsified oils.	✓		generation was documented at this property.	
21 Loring Court	SCT, GEN	124	SUN GLO HOUSEHOLD PRODUCTS INC was listed as a manufacturer of house furnishings, specialty cleaning, polishing and sanitation preparations, plastics products, abrasive products and brooms and brushes.		✓	The property is located approximately 240 m west of the Site and in an inferred hydraulically	
			JOBAL-MACHINING was listed as a waste generator (ON1430600) from 1992-1998. Wastes generated include petroleum distillates.			downgradient location in relation to the Site.	
45 Nixon Road	SCT, GEN	74	Peri Formwork Systems Inc. was listed as a manufacturer of material handling equipment, ornamental and architectural metal products and hardware (2001).		~	The property is located approximately 180 m west of the Site and in an inferred hydraulically	

File No.: 28262-10

Date: May 8, 2020 Page: 17 of 46



EcoLog ERIS Database Findings						
Municipal	Database	EcoLog	Findings			PSC ¹
Address	Database	Map Key	i munigs	Υ	N	Comments
			Peri Formwork Systems Inc. was listed as a waste generator (ON9358920) from 2011-2013 and 2018-2019. Wastes generated include alkaline wastes, aliphatic solvents, paint/pigment/coating residues, light fuels, acid waste, waste oils and lubricants, latex wastes.			downgradient location in relation to the Site.
Industrial Road, East of Highway 50	SPL	33	15 L of hydraulic oil was spilled onto road from truck system (1996).	1		The location of the spill was not verified and may have impacted the Site.
2 Industrial Road	SPL	59	A spill of 530 L of diesel fuel was reported in 2004. A truck or trailer was overturned and spilled diesel fuel to the soil.	•		A large volume of fuel was spilled at this approximate address and entered the ditch, which is located hydraulically up-gradient and connected to the Site.
4 Industrial Road / 68 Commercial Road	CA, GEN, ECA, EASR	76, 79	HI-TEK Engineered Design was issued an approval for the installation of a waste oil furnace. All Purpose Float Services Inc. was listed as a waste generator (ON1864700) from 1994-2001. Wastes generated include waste oils and lubricants. HI-TEK Engineered Design was listed as a waster generator (ON2010200) from 1995-1998 and 2009. Wastes generated include waste oils and lubricants. Genant Enterprises Inc. was issued a Certificate of Approval for waste management systems. The Environmental Compliance Approval indicates that waste was not permitted to be held or transferred to the yard located at 4 industrial Road. Picaso Trucklines Inc was registered as a waste management company at this location. The EASR indicates that waste was not permitted at the trucking yard (2018). 9135626 CANADA INC. was registered as a waste management company at this location. The EASR indicates that waste was not permitted at the trucking yard (2017). HI-TEK Engineered Design was listed as a waster generator (ON9330733) from 2018-2019. Wastes generated include aliphatic solvents and residues,	√		Storage of large trucks, machines and wastes were noted at this property as well as a waste oil furnace. The property is located hydraulically up-gradient of the Site.
7 Industrial Road	PRT, GEN, EXP	45	waste oils and lubricants, and light fuels. The Region of Peel operated a 2000 L private fuel tank of site. The Region Peel was listed as a waste generator (ON0148314) in 1989-1990 and 1994-1996. Wastes generated include acid waste containing heavy metals and petroleum distillates.	·		The operation involving a fuel tank and waste generation is located to the east of the Site (within 120 m) and in the inferred hydraulically up-gradient

File No.: 28262-10 Date: May 8, 2020 Page: 18 of 46



EcoLog ERIS Database Findings							
Municipal	Database	EcoLog	Findings			PSC ¹	
Address	Database	Map Key	i mumgs	Υ	N	Comments	
			The Region Peel was listed as an expired propane refill center. Two EXP instances were noted for propane tanks (dates not given).			groundwater direction in relation to the Site.	
			Heading Sales & Consultants was listed as an industrial manufacturer of cutting tools, machine tool accessories, special dies and tools, die sets, jigs and fixtures and industrial molds (1970).			A manufacturer of industrial	
55 Industrial Road	SCT, GEN	66, 54	Heading Sales & Consultants was listed as a waste generator (ON0733900) for years 1986-1990, 1992-2001, and (ON4882883) 2015,2016, 2018, 2019. Wastes generated include petroleum distillates and emulsified oils.	~		tools, dies and molds and waste generation of oils and petroleum products were noted at this property that is located to the east (within 200 m) and in the	
			Alfa Consultants was listed as a waste generator (ON0733901) from 1988-1990, and 1992-1998. Wastes generated include petroleum distillates.			inferred hydraulically up- gradient groundwater direction in relation to the Site.	
			Tru-Spark Tooling Ltd. Was listed as an industrial manufacturer of cutlery and hand tools as well as other metalworking machinery.			·	
109 Industrial Road	GEN, WDS, SPL	44	Region of Peel Waste Management was listed as a waste generator (ON0148314) from 1997-2019. Wastes generated include chemical fertilizer wastes, latex wastes, alkaline solutions containing heavy metals, other specified inorganic sludges, slurries or solids, waste organic chemicals, pathological wastes, aliphatic solvents and residues, waste inorganic chemicals, waste compressed gases including cylinders, waste oils and lubricants, wastes from the use of pigments, coatings and paints, light fuels, halogenated pesticides and herbicides, waste oils and sludges, acid solutions containing heavy metals, pharmaceuticals, PCBs, and petroleum distillates. Region of Peel Waste Management was listed as a licensed waste disposal site. The site is used as	✓		The property is located to the east of the Site and appears to have storage bins for recycling and waste materials within 120 m of the Site. The facility is a hazardous waste receiving site and appears to be located hydraulically up-gradient from the Site.	
			a collection and transfer facility for hazardous and non-hazardous wastes. (2007). A spill was reported by the Region of Peel in 2012. Orange powder was spilled on the driveway of the facility.				
George Bolton Parkway at Highway 50	GEN, SPL	2	Rafat General Contractor Inc. was listed as a waste generator (ON5963825) from 2007 - 2010. Wastes generated include waste oils and lubricants.	✓		A waste generator of petroleum products and	
	OLIV, OI L	ν, σι τ	80 L of diesel fuel was spilled on roadway and into catch basin (2011).			reported spills were located adjacent to the Site.	
			100 L of hydraulic oil was spilled on road (2018).				
8841 George Bolton Parkway	GEN, SCT	43, 50	Automotive Line Technology Efficiency Related Equipment was listed as a waste generator (ON6633455) as of 2019. Wastes generated include aromatic solvents and residues, petroleum distillates and waste oils and lubricants.	✓		The manufacturing and waste generation operation is located approximately 220 m west of the Site and	

File No.: 28262-10

Date: May 8, 2020 Page: 19 of 46



EcoLog ERIS Database Findings						
Municipal Database		EcoLog	Findings			PSC ¹
Address	Database	Map Key	Findings	Υ	N	Comments
			Saunacore Inc. was listed as a manufacturer of prefabricated wood buildings, small electrical appliances, all other general-purpose machinery.			potentially cross / up- gradient of the Site.
			Automotive Line Technology Efficiency Related Equipment was listed as a waste generator (ON6633455) as of 2018. Wastes generated include aromatic solvents and residues, petroleum distillates and waste oils and lubricants.			
			Rafat General Contractor Inc. was listed as a waste generator (ON5963825) from 2011-2019. Wastes generated include waste oils and lubricants.			Waste generation, waste management systems and
8850 George Bolton Parkway	GEN, EASR, ECA	41	Rafat Equipment Ltd filed an Environmental Activity and Sector Registry for the use, operation, establishment, alteration, engagement, extension or replacement of a waste management system (2014). Rafat Equipment Ltd filed an Environmental Activity and Sector Registry for a waste management system for the management of hauled sewage (2018).	✓		storage / maintenance of construction equipment were noted at the property. The property is potentially up-gradient of the Site.
8865 George Bolton Parkway	GEN	15, 23	Princess Auto was listed as a waste generator (ON2673676) in 2016, 2018, 2019. wastes generated include organic laboratory chemicals, detergents/soaps, halogenated pesticides, light fuels, inorganic laboratory chemicals, waste oils and lubricants, petroleum distillates, aliphatic solvents, non-halogenated pesticides, waste compressed gas, paint/pigment/coating residues, and other specified inorganics.		~	The building is located approximately 150 west of the Site and appears to be a commercial store that is recent construction
30 Simona Drive	GEN	70, 72	Fleetex Transport Ltd. was listed as a waste generator (ON3635886) from 2015-2016 and 2018-2019. Wastes generated include waste oils and lubricants.		<	The property is located approximately 220 m west of the Site and appears to be hydraulically downgradient of the Site
70 Pillsworth	25.		EMERSON ELECTRIC CANADA LIMITED was listed as a waste generator (ON3562787) from 2011-2016. Wastes generated include inorganic laboratory chemicals.			The building appears to be a large trucking terminal
Road	GEN	GEN 96	Pactiv Canada Inc was listed as a waste generator (ON8052393) from 2012-2019. Wastes Generated include acid wastes, organic laboratory chemicals, waste oils and lubricants, paint/pigment/coating residues.	√		and warehouse. Waste generation was also reported.
77 Pillsworth Road	SCT, GEN	112	Roopa Knitting Mills Ltd. was listed as a waste generator (ON3285207) from 2011-2016. Wastes generated include waste oils and lubricants.	✓		A large industrial building with multiple waste generators and possible bulk solvents storage
			Roopa Knitting Mills Ltd. was listed as a manufacturer of clothing knitting mill, fabric mills.			located adjacent to the Site.

File No.: 28262-10

Date: May 8, 2020 Page: 20 of 46



	EcoLog ERIS Database Findings							
Municipal	Database	EcoLog	Findings			PSC ¹		
Address	Dalabase	Map Key	rinuings		N	Comments		
			Peel Standard Condo Corp. # 852 was listed as a waste generator (ON8330415) in 2013. Wastes generated include aliphatic solvents.					
86 Pillsworth Drive	SPL	155	A spill occurred at this property in 2011, releasing approximately 115 L of diesel fuel to the ground and possibly entering a catch basin.	~		The facility is located approximately 200 m to the west, but has the potential to impact groundwater towards the southern portion of the Site.		
	EBR, CA, ECA, GEN	111	Nor Galaxy Group received an environmental approval for the installation and operation of a paint spray booth for application of paint and solvents to motor vehicles. Issued in 2011.	~		A large commercial / industrial building with multiple waste generators and possible bulk		
	·		Premier Stone Ltd. was listed as a waste generator (ON4376626) in 2018 and 2019. wastes generated include inert organic wastes.			paint/coatings storage located adjacent to the Site.		
100 Agrocrop Rd	GEN	150	Agrocrop Exports Ltd. was listed as a waste generator (ON3212240) in 2019. Wastes generated include waste oils and sludges.	✓		The building appears to be a large warehouse and trucking terminal adjacent to the Site.		
11339 Albion Vaughan Road	CA, PRT, GEN, FSTH, FST, EASR, PES	203	MUSCILLO TRANSPORT LIMITED received an environmental approval for a waste oil furnace in 1995. MUSCILLO TRANSPORT LIMITED was listed as having a 70,000 L private fuel storage tank. MUSCILLO TRANSPORT LIMITED was listed as having one (1) single walled gasoline storage tank of 22,700 L capacity, one (1) single walled diesel storage tank of 22,700 L capacity and one (1) single walled diesel storage tank of 45,400 L capacity. The tanks were installed in 1990. TANK TRUCK TRANSPORT INC. was listed as a waste generated include petroleum distillates, organic laboratory chemicals, alkaline wastes, aliphatic solvents, halogenated solvents, oil	~		Presence of fuel storage tanks, machine repair shops, waste generators including halogenated solvents, and a pesticide vendor located on a property adjacent to the south portion of the Site.		
			skimmings and sludges, waste oils and lubricants. BOLTON TRUCK & TRAILER was listed as a waste generator (ON2145100) from 1996-2001. Wastes generated include aliphatic solvents, waste oils and lubricants, petroleum distillates, oil skimmings and sludges.					

File No.: 28262-10

Date: May 8, 2020 Page: 21 of 46



EcoLog ERIS Database Findings					
EcoLog	Eindings			PSC ¹	
Map Key	Findings	Υ	N	Comments	
	TransCanada Pipelines LTD was listed as a waste generator (ON9514807) from 2003-2019. Wastes generated include paint/pigment/coating residues, specified inorganics, inorganic laboratory chemicals, aromatic solvents, aliphatic solvents, petroleum distillates, light fuels, heavy fuels, polymeric resins, halogenated solvents, halogenated pesticides, PCBs, oil skimmings and sludges, waste oils and lubricants, detergents/soaps, organic laboratory chemicals, organic acids, amines, non-halogenated pesticides, waste compressed gases, inorganic acid wastes, acid wastes, alkaline wastes, alkaline phosphates, sulphides. Bulk Transfer Systems Inc was listed as a waste generator (ON4242686) from 2006-2013. Wastes generated include waste oils and lubricants. Best Choice Express & Delivery, Ltd was listed as a waste generator (ON5280772) from 2007-2019. Wastes generated include waste oils and lubricants. National Helicopters Inc. was listed as a waste generator (ON5662739) from 2007-2019. Wastes generated include waste oils and lubricants. Toll Leasing Ltd. was listed as having an expired fuel storage tank on the property. Bulk Transfer Systems Inc. was listed as having one (1) single walled gasoline storage tank of 22,700 L capacity, one (1) single walled diesel storage tank of 45,400 L capacity. The tanks were installed in 1990. (previously MUSCILLO TRANSPORT LIMITED). TITAN DISPOSAL LTD. Received approval for a waste management system. 2030863 ONTARIO INC. was listed as a pesticide operator (approved in 2019).			Comments	
	Map Key	TransCanada Pipelines LTD was listed as a waste generator (ON9514807) from 2003-2019. Wastes generated include paint/pigment/coating residues, specified inorganics, inorganic laboratory chemicals, aromatic solvents, aliphatic solvents, petroleum distillates, light fuels, heavy fuels, polymeric resins, halogenated solvents, halogenated pesticides, PCBs, oil skimmings and sludges, waste oils and lubricants, detergents/soaps, organic laboratory chemicals, organic acids, amines, non-halogenated pesticides, waste compressed gases, inorganic acid wastes, acid wastes, alkaline wastes, alkaline phosphates, sulphides. Bulk Transfer Systems Inc was listed as a waste generated include waste oils and lubricants. Best Choice Express & Delivery, Ltd was listed as a waste generated include waste oils and lubricants. National Helicopters Inc. was listed as a waste generator (ON5682739) from 2007-2019. Wastes generated include waste oils and lubricants. Toll Leasing Ltd. was listed as having an expired fuel storage tank on the property. Bulk Transfer Systems Inc. was listed as having one (1) single walled gasoline storage tank of 22,700 L capacity, one (1) single walled diesel storage tank of 45,400 L capacity. The tanks were installed in 1990. (previously MUSCILLO TRANSPORT LIMITED). TITAN DISPOSAL LTD. Received approval for a waste management system.	TransCanada Pipelines LTD was listed as a waste generator (ON9514807) from 2003-2019. Wastes generated include paint/pigment/coating residues, specified inorganics, inorganic laboratory chemicals, aromatic solvents, aliphatic solvents, petroleum distillates, light fuels, heavy fuels, polymeric resins, halogenated solvents, halogenated pesticides, PCBs, oil skimmings and sludges, waste oils and lubricants, detergents/soaps, organic laboratory chemicals, organic acids, amines, non-halogenated pesticides, waste compressed gases, inorganic acid wastes, acid wastes, alkaline wastes, alkaline phosphates, sulphides. Bulk Transfer Systems Inc was listed as a waste generator (ON4242686) from 2006-2013. Wastes generated include waste oils and lubricants. Best Choice Express & Delivery, Ltd was listed as a waste generated include waste oils and lubricants. National Helicopters Inc. was listed as a waste generator (ON5662739) from 2007-2019. Wastes generated include waste oils and lubricants. Toll Leasing Ltd. was listed as having one (1) single walled gasoline storage tank of 22,700 L capacity, one (1) single walled diesel storage tank of 22,700 L capacity, one (1) single walled diesel storage tank of 45,400 L capacity, The tanks were installed in 1990. (previously MUSCILLO TRANSPORT LIMITED). TITAN DISPOSAL LTD. Received approval for a waste management system. 2030863 ONTARIO INC. was listed as a pesticide operator (approved in 2019).	TransCanada Pipelines LTD was listed as a waste generator (ON9514807) from 2003-2019. Wastes generated include paint/pigment/coating residues, specified inorganics, inorganic laboratory chemicals, aromatic solvents, aliphatic solvents, petroleum distillates, light fuels, heavy fuels, polymeric resins, halogenated solvents, halogenated pesticides, PCBs, oil skimmings and sludges, waste oils and lubricants, detergents/soaps, organic laboratory chemicals, organic acids, amines, non-halogenated pesticides, waste compressed gases, inorganic acid wastes, acid wastes, alkaline wastes, alkaline phosphates, sulphides. Bulk Transfer Systems Inc was listed as a waste generator (ON4242686) from 2006-2013. Wastes generated include waste oils and lubricants. Best Choice Express & Delivery, Ltd was listed as a waste generator (ON5280772) from 2007-2019. Wastes generated include waste oils and lubricants. National Helicopters Inc. was listed as a waste generator (ON5662739) from 2007-2019. Wastes generated include waste oils and lubricants. Toll Leasing Ltd. was listed as having an expired fuel storage tank on the property. Bulk Transfer Systems Inc. was listed as having one (1) single walled gasoline storage tank of 22,700 L capacity, one (1) single walled diesel storage tank of 45,400 L capacity. The tanks were installed in 1990. (previously MUSCILLO TRANSPORT LIMITED). TITAN DISPOSAL LTD. Received approval for a waste management system. 2030863 ONTARIO INC. was listed as a pesticide operator (approved in 2019).	

¹⁻ PSC – Potential Sources of Contamination

CA: Certificates of Approval; EASR: Environmental Activity and Sector Registry; EBR: Environmental Registry; ECA: Environmental Compliance Approval; EXP: List of Expired Fuels safety Facilities; FST: Fuel Storage Tank; FSTH: Fuel Storage Tank - Historic; GEN: Ontario Regulation 347 Waste Generators Summary; PES: Pesticide Register; PRT: Private and Retail Fuel Storage Tanks; RST: Retail Fuel Storage Tanks; SCT: Scott's Manufacturing Directory; SPL: Ontario Spills; WDS: Waste Disposal Sites – MOE CA Inventory.

4.4 Aerial Photographs

Aerial photographs were reviewed from an EcoLog ERIS search, which referenced several database searches. The available aerial photographs were reviewed on an approximate 5 to 15-year interval from the earliest available year (1946). The reviewed photographs are presented in Appendix C.

Client: R.V. Anderson Associates Limited

File No.: 28262-10

Date: May 8, 2020 Page: 22 of 46



The scale of the photographs did not permit a detailed study of the Site and surrounding properties; however, the following observations were made with respect to the presence of buildings and structures, and general land uses and activities on the Site and surrounding properties within the Phase I Study Area, as presented in Table C.

Table C: Observations of Aerial Photographs

Tuble 0.	Aerial Photograph Observations								
Year	Site	Surrounding Properties							
1946	Regional Road 50 within the Site alignment existed. The Site alignment appeared to be two lane road, with farmland and occasional residential dwellings in the Phase I Study Area.	Surrounding properties primarily consisted of agricultural lands, with associated farmhouses randomly distributed on both sides of Regional Road 50.							
1954	No significant changes observed since 1946.	No significant changes observed since 1946.							
1960	No significant changes observed since 1946.	Development was noted in the central region of the alignment to the west of the ROW, and in the southern region to the east of the ROW. The additional buildings appear to be residential dwellings.							
1974	Paving or widening of the lanes for Highway 50 appears to have occurred. Highway 50 appears to consist of 2 lanes	Some additional development was noted in the central region of the alignment to the east of the ROW, and in the southern region to the east of the ROW. The additional buildings appear to comprise industrial or commercial use. Additional areas appear to be cleared for future development.							
1985	No significant changes observed since 1974	Additional development was noted in the central region of the alignment to the east of the ROW, and in the southern region to the east of the ROW. The additional buildings appear to comprise industrial or commercial use. Additional areas appear to be cleared for future development.							
1995	Highway 50 appears to be widened from 2 to 4 lanes between the central portion and the northern limit of the Site at Healey Road. The southern portion of Site appears to remain a 2 lane road.	Residential buildings / farmhouses to the west of the ROW near the northern end of the alignment appear to have been replaced with industrial / commercial buildings. Additional development was noted in the central region to the east of the ROW that appeared to be for commercial / industrial uses. A helicopter landing pad and an apparent repair shop (confirmed during the Site visit) was located in the southeast quadrant of the Phase I Study Area.							
2005	The remaining portion of Highway 50 within the Site was widened to 4 lanes	A recently constructed car dealership was located near the southern limit of the Site to the east of the ROW.							
	(central portion to southern portion at Mayfield Road). The southern portion of the alignment was re-routed with an additional intersection constructed at Mayfield Road.	Additional commercial / industrial buildings were observed in the central portion of the Phase I Study Area to the east and west of the ROW.							
2015	No significant changes observed since 2005	The remaining farmland and undeveloped land appeared to be developed, primarily with commercial and industrial properties adjoining the Highway 50 ROW. Gas stations and auto repair shops were apparent, as well as vehicle and truck storage lots (commercial trucks and car dealerships).							
2018	No significant changes observed since 2005	No significant changes observed since 2015.							

Client: R.V. Anderson Associates Limited

File No.: 28262-10

Date: May 8, 2020

Page: 23 of 46



4.5 Municipal Land Use Plans

A review of the Region of Peel Official Generalized Land Uses Map from 2014 identified the southern portion of site (Mayfield Road) as the municipal boundary between the Town of Caledon to the north (the Site) and the City of Brampton to the south. Albion Vaughan Road was identified as the regional boundary between York Region to the east and Peel Region to the west. On this basis, the southeast portion of the Phase I Study Area exists within York Region which can be observed on Drawing 28262-2.

The Region of Peel 2014 Plan highlights the Site and Phase I Study Area as Commercial/Industrial Land Use, with residential land use to the northeast of the Phase I Study Area. The CP Rail line was identified on the Plan at the northern limit of the Phase I Study Area.

A review of the Town of Caledon Official Plan Schedule C Bolton Land Use Plan (2018) identified the Site and surrounding Phase I Study Area as a mix of primarily industrial and commercial land uses, with occasional residential and other land uses.

The Town of Caledon 2018 Plan identified the primary land use as industrial to the west of the Site within the Phase I Study Area. The Plan identified the majority of the industrial land as prestige industrial, and to a lesser extent, as general industrial. An area to the west of the Site and south of Healey Road was unidentified on the Plan, however, the Site Reconnaissance indicated that the area appeared to be commercial land use which included a Home Depot and other commercial shopping centres. The unidentified area to the south of McEwan Drive West was identified as several automotive dealership and maintenance facilities during the Site Reconnaissance.

A second unidentified area was located adjacent to the east of Highway 50 between approximately the CP Rail boundary near the northern portion of the Phase I Study Area and McEwan Drive to the south. This area was observed to consist of mixed industrial and commercial land use during the Site Reconnaissance which included Monterra Lumber, Home Hardware and several commercial shopping buildings. A central portion within this area was noted to be vacant land during the Site Reconnaissance.

Properties included in a narrow strip of land adjacent to the Site were identified in the Town of Caledon Plan as the Bolton Highway 50 Commercial Area which extends between Agrocrop Road and Hopecroft Road on the west of Highway 50, and between Parr Road and McEwan Drive East on the east side of Highway 50. Special Residential was designated on a small parcel of land adjacent to the east of Highway 50, between approximately Parr Road and Albion-Vaughan Road.

Client: R.V. Anderson Associates Limited Date: May 8, 2020 File No.: 28262-10 Page: 24 of 46



A small parcel of rural land use was identified near the southern end of the Site alignment, adjacent to the east of the Site. This area was identified as the location of Bolton Toyota during the Site Reconnaissance.

4.6 Topography, Hydrogeology, Geology

Based on the Atlas of Canada – Toporama:

- The Humber River meanders southeasterly approximately 1.9 km to the northeast of the Site.
- The grade of the road alignment gently rises from the south to the north. The road surface near Mayfield Road is at approximate Elevation 226 m and rises to approximate Elevation 238 m near the midway point of the Site. The surface of the road near Healey Road and the northern limit of the Site is at approximate Elevation 248 m.

A review of the Physiographic Regions of Southern Ontario (Figure 19, L. J. Chapman and D. F. Putnam's 1984 edition of the Physiography of Southern Ontario), Surficial Geology of Southern Ontario (Ontario Geological Survey 2010), and a Bedrock Geology map indicated that the northern portion of the Site is primarily located within the Physiographic Region of the South Slope, and the southern portion of the Site extends into the Peel Plain. Surficial soil deposits beneath the Site primarily consist of clay to silt-textured till that were derived from glaciolacustrine deposits or shale. The underlying bedrock typically consists of shale, limestone, dolostone and siltstone of the Georgian Bay Formation.

A general review of the water well information provided on MECP's Water Well Records database (https://www.ontario.ca/environment-and-energy/map-well-records) indicated that water levels historically existed between depths of approximately 21 m to 40 m below grade at wells that were screened between depths of approximately 45 m to 70 m below grade.

5 INTERVIEWS

No persons with detailed knowledge of the current or historical activities at the Site were available to interview by Thurber as part of the Phase I ESA.

Client: R.V. Anderson Associates Limited Date: May 8, 2020 File No.: 28262-10 Page: 25 of 46



6 SITE RECONNAISSANCE

6.1 General

A reconnaissance of the Site and Phase I Study Area was conducted on March 21, 2020 by a Thurber representative, Mr. John Zoldy, EIT. The Site visit was conducted after a general review of the historical records and targeted areas of the Site and the surrounding properties that may contribute to potential sources of contamination.

The Site Reconnaissance was documented with field notes and photographs. Select photographs (Photos 1 to 38) are included in Appendix D.

6.2 Limitations / Site Conditions

The Site Reconnaissance was conducted through observations of the Site and of surrounding properties from publicly accessible sidewalks and roadways. At the time of Site visit, the weather was generally clear and the ground surfaces in landscaped and paved areas were generally dry, with occasional damp areas.

Observation of underlying soil conditions were prevented on the Site and in the Phase I Study Area covered by asphalt, vegetation and buildings.

6.3 Interior Observations

No aboveground building structures existed on the Site alignment at the time of the Site Reconnaissance. Above ground structures exist within the Phase I Study Area, however access to these buildings was not provided to Thurber as an assessment of the interior of the "off-site" structures was beyond the scope of the Phase I ESA.

6.4 Exterior Observations

At the time of Site Reconnaissance, Highway 50 was observed to be a four-lane roadway that was paved with asphalt within the travelled portion of the ROW. Gravel shoulders and vegetated roadside ditches and swales generally existed on both the east and west sides of the road within the ROW. Surrounding properties within the Phase I Study Area were observed to be a mix of commercial and industrial land uses, as well as residential, institutional and farmland property uses.

Client: R.V. Anderson Associates Limited

File No.: 28262-10

Date: May 8, 2020 Page: 26 of 46



Properties adjacent to the Site were primarily observed to consist of commercial and industrial uses with multiple gas stations, autobody shops / car dealerships, manufacturing operations, commercial trucking terminals, retail stores and restaurants. To a lesser extent, some institutional and community properties including churches, schools and education centers were observed, as well as parkland, and some residential and agricultural properties near the east limits of the Phase I Study Area.

Stormwater ponds with associated multi-use paths also existed with the Phase I Study Area, as well as a CP Rail corridor (industrial uses) that was observed to the north of the Site near the northern portion of the Phase I Study Area. The rail corridor was oriented in an east-west direction and extended beneath a bridge/overpass structure for Highway 50. High volumes of rail traffic were observed at the time of Site Reconnaissance.

6.4.1 Observations of Surrounding Properties

At the time of Site Reconnaissance, the Site and Phase I Study Area generally consisted of commercial, industrial land uses with occasional residential and institutional land uses.

Institutional properties were observed at the following locations:

- 12495 Highway 50 Connect Church
- 1 Loring Drive Countryside Montessori & Private School
- 3 Loring Drive Kingdom Hall of Jehovah's Witnesses

Various educational and learning centers were also identified within commercial units located along Highway 50, Parr Avenue and McEwan Drive.

The following commercial and industrial land uses which may be considered as potential sources of contamination within the Phase I Study Area included:

- 12833 Highway 50 Monterra Lumber Mills Ltd. And United Lumber Home Hardware (Photo 12 and 13); stockpiled treated wood, and fuel / propane storage tanks.
- 12760 Highway 50 The Home Depot (Photo 11); machinery and stockpiled materials.
- 12621 Highway 50 Speedy Glass (Photo 18) and other associated automotive repair shops and car dealerships.
- 12585 Highway 50 NAPA AUTOPRO; automotive repair shop.
- 12553 Highway 50 Vince's Auto Body; automotive repair shop.

 Client:
 R.V. Anderson Associates Limited
 Date: May 8, 2020

 File No.:
 28262-10
 Page: 27 of 46



- 12543 Highway 50 Midas; automotive repair shop (shown in Photo 24).
- 12525 Highway 50 The Auto Show (Photo 24); automotive repair shop and parking / storage of a large number of vehicles.
- 12500 Highway 50 Pickard Lane Leasing Car dealership and service of used cars.
- 12476 Highway 50 Esso Gas Station (Photo 25).
- 12473 Highway 50 Cella Auto; automotive repair shop.
- 12435 Highway 50 Caledon Chrysler Dodge Jeep Ram; car sales and automotive repair.
- 12420 Highway 50 Bolton Cadillac, Chevrolet, GMC; car sales and automotive repair.
- 12393 Highway 50 Enterprise Rent-A-Car (Photo 33); vehicle storage and repairs, building and property were previously used as a gas station and automotive repair shop.
- 12343 Highway 50 Top Lift Enterprises; heavy machinery sales, repair and storage.
- 12275 Highway 50 Cruise Canada RV Rentals & Sales; sales storage and repair of RVs.
- 12249 Highway 50 Duro-Shed and U-Haul; metal fabrication and storage and repair of cars, trucks and trailers.
- 12182 Highway 50 -Shell Gas Station (Photo 34 and 35).
- 11221 Highway 50 Car-Pool parking lot and bus station.
- 15 Healey Road Active Green + Ross Tire and Automotive Centre (Photo 3).
- 55 Healey Road Commercial building with multiple tenants including an electric motor shop, electrical supply store and car detailing and spraying shop.
- 60 Healey Road Commercial building with multiple tenants including a valve manufacturing company, vehicle restoration shop, and Krown rust-proof vehicle spraying.
- 64 Healey Road Commercial building with multiple tenants including TransCanada Pipelines, Maratek Environmental and Recycling, RJS Metal Precision. Large loading doors were noted at each unit (Photo 10).
- 68 Healey Road Commercial building with multiple tenants including Big Bark Graphics and Printing. Large loading doors were noted at each unit.
- 71 Healey Road Danmar Construction was observed. Multiple large pieces of construction machinery were stored in the rear lot of the property.
- 73 Healey Road Green Valley Woodworking Ltd. Shop observed.
- 77 Healey Road Big M Steel metal fabrication shop observed.
- 750 Hardwick Road Cooper equipment rental was observed. Multiple large pieces of construction equipment and fuel storage containers were observed. (Photo 7).

 Client:
 R.V. Anderson Associates Limited
 Date: May 8, 2020

 File No.:
 28262-10
 Page: 28 of 46



- 760 Hardwick Road Viper Precision machine shop was observed (Photo 6).
- 770 Hardwick Road Bolton Tire Sales (Photo 4). Automotive tire and repair shop.
- 780 Hardwick Road a commercial / industrial building was observed with large loading doors (Photo 5). Historically used as a metal fabrication shop.
- 10 McEwan Drive National Iron Works was observed at the rear of the building, with large loading / garage doors. Possible metals and molds fabrications (Photo 15).
- 14 McEwan Drive Fastenal and the National Marine Manufacturers Association of Canada were observed at the rear of the building (Photo 16). Possible marine service and manufacturing.
- 59 McEwan Drive Canadian Tire Gas Station, fuel storage tanks and a large propane re-filling tank were observed (Photo 17).
- 99 McEwan Drive Canadian Tire store and associated vehicle service garage were noted (Photo 19).
- 5 Loring Drive Technical Mold Services Inc. was listed as a manufacturer of molds.
- 50 Commercial Road Armstrong Propane was observed to have multiple above ground storage tanks for fuels and propane gas. Multiple fuel tanker trucks were observed (Photo 21).
- 2 Industrial Road Used car dealership and apparent car repair shops were observed.
- 4 Industrial Road EVOLVE apparel was observed which may include printing, paints and dyes.
- 55 Industrial Road Tru-Spark tooling and Heading sales were observed. The property appears to be used as a metal fabricating shop.
- 109 Industrial Road Region of Peel Hazardous Waste Facility and Recycling Center (Photo 22).
- 8850 George Bolton Parkway Rafat General Contracting (Photo 28).
- 8865 George Bolton Parkway Princess Auto and Master Mechanics Automotive repair shop (Photo 26).
- 8885 George Bolton Parkway CarQuest Auto Parts.
- 8895 George Bolton Parkway Oil Changers (Photo 27) automotive repair and lubrication shop.
- 10 Simona Drive Ford Dealership with associated repair shop.
- 30 Simona Drive Fleetex Transport, commercial trucking facility and warehouse.

 Client:
 R.V. Anderson Associates Limited
 Date: May 8, 2020

 File No.:
 28262-10
 Page: 29 of 46



- 65 Pillsworth Road Honda dealership and associated automotive repair centre (Photo 32).
- 69 Pillsworth Road Hyundai dealership and associated automotive repair centre (Photo 32).
- 70 Pillsworth Road Pactiv trucking terminal and warehouse (Photo 29).
- 71 Pillsworth Road Nissan dealership and associated automotive repair centre (Photo 32).
- 86 Pillsworth Road A large commercial warehouse and trucking terminal was observed.
 A large pad-mounted transformer and possible generator were observed (Photo 30) to the south of the building in the central portion of the yard.
- 99 Pillsworth Road an apparent warehouse and commercial trucking facility were observed.
- 100 Agrocrop Road Agrocrop Exports was observed. Facility appeared to be a warehouse with associated commercial trucking activities.
- 11339 Albion Vaughan Road trucking terminals, truck repair centres, bulk container rentals, above ground storage tanks and helicopter garage, maintenance and fuel were observed (Photo 36 and 37).
- 12050 Albion Vaughan Road Toyota dealership and associated automotive repair centre (Photo 38).
- 12080 Albion Vaughan Road Kia dealership and associated automotive repair centre (Photo 38).

6.4.2 Topographic, Geologic, and Hydrogeologic Conditions

The grade of the road alignment gently rises from approximate Elevation 226 m near Mayfield Road and the southern portion of the Site to approximate Elevation 248 m near Healey Road and the northern limit of the Site. To the west of Highway 50 near the southern portion of the Site, the ground surface rises approximately 3 m from approximately Elevation 228 m to Elevation 231 m indicating a possible cut or fill placement.

The stratigraphy within the Site is anticipated to include finer textured silt and clay till deposits that would generally be representative of the South Slope and Peel Plain Physiographic Regions, as indicated in Section 4.7.

The underlying bedrock typically consists of shale, limestone, dolostone and siltstone of the Georgian Bay Formation.

Client: R.V. Anderson Associates Limited Date: May 8, 2020 File No.: 28262-10 Page: 30 of 46



In general, surface water is anticipated to follow the topographic contours and flow southerly, or infiltrate into the ground. Regionally, the groundwater flow direction is also anticipated to be southerly following the general slope of the regional topography.

6.4.3 Utilities and Sewage Works

Generally, overhead utility lines were observed that included hydro lines, telecommunication lines and streetlights / light standards. Evidence of buried utilities was also observed in the form of pad transformers, manholes, hand wells and valve chambers. Possible underground utilities in the Phase I Study Area include hydro, telecommunications, watermains, sanitary sewers, storm sewers, and natural gas.

Hydro poles with random pole-mounted transformers (Photo's 1, 2, 4 and 25) generally existed along the west side of the Site alignment with occasional lateral overhead crossings.

Sanitary sewer manholes were observed at various locations along the Site alignment and Phase I Study Area, indicating that sanitary sewers likely connect and service the commercial and industrial properties within the Phase I Study Area and the residential subdivision between Highway 50 and Albion Vaughan Road. The rural residential houses that exist in the southern portion of the Site are likely serviced by private septic systems (and private water wells).

Fire hydrants were observed at various locations within the Phase I Study Area. The presence of the fire hydrants indicates that the area is likely serviced by municipal water supply.

Stormwater culverts were observed along the east and west ditch lines of the Site where intersecting roads and/or private driveways crossed the ROW to connect to Highway 50, and along the roads throughout the commercial and industrial areas which convey surface water (Photo 23 and 31). At the time of the Site visit, water was visible within the majority of the drainage ditches and swales along the Site alignment. A culvert also crossed beneath Highway 50 from the northwest corner of the George Bolton Parkway intersection to the south east.

6.4.4 Wells

Various monitoring wells with protective casings were observed on properties and roadways within the Phase I Study Area. The monitoring wells were generally located on private properties or were considered privately owned and therefore were not assessed.

 Client:
 R.V. Anderson Associates Limited
 Date: May 8, 2020

 File No.:
 28262-10
 Page: 31 of 46



A review of the MECP's Water Well Records database (https://www.ontario.ca/environment-and-energy/map-well-records) identified multiple wells within the Phase I Study Area, generally for monitoring / observation use and domestic water supply.

No drinking water wells were observed on the Site or on surrounding properties during the Site Reconnaissance, however the EcoLog ERIS report identified 93 wells within the Phase I Study Area. Thirty-three of the 93 listed wells were reported as being used for water supply for domestic, commercial or industrial uses.

6.4.5 Stained Materials

Pavement stains that are typical of roadways were noted on the asphalt along the road, particularly near the intersections. Otherwise, significant staining was not observed on the Site alignment, or on exposed portions of adjoining properties along the Site alignment and within the Phase I Study Area.

No staining or evidence of spills were observed near the railway line that crossed the Phase I Study Area in an east-west direction to the north of the Site. However, the ground surface in the adjacent ditches near the crossing was covered by grass and other vegetation which limited an assessment of the ground conditions.

6.4.6 Stressed Vegetation

The health of the surrounding vegetation could not be ascertained at the time of the Site visit due to the dormant winter weather conditions.

6.4.7 Fill

As indicated in Section 4.1, the preliminary findings of a concurrent geotechnical investigation identified fill materials beneath the asphalt pavement structure along the Site alignment. In addition, fill materials likely exist within the rail corridor near the northern portion of the Site.

Otherwise, fill materials were not evident or observed on adjacent lands during the Site visit, except for off-site locations on undeveloped properties where apparent illegal dumping or stockpiling of construction debris has occurred. In addition, fill may have possibly been placed on an adjacent property near the southern portion of the Site and to the west of Highway 50 where the ground surface rises approximately 3 m.

 Client:
 R.V. Anderson Associates Limited
 Date: May 8, 2020

 File No.:
 28262-10
 Page: 32 of 46



6.4.8 Watercourses, Ditches, or Standing Water

Roadside ditches and/or swales generally existed along both sides of the Site alignment. The ditches were covered with grass, vegetation and shrubs, however, gabion stones lined portions of the east ditch at culvert or head wall inlets and outlets.

Two stormwater management ponds were observed within the Phase I Study Area during the Site Reconnaissance. One stormwater management pond was observed in the southern portion of Study Area, to the north of 86 Pillsworth Road. The second pond was located to the east and adjacent to the Site near the intersection of George Bolton Parkway and Highway 50 that appeared to receive stormwater runoff from ditches aligning Highway 50.

6.4.9 Roads, Parking Facilities, and Rights of Way

Highway 50 consisted of an asphalt paved four-lane road with gravel shoulders and associated grass or vegetated ditches. No parking facilities existed along the Site alignment, however parking existed for the adjacent commercial, industrial, residential and institutional properties.

A ROW for a CP Rail line existed approximately 400 m to the north of the Healey Road and Highway 50 intersection.

A public parking facility was located to the south of the Site, which is used for car pooling as well as a facility to access public transportation. Several large, private vehicle parking lots were observed within the Phase I Study Area ,including lots owned by car dealerships, rental facilities, and institutions.

6.5 Hazardous Materials / Waste Disposal

Maratek Environmental was listed as a waste disposal site at 60 Healey Road and 64 Healey Road. During the Site Reconnaissance waste transfer trucks were observed at the locations (Photo 10).

The Region of Peel operates a hazardous waste and recycling facility at 109 Industrial Road (Photo 22). Several large waste disposal bins, drums and containers were observed at the property.

Client: R.V. Anderson Associates Limited Date: May 8, 2020 File No.: 28262-10 Page: 33 of 46



6.6 Aboveground and Underground Storage Tanks

Aboveground storage tanks were observed at the following locations within the Phase I Study Area:

- 12833 Highway 50 United Lumber Home Hardware (Photo 12); propane storage and refilling tanks.
- 59 McEwan Drive Canadian Tire Gas Station (Photo 17); propane storage and re-filling tanks.
- 8850 George Bolton Parkway Rafat General Contracting (Photo 28); several fuel storage tanks and mobile truck and trailer fuel storage tanks were observed.
- 11339 Albion Vaughan Road Total RUBIA lube center and trucking terminal was observed to have a large diesel aboveground storage tank (Photo 36).
- 11339 Albion Vaughan Road Two above ground storage tanks and a mobile fuel storage truck were observed at National Helicopters (Photo 37).
- 50 Commercial Road Armstrong Propane was observed to have 10 aboveground fuel storage tanks of unknown volume or content. Various propane and fuel tanks were visible in the yard as well as many fuel transferring trucks (Photo 21).

Underground fuel storage tanks (USTs) would exist at the gas station locations listed below:

- 59 McEwant Drive Canadian Tire Gas Station
- 12476 Highway 50 Esso Gas Station
- 12182 Highway 50 Shell Gas Station

In addition, storage silos were observed at Monterra Lumber Mills (Photo 13) north of the Highway 50 and Healey Road intersection.

6.7 Storage Containers and Unidentified Substances

Two storage containers of unidentified substances were observed at 12182 Highway 50 – Shell Gas Station (Photo 35). Two plastic drums were observed near the locations of the underground storage tanks with an apparent dyed liquid stored. A pump was visible that appeared to remove liquid from an observation well near the fuel storage tanks and discharged directly to a catch basin within the gas station driveway.

 Client:
 R.V. Anderson Associates Limited
 Date: May 8, 2020

 File No.:
 28262-10
 Page: 34 of 46



6.8 Odours

No unusual odours were noted at the Site or within the Phase I Study Area during the Site Reconnaissance.

6.9 Potable Water Supply

No potable water supply wells were observed on the Site Alignment during the Site Reconnaissance. However, water well information provided in the EcoLog ERIS report identified 93 wells within the Phase I Study Area. Of the 93 wells listed, 33 were reported as being used for water supply for domestic, commercial or industrial uses.

Multiple fire hydrants and apparent water valves for underground water infrastructure were noted during the Site Reconnaissance.

6.10 Special Attention Items

A survey of special attention items, and designated and hazardous substances [i.e. acrylonitrile, arsenic, asbestos, benzene, coke oven emissions, ethylene oxide, isocyanates, lead, mercury, silica, vinyl chloride and polychlorinated biphenyls (PCBs), mould, ozone depleting substances, radon, and urea formaldehyde foam insulation] was not carried out for purposes of this Phase I ESA.

However, silica should be anticipated in concrete structures, asphalt and granular materials, asbestos may be found in some asphaltic concrete pavements, and benzene may be encountered from a release of petroleum hydrocarbons or from contamination from an adjacent property.

Various pole-mounted and green pad-mounted transformers were observed within the Site ROW and on surrounding properties within the Phase I Study Area. Due to the large Site area, each transformer within the Study Area was not assessed and documented. It is unknown if PCB's were contained in the pole or pad-mounted transformers. However, vegetation near the observed transformers appeared healthy and generally no staining was observed on the transformers and poles/pads beneath the transformers.

7 FINDINGS

The Phase I ESA consisted of a desktop review and summary of available historical records obtained through EcoLog ERIS aerial photographs, Google Earth imagery, geologic maps, and

Client: R.V. Anderson Associates Limited Date: May 8, 2020 File No.: 28262-10 Page: 35 of 46



an EcoLog ERIS search which included city directories, and federal, provincial and private environmental databases. The Site Reconnaissance included a visual assessment of the Site and of the Phase I Study Area from publicly accessible locations.

The collected information was used to assess and evaluate past and present uses, conditions and activities at the Site and within the Phase I Study Area to identify potential sources of contamination that may impact the subsurface conditions along the Site alignment and the proposed construction works. Based on an evaluation of the criteria provided in Section 3.0, current and historical activities within the Phase I Study Area that may be contributors to potential sources of contamination at the Site were evaluated. The results are provided in Table D and presented on Drawing 28262-4.

Table D: Summarized Contributors to Potential Sources of Contamination (PSC)

No.	PSC Location	Source of Records	Findings	Contaminants of Potential Concern (COPCs)	Potential Impacted On-Site Location	Rationale for PSC Determination	Relative Potential for Impact
1	Entire Site Alignment	Site Visit Aerial Photos	-Application of de-icing salts -Possible vehicle releases -Unknown quality of possible fill material below roadway	M&I, PHCs, BTEX, VOCs, PAHs	Entire Site	Impacts from migration of salts, vehicle releases on existing roads and unknown environmental quality of fill materials	High
2	11221 Hwy 50	City Directory Site Visit	-Autobody shop	M&I, PHCs, BTEX, VOCs, PAHs	South portion of Site	PSC is proximal to the Site	Low (to the South of the Site)
3	12182 Hwy 50	EcoLog ERIS Site Visit	-Fuel storage tanks (gasoline) -Gas station	M&I, PHCs, BTEX, VOCs,	Portion of Site adjacent to property	PSC is adjacent to the Site	High
4	12249 Hwy 50	City Directory Site Visit	-Metal fabrication -Autobody shop	M&I, PHCs, BTEX, VOCs, PAHs	Portion of Site adjacent to property	PSC is adjacent to the Site	High
5	12275 Hwy 50	City Directory EcoLog ERIS Site Visit	-Autobody shop -One fuel Storage tank	M&I, PHCs, BTEX, VOCs, PAHs	Portion of Site adjacent to property	PSC is adjacent to the Site	High
6	12295 Hwy 50	City Directory EcoLog ERIS	-Possible pharmaceutical manufacturing and bulk storage of chemicals	M&I, PHCs, BTEX, VOCs,	Portion of Site adjacent to property	PSC is adjacent to the Site	High

Client: R.V. Anderson Associates Limited

File No.: 28262-10

Date: May 8, 2020 Page: 36 of 46



No.	PSC Location	Source of Records	Findings	Contaminants of Potential Concern (COPCs)	Potential Impacted On-Site Location	Rationale for PSC Determination	Relative Potential for Impact
			-One fuel storage tank				
7	12343 Hwy 50	City Directory EcoLog ERIS Site Visit	-Autobody shop -Repairing of heavy machinery	M&I, PHCs, BTEX, VOCs, PAHs	Portion of Site adjacent to property	PSC is adjacent to the Site	High
8	12373 Hwy 50	EcoLog ERIS	-Spill (2L of gasoline)	M&I, PHCs, BTEX	Portion of Site adjacent to property	PSC is adjacent to the Site	Low (small quantity)
9	12393 Hwy 50	City Directory EcoLog ERIS Site Visit	-Gas station -UST (gasoline and diesel) -Autobody shop	M&I, PHCs, BTEX, VOCs, PAHs	Portion of Site adjacent to property	PSC is adjacent to the Site	High
10	12420 Hwy 50	City Directory Site Visit	-Autobody shop	M&I, PHCs, BTEX, VOCs, PAHs	Portion of Site adjacent to property	PSC is adjacent to the Site	High
11	12435 Hwy 50	City Directory Site Visit	-Autobody shop	M&I, PHCs, BTEX, VOCs, PAHs	Portion of Site adjacent to property	PSC is adjacent to the Site	High
12	12473 Hwy 50	Site Visit	-Autobody shop	M&I, PHCs, BTEX, VOCs, PAHs	Portion of Site adjacent to property	PSC is adjacent to the Site	High
13	12476 Hwy 50	EcoLog ERIS Site Visit	-Fuel storage tanks (gasoline and diesel) -Gas station	M&I, PHCs, BTEX, VOCs, PAHs	Portion of Site adjacent to property	PSC is adjacent to the Site	High
14	12500 Hwy 50	EcoLog ERIS Site Visit	-Possible vehicle sales, rental lot and servicing	M&I, PHCs, BTEX, VOCs, PAHs	Portion of Site adjacent to property	PSC is adjacent to the Site	High
15	12525 Hwy 50	City Directory EcoLog ERIS Site Visit	-Autobody shop -Possible construction laydown yard	M&I, PHCs, BTEX, VOCs, PAHs	Portion of Site adjacent to property	PSC is adjacent to the Site	High
16	12543 Hwy 50	City Directory EcoLog ERIS Site Visit	-Autobody shop	M&I, PHCs, BTEX, VOCs, PAHs	Portion of Site adjacent to property	PSC is adjacent to the Site	High
17	12553 Hwy 50	City Directory EcoLog ERIS Site Visit	-Autobody shop -Commercial painting	M&I, PHCs, BTEX, VOCs, PAHs	Portion of Site adjacent to property	PSC is adjacent to the Site	High

File No.: 28262-10

Date: May 8, 2020 Page: 37 of 46



No.	PSC Location	Source of Records	Findings	Contaminants of Potential Concern (COPCs)	Potential Impacted On-Site Location	Rationale for PSC Determination	Relative Potential for Impact
18	12563 Hwy 50	City Directory	-Truck Centre	M&I, PHCs, BTEX, VOCs, PAHs	Portion of Site adjacent to property	PSC is adjacent to the Site	High
19	12585 Hwy 50	Site Visit	-Autobody shop	M&I, PHCs, BTEX, VOCs, PAHs	Portion of Site adjacent to property	PSC is adjacent to the Site	High
20	12599 Hwy 50	City Directory	-Autobody shop	M&I, PHCs, BTEX, VOCs, PAHs	Portion of Site adjacent to property	PSC is adjacent to the Site	High
21	12612 Hwy 50	City Directory EcoLog ERIS	-Autobody shop -Possible Glass Manufacturing -Commercial printing -Spill (1100 L of non-PCB mineral oil, 2015)	M&I, PHCs, BTEX, VOCs, PAHs	Portion of Site adjacent to property	PSC is adjacent to the Site	High
22	12621 Hwy 50	City Directory Site Visit	-Autobody shop	M&I, PHCs, BTEX, VOCs, PAHs	Portion of Site adjacent to property	PSC is adjacent to the Site	High
23	Hwy 50, south of Healey Road	ERIS	- Evidence of petroleum product within a bell manhole (2006)	M&I, PHCs, BTEX, VOCs, PAHs,	Portion of Site adjacent to conduit	PSC is adjacent to the Site	Moderate
24	12833 Hwy 50	City Directory EcoLog ERIS Site Visit	-Autobody shop -Bulk storage of preserved wood products	M&I, PHCs, BTEX, VOCs, PAHs, OC Pesticides,	Portion of Site adjacent to property	PSC is adjacent to the Site	High
25	100 Agrocrop Road	EcoLog ERIS Site Visit	-Warehouse and truck terminal	M&I, PHCs, BTEX, VOCs, PAHs	Portion of Site adjacent to property	PSC is adjacent to the Site	Moderate (< 5 years)
26	11339 Albion Vaughan Road	City Directory EcoLog ERIS Site Visit	-Autobody shop -Truck Centre -Maintenance of aviation vehicles -Bulk storage of chemicals and petroleums -Fuel storage tanks -Pesticides vendor and operator	M&I, PHCs, BTEX, VOCs, PAHs, OC Pesticides,	Portion of Site adjacent to property	Property is located in the inferred upgradient direction from the Site.	Moderate (cross/down gradient)

File No.: 28262-10

Date: May 8, 2020 Page: 38 of 46



No.	PSC Location	Source of Records	Findings	Contaminants of Potential Concern (COPCs)	Potential Impacted On-Site Location	Rationale for PSC Determination	Relative Potential for Impact
27	12050 Albion Vaughan Road	Site Visit	Autobody shop	M&I, PHCs, BTEX, VOCs, PAHs	Portion of Site adjacent to property	Property is located in the inferred upgradient direction from the Site.	High
28	12080 Albion Vaughan Road	Site Visit	Autobody shop	M&I, PHCs, BTEX, VOCs, PAHs	Portion of Site adjacent to property	Property is located in the inferred upgradient direction from the Site.	High
29	50 Commerc ial Road	Site Visit	-Fuel storage tanks and trucks	M&I, PHCs, BTEX, VOCs, PAHs	Portion of Site west of the property	Property is located in the inferred upgradient direction from the Site.	Low (Beyond Study Area)
30	8841 George Bolton Parkway	EcoLog ERIS	-Manufacturing (prefabricated wood buildings, small electrical appliances and other general- purpose machinery)	M&I, PHCs, BTEX, VOCs, PAHs	Portion of Site east of the property	Property is located in the inferred upgradient direction from the Site.	Low (Limit of Study Area)
31	8850 George Bolton Parkway	EcoLog ERIS Site Visit	-Waste management system -Truck centre	M&I, PHCs, BTEX, VOCs, PAHs, PCBs	Portion of Site east of the property	Property is located in the inferred upgradient direction from the Site.	Low (Limit of Study Area)
32	8865 George Bolton Parkway	Site Visit	-Autobody shop	M&I, PHCs, BTEX, VOCs, PAHs	Portion of Site east of the property	Property is located in the inferred upgradient direction from the Site.	Low
33	8885/889 5 George Bolton Parkway	Site Visit	-Autobody shop	M&I, PHCs, BTEX, VOCs, PAHs	Portion of Site east of the property	Property is located in the inferred upgradient direction from the Site.	High
34	730 Hardwick Road	EcoLog ERIS	-Food manufacturing	M&I, PHCs, BTEX, VOCs,	Portion of Site south of the property	Property is located in the inferred upgradient direction from the Site.	Moderate

File No.: 28262-10

Date: May 8, 2020 Page: 39 of 46



No.	PSC Location	Source of Records	Findings	Contaminants of Potential Concern (COPCs)	Potential Impacted On-Site Location	Rationale for PSC Determination	Relative Potential for Impact
35	750 Hardwick Road	EcoLog ERIS Site Visit	-Repair and maintenance of heavy machinery -Fuel storage containers	M&I, PHCs, BTEX, VOCs, PAHs	Portion of Site south of the property	Property is located in the inferred upgradient direction from the Site.	High
36	760 Hardwick Road	City Directory Site Visit	-Possible wood treating and bulk storage of preserved wood products -Metal Fabrication	M&I, OC Pesticides, PHCs, BTEX, PAHs, VOCs	Portion of Site south of the property	Property is located in the inferred upgradient direction from the Site.	High
37	770 Hardwick Road	City Directory Site Visit	-Autobody shop	M&I, PHCs, BTEX, VOCs, PAHs	Portion of Site south of the property	Property is located in the inferred upgradient direction from the Site.	High
38	780 Hardwick Road	City Directory EcoLog ERIS Site Visit	-Metal fabrication -Spill (30 L of motor oil)	M&I, PHCs, BTEX, VOCs, PAHs	Portion of Site south of the property	Property is located in the inferred upgradient direction from the Site.	High
39	790 Hardwick Road	EcoLog ERIS Site Visit	-Manufacturing of wood products -Machine shop	M&I, PHCs, BTEX, VOCs, PAHs, OC Pesticides	Portion of Site south of the property	Property is located in the inferred upgradient direction from the Site.	High
40	15 Healey Road	City Directory Site Visit	-Autobody shop	M&I, PHCs, BTEX, VOCs, PAHs	Portion of Site east of the property	Property is located in the inferred upgradient direction from the Site.	High
41	55 Healey Road	City Directory EcoLog ERIS Site Visit	-Autobody shop -Manufacturing (electrical and electronic equipment, plastics, and chemicals) -Truck centre -Painting and coating operations -Fire	M&I, PHCs, BTEX, VOCs, PAHs	Portion of Site east of the property	Property is located in the inferred upgradient direction from the Site.	Moderate

File No.: 28262-10

Date: May 8, 2020 Page: 40 of 46



No.	PSC Location	Source of Records	Findings	Contaminants of Potential Concern (COPCs)	Potential Impacted On-Site Location	Rationale for PSC Determination	Relative Potential for Impact
42	60 Healey Road	City Directory EcoLog ERIS	-Manufacturing (possible plastics, chemicals, and dyes) -Autobody shop -Metal fabrication -Waste disposal Site	M&I, PHCs, BTEX, VOCs, PAHs, PCBs	Portion of Site east of the property	Property is located in the inferred upgradient direction from the Site.	Low (Limit of Study Area)
43	64 Healey Road	City Directory EcoLog ERIS Site Visit	-Manufacturing (possible concrete and cement, boat, cosmetics, and plastics) -Autobody shop -Repair of marine vehicles -Wood treatment and bulk storage of preserved wood products -Waste disposal site -Metal fabrication - Photo chemical spill	M&I, PHCs, BTEX, VOCs, PAHs, PCBs, OC Pesticides	Portion of Site east of the property	Property is located in the inferred upgradient direction from the Site.	Low (Beyond Limit of Study Area)
44	68 Healey Road	City Directory EcoLog ERIS Site Visit	-Manufacturing (electronic equipment, glass, and metal products) -Electricity generation -Commercial printing	M&I, PHCs, BTEX, VOCs, PAHs, PCBs	Portion of Site east of the property	Property is located in the inferred upgradient direction from the Site.	Low (Beyond Limit of Study Area)
45	69 Healey Road	EcoLog ERIS	-Scrap metal yard	M&I, PHCs, BTEX, VOCs, PAHs	Portion of Site east of the property	Property is located in the inferred upgradient direction from the Site.	Low (Limit of Study Area)
46	71 Healey Road	Site Visit	-Construction contractor's yard	M&I, PHCs, BTEX, VOCs, PAHs	Portion of Site east of the property	Property is located in the inferred upgradient direction from the Site.	Low (Limit of Study Area)

File No.: 28262-10

Date: May 8, 2020 Page: 41 of 46



No.	PSC Location	Source of Records	Findings	Contaminants of Potential Concern (COPCs)	Potential Impacted On-Site Location	Rationale for PSC Determination	Relative Potential for Impact
47	73 Healey Road	EcoLog ERIS Site Visit	-Wood working shop with paint spray booth	M&I, PHCs, BTEX, VOCs, PAHs	Portion of Site east of the property	Property is located in the inferred upgradient direction from the Site.	Low (Limit of Study Area)
48	77 Healey Road	Site Visit	-Metal fabrication	M&I, PHCs, BTEX, VOCs	Portion of Site east of the property	Property is located in the inferred upgradient direction from the Site.	Low (Limit of Study Area)
49	81 Healey Road	EcoLog ERIS	-Metal fabrication	M&I, PHCs, BTEX, VOCs	Portion of Site east of the property	Property is located in the inferred upgradient direction from the Site.	Low (Limit of Study Area)
50	2 Industrial Road	City Directory EcoLog ERIS Site Visit	-Possible wood treatment and bulk storage of preserved wood products -Truck centre -Autobody shop -Spill (530 L of diesel fuel)	M&I, PHCs, BTEX, VOCs, PAHs, OC Pesticides	Portion of Site west of the property	Property is located in the inferred upgradient direction from the Site.	High
51	4 Industrial Road	City Directory EcoLog ERIS Site Visit	-Truck centre -Waste management -Apparel manufacturing - Waste oil furnace	M&I, PHCs, BTEX, VOCs, PAHs, PCBs	Portion of Site west of the property	Property is located in the inferred upgradient direction from the Site.	Low (Limit of Study Area)
52	7 Industrial Road	EcoLog ERIS	-Fuel storage tank	M&I, PHCs, BTEX, VOCs,	Portion of Site west of the property	Property is located in the inferred upgradient direction from the Site.	Moderate
53	12 Industrial Road	City Directory	-Metal fabrication -Manufacturing (exercised equipment)	M&I, PHCs, BTEX, VOCs	Portion of Site west of the property	Property is located in the inferred upgradient direction from the Site.	Low (Beyond Limit of Study Area)
54	55 Industrial Road	City Directory EcoLog ERIS Site Visit	-Manufacturing (glass, metals, and industrial tools)	M&I, PHCs, BTEX, VOCs	Portion of Site west of the property	Property is located in the inferred up- gradient	Low (Limit of Study Area)

File No.: 28262-10

Date: May 8, 2020 Page: 42 of 46



No.	PSC Location	Source of Records	Findings	Contaminants of Potential Concern (COPCs)	Potential Impacted On-Site Location	Rationale for PSC Determination	Relative Potential for Impact
						direction from the Site.	
55	109 Industrial Road	EcoLog ERIS Site Visit	-Waste disposal site -Hazardous waste facility and recycling center	M&I, PHCs, BTEX, VOCs, PAHs, PCBs	Portion of Site west of the property	Property is located in the inferred upgradient direction from the Site.	Moderate (Limit of Study Area)
56	5 Loring Drive	EcoLog ERIS Site Visit	-Manufacturing of industrial molds	M&I, PHCs, BTEX, VOCs, PAHs	Portion of Site east of the property	Property is located in the inferred upgradient direction from the Site.	Low (Limit of Study Area)
57	10 McEwen Drive W	City Directory EcoLog ERIS Site Visit	-Metal fabrication -Autobody shop -Manufacturing and bulk storage of paints / coatings -Manufacturing (carbon and graphite products, electronic components and industrial machinery, soap and cleaning compounds)	M&I, PHCs, BTEX, VOCs, PAHs	Portion of Site east of the property	Property is located in the inferred upgradient direction from the Site.	High
58	14 McEwen Drive W	Site Visit	-Possible chemicals and marine services and manufacturing	M&I, PHCs, BTEX, VOCs, PAHs	Portion of Site east of the property	Property is located in the inferred upgradient direction from the Site.	Low (Limit of Study Area)
59	59 McEwen Drive E	EcoLog ERIS Site Visit	-Underground fuel storage tanks (gasoline and diesel) -Gas station	M&I, PHCs, BTEX, VOCs	Portion of Site west of the property	Property is located in the inferred upgradient direction from the Site.	High
60	99 McEwan Drive E	EcoLog ERIS Site Visit	-Fuel storage tank (gasoline and diesel) -Autobody shop	M&I, PHCs, BTEX, VOCs, PAHs	Portion of Site west of the property	Property is located in the inferred upgradient direction from the Site.	High
61	21 Parr Boulevard	EcoLog ERIS	-Possible bulk storage of paints and coatings	M&I, PHCs, BTEX, VOCs, PAHs	Portion of the Site adjacent to	Property is located adjacent to the Site.	Moderate

File No.: 28262-10

Date: May 8, 2020 Page: 43 of 46



No.	PSC Location	Source of Records	Findings	Contaminants of Potential Concern (COPCs)	Potential Impacted On-Site Location	Rationale for PSC Determination	Relative Potential for Impact
					the property		
62	65 Pillsworth Road	Site Visit	-Autobody shop	M&I, PHCs, BTEX, VOCs, PAHs	Portion of Site east of the property	Property is located in the inferred upgradient direction from the Site.	High
63	69 Pillsworth Road	Site Visit	-Autobody shop	M&I, PHCs, BTEX, VOCs, PAHs	Portion of Site east of the property	Property is located in the inferred upgradient direction from the Site.	High
64	70 Pillsworth Road	EcoLog ERIS	-Manufacturing of electric products -Trucking terminal	M&I, PHCs, BTEX, VOCs, PAHs	Portion of Site east of the property	Property is located in the inferred upgradient direction from the Site.	Low (Limit of Study Area)
65	71 Pillsworth Road	Site Visit	-Autobody shop	M&I, PHCs, BTEX, VOCs, PAHs	Portion of Site east of the property	Property is located in the inferred upgradient direction from the Site.	High
66	77 Pillsworth Road	EcoLog ERIS	-Manufacturing of fabric products	M&I, PHCs, BTEX, VOCs	Portion of Site east of the property	Property is located in the inferred upgradient direction from the Site.	High
67	86 Pillsworth Drive	EcoLog ERIS Site Visit	-Spill (15 L of diesel, 2011) -Trucking terminal -Use of Transformer	M&I, PHCs, BTEX, VOCs, PAHs, PCBs	Portion of Site east of the property	Property is located in the inferred upgradient direction from the Site.	Low (Limit of Study Area)
68	99 Pillsworth Road	Site Visit	-Trucking facility	M&I, PHCs, BTEX, VOCs, PAHs	Portion of Site east of the property	Property is located in the inferred upgradient direction from the Site.	Low (Limit of Study Area)
69	10 Simona Drive	Site Visit	-Autobody shop	M&I, PHCs, BTEX, VOCs, PAHs	Portion of Site east of the property	Property is located in the inferred upgradient direction from the Site.	High
70	30 Simona Drive	Site Visit	-Truck Centre	M&I, PHCs, BTEX, VOCs, PAHs	Portion of Site east of	Property is located in the inferred	Low (Limit of Study Area)

File No.: 28262-10

Date: May 8, 2020 Page: 44 of 46



No.	PSC Location	Source of Records	Findings	Contaminants of Potential Concern (COPCs)	Potential Impacted On-Site Location	Rationale for PSC Determination	Relative Potential for Impact
					the property	upgradient direction from the Site.	
71	Hwy 50 and McEwan Drive	EcoLog ERIS	-Spill (15 L of engine oil, 2008)	M&I, PHCs, BTEX, PAHs	Portion of Site adjacent to property	Property is located in the inferred upgradient direction from the Site with drainage ditches connected to the Site.	Moderate
72	Hwy50 and Mayfield Road	EcoLog ERIS	-Spill (10 L of diesel)	M&I, PHCs, BTEX	Portion of Site adjacent to property	Property is located in the inferred upgradient direction from the Site with drainage ditches connected to the Site.	Moderate
73	Albion Vaughan Road and Mayfield Road	EcoLog ERIS	-Spill (unknown amount of transformer oil, 1992)	M&I, PHCs, BTEX, PAHs, PCBs	Portion of Site adjacent to property	Property is located in the inferred upgradient direction from the Site with drainage ditches connected to the Site.	High
74	Industrial Road, East of Hwy 50	EcoLog ERIS	-Spill (15 L of hydraulic oil, 1996)	M&I, PHCs, BTEX, PAHs	Portion of Site west of the property	Property is located in the inferred upgradient direction from the Site with drainage ditches connected to the Site.	Low (Limit of Study Area)
75	George Bolton Parkway at Hwy 50	EcoLog ERIS	-Spill (80 L of diesel fuel, 2011) -Spill (100 L of hydraulic oil, 2018)	M&I, PHCs, BTEX, PAHs	Portion of Site adjacent to property	Property is located in the inferred upgradient direction from the Site with drainage ditches connected to the Site.	High

File No.: 28262-10

Date: May 8, 2020 Page: 45 of 46



8 CONCLUSIONS

Based on the review and evaluation of information obtained for the Phase I ESA, potential sources of contamination were identified at 75 locations on the Site alignment and within the Phase I Study Area.

The historical and current contributors to potential sources of contamination at the Site generally involved the on-site presence of fill materials, typical vehicle spills within roadways and parking lots and the application of de-icing salts for the purposes of traffic and pedestrian safety.

A total of 74 potential sources of contamination were identified within the surrounding area that may have the potential for migration of contaminants onto the Site. The potential sources included gas stations; car dealerships and service garages; vehicle repair / autobody shops; vehicle storage/parking; car washes; underground and aboveground fuel storage tanks; transformers; printing and paint shops; releases of oils (fuel / hydraulic / motor / transformers / transmission), diesel and gasoline fuels, photography chemicals and possibly coolant and antifreeze; multiple waste generators; lumber suppliers / factory / mills with potential wood preservation; chemical suppliers; testing laboratories; maintenance operations (equipment / vehicles); and the manufacturing of various products (energy wires / cables, measuring, medical and controlling devices, pharmaceuticals and medicine, concrete materials, testing and measuring equipment, machinery, computer equipment, magnetic / optical media, chemical products, stationary products, and transformers).

Forty-one of the potential sources of contamination were evaluated as a high risk for potential impact to the subsurface conditions underlying the Site.

The contaminants of potential concern associated with the potential sources of contamination generally included metals and inorganics, petroleum hydrocarbons (PHCs), benzene, toluene, ethylbenzene and xylenes (BTEX), polycyclic aromatic hydrocarbons (PAHs), volatile organic compounds (VOCs), polychlorinated biphenyls (PCBs) and organochlorine (OCs) pesticides.

A subsurface investigation involving sampling and analysis of soil and groundwater within the excavation depths for the proposed construction works would be required to confirm or refute the potential for contamination of the subsurface conditions underlying the Site.

Client: R.V. Anderson Associates Limited Date: May 8, 2020 File No.: 28262-10 Page: 46 of 46



STATEMENT OF LIMITATIONS AND CONDITIONS

1. STANDARD OF CARE

This Report has been prepared in accordance with generally accepted engineering or environmental consulting practices in the applicable jurisdiction. No other warranty, expressed or implied, is intended or made.

2. COMPLETE REPORT

All documents, records, data and files, whether electronic or otherwise, generated as part of this assignment are a part of the Report, which is of a summary nature and is not intended to stand alone without reference to the instructions given to Thurber by the Client, communications between Thurber and the Client, and any other reports, proposals or documents prepared by Thurber for the Client relative to the specific site described herein, all of which together constitute the Report.

IN ORDER TO PROPERLY UNDERSTAND THE SUGGESTIONS, RECOMMENDATIONS AND OPINIONS EXPRESSED HEREIN, REFERENCE MUST BE MADE TO THE WHOLE OF THE REPORT. THURBER IS NOT RESPONSIBLE FOR USE BY ANY PARTY OF PORTIONS OF THE REPORT WITHOUT REFERENCE TO THE WHOLE REPORT.

3. BASIS OF REPORT

The Report has been prepared for the specific site, development, design objectives and purposes that were described to Thurber by the Client. The applicability and reliability of any of the findings, recommendations, suggestions, or opinions expressed in the Report, subject to the limitations provided herein, are only valid to the extent that the Report expressly addresses proposed development, design objectives and purposes, and then only to the extent that there has been no material alteration to or variation from any of the said descriptions provided to Thurber, unless Thurber is specifically requested by the Client to review and revise the Report in light of such alteration or variation.

4. USE OF THE REPORT

The information and opinions expressed in the Report, or any document forming part of the Report, are for the sole benefit of the Client. NO OTHER PARTY MAY USE OR RELY UPON THE REPORT OR ANY PORTION THEREOF WITHOUT THURBER'S WRITTEN CONSENT AND SUCH USE SHALL BE ON SUCH TERMS AND CONDITIONS AS THURBER MAY EXPRESSLY APPROVE. Ownership in and copyright for the contents of the Report belong to Thurber. Any use which a third party makes of the Report, is the sole responsibility of such third party. Thurber accepts no responsibility whatsoever for damages suffered by any third party resulting from use of the Report without Thurber's express written permission.

5. INTERPRETATION OF THE REPORT


- a) Nature and Exactness of Soil and Contaminant Description: Classification and identification of soils, rocks, geological units, contaminant materials and quantities have been based on investigations performed in accordance with the standards set out in Paragraph 1. Classification and identification of these factors are judgmental in nature. Comprehensive sampling and testing programs implemented with the appropriate equipment by experienced personnel may fail to locate some conditions. All investigations utilizing the standards of Paragraph 1 will involve an inherent risk that some conditions will not be detected and all documents or records summarizing such investigations will be based on assumptions of what exists between the actual points sampled. Actual conditions may vary significantly between the points investigated and the Client and all other persons making use of such documents or records with our express written consent should be aware of this risk and the Report is delivered subject to the express condition that such risk is accepted by the Client and such other persons. Some conditions are subject to change over time and those making use of the Report should be aware of this possibility and understand that the Report only presents the conditions at the sampled points at the time of sampling. If special concerns exist, or the Client has special considerations or requirements, the Client should disclose them so that additional or special investigations may be undertaken which would not otherwise be within the scope of investigations made for the purposes of the Report.
- b) Reliance on Provided Information: The evaluation and conclusions contained in the Report have been prepared on the basis of conditions in evidence at the time of site inspections and on the basis of information provided to Thurber. Thurber has relied in good faith upon representations, information and instructions provided by the Client and others concerning the site. Accordingly, Thurber does not accept responsibility for any deficiency, misstatement or inaccuracy contained in the Report as a result of misstatements, omissions, misrepresentations, or fraudulent acts of the Client or other persons providing information relied on by Thurber. Thurber is entitled to rely on such representations, information and instructions and is not required to carry out investigations to determine the truth or accuracy of such representations, information and instructions.
- c) Design Services: The Report may form part of design and construction documents for information purposes even though it may have been issued prior to final design being completed. Thurber should be retained to review final design, project plans and related documents prior to construction to confirm that they are consistent with the intent of the Report. Any differences that may exist between the Report's recommendations and the final design detailed in the contract documents should be reported to Thurber immediately so that Thurber can address potential conflicts.
- d) Construction Services: During construction Thurber should be retained to provide field reviews. Field reviews consist of performing sufficient and timely observations of encountered conditions in order to confirm and document that the site conditions do not materially differ from those interpreted conditions considered in the preparation of the report. Adequate field reviews are necessary for Thurber to provide letters of assurance, in accordance with the requirements of many regulatory authorities.

6. RELEASE OF POLLUTANTS OR HAZARDOUS SUBSTANCES

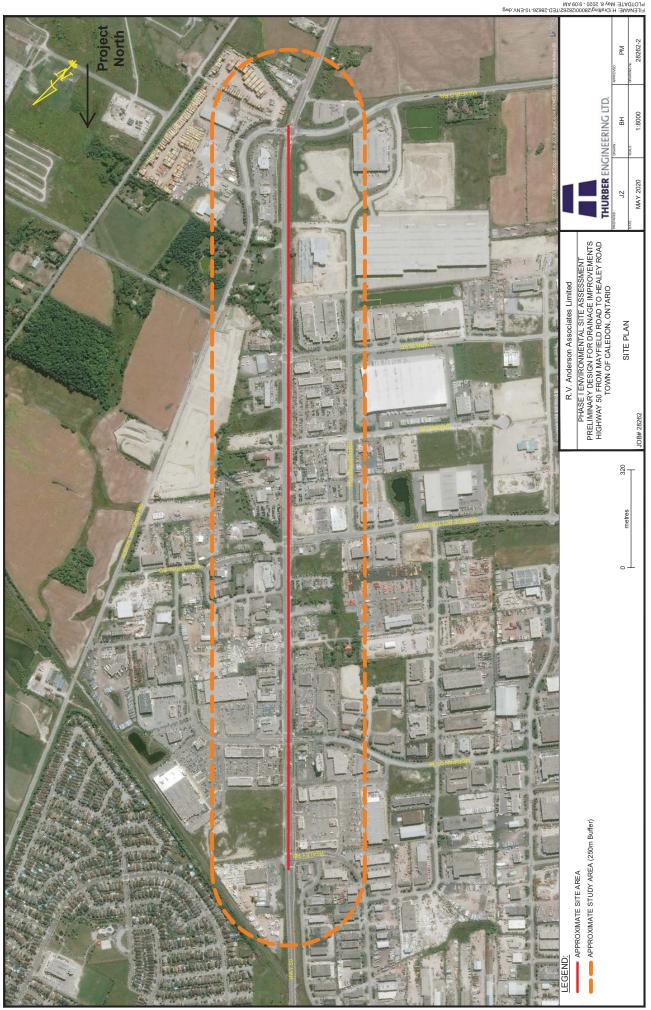
Geotechnical engineering and environmental consulting projects often have the potential to encounter pollutants or hazardous substances and the potential to cause the escape, release or dispersal of those substances. Thurber shall have no liability to the Client under any circumstances, for the escape, release or dispersal of pollutants or hazardous substances, unless such pollutants or hazardous substances have been specifically and accurately identified to Thurber by the Client prior to the commencement of Thurber's professional services.

7. INDEPENDENT JUDGEMENTS OF CLIENT

The information, interpretations and conclusions in the Report are based on Thurber's interpretation of conditions revealed through limited investigation conducted within a defined scope of services. Thurber does not accept responsibility for independent conclusions, interpretations, interpolations and/or decisions of the Client, or others who may come into possession of the Report, or any part thereof, which may be based on information contained in the Report. This restriction of liability includes but is not limited to decisions made to develop, purchase or sell land.

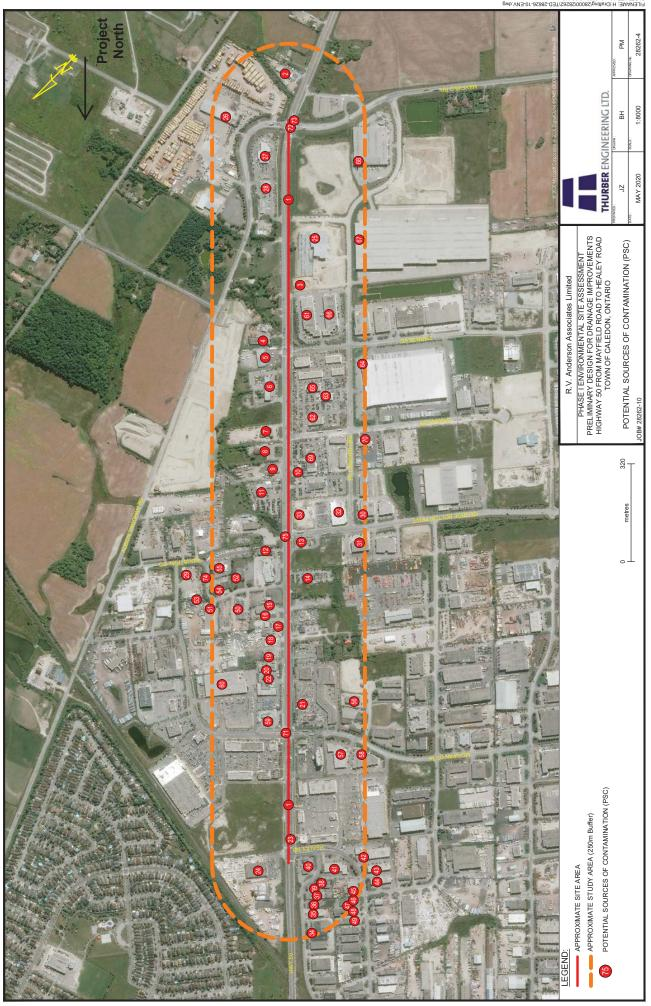






APPROXIMATE SITE AREA

--- APPROXIMATE STUDY AREA (250m Buffer)







Project Property: Highway 50, Bolton, ON

Report Type: City Directory
Order No: 20200206257

Information Source: Polk's York Region, Ontario Criss Cross Directory & Polk's

Halton/Peel Regions, Ontario Criss Cross Directory

Date Completed: 12/02/2019

Environmental Risk Information Services

A division of Glacier Media Inc. 1.866.517.5204 | info@erisinfo.com | erisinfo.com

City Directory Information Source

Polk's York Region, Ontario Criss Cross Directory

& Polk's Halton/Peel Regions, Ontario Criss Cross Directory

PROJECT NUMBER: 20200206257	
Site Address:	Highway 50, Bolton, ON
Year: 1999 / 2000	
Site Listing:	-No Site Address
Adjacent Properties:	
Highway 50 (Queen Street South) (11220-12835)	-All Residential
(11220-12033)	11221-Boltonview Dodge Chrysler Jeep
	-Hermann Motors
	12249-Great Canadian Solid Wood Furniture Co
	-King Furniture Services
	-Leaside Sheet Metal Inc
	-Rom-Tal Mechanical Inc
	12275-Cruise Canada Motorcycle Rentals
	-Cruise Canada TV Rental & Sales
	-TV Depot Discount Motorhome Sales Centre
	12280-Tormina
	12295-YMCA of Greater Toronto – Bolton
	-Albion Radiology Associates



- -Attogram Corp
- -Bolton After Hours Clinic
- -Bolton Medical Centre Ltd
- -Bolton Medical Centre Pharmacy Ltd
- -Caledon Residential Community Association
- -Echo 20 Home Care Inc
- -Gamma North Peel Lab.
- -Gamma-Dynacare Medical Labs.
- -Global Golf Management Inc
- -Headwaters Consultants Clinic
- -Lasermed
- -Lisgar Construction Co
- -The Bolton Centre For Women's Health
- -Worldland Developments Inc
- 12343-Caledon Equipment Sales & Rental Ltd
- 12388-Bolton Carpet & Interiors
- -Camden Carpet & Interiors
- -Carpet Bargain Centre
- 12393-Renegade Gas Bar
- 12420-Cedar Hills Pontiac Buick Cadillac Inc
- 12435-Fines Fines Ford Mercury Sales Ltd
- 12465-Motor Home Vacations
- 12473-King Cross Contracting Ltd
- 12474-Solmar Homes Inc
- 12495-Caesar's Banquet & Convention Centre Ltd
- 12500-Diversified Resourceful Solutions Inc
- -Mister Beer & Wine



-Carpet Barn 12525-Bia Trailers 12543-Preferred Auto Collision Centre Ltd 12553-Vince's Auto Body 12563-CMH Motorhome Rentals & Sales 12596-Tim Horton Donuts 12599-Northpoint Motors Ltd 12612-Bellissimo Furniture Ltd -Café Saporito Social Club -Carlson Wagonlit Travel -Dollar Plus Bargain Centre -Family Optical -Frolicking Fish & Chips Restr. -McDonald's Restr. -Northwest Holdings -PJ's Bar & Grill -Royal Insurance Canada -Royal Le Page Real Estate Services Ltd -Song's Convenience -Stillo's Wine Supplies & Gifts Inc -Tan Haus Ltd -Tour Golf & Active Wear -Apple Auto Glass -Bargain Tire Auto Centres -Gargain Transmission -Dollar Truck Rentals -Hencal Communications



	-Mac Mat Leasing & Sales
	12833-Home Hardware Building Centre
	-Monterra Lumber Mills
	-Peel Automotive
	-Peel Auto. Industrial
	-UAP Auto Parts
	-United Lumber Home Hardware
Albion Vaughn Road (11330-12200)	-All Residential
	11339-Bolton Truck Parts & Service
	-Bulk Transfer-Vaughan
	-Columbus Building Systems Ltd
	-National Helicopters Inc
	-New Way Services
	-Tank Truck Transport Inc
	-Transcanada Pipe Lines Ltd
	-Transportation Services Co
Cuddles Court (All)	-Street Not Listed
George Bolton Parkway (8850-8900)	-Street Not Listed
Hardwick Road (750-780)	760-Lewis Novelties & Woodworkers
	770-Beverly Tire
	-Bolton Tire
	-Ontario Satellite & Antenna Inc



Healey Road (1-70)	-All Residential
	**United Van Lines Canada Ltd
	15-Celeste Accounting Services
	-Coldwell Banker Results realty Ltd
	-Firestone Tire and Automotive Centres
	-Sheardown Auto Tire & Glass
	-State Farm Insurance Companies
	55-Cae Express
	-Cheap Skate's Sports
	-Chez Thrift Outlet
	-DLD Automotive Services
	-Killam Auto Centre
	-Phelan Brothers Electrical Distributors Ltd
	-Red's Performance Motorcycles & Snowmobiles
	-Trinsta Designs Inc
	60-Albion Rental & Repair
	-CVM Valve MFG Inc
	-Hammersteel Rustorations
	-Maratek Environmental Inc
	-Party Magic Rental & Sales
	-Tan-Mach Equipment Ltd
	-Tanco Chemicals Ltd
	64-Caledon Brew & Wine Centre Ltd
	-RJS Metal Precision
	68-Accurate Courier Service
	-Bolton Electric Co Inc
	-Deboer Tool
	<u> </u>



	-Flexopedic Mattress Inc
	-Lemm Enterprises Ltd
	-Sesco Interiors Inc
	-Syntec Process Equipment Ltd
	-United Partition Sales
	-Watts Electrical Supplies
Hopcroft Road (30-75)	-All Residential
Industrial Road (1-100)	**Headings Sales & Consultants td
	-Tru-Spark Tooling
	2-Carmen Contracting Ltd
	-Trendway Transportation Services Inc
	-Bolton Bingo
	3-Skyview Bowling Lanes
	4-Hi-Tek Engineered Design Transportation Inc
	-Reflex Fitness Centre
	-Vast Trailer Rentals Inc
	55-Northern Aluminum & Glass Co
7600 Kirby Road	-Address Not Listed
McEwen Road East (1-60)	-Street Not Listed
McEwen (Drive) Road West (1-15)	10-Carquest Auto Parts
	-Carquest Canada Ltd
	-Catholic Technology Ltd
	<u> </u>



	-Corrosion Free of North America
	-Do It Industries
	-Itech Core Inc
	-McCreary & Assoc.
	-Nam Sys Inc
	-Nut-Z-Lube of North American
	-Passcorr Cathodic System Ltd
	-Wanna Winna Inc
	-Morra Sandra
Mayfield Road (9750-9810)	-No Listings Within Radius
Morra Avenue (All)	-Street Not Listed
Parr Boulevard (1-35)	-Street Not Listed
Pillsworth Road (50-90)	-Street Not Listed
Simona Drive (1-50)	-Street Not Listed
Tormore Road (All)	-Street Not Listed
PROJECT NUMBER: 20200206257	
Site Address:	Highway 50, Bolton, ON

-Carraudit Canada Ltd



Year: 1994

Site Listing:	-No Site Address
Adjacent Properties:	
Highway 50 (Queen Street South)	-All Residential
(11220-12835)	12249-King Furniture Services
	12295-Aboard World Trading Corp.
	-Albion Radiology Associates
	-Attogram Corp
	-Bolton Medical Centre Ltd
	-Bolton Medical Centre Pharmacy Ltd
	-Gamma North Peel Lab.
	12343-Gimme Shelter Ltd
	12368-Carpet Barn
	12420-Cedar Hills Pontiac Buick Cadillac Inc
	12435-Fines Fines Ford Mercury Sales Ltd
	-Webster's Restaurant
	12473-King Cross Contracting Ltd
	12500-Apple Auto Glass
	12525-Convenient Car & Truck Rental & Leasing
	12543-Big Boys Toys
	12553-Vince's Auto Body
	12563-U-Haul Co Ltd
	12621-Northpoint Motors Ltd
	12833-Home Hardware Stores
	-Monterta Lumber Mills



Albion Vaughn Road (11330-12200)	-All Residential
	11339-Bolton Truck Parts & Service
	-Columbus Building Systems Ltd
	-Muscillo Transport Ltd
	-National Helicopters Inc
	-Superb Driver Service Ltd
Cuddles Court (All)	-Street Not Listed
George Bolton Parkway (8850-8900)	-Street Not Listed
Hardwick Road (750-780)	-Street Not Listed
Healey Road (1-70)	-All Residential
	15-Coldwell Banker Results Realty Ltd
	-Firestone Tire and Automotive Centres
	-Hencal Enterprises
	-Sheardown Auto Glass
	55-Bolton Gear & Bearings
	-Chez Thrift Outlet
	-Exploranium G S Ltd
	-Georbon Transportation Services Inc
	-Phelan Brothers Electrical Distributors Ltd
	-Sign Solutions Ltd
	-Soundworks Unlimited
	60-Albion Rental & Repair



-Hammersteel Rustorations -Jasnic MFG Ltd -New Image Kitchens -Pasta for You -Tan-Mach Equipment Ltd -Tanco Chemicals Ltd 64-Imperial Threaded Products Ltd -Marantha Environmental Services Inc -Maratek Environmental Inc -Mr Beer U Brew -Mr Submarine -RJS Metal Precision 68-Accurate Courier Service -Bolton Electric Co Inc -Signature Finishing -Syntec Process Equipment Ltd Hopcroft Road (30-75) -All Residential Industrial Road (1-100) **Headings Sales & Consultants td -Tru-Spark Tooling 2-Carmen Contracting Ltd -Celeste Accounting Services -Double T Crane Rental Ltd		-Greater Toronto Fireplaces & Facings
-New Image Kitchens -Pasta for You -Tan-Mach Equipment Ltd -Tanco Chemicals Ltd 64-Imperial Threaded Products Ltd -Marantha Environmental Services Inc -Maratek Environmental Inc -Mr Beer U Brew -Mr Submarine -RJS Metal Precision 68-Accurate Courier Service -Bolton Electric Co Inc -Signature Finishing -Syntec Process Equipment Ltd Hopcroft Road (30-75) -All Residential **Headings Sales & Consultants td -Tru-Spark Tooling 2-Carmen Contracting Ltd -Celeste Accounting Services		-Hammersteel Rustorations
-Pasta for You -Tan-Mach Equipment Ltd -Tanco Chemicals Ltd 64-Imperial Threaded Products Ltd -Marantha Environmental Services Inc -Maratek Environmental Inc -Mr Beer U Brew -Mr Submarine -RJS Metal Precision 68-Accurate Courier Service -Bolton Electric Co Inc -Signature Finishing -Syntec Process Equipment Ltd Hopcroft Road (30-75) -All Residential **Headings Sales & Consultants td -Tru-Spark Tooling 2-Carmen Contracting Ltd -Celeste Accounting Services		-Jasnic MFG Ltd
-Tan-Mach Equipment Ltd -Tanco Chemicals Ltd 64-Imperial Threaded Products Ltd -Marantha Environmental Services Inc -Maratek Environmental Inc -Mr Beer U Brew -Mr Submarine -RJS Metal Precision 68-Accurate Courier Service -Bolton Electric Co Inc -Signature Finishing -Syntec Process Equipment Ltd Hopcroft Road (30-75) -All Residential **Headings Sales & Consultants td -Tru-Spark Tooling 2-Carmen Contracting Ltd -Celeste Accounting Services		-New Image Kitchens
-Tanco Chemicals Ltd 64-Imperial Threaded Products Ltd -Marantha Environmental Services Inc -Maratek Environmental Inc -Mr Beer U Brew -Mr Submarine -RJS Metal Precision 68-Accurate Courier Service -Bolton Electric Co Inc -Signature Finishing -Syntec Process Equipment Ltd Hopcroft Road (30-75) -All Residential **Headings Sales & Consultants td -Tru-Spark Tooling 2-Carmen Contracting Ltd -Celeste Accounting Services		-Pasta for You
64-Imperial Threaded Products Ltd -Marantha Environmental Services Inc -Maratek Environmental Inc -Mr Beer U Brew -Mr Submarine -RJS Metal Precision 68-Accurate Courier Service -Bolton Electric Co Inc -Signature Finishing -Syntec Process Equipment Ltd Hopcroft Road (30-75) -All Residential **Headings Sales & Consultants td -Tru-Spark Tooling 2-Carmen Contracting Ltd -Celeste Accounting Services		-Tan-Mach Equipment Ltd
-Marantha Environmental Services Inc -Maratek Environmental Inc -Mr Beer U Brew -Mr Submarine -RJS Metal Precision 68-Accurate Courier Service -Bolton Electric Co Inc -Signature Finishing -Syntec Process Equipment Ltd Hopcroft Road (30-75) -All Residential **Headings Sales & Consultants td -Tru-Spark Tooling 2-Carmen Contracting Ltd -Celeste Accounting Services		-Tanco Chemicals Ltd
-Maratek Environmental Inc -Mr Beer U Brew -Mr Submarine -RJS Metal Precision 68-Accurate Courier Service -Bolton Electric Co Inc -Signature Finishing -Syntec Process Equipment Ltd Hopcroft Road (30-75) -All Residential **Headings Sales & Consultants td -Tru-Spark Tooling 2-Carmen Contracting Ltd -Celeste Accounting Services		64-Imperial Threaded Products Ltd
-Mr Beer U Brew -Mr Submarine -RJS Metal Precision 68-Accurate Courier Service -Bolton Electric Co Inc -Signature Finishing -Syntec Process Equipment Ltd Hopcroft Road (30-75) -All Residential **Headings Sales & Consultants td -Tru-Spark Tooling 2-Carmen Contracting Ltd -Celeste Accounting Services		-Marantha Environmental Services Inc
-Mr Submarine -RJS Metal Precision 68-Accurate Courier Service -Bolton Electric Co Inc -Signature Finishing -Syntec Process Equipment Ltd Hopcroft Road (30-75) -All Residential **Headings Sales & Consultants td -Tru-Spark Tooling 2-Carmen Contracting Ltd -Celeste Accounting Services		-Maratek Environmental Inc
-RJS Metal Precision 68-Accurate Courier Service -Bolton Electric Co Inc -Signature Finishing -Syntec Process Equipment Ltd Hopcroft Road (30-75) -All Residential **Headings Sales & Consultants td -Tru-Spark Tooling 2-Carmen Contracting Ltd -Celeste Accounting Services		-Mr Beer U Brew
68-Accurate Courier Service -Bolton Electric Co Inc -Signature Finishing -Syntec Process Equipment Ltd Hopcroft Road (30-75) -All Residential **Headings Sales & Consultants td -Tru-Spark Tooling 2-Carmen Contracting Ltd -Celeste Accounting Services		-Mr Submarine
-Bolton Electric Co Inc -Signature Finishing -Syntec Process Equipment Ltd Hopcroft Road (30-75) -All Residential **Headings Sales & Consultants td -Tru-Spark Tooling 2-Carmen Contracting Ltd -Celeste Accounting Services		-RJS Metal Precision
-Signature Finishing -Syntec Process Equipment Ltd Hopcroft Road (30-75) -All Residential **Headings Sales & Consultants td -Tru-Spark Tooling 2-Carmen Contracting Ltd -Celeste Accounting Services		68-Accurate Courier Service
-Syntec Process Equipment Ltd Hopcroft Road (30-75) -All Residential **Headings Sales & Consultants td -Tru-Spark Tooling 2-Carmen Contracting Ltd -Celeste Accounting Services		-Bolton Electric Co Inc
Hopcroft Road (30-75) -All Residential **Headings Sales & Consultants td -Tru-Spark Tooling 2-Carmen Contracting Ltd -Celeste Accounting Services		-Signature Finishing
Industrial Road (1-100) **Headings Sales & Consultants td -Tru-Spark Tooling 2-Carmen Contracting Ltd -Celeste Accounting Services		-Syntec Process Equipment Ltd
Industrial Road (1-100) **Headings Sales & Consultants td -Tru-Spark Tooling 2-Carmen Contracting Ltd -Celeste Accounting Services		
-Tru-Spark Tooling 2-Carmen Contracting Ltd -Celeste Accounting Services	Hopcroft Road (30-75)	-All Residential
-Tru-Spark Tooling 2-Carmen Contracting Ltd -Celeste Accounting Services		
2-Carmen Contracting Ltd -Celeste Accounting Services	Industrial Road (1-100)	**Headings Sales & Consultants td
-Celeste Accounting Services		-Tru-Spark Tooling
		2-Carmen Contracting Ltd
-Double T Crane Rental Ltd		-Celeste Accounting Services
		-Double T Crane Rental Ltd
-T & F Construction Equipment Rentals Ltd		-T & F Construction Equipment Rentals Ltd
3-Skyview Bowling Lanes		3-Skyview Bowling Lanes



	55-Alfa Consultants Ltd
7600 Kirby Road	-Address Not Listed
McEwen Road East (1-60)	-Street Not Listed
Wichwell Road Last (1-00)	-Street Not Listed
McEwen (Drive) Road West (1-15)	10-Catholic Technology Ltd
	-Carraudit Canada Ltd
	-Filebank
	-Interim Waste Authority
	-International Tele Film
	-McCreary & Assoc.
	-Northwest Holdings
	-Passcorr Cathodic System Ltd
	-Tony Grant S Automotive Ltd
Mayfield Road (9750-9810)	-No Listings Within Radius
, , ,	
Mayer Avenue (AII)	Church Net Listed
Morra Avenue (All)	-Street Not Listed
Parr Boulevard (1-35)	-Street Not Listed
Pillsworth Road (50-90)	-Street Not Listed
Simona Drive (1-50)	-Street Not Listed
Tormore Road (All)	-Street Not Listed



PROJECT NUMBER: 20200206257	
Site Address:	Highway 50, Bolton, ON
Year: 1989	
Site Listing:	-No Site Address
Adjacent Properties:	
Highway 50 (Queen Street South)	-All Residential
(11220-12835)	12295-Albion Radiology Associates
	-BCB Electronic Sales Ltd
	-Bolton Medical Centre Ltd
	-Country Pool And Patio
	-Gamma North Peel Lab.
	-Doctor's Office
	-Mtr Associates Insurance Brokers Ltd
	-Scave Investments Ltd (Job Site)
	-Strictly Fishing
	12473-King Cross Contracting Ltd
	-Delmond Construction Co Ltd
	12500-Snobs Fashion Ltd
Albion Vaughn Road (11330-12200)	-Street Not Listed
Cuddles Court (All)	-Street Not Listed
<u> </u>	I .



George Bolton Parkway (8850-8900)	-Street Not Listed
Hardwick Road (750-780)	760-Lewis Novelties & Woodworkers
	770-All-Stick Label Ltd
	780-Rexdale Iron Works Ltd
Healey Road (1-70)	-All Residential
	**United Van Lines Canada Ltd
	15-Bolton Roofing acct. dept
	-Carmen Construction Ltd
	-Fuller Jenks Landau
	-McCreary McCreary Munday Insurance
	-Sheardown Tire Ltd
	55-Barthorpes Auto Service
	-Bolton Gear & Bearings
	-Exploranium G S Ltd
	-Mike Austin S Master Mechanics
	-Phelan Brothers Electrical Distributors Ltd
	-R A Henderson Transit Ltd
	-Sign Solutions Ltd
	-Ziebart Auto-Truck Rustproofing
	60-Albion Rental & Repair
	-Caledon Cleancar
	-Guildmark Frame Inc
	-Hammersteel Rustorations
	-Locke H K



	I
	-Namaar enterprises Inc Plant
	-Tan-Mach Equipment Ltd
	-Tricana Food Ltd
	64-A MW Woodworking Ltd
	-Caledon Precision Tooling Ltd
	-Formgen Corp
	-Identification Technologies of Canada
	-Sun-Glo Household Products Inc
	-Sweet Things Inc
	68-Belco Electric Supply
	-Delta Glass Ltd
Hopcroft Road (30-75)	-Street Not Listed
Industrial Road (1-100)	**Bolton Builders Supplies
	**Headings Sales & Consultants Ltd
	**Skyview Bowling Lanes
	2-Alltech Structural Wood Components Ltd
	12-Tye-Sil Corp
7600 Kirby Road	-Address Not Listed
McEwen Road East (1-60)	-Street Not Listed
McEwen Road West (1-15)	-Street Not Listed
Mayfield Road (9750-9810)	-Street Not Listed



Morra Avenue (All)	-Street Not Listed	
Parr Boulevard (1-35)	-Street Not Listed	
Pillsworth Road (50-90)	-Street Not Listed	
Simona Drive (1-50)	-Street Not Listed	
Tormore Road (All)	-Street Not Listed	

PROJECT NUMBER: 20200206257	
Site Address:	Highway 50, Bolton, ON
Year: 1984	
Site Listing:	-No Site Address
Adjacent Properties:	
Highway 50 (Queen Street South) (11220-12835)	12295-North Peel Laboratories
Albion Vaughn Road (11330-12200)	-Street Not Listed
Cuddles Court (All)	-Street Not Listed



George Bolton Parkway (8850-8900)	-Street Not Listed
Hardwick Road (750-780)	760-Lewis Novelties & Woodworkers
	780-Rexdale Iron Works Ltd
Healey Road (1-70)	-All Residential
	**CES Ontario Ltd
	**United Van Lines Canada Ltd
	15-McCreary McCreary Munday Insurance
	-Sheardown Tire Ltd
	55-Doerr Electric Motors
	-Husky Injection Molding Systems Ltd
	-Mr Running Board
	-Ziebart Auto-Truck Rustproofing
	60-K-Lar Press
	-Namaar Enterprises Inc Plant
	-Pioneer Investigation & Security Ltd
	-Tanco Chemical Ltd
	64-Best Way Beauty Products Inc
	-Facey Richard Ltd
	-Gun-Bri Tool Co Ltd
	-Hydravert Inc
	-MacDuffee R & Assoc. Ltd
	-Reinforced Fibre Products
	68-Belco Electric Supply
	-Glassworks



Hopcroft Road (30-75)	-Street Not Listed
Industrial Road (1-100)	**Accent Tool & Machine Ltd
	**Heading Sales & Consultants Ltd
	**Newcrete Forming Ontaroi Ltd
	**Skyview Bowling Lanes
	2-King Cross Contracting Ltd
	-Master Mechanical & Industrial Contractors Ltd
	15-Homeware Industries Ltd
7600 Kirby Road	-Address Not Listed
McEwen Road East (1-60)	-Street Not Listed
McEwen Road West (1-15)	-Street Not Listed
Mayfield Road (9750-9810)	-Street Not Listed
Morra Avenue (All)	-Street Not Listed
Parr Boulevard (1-35)	-Street Not Listed
Pillsworth Road (50-90)	-Street Not Listed
Simona Drive (1-50)	-Street Not Listed
Tormore Road (All)	-Street Not Listed



PROJECT NUMBER: 20200206257	
Site Address:	Highway 50, Bolton, ON
Year: 1977-78	
Site Listing:	-No Site Address
Adjacent Properties:	
Highway 50 (Queen Street South) (11220-12835)	-No Listings Within Radius
(
Albion Vaughn Road (11330-12200)	-Street Not Listed
Cuddles Court (All)	-Street Not Listed
George Bolton Parkway (8850-8900)	-Street Not Listed
Hardwick Road (750-780)	-No Listings Within Radius
Healey Road (1-70)	-All Residential
	**A & F Industries
	**Aalborg Construction Ltd
	**Leena Properties Management
	**Parks Don Equipment Sales Construction Equipment
	**Rockport Holdings Ltd
	<u>I</u>



	**Sheardown Transport Ltd
	·
	**Tereld Investments Bolton Job Site
	**Zaiser Plastics
	55-B W Office Furniture & Supply
	-Marshall C G Real Estate Ltd
	-Sheardown Tire & Battery
	64-Canadian Prefab. Structures Ltd Warehouse
	-Donzi Canada
	-Gun-Bri Tool Co Ltd
	-Maico Canada
	-Pursang Development Corp
Hopcroft Road (30-75)	-Street Not Listed
Industrial Road (1-100)	**Accent Tool & Machine Ltd
	**Known Construction Co Ltd
	**Leader Disposal & Recycling Services
	**Lisgar Construction Co
	2-Chalet Body Shop
7600 Kirby Road	-Address Not Listed
McEwen Road East (1-60)	-Street Not Listed
McEwen Road West (1-15)	-Street Not Listed
Mayfield Road (9750-9810)	-Street Not Listed



Morra Avenue (All)	-Street Not Listed	
Parr Boulevard (1-35)	-Street Not Listed	
Pillsworth Road (50-90)	-Street Not Listed	
Simona Drive (1-50)	-Street Not Listed	
Tormore Road (All)	-Street Not Listed	

PROJECT NUMBER: 20200206257	
Site Address:	Highway 50, Bolton, ON
Year: 1972-73	
Site Listing:	-No Site Address
Adjacent Properties:	
Highway 50 (Queen Street South)	-No Listings
(11220-12835)	
Albion Vaughn Road (11330-12200)	-Street Not Listed
3 ,	
Cuddles Court (All)	-Street Not Listed
	on est not alsted



George Bolton Parkway (8850-8900)	-Street Not Listed
Hardwick Road (750-780)	-Street Not Listed
Healey Road (1-70)	-Street Not Listed
Hopcroft Road (30-75)	-Street Not Listed
Industrial Road (1-100)	-Street Not Listed
7600 Kirby Road	-Address Not Listed
McEwen Road East (1-60)	-Street Not Listed
McEwen Road West (1-15)	-Street Not Listed
Mayfield Road (9750-9810)	-Street Not Listed
Morra Avenue (All)	-Street Not Listed
Parr Boulevard (1-35)	-Street Not Listed
Pillsworth Road (50-90)	-Street Not Listed
0: 72: (4.50)	
Simona Drive (1-50)	-Street Not Listed
Tormore Road (All)	-Street Not Listed



PROJECT NUMBER: 20200206257	
Site Address:	Highway 50, Bolton, ON
Year: 1965	
Site Listing:	-No Site Address
Adjacent Properties:	
Highway 50 (Queen Street South)	-No Listings
(11220-12835)	
Albion Vaughn Road (11330-12200)	-Street Not Listed
Cuddles Court (All)	-Street Not Listed
George Bolton Parkway (8850-8900)	-Street Not Listed
Hardwick Road (750-780)	-Street Not Listed
Healey Road (1-70)	-Street Not Listed
Hopcroft Road (30-75)	-Street Not Listed
Industrial Road (1-100)	-Street Not Listed



7600 Kirby Road	-Address Not Listed
McEwen Road East (1-60)	-Street Not Listed
McEwen Road West (1-15)	-Street Not Listed
Mayfield Road (9750-9810)	-Street Not Listed
4.00	
Morra Avenue (All)	-Street Not Listed
Daw Bardarand (4.35)	Charact Night Lister of
Parr Boulevard (1-35)	-Street Not Listed
Pillsworth Road (50-90)	-Street Not Listed
Tillsworth Road (30-30)	Street Not Listed
Simona Drive (1-50)	-Street Not Listed
Tormore Road (All)	-Street Not Listed
PROJECT NUMBER: 20200206257	
Site Address:	Highway 50, Bolton, ON
Year: 1958	
Site Listing:	-No Site Address
Adjacent Properties:	



Highway 50 (Queen Street South) (11220-12835)	-Street Not Listed
Albion Vaughn Road (11330-12200)	-Street Not Listed
Cuddles Court (All)	-Street Not Listed
George Bolton Parkway (8850-8900)	-Street Not Listed
Hardwick Road (750-780)	-Street Not Listed
Healey Road (1-70)	-Street Not Listed
Hopcroft Road (30-75)	-Street Not Listed
Industrial Road (1-100)	-Street Not Listed
7600 Kirby Road	-Address Not Listed
McEwen Road East (1-60)	-Street Not Listed
McEwen Road West (1-15)	-Street Not Listed
Mayfield Road (9750-9810)	-Street Not Listed
Morra Avenue (All)	-Street Not Listed



Parr Boulevard (1-35)	-Street Not Listed
Pillsworth Road (50-90)	-Street Not Listed
Simona Drive (1-50)	-Street Not Listed
Tormore Road (All)	-Street Not Listed



⁻All listings for businesses were listed as they are in the city directory.

⁻Listings that are residential are listed as "residential" with the number of tenants. The name of the residential tenant is not listed in the above city directory.





Project Property: Highway 50 Drainage Improvements

Highway 50

Bolton ON

Project No: 28262

Report Type: Quote - Custom-Build Your Own Report

Order No: 20200206257

Requested by: Thurber Engineering Ltd-Toronto

Date Completed: February 10, 2020

Table of Contents

Table of Contents	2
Executive Summary	
Executive Summary: Report Summary	4
Executive Summary: Site Report Summary - Project Property	6
Executive Summary: Site Report Summary - Surrounding Properties	9
Executive Summary: Summary By Data Source	64
Map	131
Aerial	
Topographic Map	133
Detail Report	
Unplottable Summary	658
Unplottable Report	
Appendix: Database Descriptions	706
Definitions	715

Notice: IMPORTANT LIMITATIONS and YOUR LIABILITY

Reliance on information in Report: This report DOES NOT replace a full Phase I Environmental Site Assessment but is solely intended to be used as a database review of environmental records.

License for use of information in Report: No page of this report can be used without this cover page, this notice and the project property identifier. The information in Report(s) may not be modified or re-sold.

Your Liability for misuse: Using this Service and/or its reports in a manner contrary to this Notice or your agreement will be in breach of copyright and contract and ERIS may obtain damages for such mis-use, including damages caused to third parties, and gives ERIS the right to terminate your account, rescind your license to any previous reports and to bar you from future use of the Service.

No warranty of Accuracy or Liability for ERIS: The information contained in this report has been produced by ERIS Information Limited Partnership ("ERIS") using various sources of information, including information provided by Federal and Provincial government departments. The report applies only to the address and up to the date specified on the cover of this report, and any alterations or deviation from this description will require a new report. This report and the data contained herein does not purport to be and does not constitute a guarantee of the accuracy of the information contained herein and does not constitute a legal opinion nor medical advice. Although ERIS has endeavored to present you with information that is accurate, ERIS disclaims, any and all liability for any errors, omissions, or inaccuracies in such information and data, whether attributable to inadvertence, negligence or otherwise, and for any consequences arising therefrom. Liability on the part of ERIS is limited to the monetary value paid for this report.

Trademark and Copyright: You may not use the ERIS trademarks or attribute any work to ERIS other than as outlined above. This Service and Report (s) are protected by copyright owned by ERIS Information Limited Partnership. Copyright in data used in the Service or Report(s) (the "Data") is owned by ERIS or its licensors. The Service, Report(s) and Data may not be copied or reproduced in whole or in any substantial part without prior written consent of ERIS.

Executive Summary

Property Information:

Project Property: Highway 50 Drainage Improvements

Highway 50 Bolton ON

Project No: 28262

Order Information:

Order No: 20200206257
Date Requested: February 6, 2020

Requested by:Thurber Engineering Ltd-Toronto **Report Type:**Quote - Custom-Build Your Own Report

Historical/Products:

Aerial Photographs Aerials - National Collection

City Directory Search CD - Subject Site plus 250m Radius

Insurance Products Fire Insurance Maps/Inspection Reports/Site Plans

Executive Summary: Report Summary

Database	Name	Searched	Project Property	Boundary to 0.25km	Total
AAGR	Abandoned Aggregate Inventory	Y	0	0	0
AGR	Aggregate Inventory	Υ	0	0	0
AMIS	Abandoned Mine Information System	Υ	0	0	0
ANDR	Anderson's Waste Disposal Sites	Υ	0	0	0
AST	Aboveground Storage Tanks	Υ	0	0	0
AUWR	Automobile Wrecking & Supplies	Υ	0	0	0
BORE	Borehole	Υ	1	2	3
CA	Certificates of Approval	Υ	1	19	20
CDRY	Dry Cleaning Facilities	Υ	0	0	0
CFOT	Commercial Fuel Oil Tanks	Υ	0	0	0
CHEM	Chemical Register	Υ	0	0	0
CNG	Compressed Natural Gas Stations	Υ	0	0	0
COAL	Inventory of Coal Gasification Plants and Coal Tar Sites	Υ	0	0	0
CONV	Compliance and Convictions	Υ	0	0	0
CPU	Certificates of Property Use	Υ	0	0	0
DRL	Drill Hole Database	Y	0	0	0
EASR	Environmental Activity and Sector Registry	Υ	0	6	6
EBR	Environmental Registry	Υ	0	15	15
ECA	Environmental Compliance Approval	Υ	1	23	24
EEM	Environmental Effects Monitoring	Υ	0	0	0
EHS	ERIS Historical Searches	Υ	1	63	64
EIIS	Environmental Issues Inventory System	Υ	0	0	0
EMHE	Emergency Management Historical Event	Υ	0	0	0
EPAR	Environmental Penalty Annual Report	Y	0	0	0
EXP	List of Expired Fuels Safety Facilities	Υ	0	7	7
FCON	Federal Convictions	Υ	0	0	0
FCS	Contaminated Sites on Federal Land	Y	0	0	0
FED TANKS	Federal Identification Registry for Storage Tank Systems (FIRSTS)	Y	0	0	0
FOFT	Fisheries & Oceans Fuel Tanks	Y	0	0	0
FST	Fuel Storage Tank	Y	0	19	19
FSTH	Fuel Storage Tank - Historic	Y	0	7	7
GEN	Ontario Regulation 347 Waste Generators Summary	Y	13	310	323
GHG	Greenhouse Gas Emissions from Large Facilities	Y	0	0	0
HINC	TSSA Historic Incidents	Y	0	7	7
IAFT	Indian & Northern Affairs Fuel Tanks	Y	0	0	0
INC	Fuel Oil Spills and Leaks	Υ	0	0	0

Database	Name	Searched	Project Property	Boundary to 0.25km	Total
LIMO	Landfill Inventory Management Ontario	Y	0	0	0
MINE	Canadian Mine Locations	Y	0	0	0
MNR	Mineral Occurrences	Y	0	0	0
NATE	National Analysis of Trends in Emergencies System	Υ	0	0	0
NCPL	(NATES) Non-Compliance Reports	Y	0	0	0
NDFT	National Defense & Canadian Forces Fuel Tanks	Y	0	0	0
NDSP	National Defense & Canadian Forces Spills	Y	0	0	0
NDWD	National Defence & Canadian Forces Waste Disposal	Y	0	0	0
NEBI	Sites National Energy Board Pipeline Incidents	Y	0	0	0
NEBP	National Energy Board Wells	Y	0	0	0
NEES	National Environmental Emergencies System (NEES)	Y	0	0	0
NPCB	National PCB Inventory	Υ	0	0	0
NPRI	National Pollutant Release Inventory	Υ	0	15	15
OGWE	Oil and Gas Wells	Y	0	0	0
OOGW	Ontario Oil and Gas Wells	Y	0	0	0
OPCB	Inventory of PCB Storage Sites	Y	0	0	0
ORD	Orders	Y	0	0	0
PAP	Canadian Pulp and Paper	Y	0	0	0
PCFT	Parks Canada Fuel Storage Tanks	Υ	0	0	0
PES	Pesticide Register	Υ	0	14	14
PINC	Pipeline Incidents	Υ	0	5	5
PRT	Private and Retail Fuel Storage Tanks	Υ	0	3	3
PTTW	Permit to Take Water	Y	0	0	0
REC	Ontario Regulation 347 Waste Receivers Summary	Y	0	11	11
RSC	Record of Site Condition	Y	0	0	0
RST	Retail Fuel Storage Tanks	Y	0	4	4
SCT	Scott's Manufacturing Directory	Y	2	53	55
SPL	Ontario Spills	Y	4	26	30
SRDS	Wastewater Discharger Registration Database	Υ	0	0	0
TANK	Anderson's Storage Tanks	Υ	0	0	0
TCFT	Transport Canada Fuel Storage Tanks	Υ	0	0	0
VAR	Variances for Abandonment of Underground Storage Tanks	Υ	0	0	0
WDS	Waste Disposal Sites - MOE CA Inventory	Υ	0	16	16
WDSH	Waste Disposal Sites - MOE 1991 Historical Approval	Υ	0	0	0
WWIS	Inventory Water Well Information System	Υ	1	91	92
	-	Total:	24	716	740

Executive Summary: Site Report Summary - Project Property

Map Key	DB	Company/Site Name	Address	Dir/Dist (m)	Elev diff (m)	Page Number
2	GEN	Rafat General Contractor Inc.	George Bolton Pky & Hwy 50 NW corner Bolton ON L4K 4K7	NW/0.0	0.45	134
2	SPL		intersection of Hwy 50 and George Bolton Pkwy Caledon ON	NW/0.0	0.45	<u>134</u>
<u>2</u>	GEN	Rafat General Contractor Inc.	George Bolton Pky & Hwy 50 NW corner Bolton ON	NW/0.0	0.45	134
<u>2</u>	GEN	Rafat General Contractor Inc.	George Bolton Pky & Hwy 50 NW corner Bolton ON	NW/0.0	0.45	135
<u>2</u>	SPL	A & G The Road Cleaners Ltd.	Hwy 50 and George Bolton Parkway, Bolton Caledon ON	NW/0.0	0.45	135
<u>12</u>	wwis		BOLTON ON Well ID: 7051218	NW/0.0	4.12	136
33	SPL	ONTARIO HYDRO	IN BOLTON ON INDUSTRIAL RD., EAST OF HWY. 50 MOTOR VEHICLE (OPERATING FLUID) CALEDON TOWN ON	NW/0.0	4.94	<u>13</u>
66	SCT	HEADING SALES & CONSULTANTS	55 INDUSTRIAL RD BOLTON ON L7E 1K5	N/217.5	4.95	<u>13</u>

Map Key	DB	Company/Site Name	Address	Dir/Dist (m)	Elev diff (m)	Page Number
66	GEN	HEADING SALES AND CONSULTANTS LTD.	INDUSTRIAL RD. P.O.BOX 382 BOLTON ON LOP 1A0	N/217.5	4.95	138
<u>66</u>	GEN	HEADING SALES AND CONSULTANTS LTD	INDUSTRIAL ROAD, 200 YARDS FROM HWY 50 BOLTON ON LOP 1A0	N/217.5	4.95	138
<u>66</u>	GEN	HEADING SALES AND CONSULTANTS LTD.20-190	INDUSTRIAL RD. P.O.BOX 382 BOLTON ON LOP 1A0	N/217.5	4.95	139
<u>66</u>	GEN	HEADING SALES AND CONSULTANTS LIMITED	INDUSTRIAL ROAD 200 YARDS FROM HWY 50 BOLTON ON LOP 1A0	N/217.5	4.95	139
<u>66</u>	GEN	ALFA CONSULTANTS	INDUSTRIAL RD. C/O P.O. BOX 382 BOLTON ON LOP 1A0	N/217.5	4.95	139
<u>66</u>	GEN	ALFA CONSULTANTS	622180 ONTARIO LTD. 55 INDUSTRIAL ROAD BOLTON ON L7E 1K5	N/217.5	4.95	140
<u>66</u>	GEN	ALFA (OUT OF BUS) 02-448	622180 ONTARIO LTD. 55 INDUSTRIAL ROAD BOLTON ON L7E 1K5	N/217.5	4.95	140
66	SCT	Tru-Spark Tooling Ltd.	55 Industrial Rd Bolton ON L7E 1K5	N/217.5	4.95	140
66	GEN	Heading Sales and Consultants Limited	55 Industrial Road Bolton ON L7E1K5	N/217.5	4.95	140
66	GEN	Heading Sales and Consultants Limited	55 Industrial Road Bolton ON L7E1K5	N/217.5	4.95	141

Map Key	DB	Company/Site Name	Address	Dir/Dist (m)	Elev diff (m)	Page Number
<u>66</u>	GEN	Heading Sales and Consultants Limited	55 Industrial Road Bolton ON L7E1K5	N/217.5	4.95	141
115	BORE		ON	SE/0.0	-5.05	<u>141</u>
168	SPL	CONSUMERS' GAS CO. LTD., THE	HWY #50, SOUTH OF HEALEY DRIVE BOLTON NATURAL GAS PIPELINE CALEDON TOWN ON	NW/0.0	12.57	14
168	EHS		Healey Rd & Highway 50 Bolton ON	NW/0.0	12.57	143
169	CA	Penretail Management Limited	Intersection of Highway 50 and Healy Road Caledon ON	NW/0.0	12.85	143
169	ECA	Penretail Management Limited	Intersection of Highway 50 and Healy Road Caledon ON M5J 2H7	NW/0.0	12.85	143

Executive Summary: Site Report Summary - Surrounding Properties

Map Key	DB	Company/Site Name	Address	Dir/Dist (m)	Elev Diff (m)	Page Number
1	WWIS		BOLTON ON Well ID: 7048899	NNW/10.8	0.31	144
<u>3</u>	WWIS		lot 3 con 6 BOLTON ON Well ID: 7143512	WNW/29.5	1.16	146
4	EHS		George Bolton Pky 50 Hwy Caledon ON	SW/73.5	2.69	148
<u>5</u>	WWIS		lot 3 con 7 ON <i>Well ID</i> : 4900364	NNW/16.5	2.88	149
<u>6</u>	WWIS		lot 3 con 6 BOLTON ON <i>Well ID</i> : 7143511	WNW/21.6	1.82	<u>151</u>
7	WWIS		BOLTON ON Well ID: 7230416	W/55.1	1.32	<u>154</u>
8	EHS		12435 Highway 50 South Town of Bolton ON	ESE/9.6	0.71	<u>156</u>
9	WWIS		lot 3 con 7 ON <i>Well ID:</i> 4900366	N/65.8	4.80	<u>156</u>
10	WWIS		BOLTON ON <i>Well ID:</i> 7230415	WNW/38.5	0.74	<u>159</u>
11	WWIS		BOLTON ON Well ID: 7230417	W/67.5	1.21	<u>162</u>
13	EXP	MOTOR HOME VACATIONS (CANADA)	12465 HWY 50 BOLTON ON	NE/112.6	1.70	<u>164</u>
13	EXP	MOTOR HOME VACATIONS (CANADA)	12465 HWY 50 BOLTON ON	NE/112.6	1.70	<u>165</u>

Map Key	DB	Company/Site Name	Address	Dir/Dist (m)	Elev Diff (m)	Page Number
<u>13</u>	SPL	Enbridge Gas <unofficial></unofficial>	12465 hwy 50 Caledon ON	NE/112.6	1.70	<u>165</u>
<u>13</u>	PINC		12465 HWY 50, CALEDON ON	NE/112.6	1.70	<u>165</u>
<u>13</u>	EHS		12465 Highway 50 Bolton ON L7E 1M7	NE/112.6	1.70	166
<u>14</u>	wwis		BOLTON ON Well ID: 7172123	E/98.8	-0.76	<u>166</u>
<u>15</u>	PINC		8865 GEORGE BOLTON PARKWAY, CALEDON ON	SSW/112.5	3.74	<u>169</u>
15	SPL	Enbridge Gas Distribution Inc.	8865 George Bolton Parkway Caledon ON L7E 2Y4	SSW/112.5	3.74	<u>169</u>
15	GEN	Princess Auto Ltd.	8865 GEORGE BOLTON PKWY BOLTON ON L7E 2G8	SSW/112.5	3.74	<u>170</u>
15	GEN	Princess Auto Ltd.	8865 GEORGE BOLTON PKWY BOLTON ON L7E 2G8	SSW/112.5	3.74	<u>171</u>
<u>16</u>	EHS		12420 50 Hwy Caledon ON L7E1M7	SSE/65.3	1.90	<u>172</u>
<u>17</u>	GEN	GO VACATIONS	RR 3 12500 HWY 50 BOLTON ON L7E 1M7	WNW/43.6	3.21	<u>172</u>
<u>18</u>	EHS		12476 Highway 50 Bolton ON L7E 1M7	W/88.2	1.91	<u>172</u>
<u>18</u>	FSTH	SRAA INC	12476 HWY 50 BOLTON ON	W/88.2	1.91	<u>172</u>
<u>18</u>	FST	8493227 CANADA INC	12476 HWY 50 BOLTON ON L7E 1M7	W/88.2	1.91	<u>173</u>

Map Key	DB	Company/Site Name	Address	Dir/Dist (m)	Elev Diff (m)	Page Number
<u>18</u>	FST	8493227 CANADA INC	12476 HWY 50 BOLTON ON L7E 1M7	W/88.2	1.91	<u>173</u>
<u>18</u>	FST	8493227 CANADA INC	12476 HWY 50 BOLTON ON L7E 1M7	W/88.2	1.91	<u>174</u>
<u>18</u>	FST	8493227 CANADA INC	12476 HWY 50 BOLTON ON L7E 1M7	W/88.2	1.91	<u>174</u>
<u>18</u>	FST	8493227 CANADA INC	12476 HWY 50 BOLTON ON L7E 1M7	W/88.2	1.91	<u>174</u>
<u>18</u>	EHS		12476 Highway 50 Bolton ON	W/88.2	1.91	<u>174</u>
<u>18</u>	EHS		12476 Hwy 50 Bolton ON L7E 1M7	W/88.2	1.91	<u>175</u>
19	CA		12420 Highway 50 South Caledon ON	SSE/80.6	2.11	<u>175</u>
19	EBR	Cedar Hills Pontiac Buick Cadillac GMC Inc.	12420 Highway 50 South Caledon Ontario L7E 1M7 Caledon ON	SSE/80.6	2.11	<u>175</u>
<u>19</u>	EHS		12420 Highway No. 50 South Caledon ON	SSE/80.6	2.11	<u>176</u>
<u>19</u>	ECA	Cedar Hills Pontiac Buick Cadillac GMC Inc.	12420 Highway 50 South Caledon ON L7E 1M7	SSE/80.6	2.11	<u>176</u>
<u>20</u>	WWIS		ON <i>Well ID:</i> 7316556	ENE/120.9	0.30	<u>176</u>
<u>21</u>	WWIS		lot 3 con 7 ON <i>Well ID:</i> 4900367	N/104.3	4.69	<u>177</u>
<u>22</u>	WWIS		BOLTON ON	ESE/57.2	0.73	180

Map Key	DB	Company/Site Name	Address	Dir/Dist (m)	Elev Diff (m)	Page Number
			Well ID: 7172124			
<u>23</u>	GEN	Princess Auto Ltd.	8865 GEORGE BOLTON PKWY BOLTON ON L7E 2G8	SW/153.1	4.80	183
<u>24</u>	WWIS		lot 3 con 7 ON	ESE/45.5	1.04	184
<u>25</u>	EHS		Well ID: 4903187 8865 George Bolton Parkway Bolton ON L7E 2Y4	SW/153.6	4.01	186
<u>26</u>	RST	SHAMROCK GAS BAR	12393 HWY 50 BOLTON ON L7E 1M3	ESE/45.5	1.00	186
<u>26</u>	FSTH	1192981 ONTARIO LTD O/A SHAMROCK PETROLEUM	12393 HWY 50 BOLTON ON	ESE/45.5	1.00	<u>187</u>
<u>26</u>	SPL	Diamond Towing, 2017369 Ontario Inc. <unofficial></unofficial>	12393 REGIONAL ROAD 50 <unofficial> Caledon ON</unofficial>	ESE/45.5	1.00	<u>187</u>
<u>26</u>	FSTH	1192981 ONTARIO LTD O/A SHAMROCK PETROLEUM	12393 HWY 50 BOLTON ON	ESE/45.5	1.00	188
26	HINC		12393 HIGHWAY 50 BOLTON ON	ESE/45.5	1.00	188
<u>26</u>	HINC		12393 HIGHWAY 50 BOLTON ON	ESE/45.5	1.00	189
<u>26</u>	GEN	Diamond Towing & Float Service Inc	12393 Hiway 50 Bolton ON L7E 1M3	ESE/45.5	1.00	189
<u>26</u>	FST	1192981 ONTARIO LTD O/A SHAMROCK PETROLEUM	12393 HWY 50 BOLTON ON L7E 5T4	ESE/45.5	1.00	<u>190</u>
<u>26</u>	FST	1192981 ONTARIO LTD O/A SHAMROCK PETROLEUM	12393 HWY 50 BOLTON ON L7E 5T4	ESE/45.5	1.00	<u>190</u>
<u>26</u>	FST	1192981 ONTARIO LTD O/A SHAMROCK PETROLEUM	12393 HWY 50 BOLTON ON L7E 5T4	ESE/45.5	1.00	<u>190</u>

Map Key	DB	Company/Site Name	Address	Dir/Dist (m)	Elev Diff (m)	Page Number
<u>26</u>	FST	1192981 ONTARIO LTD O/A SHAMROCK PETROLEUM	12393 HWY 50 BOLTON ON L7E 5T4	ESE/45.5	1.00	<u>190</u>
<u>26</u>	FST	1192981 ONTARIO LTD O/A SHAMROCK PETROLEUM	12393 HWY 50 BOLTON ON L7E 5T4	ESE/45.5	1.00	<u>191</u>
<u>26</u>	SPL		12393 Highway 50 Caledon ON L7E 1M3	ESE/45.5	1.00	<u>191</u>
<u>27</u>	wwis		ON Well ID: 7168757	ESE/23.7	0.95	<u>192</u>
<u>28</u>	wwis		lot 3 con 7 ON Well ID: 4904191	NNW/59.7	5.95	<u>192</u>
<u>29</u>	wwis		lot 4 con 7 ON Well ID: 4903715	E/87.9	-0.07	<u>195</u>
30	EHS		12435 50 Hwy Caledon ON L7E1M3	ENE/159.1	0.91	<u>198</u>
31	EHS		12532 50 Hwy Caledon ON L7E1M7	WNW/58.3	4.94	<u>198</u>
32	wwis		lot 2 con 7 BOLTON ON Well ID: 4909892	ESE/63.8	0.35	<u>198</u>
<u>34</u>	wwis		lot 3 con 7 ON Well ID: 4905188	NNW/77.0	5.95	<u>199</u>
35	wwis		lot 3 con 7 ON Well ID: 4903666	E/112.3	0.05	204
36	WWIS		lot 3 con 6 ON Well ID: 4900316	W/125.7	4.92	<u>207</u>
<u>37</u>	WWIS		lot 2 con 7 ON	ESE/49.1	0.42	209

Map Key	DB	Company/Site Name	Address	Dir/Dist (m)	Elev Diff (m)	Page Number
			Well ID: 4900363			
<u>38</u>	EHS		12373 Highway 50 Bolton ON L7E 1M7	ESE/59.2	-0.02	212
<u>39</u>	EHS		12525 Highway 50 Bolton ON L7E 1M4	NW/51.3	5.95	212
<u>39</u>	GEN	MapleCon Earthworks Ltd.	12525 Highway 50 Unit 2 Bolton ON	NW/51.3	5.95	212
<u>40</u>	SPL	PRIVATE OWNER	DITCH IN FRONT OF 12373 HWY 50. MOTOR VEHICLE (OPERATING FLUID) CALEDON TOWN ON	ESE/76.6	-0.88	<u>213</u>
41	GEN	Rafat General Contractor Inc.	8850 George Bolton Pkwy. Bolton ON	WSW/233.5	4.95	<u>213</u>
41	GEN	Rafat General Contractor Inc.	8850 George Bolton Pkwy. Bolton ON	WSW/233.5	4.95	214
41	EASR	RAFAT EQUIPMENT LTD.	8850 George Bolton PKY Caledon ON L7E 2Y4	WSW/233.5	4.95	214
41	GEN	Rafat General Contractor Inc.	8850 George Bolton Pkwy. Bolton ON	WSW/233.5	4.95	214
<u>41</u>	ECA	Rafat Equipment Ltd.	8850 George Bolton Pky Caledon ON L7E 2Y4	WSW/233.5	4.95	214
<u>41</u>	GEN	Rafat General Contractor Inc.	8850 George Bolton Pkwy. Bolton ON L7E 2Y4	WSW/233.5	4.95	<u>215</u>
<u>41</u>	GEN	Rafat General Contractor Inc.	8850 George Bolton Pkwy. Bolton ON L7E 2Y4	WSW/233.5	4.95	215
<u>41</u>	GEN	Rafat General Contractor Inc.	8850 George Bolton Pkwy. Bolton ON L7E 2Y4	WSW/233.5	4.95	<u>215</u>
<u>41</u>	GEN	Rafat General Contractor Inc.	8850 George Bolton Pkwy. Bolton ON L7E 2Y4	WSW/233.5	4.95	215

Map Key	DB	Company/Site Name	Address	Dir/Dist (m)	Elev Diff (m)	Page Number
<u>41</u>	ECA	Rafat Equipment Ltd.	8850 George Bolton Pky Caledon ON L7E 2Y4	WSW/233.5	4.95	216
<u>41</u>	ECA	Rafat Equipment Ltd.	8850 George Bolton Pky Caledon ON L7E 2Y4	WSW/233.5	4.95	216
<u>41</u>	GEN	Rafat General Contractor Inc.	8850 George Bolton Pkwy. Bolton ON L7E 2Y4	WSW/233.5	4.95	216
<u>42</u>	WWIS		BOLTON ON Well ID: 7196143	NW/68.5	5.95	<u>217</u>
<u>43</u>	GEN	AUTOMOTIVE LINE TECHNOLOGY EFFICIENCY RELATED EQUI	8841 GEORGE BOLTON PARKWAY BUILDING C, UNITS 5 & 6 BOLTON ON L7E2X8	SW/249.1	3.92	<u>219</u>
44	GEN	PEEL, REGIONAL MUNICIPALITY OF	109 INDUSTRIAL ROAD BOLTON TOWN OF CALEDON ON L7E 1K5	NNE/206.0	4.66	220
44	GEN	PEEL, REGIONAL MUNICIPALITY OF	109 INDUSTRIAL ROAD TOWN OF CALEDON BOLTON ON L7E 1K5	NNE/206.0	4.66	220
44	GEN	PEEL, REGION OF	109 INDUSTRIAL ROAD BOLTON CRC BOLTON ON L7E 1K5	NNE/206.0	4.66	<u>221</u>
44	WDS	The Regional Municipality of Peel	109 Industrial Rd Caledon ON L6S 6G3	NNE/206.0	4.66	222
44	GEN	PEEL, REGION OF	109 INDUSTRIAL ROAD BOLTON CRC BOLTON ON L7E 1K5	NNE/206.0	4.66	223
44	SPL		109 Industrial Rd Caledon ON	NNE/206.0	4.66	<u>224</u>
44	GEN	PEEL, REGION OF	109 INDUSTRIAL ROAD BOLTON CRC BOLTON ON L7E 1K5	NNE/206.0	4.66	224

Map Key	DB	Company/Site Name	Address	Dir/Dist (m)	Elev Diff (m)	Page Number
44	GEN	PEEL, REGION OF	109 INDUSTRIAL ROAD BOLTON CRC BOLTON ON L7E 1K5	NNE/206.0	4.66	<u>225</u>
44	GEN	PEEL, REGION OF	109 INDUSTRIAL ROAD BOLTON CRC BOLTON ON L7E 1K5	NNE/206.0	4.66	<u>226</u>
44	GEN	PEEL, REGION OF	109 INDUSTRIAL ROAD BOLTON CRC BOLTON ON	NNE/206.0	4.66	227
44	GEN	PEEL, REGION OF	109 INDUSTRIAL ROAD BOLTON CRC BOLTON ON L7E 1K5	NNE/206.0	4.66	229
44	GEN	PEEL, REGION OF	109 INDUSTRIAL ROAD BOLTON CRC BOLTON ON L7E 1K5	NNE/206.0	4.66	<u>230</u>
44	GEN	PEEL, REGION OF	109 INDUSTRIAL ROAD BOLTON CRC BOLTON ON L7E 1K5	NNE/206.0	4.66	<u>231</u>
44	GEN	PEEL, REGION OF Waste Management	109 INDUSTRIAL ROAD BOLTON CRC BOLTON ON L7E 1K5	NNE/206.0	4.66	232
44	GEN	PEEL, REGION OF Waste Management	109 INDUSTRIAL ROAD BOLTON CRC BOLTON ON L7E 1K5	NNE/206.0	4.66	233
<u>45</u>	PRT	REGIONAL MUNICIPALITY OF PEEL	7 INDUSTRIAL ST BOLTON ON L7E 1K5	NNW/141.7	5.95	234
<u>45</u>	GEN	PEEL, REGIONAL MUNICIPALITY OF	7 INDUSTRIAL RD.(BOLTON)CALEDON C/O 10 PEEL CENTRE DRIVE BRAMPTON ON L7E 1K5	NNW/141.7	5.95	<u>234</u>
45	GEN	PEEL, REGIONAL MUNICIPALITY OF 31-536	7 INDUSTRIAL RD.(BOLTON)CALEDON C/O 10 PEEL CENTRE DRIVE BRAMPTON ON L7E 1K5	NNW/141.7	5.95	<u>234</u>
<u>45</u>	EXP	REGIONAL MUNICIPALITY OF PEEL	7 INDUSTRIAL RD BOLTON ON	NNW/141.7	5.95	235
<u>45</u>	EXP	REGIONAL MUNICIPALITY OF PEEL	7 INDUSTRIAL RD BOLTON ON	NNW/141.7	5.95	235

Map Key	DB	Company/Site Name	Address	Dir/Dist (m)	Elev Diff (m)	Page Number
<u>46</u>	wwis		BOLTON ON Well ID: 7196141	NNW/110.8	5.95	235
<u>47</u>	WWIS		BOLTON ON Well ID: 7196144	NW/55.2	5.95	238
<u>48</u>	GEN	Banister Pipelines	12380 Albion Vaughn Rd Bolton ON L7E 5R7	ENE/245.5	-0.05	240
<u>49</u>	wwis		Caledon ON Well ID: 7196588	WNW/18.1	5.95	<u>241</u>
<u>50</u>	SCT	Saunacore Inc.	8841 George Bolton Pky Bolton ON L7E 2X8	SSW/248.8	2.92	244
<u>50</u>	GEN	AUTOMOTIVE LINE TECHNOLOGY EFFICIENCY RELATED EQUI	8841 GEORGE BOLTON PARKWAY BUILDING C, UNITS 5 & 6 BOLTON ON L7E2X8	SSW/248.8	2.92	244
<u>51</u>	wwis		lot 3 con 7 ON <i>Well ID:</i> 4904495	NNW/93.1	5.95	244
<u>52</u>	wwis		Caledon ON Well ID: 7196590	WNW/91.0	5.95	248
<u>53</u>	wwis		lot 3 con 7 ON <i>Well ID:</i> 4900365	NW/14.2	5.95	<u>251</u>
<u>54</u>	GEN	Heading Sales and Consultants Limited	55 Industrial Road Bolton ON L7E1K5	N/202.3	4.95	<u>256</u>
<u>55</u>	wwis		lot 3 con 6 ON <i>Well ID:</i> 4905282	WNW/50.6	5.95	<u>256</u>
<u>56</u>	EHS		12544 Highway 50 Caledon ON	WNW/37.9	5.95	<u>260</u>
<u>57</u>	wwis		Caledon ON	WNW/132.8	4.92	<u>260</u>

Map Key	DB	Company/Site Name	Address	Dir/Dist (m)	Elev Diff (m)	Page Number
			Well ID: 7196589			
<u>58</u>	GEN	CALEDON EQUIPMENT LTD.	LOT 2, CONCESSION 7, 12343 HIGHWAY 50 CALEDON ON L7E 1M3	ESE/61.5	-1.60	<u>263</u>
58	GEN	CALEDON EQUIPMENT LTD.	LOT 2, CONCESSION 7 12343 HIGHWAY 50 CALEDON ON L7E 1M3	ESE/61.5	-1.60	<u>263</u>
<u>58</u>	GEN	Aggmin Equipment Ltd	12343 Highway 50 Bolton ON	ESE/61.5	-1.60	<u>264</u>
<u>58</u>	GEN	Aggmin Equipment Ltd	12343 Highway 50 Bolton ON	ESE/61.5	-1.60	<u>264</u>
<u>58</u>	EHS		12343 Hwy #50 Bolton ON	ESE/61.5	-1.60	<u>264</u>
<u>58</u>	GEN	Aggmin Equipment Ltd	12343 Highway 50 Bolton ON	ESE/61.5	-1.60	<u>264</u>
<u>58</u>	GEN	Aggmin Equipment Ltd	12343 Highway 50 Bolton ON	ESE/61.5	-1.60	<u>265</u>
<u>58</u>	GEN	Aggmin Equipment Ltd	12343 Highway 50 Bolton ON	ESE/61.5	-1.60	<u>265</u>
<u>58</u>	GEN	Top Lift Enterprises	12343 Hwy. 50 Bolton ON	ESE/61.5	-1.60	<u>265</u>
<u>58</u>	GEN	Top Lift Enterprises	12343 Highway 50 Bolton ON	ESE/61.5	-1.60	<u>265</u>
<u>58</u>	GEN	Top Lift Enterprises	12343 Highway 50 Bolton ON L7E 1M3	ESE/61.5	-1.60	<u>266</u>
<u>58</u>	GEN	Top Lift Enterprises	12343 Highway 50 Bolton ON L7E 1M3	ESE/61.5	-1.60	<u>266</u>

Map Key	DB	Company/Site Name	Address	Dir/Dist (m)	Elev Diff (m)	Page Number
58	GEN	Top Lift Enterprises	12343 Highway 50 Bolton ON L7E 1M3	ESE/61.5	-1.60	<u>266</u>
<u>58</u>	GEN	Top Lift Enterprises Bolton	12343 Highway 50 Bolton ON L7E 1M3	ESE/61.5	-1.60	<u>267</u>
58	GEN	Top Lift Enterprises Bolton	12343 Highway 50 Bolton ON L7E 1M3	ESE/61.5	-1.60	<u>267</u>
<u>58</u>	SPL	Top Lift Enterprises	12343 Hwy 50 Caledon ON NA	ESE/61.5	-1.60	<u>268</u>
<u>59</u>	SPL		2 INDUSTRIAL RD, CALEDON <unofficial> Caledon ON</unofficial>	NNW/135.6	5.95	<u>268</u>
<u>60</u>	WWIS		BOLTON ON <i>Well ID:</i> 7196142	NNW/109.8	5.95	<u>269</u>
<u>61</u>	PINC		12550 Highway 50, Vaughan ON	WNW/41.7	5.95	<u>271</u>
61	PINC		12550 Regional Road 50, Bolton ON	WNW/41.7	5.95	272
<u>62</u>	wwis		lot 2 con 7 BOLTON ON <i>Well ID:</i> 7229211	E/212.8	-2.05	272
63	EHS		12550 Highway 50 (Queen Street S), Bolton Bolton ON	WNW/6.8	5.95	274
<u>64</u>	WWIS		ON <i>Well ID:</i> 7205569	E/211.4	-2.05	275
<u>65</u>	WWIS		BOLTON ON Well ID: 7219133	E/225.6	-1.70	<u>275</u>
<u>67</u>	EHS		12343 Hwy 50 Bolton ON	E/194.8	-2.05	278

Map Key	DB	Company/Site Name	Address	Dir/Dist (m)	Elev Diff (m)	Page Number
68	CA		12543 Highway No. 50 Caledon ON	NNW/98.8	6.25	<u>278</u>
<u>68</u>	EBR	Michael Mario Savo	12543 Highway No. 50 Caledon Ontario L7E 1M4 Caledon ON	NNW/98.8	6.25	<u>279</u>
68	EHS		12543 Highway 50 Bolton ON L7E 1M4	NNW/98.8	6.25	<u>279</u>
68	EHS		12543 Highway 50 Bolton ON L7E 1M4	NNW/98.8	6.25	<u>279</u>
68	ECA	Michael Mario Savo	12543 Highway No. 50 Caledon ON L7E 1M4	NNW/98.8	6.25	<u>280</u>
<u>69</u>	BORE		ON	NNW/139.6	5.95	<u>280</u>
70	GEN	Fleetex Transport Ltd	30 Simona Drive Bolton ON L7E 4E8	S/221.4	1.71	281
70	GEN	Fleetex Transport Ltd	30 Simona Drive Bolton ON L7E 4E8	S/221.4	1.71	<u>281</u>
<u>71</u>	EBR	Vincent Dimauro	12553 HIghway 50 Caledon Ontario L7E 5T3 Caledon ON	NW/79.4	6.80	<u>281</u>
<u>71</u>	CA	Vincent Dimauro	12553 Hlghway 50 Caledon ON	NW/79.4	6.80	282
<u>71</u>	ECA	Vincent Dimauro	12553 Highway 50 Caledon ON L7E 5T3	NW/79.4	6.80	<u>282</u>
<u>72</u>	GEN	Fleetex Transport Ltd	30 Simona Drive Bolton ON L7E 4E8	S/236.9	1.03	<u>282</u>

Map Key	DB	Company/Site Name	Address	Dir/Dist (m)	Elev Diff (m)	Page Number
<u>72</u>	GEN	Fleetex Transport Ltd	30 Simona Drive Bolton ON L7E 4E8	S/236.9	1.03	283
<u>73</u>	wwis		BOLTON ON Well ID: 7263877	NW/63.8	6.95	283
<u>74</u>	SCT	Peri Formwork Systems Inc.	45 Nixon Rd Bolton ON L7E 1K1	W/248.7	4.95	286
74	GEN	Peri Formworks Systems, Inc. Canada	45 Nixon Road Bolton ON L7E 1K1	W/248.7	4.95	286
74	GEN	Peri Formworks Systems, Inc. Canada	45 Nixon Road Bolton ON L7E 1K1	W/248.7	4.95	286
74	GEN	Peri Formworks Systems, Inc. Canada	45 Nixon Road Bolton ON	W/248.7	4.95	286
74	GEN	Peri Formworks Systems, Inc. Canada	45 Nixon Road Bolton ON L7E 1K1	W/248.7	4.95	287
74	GEN	Peri Formworks Systems, Inc. Canada	45 Nixon Road Bolton ON L7E 1K1	W/248.7	4.95	<u>287</u>
<u>75</u>	WWIS		ON <i>Well ID:</i> 7212225	ESE/117.5	-3.22	288
<u>76</u>	CA	HI-TEK ENGINEERED DESIGN TRANSPORTATION	4 INDUSTRIAL ROAD CALEDON TOWN ON	N/247.6	4.95	289
<u>76</u>	GEN	ALL PURPOSE FLOAT SERVICES INC.	4 INDUSTRIAL ROAD BOLTON ON L7E 1K6	N/247.6	4.95	289
<u>76</u>	GEN	HI-TEK ENGINEERED DESIGN TRANSPORTATION	4 INDUSTRIAL ROAD BOLTON ON L7E 1K6	N/247.6	4.95	289
<u>76</u>	EHS		4 Industrial Road Bolton ON L7E 1K6	N/247.6	4.95	290

Map Key	DB	Company/Site Name	Address	Dir/Dist (m)	Elev Diff (m)	Page Number
<u>76</u>	CA	Genant Enterprises Inc.	4 Industrial Rd Vaughan ON	N/247.6	4.95	<u>290</u>
<u>76</u>	GEN	HI-Tek Engineered Design Transportation	4 Industrial Road Bolton ON L7E 1K6	N/247.6	4.95	<u>290</u>
<u>76</u>	ECA	Genant Enterprises Inc.	4 Industrial Rd Vaughan ON L7E 1S1	N/247.6	4.95	<u>290</u>
<u>77</u>	WWIS		lot 3 con 7 ON <i>Well ID:</i> 4904095	NNW/212.5	5.95	<u>291</u>
<u>78</u>	WWIS		lot 3 con 6 ON <i>Well ID:</i> 4903682	WNW/116.5	5.95	<u>295</u>
<u>79</u>	EASR	PICASO TRUCKLINES INC.	68 COMMERCIAL RD BOLTON ON L7E 1K4	N/243.7	5.13	<u>299</u>
<u>79</u>	GEN	Hi Tek Engineered	68 Commerial Road Bolton ON L7E1K6	N/243.7	5.13	300
<u>79</u>	EASR	9135626 CANADA INC.	68 COMMERCIAL RD BOLTON ON L7E 1K4	N/243.7	5.13	300
<u>79</u>	ECA	9135626 Canada Inc.	68 Commercial Road Caledon ON L7E 1C2	N/243.7	5.13	300
<u>79</u>	GEN	Hi Tek Engineered	68 Commerial Road Bolton ON L7E1K6	N/243.7	5.13	<u>301</u>
<u>80</u>	WWIS		lot 2 con 7 ON <i>Well ID:</i> 4900361	ESE/29.1	-4.05	<u>301</u>
<u>81</u>	EHS		12596 50 Highway BOLTON ON	WNW/44.6	6.95	303
<u>82</u>	WWIS		lot 3 con 7 ON <i>Well ID:</i> 4904849	NW/40.7	6.95	304
			TOUR ID. TOUTUTO			

Map Key	DB	Company/Site Name	Address	Dir/Dist (m)	Elev Diff (m)	Page Number
83	wwis		BOLTON ON	NNW/184.1	6.59	308
84	GEN	Globetrotter Rv Rentals and Sale	Well ID: 7263862 12563 Hwy#50 Bolton ON L7E 1M4	NW/95.3	6.95	<u>310</u>
84	GEN	Globetrotter Rv inc	12563 Hwy#50 Bolton ON L7E1M4	NW/95.3	6.95	<u>310</u>
85	EHS		12563 50 Hwy Caledon ON L7E1M4	NW/99.3	6.95	<u>310</u>
86	wwis		lot 3 con 7 BOLTON ON Well ID: 7263863	NW/58.8	6.95	<u>311</u>
87	WWIS		lot 3 con 6 ON <i>Well ID:</i> 4908578	WNW/139.8	5.95	<u>313</u>
88	EHS		8 HOPCROFT ROAD TOWN OF CALEDON (BOLTON) ON	W/227.6	4.95	317
89	SCT	ATTOGRAM CORPORATION	12295 HIGHWAY 50 BOLTON ON L7E 1M2	ESE/55.4	-4.05	<u>317</u>
89	SCT	ATTOGRAM CORP.	12295 Highway 50 Bolton ON L7E 1M2	ESE/55.4	-4.05	<u>318</u>
<u>89</u>	RST	12 FLAGS DEVELOPMENTS LTD	12295 HWY 50 BOLTON ON L7E 1M2	ESE/55.4	-4.05	<u>318</u>
<u>89</u>	GEN	ALBION RADIOLOGICAL ASSOCIATES 02-799	12295 HIGHWAY 50 BOLTON ON L7E 5R9	ESE/55.4	-4.05	<u>318</u>
89	GEN	ALBION RADIOLOGICAL ASSOCIATES	12295 HIGHWAY 50 BOLTON ON L7E 5R9	ESE/55.4	-4.05	<u>318</u>
<u>89</u>	GEN	Astra Fertility Group	12295 HWY#50 Bolton ON L7E 1M2	ESE/55.4	-4.05	<u>319</u>

Map Key	DB	Company/Site Name	Address	Dir/Dist (m)	Elev Diff (m)	Page Number
89	GEN	Astra Fertility Group	12295 HWY#50 Bolton ON	ESE/55.4	-4.05	<u>319</u>
89	GEN	Astra Fertility Group	12295 HWY#50 Bolton ON	ESE/55.4	-4.05	<u>319</u>
<u>89</u>	GEN	Astra Fertility Group	12295 HWY#50 Bolton ON	ESE/55.4	-4.05	<u>320</u>
89	GEN	Astra Fertility Group	12295 HWY#50 Bolton ON L7E 1M2	ESE/55.4	-4.05	<u>320</u>
89	EHS		12295 Regional Road 50 Caledon ON	ESE/55.4	-4.05	320
<u>89</u>	EHS		12295 50 Hwy Caledon ON L7E1M2	ESE/55.4	-4.05	320
<u>89</u>	GEN	Astra Fertility Group	12295 HWY#50 Bolton ON	ESE/55.4	-4.05	321
<u>89</u>	EHS		12295 Highway 50 Bolton ON	ESE/55.4	-4.05	321
<u>89</u>	GEN	Dr Essam Michael Medicine Professional Corporation	12295 HWY#50 Bolton ON L7E 1M2	ESE/55.4	-4.05	321
<u>89</u>	GEN	Dr. Pratibha kankaria Medicine professional corp.	12295 Hwy 50, Suite 207 Bolton ON L7E 1M2	ESE/55.4	-4.05	321
<u>89</u>	GEN	Dr. Pratibha kankaria Medicine professional corp.	12295 Hwy 50, Suite 207 Bolton ON L7E 1M2	ESE/55.4	-4.05	322
<u>89</u>	GEN	Astra Fertility Group	12295 HWY#50 Bolton ON L7E 1M2	ESE/55.4	-4.05	322
<u>89</u>	GEN	Astra Fertility Group	12295 HWY#50 Bolton ON L7E 1M2	ESE/55.4	-4.05	322

Map Key	DB	Company/Site Name	Address	Dir/Dist (m)	Elev Diff (m)	Page Number
<u>89</u>	GEN	Dr. Pratibha kankaria Medicine professional corp.	12295 Hwy 50, Suite 207 Bolton ON L7E 1M2	ESE/55.4	-4.05	322
89	GEN	C.M. Weicker Medicine	12295 Highway 50 Suite 209 Bolton ON L7E 1M2	ESE/55.4	-4.05	323
<u>89</u>	GEN	Dr Essam Michael Medicine Professional Corporation	12295 HWY#50 Bolton ON L7E 1M2	ESE/55.4	-4.05	323
<u>89</u>	EHS		12295 Highway 50 Bolton ON L7E 1M2	ESE/55.4	-4.05	323
89	GEN	Dr. Pratibha kankaria Medicine professional corp.	12295 Hwy 50, Suite 207 Bolton ON L7E 1M2	ESE/55.4	-4.05	324
89	GEN	Dr Essam Michael Medicine Professional Corporation	12295 HWY#50 Bolton ON L7E 1M2	ESE/55.4	-4.05	324
89	GEN	C.M. Weicker Medicine	12295 Highway 50 Suite 209 Bolton ON L7E 1M2	ESE/55.4	-4.05	324
90	SPL		12596 Regional Road 50 Caledon ON	WNW/15.1	6.95	324
<u>91</u>	WWIS		BOLTON ON Well ID: 7263876	NNW/174.1	6.95	325
<u>92</u>	GEN	Northpoint Veterinary Hospital Professional Corp	12599 Hwy 50, Unit 4 Bolton ON L7E 1M4	NW/49.2	7.95	327
92	GEN	Northpoint Veterinary Hospital Professional Corp	12599 Hwy 50, Unit 4 Bolton ON L7E 1M4	NW/49.2	7.95	328
<u>93</u>	WWIS		BOLTON ON Well ID: 7263868	NW/126.5	7.95	328
94	EHS		12621 50 Hwy Caledon ON L7E1M4	NW/51.5	7.95	330

Map Key	DB	Company/Site Name	Address	Dir/Dist (m)	Elev Diff (m)	Page Number
95	PRT	CRUISE CANADA INC	12275 QUEEN ST HWY 50 BOLTON ON	ESE/74.6	-4.90	<u>331</u>
95	PES	UNITED LUMBER HOME HARDWARE	12275 HIGHWAY 50 SOUTH BOLTON ON	ESE/74.6	-4.90	<u>331</u>
<u>95</u>	EHS		12275 Highway 50 Caledon ON	ESE/74.6	-4.90	<u>331</u>
95	GEN	CRUISE CANADA INC.	12275 HIGHWAY # 50 BOLTON ON L7E 1M1	ESE/74.6	-4.90	<u>331</u>
95	GEN	CRUISE CANADA INC.	12275 HIGHWAY 50 BOLTON ON L7E 1M1	ESE/74.6	-4.90	332
95	EXP	CRUISE CANADA INC	12275 QUEEN ST HWY 50 BOLTON ON	ESE/74.6	-4.90	332
95	EXP	CRUISE CANADA INC	12275 QUEEN ST HWY 50 BOLTON ON	ESE/74.6	-4.90	332
95	GEN	CRUISE CANADA INC.	12275 HIGHWAY 50 BOLTON ON	ESE/74.6	-4.90	333
<u>95</u>	GEN	CRUISE CANADA INC.	12275 HIGHWAY 50 BOLTON ON	ESE/74.6	-4.90	333
<u>95</u>	GEN	CRUISE CANADA INC.	12275 HIGHWAY 50 BOLTON ON	ESE/74.6	-4.90	333
<u>95</u>	GEN	CRUISE CANADA INC.	12275 HIGHWAY 50 BOLTON ON L7E 1M1	ESE/74.6	-4.90	<u>334</u>
<u>95</u>	GEN	CRUISE CANADA INC.	12275 HIGHWAY 50 BOLTON ON	ESE/74.6	-4.90	334
<u>95</u>	GEN	CRUISE CANADA INC.	12275 HIGHWAY 50 BOLTON ON L7E 1M1	ESE/74.6	-4.90	335

Map Key	DB	Company/Site Name	Address	Dir/Dist (m)	Elev Diff (m)	Page Number
95	GEN	CRUISE CANADA INC.	12275 HIGHWAY 50 BOLTON ON L7E 1M1	ESE/74.6	-4.90	335
95	GEN	CRUISE CANADA INC.	12275 HIGHWAY 50 BOLTON ON L7E 1M1	ESE/74.6	-4.90	<u>335</u>
95	GEN	CRUISE CANADA INC. YYZ	12275 HIGHWAY 50 BOLTON ON L7E 1M1	ESE/74.6	-4.90	<u>336</u>
95	GEN	CRUISE CANADA INC. YYZ	12275 HIGHWAY 50 BOLTON ON L7E 1M1	ESE/74.6	-4.90	336
96	EHS		70 Pillsworth Road Bolton ON L7E 4G7	SSE/248.2	-0.21	336
96	GEN	EMERSON ELECTRIC CANADA LIMITED	70 PILLSWORTH ROAD UNIT 102 BOLTON ON L7E 4G7	SSE/248.2	-0.21	337
96	GEN	Pactiv Canada Inc	70 Pillsworth Road, Unit 101 Bolton ON	SSE/248.2	-0.21	337
96	GEN	EMERSON ELECTRIC CANADA LIMITED	70 PILLSWORTH ROAD UNIT 102 BOLTON ON L7E 4G7	SSE/248.2	-0.21	337
<u>96</u>	GEN	EMERSON ELECTRIC CANADA LIMITED	70 PILLSWORTH ROAD UNIT 102 BOLTON ON	SSE/248.2	-0.21	337
<u>96</u>	GEN	Pactiv Canada Inc	70 Pillsworth Road, Unit 101 Bolton ON	SSE/248.2	-0.21	338
<u>96</u>	EHS		70 Pillsworth Rd Caledon ON L7E4G7	SSE/248.2	-0.21	338
<u>96</u>	GEN	Pactiv Canada Inc	70 Pillsworth Road, Unit 101 Bolton ON L7E 4G7	SSE/248.2	-0.21	338
<u>96</u>	GEN	EMERSON ELECTRIC CANADA LIMITED	70 PILLSWORTH ROAD UNIT 102 BOLTON ON L7E 4G7	SSE/248.2	-0.21	339

Map Key	DB	Company/Site Name	Address	Dir/Dist (m)	Elev Diff (m)	Page Number
96	GEN	EMERSON ELECTRIC CANADA LIMITED	70 PILLSWORTH ROAD UNIT 102 BOLTON ON L7E 4G7	SSE/248.2	-0.21	339
96	GEN	Pactiv Canada Inc	70 Pillsworth Road, Unit 101 Bolton ON L7E 4G7	SSE/248.2	-0.21	<u>339</u>
96	GEN	EMERSON ELECTRIC CANADA LIMITED	70 PILLSWORTH ROAD UNIT 102 BOLTON ON L7E 4G7	SSE/248.2	-0.21	340
96	GEN	Pactiv Canada Inc	70 Pillsworth Road, Unit 101 Bolton ON L7E 4G7	SSE/248.2	-0.21	340
96	GEN	Pactiv Canada Inc	70 Pillsworth Road, Unit 101 Bolton ON L7E 4G7	SSE/248.2	-0.21	<u>340</u>
96	GEN	Pactiv Canada Inc	70 Pillsworth Road, Unit 101 Bolton ON L7E 4G7	SSE/248.2	-0.21	<u>341</u>
97	PES	CANADIAN TIRE STORE #197	99 MCEWAN DR E BOLTON ON L7E 2Z7	NNW/204.6	7.95	341
97	GEN	Canadian Tire	99 McEwan Dr. E Bolton ON L7E 2Z7	NNW/204.6	7.95	342
<u>97</u>	RST	CANADIAN TIRE GAS BAR	99 MCEWAN DR E BOLTON ON L7E 2Z7	NNW/204.6	7.95	342
<u>97</u>	EHS		99 McEwan Drive E Bolton ON L7E 2Z7	NNW/204.6	7.95	342
<u>97</u>	GEN	Canadian Tire #197	99 McEwan Dr. E. Bolton ON L7E 2Z7	NNW/204.6	7.95	342
<u>97</u>	PES	HARTWIND SALES LIMITED O/A CANADIAN TIRE #197	99 MCEWAN DR. BOLTON ON L7E2Z7	NNW/204.6	7.95	343
<u>97</u>	GEN	Hartwind Sales Limited	99 McEwan Dr. E. Bolton ON L7E 2Z7	NNW/204.6	7.95	<u>344</u>

Map Key	DB	Company/Site Name	Address	Dir/Dist (m)	Elev Diff (m)	Page Number
97	GEN	Canadian Tire	99 McEwan Dr. E Bolton ON L7E 2Z7	NNW/204.6	7.95	<u>344</u>
97	GEN	Canadian Tire	99 McEwan Dr. E Bolton ON L7E 2Z7	NNW/204.6	7.95	345
97	GEN	Hartwind Sales Limited	99 McEwan Dr. E. Bolton ON L7E 2Z7	NNW/204.6	7.95	<u>345</u>
97	GEN	Canadian Tire	99 McEwan Dr. E Bolton ON L7E 2Z7	NNW/204.6	7.95	<u>346</u>
97	GEN	Hartwind Sales Limited	99 McEwan Dr. E. Bolton ON L7E 2Z7	NNW/204.6	7.95	<u>346</u>
97	PES	HARTWIND SALES LIMITED O/A CANADIAN TIRE #197	99 MCEWAN DR. BOLTON ON L7E2Z7	NNW/204.6	7.95	<u>347</u>
97	GEN	Hartwind Sales Limited	99 McEwan Dr. E. Bolton ON L7E 2Z7	NNW/204.6	7.95	348
97	RST	CANADIAN TIRE GAS BAR	99 MCEWAN DR E BOLTON ON L7E2Z7	NNW/204.6	7.95	348
<u>97</u>	GEN	Hartwind Sales Limited	99 McEwan Dr. E. Bolton ON	NNW/204.6	7.95	349
<u>97</u>	PES	A+J MARSHALL HOLDINGS LTD. O/A CANADIAN TIRE	99 MCEWAN DR E BOLTON ON L7E2Z7	NNW/204.6	7.95	<u>350</u>
97	GEN	Hartwind Sales Limited	99 McEwan Dr. E. Bolton ON L7E 2Z7	NNW/204.6	7.95	<u>350</u>
97	GEN	A & J Marshall Holdings Ltd	99 McEwan Dr. E. Bolton ON L7E 2Z7	NNW/204.6	7.95	<u>351</u>
<u>97</u>	GEN	Hartwind Sales Limited	99 McEwan Dr. E. Bolton ON L7E 2Z7	NNW/204.6	7.95	<u>352</u>

Map Key	DB	Company/Site Name	Address	Dir/Dist (m)	Elev Diff (m)	Page Number
97	GEN	A & J Marshall Holdings Ltd	99 McEwan Dr. E. Bolton ON L7E 2Z7	NNW/204.6	7.95	<u>353</u>
97	GEN	A & J Marshall Holdings Ltd	99 McEwan Dr. E. Bolton ON L7E 2Z7	NNW/204.6	7.95	353
98	ECA	Bolton Gateway Developments Inc.	12378, 12370, 12330, 12302, 12262, 12246 Albion-Vaughan Road Caledon ON L5V 1B5	ESE/176.2	-4.05	<u>354</u>
99	EHS		7 Loring drive Bolton ON	WNW/232.3	6.33	354
100	WWIS		lot 2 con 6 ON <i>Well ID:</i> 4905070	SE/17.1	-4.80	<u>354</u>
101	WWIS		lot 2 con 7 ON <i>Well ID:</i> 4903711	ESE/225.9	-3.06	<u>358</u>
102	WWIS		lot 2 con 7 BOLTON ON <i>Well ID:</i> 7235624	ESE/250.2	-3.11	<u>362</u>
103	SCT	THE ENTERPRISE	12612 Hwy 50 S Bolton ON L7E 5T1	WNW/34.1	9.58	<u>364</u>
103	SCT	Caledon Italian Bakery	12612 Hwy 50 Unit 33 Bolton ON L7E 1T6	WNW/34.1	9.58	<u>364</u>
103	SCT	The Caledon Enterprise	12612 Hwy 50 S Bolton ON L7E 5T1	WNW/34.1	9.58	<u>365</u>
103	SCT	Flexopedic Mattress Inc	12612 Highway 50 Unit 30 Bolton ON L7E 1T6	WNW/34.1	9.58	<u>365</u>
103	SCT	Caledon Italian Bakery	12612 Highway 50 Unit 33 Bolton ON L7E 1T6	WNW/34.1	9.58	<u>365</u>
103	SCT	Metroland Printing, Publishing & Distribution Ltd The Caledon Enterprise	12612 Hwy 50 S Bolton ON L7E 5T1	WNW/34.1	9.58	<u>365</u>

Map Key	DB	Company/Site Name	Address	Dir/Dist (m)	Elev Diff (m)	Page Number
103	SCT	Caledon Italian Bakery Ltd.	12612 Highway 50 Unit 33 Bolton ON L7E 1T6	WNW/34.1	9.58	<u>365</u>
<u>103</u>	SCT	The Caledon Enterprise	12612 Hwy 50 Bolton ON L7E 1T6	WNW/34.1	9.58	<u>366</u>
<u>103</u>	SCT	Flexopedic Mattress Inc.	12612 Hwy 50 Unit 30 Bolton ON L7E 1T6	WNW/34.1	9.58	366
<u>103</u>	SCT	The Caledon Enterprise	12612 Highway 50 Bolton ON L7E 1T6	WNW/34.1	9.58	<u>366</u>
103	SCT	Buonissimo Italian Bakery	12612 Hwy 50 Unit 33 Bolton ON L7E 1T6	WNW/34.1	9.58	<u>366</u>
103	GEN	North Hill Animal Hospital Professional Corporatio	12612 Hwy 50 unit 11 Bolton ON	WNW/34.1	9.58	<u>367</u>
103	GEN	North Hill Animal Hospital Professional Corporatio	12612 Hwy 50 unit 11 Bolton ON	WNW/34.1	9.58	<u>367</u>
103	GEN	North Hill Animal Hospital Professional Corporatio	12612 Hwy 50 unit 11 Bolton ON	WNW/34.1	9.58	<u>367</u>
103	GEN	North Hill Animal Hospital Professional Corporatio	12612 Hwy 50 unit 11 Bolton ON	WNW/34.1	9.58	368
103	GEN	North Hill Animal Hospital Professional Corporatio	12612 Hwy 50 unit 11 Bolton ON	WNW/34.1	9.58	<u>368</u>
103	SPL	Hydro One Brampton Networks Inc.	12612 Highway 50 Bolton Caledon ON NA	WNW/34.1	9.58	<u>369</u>
103	GEN	North Hill Animal Hospital Professional Corporatio	12612 Hwy 50 unit 11 Bolton ON L7E1T6	WNW/34.1	9.58	<u>369</u>
103	GEN	North Hill Animal Hospital Professional Corporatio	12612 Hwy 50 unit 11 Bolton ON L7E1T6	WNW/34.1	9.58	<u>369</u>

Map Key	DB	Company/Site Name	Address	Dir/Dist (m)	Elev Diff (m)	Page Number
103	GEN	North Hill Animal Hospital Professional Corporatio	12612 Hwy 50 unit 11 Bolton ON L7E1T6	WNW/34.1	9.58	<u>370</u>
103	GEN	North Hill Animal Hospital Professional Corporatio	12612 Hwy 50 unit 11 Bolton ON L7E1T6	WNW/34.1	9.58	<u>370</u>
103	GEN	North Hill Animal Hospital Professional Corporatio	12612 Hwy 50 unit 11 Bolton ON L7E1T6	WNW/34.1	9.58	<u>371</u>
<u>104</u>	SCT	Technical Mold Services Inc.	5 Loring Dr Bolton ON L7E 1Y1	WNW/198.3	6.89	<u>371</u>
104	GEN	Technical Mold Services Incorporated	5 Loring Drive Bolton ON L7E 1Y1	WNW/198.3	6.89	<u>371</u>
104	GEN	Technical Mold Services Incorporated	5 Loring Drive Bolton ON L7E 1Y1	WNW/198.3	6.89	<u>372</u>
104	GEN	Technical Mold Services Incorporated	5 Loring Drive Bolton ON L7E 1Y1	WNW/198.3	6.89	<u>372</u>
104	GEN	Technical Mold Services Incorporated	5 Loring Drive Bolton ON L7E 1Y1	WNW/198.3	6.89	<u>372</u>
104	GEN	Technical Mold Services Incorporated	5 Loring Drive Bolton ON L7E 1Y1	WNW/198.3	6.89	<u>373</u>
104	GEN	Technical Mold Services Incorporated	5 Loring Drive Bolton ON	WNW/198.3	6.89	<u>373</u>
104	GEN	Technical Mold Services Incorporated	5 Loring Drive Bolton ON L7E 1Y1	WNW/198.3	6.89	<u>373</u>
104	GEN	Technical Mold Services Incorporated	5 Loring Drive Bolton ON L7E 1Y1	WNW/198.3	6.89	<u>374</u>
104	GEN	Technical Mold Services Incorporated	5 Loring Drive Bolton ON L7E 1Y1	WNW/198.3	6.89	<u>374</u>

Map Key	DB	Company/Site Name	Address	Dir/Dist (m)	Elev Diff (m)	Page Number
<u>105</u>	wwis		lot 2 con 7 BOLTON ON <i>Well ID</i> : 7235626	ESE/223.5	-4.05	<u>374</u>
106	WWIS		lot 2 con 7 BOLTON ON Well ID: 7177345	ESE/213.6	-4.05	<u>376</u>
<u>107</u>	FSTH	CANADIAN TIRE CORP LTD **	59 MCEWEN DR BOLTON ON	NW/50.1	8.95	<u>378</u>
<u>107</u>	FSTH	CANADIAN TIRE CORP LTD C/O Canadian Tire Petroleum 17 Flr	59 MCEWEN DR BOLTON ON	NW/50.1	8.95	<u>379</u>
107	FST	CANADIAN TIRE CORPORATION, LIMITED	59 MCEWEN DR BOLTON ON L7E 2Z7	NW/50.1	8.95	<u>379</u>
107	FST	CANADIAN TIRE CORPORATION, LIMITED	59 MCEWEN DR BOLTON ON L7E 2Z7	NW/50.1	8.95	<u>380</u>
107	FST	CANADIAN TIRE CORPORATION, LIMITED	59 MCEWEN DR BOLTON ON L7E 2Z7	NW/50.1	8.95	380
107	FST	CANADIAN TIRE CORPORATION, LIMITED	59 MCEWEN DR BOLTON ON L7E 2Z7	NW/50.1	8.95	<u>380</u>
108	WWIS		lot 4 con 6 ON <i>Well ID:</i> 4900317	WNW/13.6	9.95	<u>380</u>
109	WWIS		lot 4 con 7 ON <i>Well ID:</i> 4900368	NW/32.3	9.29	383
<u>110</u>	SPL		Southwest corner of Highway 50 and McEwan, Bolton <unofficial> Caledon ON</unofficial>	NW/8.1	9.95	387
111	EBR	Nor Galaxy Group	21 Parr Boulevard Caledon, Regional Municipality of Peel L7E 4G3 TOWN OF CALEDON ON	SE/68.8	-4.41	388

Map Key	DB	Company/Site Name	Address	Dir/Dist (m)	Elev Diff (m)	Page Number
111	CA	Nor Galaxy Group	21 Parr Blvd Bolton Caledon ON	SE/68.8	-4.41	388
111	ECA	Nor Galaxy Group	21 Parr Blvd Bolton Caledon ON L7E 4G3	SE/68.8	-4.41	388
<u>111</u>	GEN	Premier Stone Ltd	21 Parr Blvd, Unit 9 Bolton ON L7E 4G3	SE/68.8	-4.41	<u>389</u>
111	GEN	Premier Stone Ltd	21 Parr Blvd, Unit 9 Bolton ON L7E 4G3	SE/68.8	-4.41	<u>389</u>
112	SCT	Roopa Knitting Mills Ltd.	77 Pillsworth Road Unit-7 Bolton ON L7E 4G4	SE/136.3	-3.09	<u>389</u>
112	GEN	Roopa Knitting Mills Ltd.	77 Pillsworth Road, Unit-7 Bolton ON L7E 4G4	SE/136.3	-3.09	<u>389</u>
112	GEN	Roopa Knitting Mills Ltd.	77 Pillsworth Road, Unit-7 Bolton ON L7E 4G4	SE/136.3	-3.09	390
112	GEN	Roopa Knitting Mills Ltd.	77 Pillsworth Road, Unit-7 Bolton ON	SE/136.3	-3.09	<u>390</u>
112	GEN	Peel Standard Condo Corp. # 852	77 Pillsworth Rd Bolton ON	SE/136.3	-3.09	<u>390</u>
112	GEN	Roopa Knitting Mills Ltd.	77 Pillsworth Road, Unit-7 Bolton ON L7E 4G4	SE/136.3	-3.09	<u>390</u>
112	GEN	Roopa Knitting Mills Ltd.	77 Pillsworth Road, Unit-7 Bolton ON L7E 4G4	SE/136.3	-3.09	<u>391</u>
112	GEN	Roopa Knitting Mills Ltd.	77 Pillsworth Road, Unit-7 Bolton ON L7E 4G4	SE/136.3	-3.09	<u>391</u>
112	GEN	Roopa Knitting Mills Ltd.	77 Pillsworth Road, Unit-7 Bolton ON L7E 4G4	SE/136.3	-3.09	<u>391</u>

Map Key	DB	Company/Site Name	Address	Dir/Dist (m)	Elev Diff (m)	Page Number
113	CA	STEELES-JANE PROPERTIES INCPT. LOT 4	3&5 MCEWAN DR. & 0.1 HWY. #50 CALEDON TOWN ON	WNW/62.9	9.95	<u>392</u>
114	CA	STEELES-JANE PROERTIES INCPT. LOT 4	3 & 5 MCEWAN DR./0.1 HWY. #50 CALEDON TOWN ON	WNW/62.8	9.95	<u>392</u>
116	WWIS		lot 2 con 7 ON Well ID : 4904182	SE/10.1	-5.05	<u>392</u>
117	wwis		lot 2 con 7 ON Well ID: 4904179	ESE/155.2	-4.12	<u>396</u>
118	WWIS		lot 2 con 7 ON Well ID: 4904931	ESE/132.5	-4.87	<u>401</u>
119	wwis		lot 2 con 7 BOLTON ON	ESE/103.0	-5.10	<u>405</u>
120	wwis		Well ID: 7236035 lot 4 con 7 ON	NW/140.9	9.35	406
121	EHS		Well ID: 4900370 12684 Highway 50 Bolton ON L7E 1L9	NW/2.0	9.95	<u>409</u>
121	EHS		12684 Highway 50 Bolton ON	NW/2.0	9.95	409
122	wwis		lot 2 con 7 ON Well ID: 4900362	SE/16.3	-5.05	<u>409</u>
123	EHS		10 McEwan Drive Bolton ON L7E 1H1	WNW/138.0	8.93	412
124	SCT	SUN GLO HOUSEHOLD PRODUCTS INC	21 LORING CRT UNIT 4-5 BOLTON ON L7E 1H5	WNW/230.0	6.95	<u>412</u>
124	GEN	JOBAL-MACHINING (OUT OF BUSINESS) 22-457	21 LORING COURT BOLTON ON L7E 1H5	WNW/230.0	6.95	<u>413</u>

Map Key	DB	Company/Site Name	Address	Dir/Dist (m)	Elev Diff (m)	Page Number
125	EHS		50 McEwan Drive East Bolton ON L7E 2Y3	NW/127.1	9.95	413
126	WWIS		lot 1 con 7 ON <i>Well ID</i> : 4903812	SE/8.2	-5.05	413
127	wwis		lot 1 con 7 KLEINBURG ON Well ID: 7302031	ESE/30.4	-5.05	<u>417</u>
128	EHS		86 Pillsworth Rd Caledon ON	SE/226.4	-4.05	419
129	EHS		Queen Street South And Mcewan Drive West Bolton ON	WNW/18.0	10.95	419
130	WWIS		lot 1 con 6 ON <i>Well ID:</i> 4903570	SE/74.7	-5.05	<u>420</u>
131	HINC		12199 HIGHWAY 50 BOLTON ON	ESE/43.7	-5.05	422
132	WWIS		BOLTON ON Well ID: 7231571	SE/17.2	-5.05	423
133	WWIS		lot 29 con 11 ON <i>Well ID:</i> 6907218	ESE/240.5	-5.05	425
134	wwis		lot 4 con 6 BOLTON ON Well ID: 7206967	WNW/48.6	10.46	<u>427</u>
135	SCT	CORRAUDIT CANADA LIMITED	10 MCEWAN DR UNIT 4 BOLTON ON L7E 1H1	WNW/142.3	8.43	429
135	SCT	CATHODIC TECHNOLOGY LIMITED	10 MCEWAN DR UNIT 4 BOLTON ON L7E 1H1	WNW/142.3	8.43	429
135	SCT	CORRAUDIT (CANADA) LIMITED	10 McEwan Dr Unit 4 Bolton ON L7E 1H1	WNW/142.3	8.43	430

Map Key	DB	Company/Site Name	Address	Dir/Dist (m)	Elev Diff (m)	Page Number
135	SCT	EAZE OUT	10 McEwan Dr Unit 4C Bolton ON L7E 1H1	WNW/142.3	8.43	<u>430</u>
135	SCT	Golden Loaf Bakery Inc.	10 McEwan Dr Unit 5 Bolton ON L7E 1H1	WNW/142.3	8.43	<u>431</u>
135	GEN	EXXOFF INC.	10 MCEWAN DRIVE, UNIT 4C BOLTON ON L7E 1H1	WNW/142.3	8.43	431
135	SCT	Golden Loaf Bakery Inc.	10 McEwan Dr W Unit 5 Bolton ON L7E 1H1	WNW/142.3	8.43	<u>431</u>
135	GEN	Comco Petroleum Management Inc.	10 McEwan Drive West Unit 4 Bolton ON L7E 1H1	WNW/142.3	8.43	432
135	GEN	Comco Petroleum Management Inc.	10 McEwan Drive West Unit 4 Bolton ON L7E 1H1	WNW/142.3	8.43	432
136	FST	PETRO V PLUS LTD.	12182 REGIONAL RD 50 BOLTON ON L7E 1M1	SE/44.2	-5.05	432
136	FST	PETRO V PLUS LTD.	12182 REGIONAL RD 50 BOLTON ON L7E 1M1	SE/44.2	-5.05	432
<u>136</u>	PINC		12182 HWY 50, BOLTON ON	SE/44.2	-5.05	433
<u>137</u>	EHS		12700 50 Hwy Caledon ON L7E1L9	WNW/45.6	10.63	433
<u>138</u>	wwis		BOLTON ON Well ID: 7231573	SE/57.6	-5.05	433
<u>139</u>	wwis		BOLTON ON <i>Well ID:</i> 7231572	SE/17.3	-5.05	436
<u>140</u>	EHS		86 Pillsworth Road Bolton ON L7E 4G8	SE/160.5	-5.05	439

Map Key	DB	Company/Site Name	Address	Dir/Dist (m)	Elev Diff (m)	Page Number
140	EHS		86 Pillsworth Road Caledon ON	SE/160.5	-5.05	439
140	EHS		86 Pillsworth Rd Caledon ON L7E4G8	SE/160.5	-5.05	439
140	EHS		86 Pillsworth Road Caledon ON L7E 1M6	SE/160.5	-5.05	439
141	wwis		lot 1 con 7 ON <i>Well ID:</i> 4904567	ESE/33.2	-6.04	440
142	wwis		BOLTON ON Well ID: 7212297	ESE/201.4	-5.05	<u>444</u>
143	wwis		lot 1 con 6 ON <i>Well ID</i> : 4903571	SE/25.5	-5.05	446
144	wwis		lot 4 con 7 ON <i>Well ID</i> : 4900369	NW/141.8	10.41	449
145	GEN	Radio Shack	40 McEwean Dr. East Unit 4 Bolton ON L7E 2Y3	NW/154.6	10.95	<u>453</u>
145	GEN	The Source by Circuit City	40 McEwean Dr. East Unit 4 Bolton ON L7E 2Y3	NW/154.6	10.95	<u>454</u>
145	GEN	The Source by Circuit City	40 McEwean Dr. East Unit 4 Bolton ON	NW/154.6	10.95	<u>454</u>
145	GEN	The Source by Circuit City	40 McEwean Dr. East Unit 4 Bolton ON	NW/154.6	10.95	<u>454</u>
145	GEN	The Source by Circuit City	40 McEwean Dr. East Unit 4 Bolton ON	NW/154.6	10.95	<u>455</u>
145	GEN	South Bolton Dental Centre	40 McEwan Dr. #5 Bolton ON L7E 2Y3	NW/154.6	10.95	<u>455</u>

Map Key	DB	Company/Site Name	Address	Dir/Dist (m)	Elev Diff (m)	Page Number
145	GEN	South Bolton Dental Centre	40 McEwan Dr. #5 Bolton ON L7E 2Y3	NW/154.6	10.95	<u>456</u>
145	GEN	South Bolton Dental Centre	40 McEwan Dr. #5 Bolton ON L7E 2Y3	NW/154.6	10.95	<u>456</u>
145	GEN	South Bolton Dental Centre	40 McEwan Dr. #5 Bolton ON L7E 2Y3	NW/154.6	10.95	<u>456</u>
146	EHS		12148 Albion Vaughan Rd Vaughan ON L0J1C0	ESE/75.2	-6.60	<u>457</u>
147	HINC		12720 REGIONAL ROAD 50, BUILDING E BOLTON ON	WNW/25.5	10.95	<u>457</u>
148	GEN	THE FORZANI GROUP	12730 HIGHWAY 50 UNIT 1 BOLTON ON L7E4G1	WNW/94.7	9.55	<u>458</u>
148	GEN	FGL SPORTS LIMITED	12730 HIGHWAY 50 UNIT 1 BOLTON ON L7E4G1	WNW/94.7	9.55	458
148	GEN	THE FORZANI GROUP	12730 HIGHWAY 50 UNIT 1 BOLTON ON L7E4G1	WNW/94.7	9.55	<u>458</u>
148	GEN	FGL SPORTS LIMITED	12730 HIGHWAY 50 UNIT 1 BOLTON ON L7E4G1	WNW/94.7	9.55	<u>458</u>
148	GEN	FGL SPORTS LIMITED	12730 HIGHWAY 50 UNIT 1 BOLTON ON L7E4G1	WNW/94.7	9.55	<u>459</u>
<u>149</u>	EHS		Pillsworth Road Caledon ON	SE/86.2	-4.83	<u>459</u>
<u>150</u>	GEN	Agrocrop Exports Ltd.	100 Agrocrop Rd. Bolton ON L7E 4K4	SE/100.9	-5.05	<u>459</u>
<u>151</u>	BORE		ON	NW/39.0	11.94	<u>459</u>

Map Key	DB	Company/Site Name	Address	Dir/Dist (m)	Elev Diff (m)	Page Number
152	WWIS		lot 1 con 7 ON	ESE/67.0	-6.93	<u>460</u>
			Well ID: 4903208			
153	ECA	2033666 Ontario Limited	Highway 50 and Albion- Vaughan Road Caledon ON L7E 5T3	ESE/53.4	-7.05	<u>463</u>
154	WWIS		lot 8 con 4 MILTON ON	NW/0.6	11.09	<u>464</u>
			Well ID: 2810223			
155	SPL		86 Pillsworth Drive, Bolton <unofficial> Caledon ON</unofficial>	SE/247.6	-5.05	<u>466</u>
156	WWIS		lot 1 con 7 ON	SE/31.2	-7.05	<u>467</u>
			Well ID: 4903257			
157	EHS		12720 Highway 50 Bolton ON	WNW/154.7	9.99	<u>470</u>
158	WWIS		lot 4 con 6 BOLTON ON	NW/24.2	10.95	470
			Well ID: 4909587			
159	EHS		12720 Highway 50 Bolton ON	WNW/150.9	9.98	<u>473</u>
<u>160</u>	WWIS		lot 1 con 7 ON	ESE/43.3	-7.05	<u>473</u>
			Well ID: 7310360			
<u>161</u>	WWIS		lot 1 con 7 ON	ESE/59.2	-7.05	475
			Well ID: 4903323			
<u>162</u>	WWIS		lot 4 con 6 CALEDON ON	WNW/158.2	9.95	<u>479</u>
			Well ID: 4909668			
<u>163</u>	EHS		12130 Albion-Vaughan Road Bolton ON	ESE/105.7	-7.05	<u>481</u>
<u>164</u>	GEN	Home Depot Canada	12760 Highway 50 Bolton ON L7E 4G1	WNW/247.2	9.95	<u>481</u>

Map Key	DB	Company/Site Name	Address	Dir/Dist (m)	Elev Diff (m)	Page Number
164	SPL	Krown Rust Control Centre	12760 Hwy 50 and Heeley Rd, Bolton Caledon ON	WNW/247.2	9.95	<u>482</u>
164	EBR	Home Depot of Canada Inc.	12760 Highway 50 Caledon, Regional Municipality of Peel L7E 4G1 TOWN OF CALEDON ON	WNW/247.2	9.95	482
164	CA	Home Depot of Canada Inc.	12760 Highway 50 Bolton Vaughan ON	WNW/247.2	9.95	483
164	PES	HOME DEPOT OF CANADA INC	12760 HWY 50 BOLTON ON L7E 4G1	WNW/247.2	9.95	483
164	EASR	HOME DEPOT OF CANADA INC	12760 HIGHWAY 50 BOLTON ON L7E 4G1	WNW/247.2	9.95	<u>484</u>
164	ECA	Home Depot of Canada Inc.	12760 Highway 50 Bolton Caledon ON	WNW/247.2	9.95	<u>484</u>
164	GEN	Home Depot Canada	12760 Highway 50 Bolton ON	WNW/247.2	9.95	<u>484</u>
164	GEN	Home Depot Canada	12760 Highway 50 Bolton ON	WNW/247.2	9.95	485
164	GEN	Home Depot Canada	12760 Highway 50 Bolton ON	WNW/247.2	9.95	486
164	PES	HOME DEPOT OF CANADA INC	12760 HWY 50 BOLTON ON L7E4G1	WNW/247.2	9.95	486
<u>164</u>	GEN	Home Depot Canada # 7269	12760 Highway 50 Bolton ON L7E 4G1	WNW/247.2	9.95	<u>487</u>
164	GEN	Home Depot Canada # 7269	12760 Highway 50 Bolton ON	WNW/247.2	9.95	<u>487</u>
164	ECA	Home Depot of Canada Inc.	12760 Highway 50 Bolton Caledon ON M3C 4H9	WNW/247.2	9.95	488

Map Key	DB	Company/Site Name	Address	Dir/Dist (m)	Elev Diff (m)	Page Number
164	ECA	Home Depot of Canada Inc.	12760 Highway 50 Bolton Vaughan ON M3C 4H9	WNW/247.2	9.95	488
<u>164</u>	GEN	Home Depot Canada # 7269	12760 Highway 50 Bolton ON L7E 4G1	WNW/247.2	9.95	<u>489</u>
164	GEN	Home Depot Canada # 7269	12760 Highway 50 Bolton ON L7E 4G1	WNW/247.2	9.95	<u>490</u>
164	GEN	Home Depot Canada # 7269	12760 Highway 50 Bolton ON L7E 4G1	WNW/247.2	9.95	<u>490</u>
<u>164</u>	GEN	HOME DEPOT CANADA, THE # 7269	12760 Highway 50 Bolton ON L7E 4G1	WNW/247.2	9.95	<u>491</u>
<u>164</u>	PES	HOME DEPOT OF CANADA INC.	12760 HWY 50 BOLTON ON L7E4G1	WNW/247.2	9.95	<u>492</u>
164	GEN	HOME DEPOT CANADA, THE # 7269	12760 Highway 50 Bolton ON L7E 4G1	WNW/247.2	9.95	<u>492</u>
165	wwis		lot 1 con 6 Caledon ON Well ID: 7245314	SE/206.0	-6.26	<u>493</u>
166	EHS		South of Healey Rd/Hwy 50 intersection Bolton ON	NW/14.1	11.90	<u>496</u>
167	HINC		12788 REGIONAL ROAD 50 CALEDON ON	WNW/75.1	11.16	<u>496</u>
170	GEN	PHELAN BROS. ELECTRIC DIST. LTD.	55 HEALY RD. BOLTON ON LOP 1A6	WNW/129.1	11.33	<u>497</u>
170	GEN	PHELAN BROS. ELECTRIC DIST. LTD. 31-272	55 HEALY RD. BOLTON ON LOP 1A6	WNW/129.1	11.33	<u>497</u>
170	GEN	EXPLORANIUM G.S. LTD. 49- 096	55 HEALEY ROAD, UNIT 7 BOLTON ON L7E 5A2	WNW/129.1	11.33	<u>497</u>

Map Key	DB	Company/Site Name	Address	Dir/Dist (m)	Elev Diff (m)	Page Number
<u>170</u>	GEN	GEORBON (OUT OF BUS) 17- 741	55 HEALEY ROAD C/O 290 HEALEY ROAD BOLTON ON L7E 5A2	WNW/129.1	11.33	498
170	SCT	Induclose Caps and Plugs Ltd.	55 Healey Rd Unit 4 Bolton ON L7E 5A2	WNW/129.1	11.33	<u>498</u>
170	SCT	Charles Printing Company Ltd.	55 Healey Rd Unit 7 Bolton ON L7E 5A2	WNW/129.1	11.33	<u>498</u>
170	SPL		55 Healy Rd, Bolton Caledon ON	WNW/129.1	11.33	<u>499</u>
170	SCT	Phelan Brothers Elect Dist	55 Healey Rd Unit 1 Bolton ON L7E 5A2	WNW/129.1	11.33	<u>499</u>
<u>171</u>	wwis		lot 1 con 6 Caledon ON <i>Well ID:</i> 7245316	SE/208.5	-5.66	<u>499</u>
172	GEN	Challenger Valve Manufacturing	60-1 Healey RD unit #4 Bolton ON L7E 5S5	NW/30.9	13.38	502
173	EBR	CVM Valve Manufacturing Inc.	60 Healey Road Suite 4 Caledon Ontario L7E 5A6 Caledon ON	WNW/235.7	10.91	<u>502</u>
174	SCT	TANCO CHEMICALS LTD.	60 HEALEY RD UNIT 13 BOLTON ON L7E 5T4	WNW/241.6	10.88	<u>502</u>
174	SCT	TANCO CHEMICALS LTD	60 HEALEY RD UNIT 13 BOLTON ON L7E 5T4	WNW/241.6	10.88	<u>503</u>
174	GEN	ALBION RENTAL	FRANK DORNEY MGMT. 60 HEALEY ROAD, UNIT 1 & 2 BOLTON ON L7E 5A5	WNW/241.6	10.88	<u>503</u>
174	GEN	ALBION RENTAL 02-417	FRANK DORNEY MGMT. 60 HEALEY ROAD, UNIT 1 & 2 BOLTON ON L7E 5A5	WNW/241.6	10.88	<u>503</u>

Map Key	DB	Company/Site Name	Address	Dir/Dist (m)	Elev Diff (m)	Page Number
174	GEN	Challenger Valve Manufacturing	60-1 Healey RD unit #4 Bolton ON L7E 5S5	WNW/241.6	10.88	<u>503</u>
174	SCT	Accurate Acrylics	60 Healey Rd Unit 10 Bolton ON L7E 5A6	WNW/241.6	10.88	<u>504</u>
174	SCT	Challenger Valve Manufacturing	60 Healey Rd Unit 4 Bolton ON L7E 5A5	WNW/241.6	10.88	<u>504</u>
174	EBR	Hammersteel Rustorations Inc.	60 Healey Road, Suite 5 Caledon Ontario L7E 5A6 Caledon ON	WNW/241.6	10.88	<u>505</u>
<u>174</u>	CA	Hammersteel Rustorations Inc.	60 Healey Road, Caledon ON	WNW/241.6	10.88	505
<u>174</u>	CA	CVM Valve Manufacturing Inc.	60 Healey Road Caledon ON	WNW/241.6	10.88	<u>505</u>
<u>174</u>	WDS	Maratek Environmental Inc.	60 Healey Rd Caledon ON L7E 5A5	WNW/241.6	10.88	<u>506</u>
174	SCT	Maratek Environmental Inc.	60 Healey Rd Unit 8-9 Bolton ON L7E 5A5	WNW/241.6	10.88	<u>506</u>
174	GEN	Challenger Valve Manufacturing	60-1 Healey RD unit #4 Bolton ON	WNW/241.6	10.88	<u>507</u>
174	GEN	Challenger Valve Manufacturing	60-1 Healey RD unit #4 Bolton ON	WNW/241.6	10.88	<u>507</u>
174	GEN	Challenger Valve Manufacturing	60-1 Healey RD unit #4 Bolton ON	WNW/241.6	10.88	<u>508</u>
174	GEN	Challenger Valve Manufacturing	60-1 Healey RD unit #4 Bolton ON L7E 5S5	WNW/241.6	10.88	<u>508</u>
174	GEN	Challenger Valve Manufacturing	60-1 Healey RD unit #4 Bolton ON	WNW/241.6	10.88	<u>508</u>

Map Key	DB	Company/Site Name	Address	Dir/Dist (m)	Elev Diff (m)	Page Number
174	ECA	CVM Valve Manufacturing Inc.	60 Healey Road Caledon ON	WNW/241.6	10.88	<u>509</u>
174	ECA	Hammersteel Rustorations Inc.	60 Healey Road, Caledon ON L7E 5A6	WNW/241.6	10.88	<u>509</u>
174	GEN	Challenger Valve Manufacturing	60-1 Healey RD Unit #4 Bolton ON L7E 5S5	WNW/241.6	10.88	<u>509</u>
174	GEN	Challenger Valve Manufacturing	60-1 Healey RD Unit #4 Bolton ON L7E 5S5	WNW/241.6	10.88	<u>510</u>
<u>175</u>	SCT	MONTERRA LUMBER MILLS LIMITED	12833 HWY 50 BOLTON ON L7E 1M5	NW/94.3	13.98	<u>510</u>
175	SCT	MONTERRA LUMBER MILLS LIMITED	12833 HIGHWAY 50 BOLTON ON L7E 1M5	NW/94.3	13.98	<u>510</u>
175	SCT	Monterra Lumber Mills Ltd.	12833 Hwy 50 Bolton ON L7E 1M5	NW/94.3	13.98	<u>510</u>
175	EBR	Monterra Lumber Mills Limited	12833 Highway 50 South, Bolton Caledon Ontario Caledon ON	NW/94.3	13.98	<u>511</u>
175	PES	UNITED LUMBER HOME HARDWARE	12833 HWY 50 S. BOLTON ON L7E1M5	NW/94.3	13.98	<u>511</u>
175	GEN	MONTERRA LUMBER MILLS LIMITED	12833 HWY. #50 SOUTH BOLTON ON L7E 5R9	NW/94.3	13.98	<u>511</u>
175	GEN	MONTERRA LUMBER MILLS LIMITED	12833 HWY. #50 BOLTON ON L7E 1M5	NW/94.3	13.98	<u>512</u>
175	GEN	MONTERRA LUMBER MILLS LTD.	12833 HIGHWAY 50 SOUTH BOLTON ON L7E 5R9	NW/94.3	13.98	<u>512</u>
<u>175</u>	SCT	Monterra Lumber Mills Ltd.	12833 Hwy 50 Bolton ON L7E 1M5	NW/94.3	13.98	<u>513</u>

Map Key	DB	Company/Site Name	Address	Dir/Dist (m)	Elev Diff (m)	Page Number
175	PES	UNITED LUMBER HOME HARDWARE	12833 HWY 50 ST BOLTON ON L7E 1M5	NW/94.3	13.98	<u>513</u>
175	GEN	UNITED LUMBER AND BUILDING SUPPLIES COMPANY LTD	12833 HWY 50 SOUTH BOLTON ON	NW/94.3	13.98	<u>513</u>
<u>175</u>	PES	UNITED LUMBER HOME HARDWARE	12833 HWY 50 ST BOLTON ON L7E1M5	NW/94.3	13.98	<u>514</u>
<u>175</u>	CA	Monterra Lumber Mills Limited	12833 Highway 50 South, Bolton Caledon ON	NW/94.3	13.98	<u>514</u>
<u>175</u>	GEN	MONTERRA LUMBER MILLS LTD.	12833 HIGHWAY 50 SOUTH BOLTON ON	NW/94.3	13.98	<u>514</u>
<u>175</u>	GEN	MONTERRA LUMBER MILLS LTD.	12833 HIGHWAY 50 SOUTH BOLTON ON	NW/94.3	13.98	<u>515</u>
<u>175</u>	GEN	MONTERRA LUMBER MILLS LTD.	12833 HIGHWAY 50 SOUTH BOLTON ON	NW/94.3	13.98	<u>515</u>
175	PES	UNITED LUMBER HOME HARDWARE	12833 HWY 50 ST BOLTON ON L7E1M5	NW/94.3	13.98	<u>515</u>
175	ECA	Monterra Lumber Mills Limited	12833 Highway 50 South, Bolton Caledon ON L7E 1M5	NW/94.3	13.98	<u>516</u>
175	EASR	MONTERRA LUMBER MILLS LIMITED	12833 Highway 50 S Caledon ON L7E 1M5	NW/94.3	13.98	<u>516</u>
175	PES	UNITED LUMBER HOME HARDWARE	12833 HWY 50 S. BOLTON ON L7E1M5	NW/94.3	13.98	<u>516</u>
176	EHS		Plan of Survey of Part of the East Half of Lot 1, Concession 6 Caledon ON	SE/113.8	-8.05	<u>517</u>
<u>177</u>	HINC		12841 HIGHWAY 50 BOLTON ON	NW/39.9	13.98	<u>517</u>

Map Key	DB	Company/Site Name	Address	Dir/Dist (m)	Elev Diff (m)	Page Number
<u>178</u>	SPL		HWY 50 and Healy Rd, Bolton BELL CANADA MANHOLE <unofficial> Caledon ON</unofficial>	NW/51.1	15.03	<u>517</u>
179	CA	MARATEK ENVIRONMENTAL INC.	64 HEALEY ROAD, BOLTON CALEDON TOWN ON	WNW/249.1	11.96	<u>518</u>
<u>179</u>	CA	MARATEK ENVIRONMENTAL INC.	64 HEALEY RD., UNIT 10, BOLTON CALEDON TOWN ON	WNW/249.1	11.96	<u>518</u>
179	SCT	R J S METAL PRECISION INC.	64 HEALEY RD BOLTON ON L7E 5A4	WNW/249.1	11.96	<u>518</u>
179	SPL	MARATEK ENVIRONMENTAL	64 HEALY RD BOLTON, ONT CALEDON TOWN ON	WNW/249.1	11.96	<u>519</u>
179	SPL	MARATEK ENVIRONMENTAL	64 HEALY RD BOLTON, ONT CALEDON TOWN ON	WNW/249.1	11.96	<u>519</u>
179	SPL	MARATEK ENVIRONMENTAL	64 HEALEY RD, UNITS 8-10 64 HEALY RD BOLTON, ONT CALEDON TOWN ON	WNW/249.1	11.96	<u>520</u>
179	SPL	MARATEK ENVIRONMENTAL	64 HEALEY RD, BOLTON 64 HEALY RD BOLTON, ONT CALEDON TOWN ON	WNW/249.1	11.96	<u>520</u>
<u>179</u>	NPRI	MARATEK ENVIRONMENTAL INC.	64 HEALY ROAD UNIT 8-10 BOLTON ON L7E5A5	WNW/249.1	11.96	<u>521</u>
<u>179</u>	NPRI	MARATEK ENVIRONMENTAL INC.	64 HEALY ROAD UNIT 8-10 BOLTON ON L7E5A5	WNW/249.1	11.96	<u>521</u>
<u>179</u>	NPRI	MARATEK ENVIRONMENTAL INC.	64 HEALY ROAD UNIT 6-10 BOLTON ON L7E5A5	WNW/249.1	11.96	<u>522</u>
<u>179</u>	NPRI	MARATEK ENVIRONMENTAL INC.	64 HEALY ROAD UNIT 6-10 BOLTON ON L7E5A5	WNW/249.1	11.96	<u>523</u>

Map Key	DB	Company/Site Name	Address	Dir/Dist (m)	Elev Diff (m)	Page Number
179	NPRI	MARATEK ENVIRONMENTAL INC.	64 HEALY ROAD UNIT 6-10 BOLTON ON L7E5A5	WNW/249.1	11.96	<u>524</u>
179	NPRI	MARATEK ENVIRONMENTAL INC.	64 HEALY ROAD UNIT 6-10 BOLTON ON L7E5A5	WNW/249.1	11.96	<u>525</u>
179	SCT	RJS Metal Precision Inc.	64 Healey Rd Unit 2-3 Bolton ON L7E 5A4	WNW/249.1	11.96	<u>526</u>
179	EBR	Maratek Environmental Incorporated	64 HEALEY RD,UNITS 8-10,BOLTON, CALEDON TOWN ON	WNW/249.1	11.96	<u>526</u>
<u>179</u>	EBR	Maratek Environmental Incorporated	64 Healey Road, Units 4-10 Caledon Ontario Bolton ON	WNW/249.1	11.96	<u>527</u>
<u>179</u>	NPRI	MARATEK ENVIRONMENTAL INC.	64 HEALY ROAD UNIT 6-10 BOLTON ON L7E5A5	WNW/249.1	11.96	<u>527</u>
<u>179</u>	REC	MARANATHA ENVIRONMENTAL SERV. LTD.	64 HEALEY ROAD, UNIT 10 BOX 391 BOLTON ON LOP 1A0	WNW/249.1	11.96	<u>528</u>
179	REC	MARATEK ENVIRONMENTAL INC.	64 HEALEY ROAD, UNITS 8-10 BOLTON ON L7E 5A5	WNW/249.1	11.96	529
<u>179</u>	REC	MARATEK ENVIRONMENTAL INC.	64 HEALEY ROAD UNITS 4-10 BOLTON ON L7E 5A5	WNW/249.1	11.96	<u>529</u>
<u>179</u>	GEN	MARATEK ENVIRONMENTAL INC. 26-800	64 HEALEY ROAD, UNITS 8, 9 & 10 BOLTON ON L7S 5A5	WNW/249.1	11.96	<u>530</u>
<u>179</u>	GEN	MARATEK ENVIRONMENTAL INC. 26-800	64 HEALEY ROAD UNITS 8, 9, & 10 BOLTON ON L7S 5A5	WNW/249.1	11.96	<u>530</u>
<u>179</u>	GEN	MARATEK ENVIRONMENTAL INC	64 HEALEY ROAD, UNITS 8, 9 & 10 BOLTON ON L7S 5A5	WNW/249.1	11.96	<u>531</u>
<u>179</u>	GEN	MARATEK ENVIRONMENTAL INC.	64 HEALEY ROAD, UNITS 8, 9 & 10 BOLTON ON L7S 5A5	WNW/249.1	11.96	<u>532</u>

Map Key	DB	Company/Site Name	Address	Dir/Dist (m)	Elev Diff (m)	Page Number
179	NPRI	MARATEK ENVIRONMENTAL INC.	64 HEALY ROAD UNIT 6-10 BOLTON ON L7E5A5	WNW/249.1	11.96	532
<u>179</u>	NPRI	MARATEK ENVIRONMENTAL INC.	64 HEALY ROAD UNIT 6-10 BOLTON ON L7E5A5	WNW/249.1	11.96	<u>533</u>
<u>179</u>	NPRI	MARATEK ENVIRONMENTAL INC.	64 HEALY ROAD UNIT 8-10 BOLTON ON L7E5A5	WNW/249.1	11.96	<u>534</u>
<u>179</u>	NPRI	MARATEK ENVIRONMENTAL INC.	64 HEALY ROAD UNIT 8-10 BOLTON ON L7E5A5	WNW/249.1	11.96	<u>535</u>
<u>179</u>	NPRI	MARATEK ENVIRONMENTAL INC.	64 HEALY ROAD UNIT 8-10 BOLTON ON L7E5A5	WNW/249.1	11.96	<u>536</u>
<u>179</u>	EBR	Maratek Environmental Inc.	64 Healey Road Caledon Regional Municipality of Peel L7E 5A5 TOWN OF CALEDON ON	WNW/249.1	11.96	537
<u>179</u>	NPRI	MARATEK ENVIRONMENTAL INC.	64 HEALY ROAD UNIT 8-10 BOLTON ON L7E5A5	WNW/249.1	11.96	<u>537</u>
<u>179</u>	EBR	Maratek Environmental Inc.	64 Healey Road Unit Unit 8-10 Caledon, Regional Municipality of Peel L7E 5A5 TOWN OF CALEDON ON	WNW/249.1	11.96	538
<u>179</u>	NPRI	MARATEK ENVIRONMENTAL INC.	64 HEALY ROAD UNIT 8-10 BOLTON ON L7E5A5	WNW/249.1	11.96	<u>539</u>
<u>179</u>	WDS	Maratek Environmental Inc.	64 Healey Rd Caledon ON L7E 5A5	WNW/249.1	11.96	<u>540</u>
<u>179</u>	WDS	Maratek Environmental Inc.	64 Healey Rd Caledon ON L7E 5A5	WNW/249.1	11.96	<u>540</u>
<u>179</u>	WDS	Maratek Environmental Inc.	64 Healey Rd Caledon ON L7E 5A5	WNW/249.1	11.96	<u>541</u>

Map Key	DB	Company/Site Name	Address	Dir/Dist (m)	Elev Diff (m)	Page Number
179	NPRI	MARATEK ENVIRONMENTAL INC.	64 HEALY ROAD UNIT 8-10 BOLTON ON L7E5A5	WNW/249.1	11.96	<u>542</u>
179	GEN	MARATEK ENVIRONMENTAL INC.	64 HEALEY ROAD, UNITS 8, 9 & 10 BOLTON ON	WNW/249.1	11.96	<u>543</u>
179	REC	MARATEK ENVIRONMENTAL INC.	64 HEALEY ROAD UNITS 7-10 BOLTON ON L7E 5A5	WNW/249.1	11.96	<u>543</u>
179	ECA	Maratek Environmental Inc.	64 Healey Rd Bolton Caledon ON	WNW/249.1	11.96	<u>544</u>
179	GEN	MARATEK ENVIRONMENTAL INC.	64 HEALEY ROAD, UNITS 8, 9 & 10 BOLTON ON	WNW/249.1	11.96	<u>544</u>
179	GEN	MARATEK ENVIRONMENTAL INC.	64 HEALEY ROAD, UNITS 8, 9 & 10 BOLTON ON	WNW/249.1	11.96	<u>545</u>
179	REC	MARATEK ENVIRONMENTAL INC.	64 HEALEY ROAD UNITS 7-10 BOLTON ON L7E 5A5	WNW/249.1	11.96	546
179	REC	MARATEK ENVIRONMENTAL INC.	64 HEALEY ROAD UNITS 7-10 BOLTON ON L7E 5A5	WNW/249.1	11.96	<u>547</u>
<u>179</u>	SPL	Maratek Environmental Inc.	Unit 8 - 64 Healey Rd Bolton Caledon ON	WNW/249.1	11.96	<u>548</u>
<u>179</u>	REC	MARATEK ENVIRONMENTAL INC.	64 HEALEY ROAD UNITS 7-10 BOLTON ON L7E 5A5	WNW/249.1	11.96	<u>548</u>
<u>179</u>	GEN	MARATEK ENVIRONMENTAL INC.	64 HEALEY ROAD, UNITS 8, 9 & 10 BOLTON ON L7S 5A5	WNW/249.1	11.96	<u>549</u>
<u>179</u>	REC	MARATEK ENVIRONMENTAL INC.	64 HEALEY ROAD UNITS 7-10 BOLTON ON	WNW/249.1	11.96	<u>550</u>
<u>179</u>	GEN	MARATEK ENVIRONMENTAL INC.	64 HEALEY ROAD, UNITS 8, 9 & 10 BOLTON ON	WNW/249.1	11.96	<u>550</u>

Map Key	DB	Company/Site Name	Address	Dir/Dist (m)	Elev Diff (m)	Page Number
179	WDS	Maratek Environmental Inc.	64 Healey Rd Bolton ON L7E 5A5	WNW/249.1	11.96	<u>551</u>
179	EHS		64 Healey Road #8-10 Bolton ON L7E 5A5	WNW/249.1	11.96	<u>552</u>
179	WDS	Maratek Environmental Inc.	64 Healey Rd Caledon ON L7E 5A5	WNW/249.1	11.96	<u>552</u>
179	WDS	Maratek Environmental Inc.	64 Healey Rd Bolton Caledon ON L7E 5A5	WNW/249.1	11.96	<u>553</u>
179	WDS	Maratek Environmental Inc.	64 Healey Rd Bolton Caledon ON L7E 5A5	WNW/249.1	11.96	<u>554</u>
179	WDS	Maratek Environmental Inc.	64 Healy Road, Unit 4-10 Caledon ON L7E 5T3	WNW/249.1	11.96	<u>554</u>
179	WDS	Maratek Environmental Inc.	64 Healey Rd Bolton Caledon ON L7E 5A5	WNW/249.1	11.96	555
179	ECA	Maratek Environmental Inc.	64 Healey Rd Bolton Caledon ON L7E 5A5	WNW/249.1	11.96	<u>556</u>
<u>179</u>	REC	MARATEK ENVIRONMENTAL INC.	64 HEALEY ROAD UNITS 7-10 BOLTON ON L7E 5A5	WNW/249.1	11.96	<u>556</u>
<u>179</u>	REC	MARATEK ENVIRONMENTAL INC.	64 HEALEY ROAD UNITS 7-10 BOLTON ON L7E 5A5	WNW/249.1	11.96	<u>557</u>
<u>179</u>	REC	MARATEK ENVIRONMENTAL INC.	64 HEALEY ROAD UNITS 7-10 BOLTON ON L7E 5A5	WNW/249.1	11.96	<u>558</u>
<u>179</u>	GEN	MARATEK ENVIRONMENTAL INC.	64 HEALEY ROAD, UNITS 8, 9 & 10 BOLTON ON L7E 5A5	WNW/249.1	11.96	<u>559</u>
<u>179</u>	WDS	Maratek Environmental Inc.	64 Healey Rd Caledon ON L7E 5A5	WNW/249.1	11.96	<u>560</u>

Map Key	DB	Company/Site Name	Address	Dir/Dist (m)	Elev Diff (m)	Page Number
179	GEN	MARATEK ENVIRONMENTAL INC.	64 HEALEY ROAD, UNITS 8, 9 & 10 BOLTON ON L7E 5A5	WNW/249.1	11.96	<u>560</u>
179	WDS	Maratek Environmental Inc.	64 Healey Rd Bolton Caledon ON L7E 5A5	WNW/249.1	11.96	<u>561</u>
179	WDS	Maratek Environmental Inc.	64 Healy Road, Unit 4-10 Caledon ON L7E 5T3	WNW/249.1	11.96	<u>562</u>
179	WDS	Maratek Environmental Inc.	64 Healey Rd Caledon ON L7E 5A5	WNW/249.1	11.96	<u>563</u>
179	WDS	Maratek Environmental Inc.	64 Healey Rd Bolton Caledon ON L7E 5A5	WNW/249.1	11.96	<u>564</u>
180	EHS		12833 50 Hwy Caledon ON L7E1M5	NW/60.0	14.00	<u>564</u>
181	GEN	MARATEK ENVIRONMENTAL INC.	64 HEALEY ROAD, UNITS 8, 9 & 10 BOLTON ON L7E 5A5	WNW/230.1	11.94	564
181	GEN	MARATEK ENVIRONMENTAL INC.	64 HEALEY ROAD, UNITS 8, 9 & 10 BOLTON ON L7S 5A5	WNW/230.1	11.94	<u>565</u>
<u>181</u>	GEN	MARATEK ENVIRONMENTAL INC.	64 HEALEY ROAD, UNITS 8, 9 & 10 BOLTON ON L7S 5A5	WNW/230.1	11.94	<u>566</u>
182	SPL	TRANSPORT TRUCK	780 HARDWICK ROAD BOLTON MOTOR VEHICLE (OPERATING FLUID) CALEDON TOWN ON	WNW/91.7	14.16	<u>567</u>
182	SCT	Tanmach Ltd.	780 Hardwick Rd Bolton ON L7E 5R4	WNW/91.7	14.16	<u>568</u>
183	SPL	Potatoland Co.	780 Hardwick Rd Caledon ON L7E 5R4	WNW/116.8	13.93	<u>568</u>
184	wwis		KLEINBURG ON Well ID: 7132481	ESE/211.1	-9.05	<u>569</u>

Map Key	DB	Company/Site Name	Address	Dir/Dist (m)	Elev Diff (m)	Page Number
185	GEN	John Bianchi grading Ltd.	69 healey rd Bolton ON L7E 5A6	WNW/201.4	13.00	<u>576</u>
185	GEN	Pentad Construction Limited	69 Healey Road Bolton ON L7E 5A6	WNW/201.4	13.00	<u>576</u>
185	GEN	Pentad Construction Limited	69 Healey Road Bolton ON L7E 5A6	WNW/201.4	13.00	<u>576</u>
185	GEN	Pentad Construction Limited	69 Healey Road Bolton ON L7E 5A6	WNW/201.4	13.00	<u>577</u>
185	GEN	Pentad Construction Limited	69 Healey Road Bolton ON L7E 5A6	WNW/201.4	13.00	<u>577</u>
185	GEN	Pentad Construction Limited	69 Healey Road Bolton ON	WNW/201.4	13.00	<u>577</u>
185	GEN	Pentad Construction Limited	69 Healey Road Bolton ON L7E 5A6	WNW/201.4	13.00	577
185	GEN	Pentad Construction Limited	69 Healey Road Bolton ON L7E 5A6	WNW/201.4	13.00	<u>578</u>
<u>185</u>	GEN	Pentad Construction Limited	69 Healey Road Bolton ON L7E 5A6	WNW/201.4	13.00	<u>578</u>
<u>185</u>	GEN	Pentad Construction Limited	69 Healey Road Bolton ON L7E 5A6	WNW/201.4	13.00	<u>578</u>
<u>186</u>	SCT	Syntec Process Equipment Ltd.	68 Healey Rd Unit 1 Bolton ON L7E 5A4	WNW/246.7	13.01	<u>579</u>
<u>186</u>	SCT	LEMM ENTERPRISES LTD.	68 Healey St Unit 8 Bolton ON L7E 5A4	WNW/246.7	13.01	<u>579</u>
<u>186</u>	GEN	JASNIL MFG. LIMITED 22-535	68 HEALEY ROAD #6 & 7 BOLTON ON L7E 5A4	WNW/246.7	13.01	<u>579</u>

Map Key	DB	Company/Site Name	Address	Dir/Dist (m)	Elev Diff (m)	Page Number
186	GEN	JASNIL MFG. LIMITED	68 HEALEY ROAD UNIT 6,7 BOLTON ON L7E 5A4	WNW/246.7	13.01	<u>579</u>
187	EHS		12050 Albion Vaughan Road Kleinberg ON	ESE/58.9	-9.05	<u>580</u>
188	WWIS		BOLTON ON Well ID: 7212298	ESE/142.3	-9.05	<u>580</u>
189	SCT	LEWIS NOVELTIES & WOODWORKERS	760 HARDWICK RD BOLTON ON L7E 5R4	WNW/155.6	14.95	<u>582</u>
189	SCT	Viper Precision Inc.	760 Hardwick Rd Bolton ON L7E 5R4	WNW/155.6	14.95	<u>582</u>
189	GEN	Viper Precision Inc.	760 Hardwick Road Bolton ON	WNW/155.6	14.95	<u>583</u>
189	GEN	Viper Precision Inc.	760 Hardwick Road Bolton ON	WNW/155.6	14.95	583
189	GEN	Viper Precision Inc.	760 Hardwick Road Bolton ON L7E 5R4	WNW/155.6	14.95	<u>583</u>
<u>189</u>	GEN	Viper Precision Inc.	760 Hardwick Road Bolton ON L7E 5R4	WNW/155.6	14.95	583
189	GEN	Viper Precision Inc.	760 Hardwick Road Bolton ON L7E 5R4	WNW/155.6	14.95	584
189	GEN	Viper Precision Inc.	760 Hardwick Road Bolton ON L7E 5R4	WNW/155.6	14.95	<u>584</u>
<u>189</u>	GEN	Viper Precision Inc.	760 Hardwick Road Bolton ON L7E 5R4	WNW/155.6	14.95	<u>584</u>
<u>190</u>	SPL		Hwy 50 and Mayfield Rd , north west corner Caledon ON	SE/14.0	-9.05	<u>585</u>

Map Key	DB	Company/Site Name	Address	Dir/Dist (m)	Elev Diff (m)	Page Number
191	SCT	Green Valley Woodworking Ltd.	73 Healey Rd Bolton ON L7E 5A8	WNW/222.9	13.87	<u>585</u>
<u>191</u>	GEN	Green Valley Woodworking Ltd	73 Healy Road Bolton ON L7E 5A8	WNW/222.9	13.87	<u>585</u>
191	EBR	Green Valley Woodworking Ltd.	73 Healey Road Caledon Ontario L7E 5A8 Caledon ON	WNW/222.9	13.87	<u>586</u>
<u>191</u>	CA	Green Valley Woodworking Ltd.	73 Healey Road Caledon ON	WNW/222.9	13.87	<u>586</u>
<u>191</u>	ECA	Green Valley Woodworking Ltd.	73 Healey Road Caledon ON L7E 5A8	WNW/222.9	13.87	<u>586</u>
<u>192</u>	WWIS		BOLTON ON Well ID: 7212293	SE/27.7	-9.05	<u>587</u>
<u>193</u>	WWIS		lot 2 con 7 BOLTON ON Well ID: 7288339	ESE/119.0	-9.05	<u>589</u>
194	EHS		750 Hardwick Rd Caledon ON L7E5R4	WNW/181.0	14.95	<u>591</u>
195	HINC		750 HARDWICK RD BOLTON ON L7E 5R4	WNW/181.0	14.95	<u>591</u>
196	GEN	G. Cooper Equipment Rentals	750 Hardwick Road Bolton ON L7E 5R4	WNW/187.2	14.95	<u>592</u>
196	GEN	G. Cooper Equipment Rentals	750 Hardwick Road Bolton ON L7E 5R4	WNW/187.2	14.95	<u>592</u>
196	GEN	Cooper Equipment Rentals Limited Head Office	750 Hardwick Road Bolton ON L7E 5R4	WNW/187.2	14.95	<u>592</u>
196	GEN	Cooper Equipment Rentals Limited Head Office	750 Hardwick Road Bolton ON L7E 5R4	WNW/187.2	14.95	<u>593</u>

Map Key	DB	Company/Site Name	Address	Dir/Dist (m)	Elev Diff (m)	Page Number
197	EHS		75 Healey Road Bolton ON	WNW/243.2	13.95	<u>593</u>
198	SCT	Sardo Foods Inc.	99 Pillsworth Rd Bolton ON L7E 4E4	SE/246.0	-6.02	<u>593</u>
198	SPL		99 Pillsworth Road Caledon ON	SE/246.0	-6.02	<u>594</u>
199	SPL	ONTARIO HYDRO	EAST OF LOT 5 CONC 3 OF ALBION NORTH OF MAYFIELD RD. TRANSFORMER CALEDON TOWN ON	SE/8.6	-9.05	<u>594</u>
199	CA	Mayfield & Fifty Developments Inc.	Regional Road 50 & Mayfield Road Part of the East Half of Lot 1, Concession 6 Caledon ON	SE/8.6	-9.05	<u>595</u>
<u>199</u>	SPL	The Regional Municipality of Peel	Mayfield Rd and Hwy 50, SEcorner Caledon ON	SE/8.6	-9.05	<u>595</u>
200	SCT	4-WAY METAL FABRICATORS LTD	81 HEALEY RD BOLTON ON L7E 5A8	WNW/248.5	13.95	<u>596</u>
200	SCT	4-Way Metal Fabricators Ltd.	81 Healey Rd Bolton ON L7E 5A8	WNW/248.5	13.95	<u>596</u>
200	GEN	4-WAY METAL FABRICATORS LTD.	81 HEALEY ROAD BOLTON ON L7E 5A8	WNW/248.5	13.95	<u>596</u>
200	EBR	4-Way Metal Fabricators Limited	81 Healey Road, Bolton Caledon Ontario L7E 5A8 Caledon ON	WNW/248.5	13.95	<u>597</u>
200	CA	4-Way Metal Fabricators Limited	81 Healey Road, Bolton Caledon ON	WNW/248.5	13.95	<u>597</u>
200	GEN	4-WAY METAL FABRICATORS LTD.	81 Healey Rd Bolton ON L7E 5A8	WNW/248.5	13.95	<u>597</u>
200	GEN	4-WAY METAL FABRICATORS LTD.	81 Healey Rd Bolton ON L7E 5A8	WNW/248.5	13.95	<u>598</u>

Map Key	DB	Company/Site Name	Address	Dir/Dist (m)	Elev Diff (m)	Page Number
200	GEN	4-WAY METAL FABRICATORS LTD.	81 Healey Rd Bolton ON L7E 5A8	WNW/248.5	13.95	<u>598</u>
200	GEN	4-WAY METAL FABRICATORS LTD.	81 Healey Rd Bolton ON L7E 5A8	WNW/248.5	13.95	<u>599</u>
200	ECA	4-Way Metal Fabricators Limited	81 Healey Road, Bolton Caledon ON L7E 5A8	WNW/248.5	13.95	<u>599</u>
<u>201</u>	wwis		lot 29 con 11 ON <i>Well ID:</i> 6907219	SE/52.4	-9.85	<u>599</u>
202	SCT	DI PARDO PACKING LTD	730 HARDWICK RD BOLTON ON L7E 5R4	WNW/247.8	15.62	602
202	SCT	Di Pardo Packing Ltd.	730 Hardwick Rd Bolton ON L7E 5R4	WNW/247.8	15.62	<u>603</u>
202	GEN	DIPARDO PACKING LTD.	730 HARDWICK ROAD BOLTON ON L7E 5R4	WNW/247.8	15.62	<u>603</u>
202	GEN	DIPARDO PACKING LTD. 12- 136	730 HARDWICK ROAD BOLTON ON L7E 5R4	WNW/247.8	15.62	<u>603</u>
202	EHS		730 Hardwick Road Bolton ON L7E 5R4	WNW/247.8	15.62	603
202	SCT	Premium Fine Foods Inc.	730 Hardwick Rd Bolton ON L7E 5R4	WNW/247.8	15.62	603
202	EBR	Premium Fine Foods Inc.	730 Hardwick Road, Bolton Caledon Ontario L7E 5R4 Caledon ON	WNW/247.8	15.62	<u>604</u>
<u>202</u>	SCT	Litho-Web Inc.	730 Hardwick Rd Bolton ON L7E 5R4	WNW/247.8	15.62	604
202	GEN	Premium Fine Foods	730 Hardwick Rd. Bolton ON L7E 5R4	WNW/247.8	15.62	<u>605</u>

Map Key	DB	Company/Site Name	Address	Dir/Dist (m)	Elev Diff (m)	Page Number
202	CA	Premium Fine Foods Inc.	730 Hardwick Road, Bolton Caledon ON	WNW/247.8	15.62	605
202	ECA	Premium Fine Foods Inc.	730 Hardwick Road, Bolton Caledon ON L7E 5R4	WNW/247.8	15.62	606
203	CA	MUSCILLO TRANSPORT LIMITED	11339 ALBION-VAUGHAN ROAD VAUGHAN CITY ON	ESE/207.3	-9.84	606
<u>203</u>	PRT	MUSCILLO TRANSPORT LTD ATTN FRED FRANCESCHINIS	11339 ALBION VAUGHAN RD RR 1 KLEINBURG ON L0J 1C0	ESE/207.3	-9.84	606
<u>203</u>	GEN	TANK TRUCK TRANSPORT INC.	11339 ALBION VAUGHAN LINE VAUGHAN ON LOJ 1C0	ESE/207.3	-9.84	<u>606</u>
<u>203</u>	GEN	BOLTON TRUCK & TRAILER	11339 ALBION VAUGHAN LINE VAUGHAN ON	ESE/207.3	-9.84	607
203	GEN	TransCanada Pipelines LTD	11339 Albion Vaughan Road Kleinburg, Ontario ON L0J 1C0	ESE/207.3	-9.84	607
203	FSTH	MUSCILLO TRANSPORT LTD ATTN FRED FRANCESCHINIS	11339 ALBION VAUGHAN RD RR 1 KLEINBURG ON L0J 1C0	ESE/207.3	-9.84	609
203	GEN	Bulk Transfer Systems Inc	11339 Albion Vaughan Line Kleinburg ON L0J 1C0	ESE/207.3	-9.84	<u>609</u>
203	FSTH	MUSCILLO TRANSPORT LTD ATTN FRED FRANCESCHINIS	11339 ALBION VAUGHAN RD RR 1 KLEINBURG ON L0J 1C0	ESE/207.3	-9.84	<u>610</u>
203	EHS		11339 Albion Vaughan Rd. Kleinburg ON L0J 1C0	ESE/207.3	-9.84	<u>610</u>
203	GEN	Best Choice Express & Delivery, Ltd	11339 Albion Vaughan Road Kleinburg ON L0J 1C0	ESE/207.3	-9.84	<u>610</u>
203	GEN	National Helicopters Inc.	11339 Albion Vaughan Road Kleinburg ON L0J 1C0	ESE/207.3	-9.84	<u>611</u>

Map Key	DB	Company/Site Name	Address	Dir/Dist (m)	Elev Diff (m)	Page Number
203	EXP	TOLL LEASING LTD	11339 ALBION VAUGHAN LINE KLEINBURG ON	ESE/207.3	-9.84	<u>611</u>
203	GEN	TANK TRUCK TRANSPORT INC.	11339 ALBION VAUGHAN LINE VAUGHAN ON	ESE/207.3	-9.84	<u>611</u>
203	GEN	Bulk Transfer Systems Inc	11339 Albion Vaughan Line Kleiburg ON L0J 1C0	ESE/207.3	-9.84	<u>611</u>
<u>203</u>	GEN	Best Choice Express & Delivery, Ltd	11339 Albion Vaughan Road Kleinburg ON L0J 1C0	ESE/207.3	-9.84	612
203	GEN	National Helicopters Inc.	11339 Albion Vaughan Road Kleinburg ON L0J 1C0	ESE/207.3	-9.84	<u>612</u>
203	GEN	TransCanada Pipelines LTD	11339 Albion Vaughan Road Kleinburg, Ontario ON L0J 1C0	ESE/207.3	-9.84	612
203	GEN	TransCanada Pipelines LTD	11339 Albion Vaughan Road Kleinburg, Ontario ON L0J 1C0	ESE/207.3	-9.84	614
203	GEN	TANK TRUCK TRANSPORT INC.	11339 ALBION VAUGHAN LINE VAUGHAN ON	ESE/207.3	-9.84	<u>615</u>
203	GEN	Bulk Transfer Systems Inc	11339 Albion Vaughan Line Kleiburg ON L0J 1C0	ESE/207.3	-9.84	<u>615</u>
203	GEN	Best Choice Express & Delivery, Ltd	11339 Albion Vaughan Road Kleinburg ON L0J 1C0	ESE/207.3	-9.84	<u>616</u>
203	GEN	National Helicopters Inc.	11339 Albion Vaughan Road Kleinburg ON L0J 1C0	ESE/207.3	-9.84	<u>616</u>
203	GEN	Bulk Transfer Systems Inc	11339 Albion Vaughan Line Kleiburg ON L0J 1C0	ESE/207.3	-9.84	<u>616</u>
203	GEN	TransCanada Pipelines LTD	11339 Albion Vaughan Road Kleinburg, Ontario ON L0J 1C0	ESE/207.3	-9.84	<u>616</u>

Map Key	DB	Company/Site Name	Address	Dir/Dist (m)	Elev Diff (m)	Page Number
203	GEN	National Helicopters Inc.	11339 Albion Vaughan Road Kleinburg ON L0J 1C0	ESE/207.3	-9.84	<u>618</u>
203	GEN	TANK TRUCK TRANSPORT INC.	11339 ALBION VAUGHAN LINE VAUGHAN ON	ESE/207.3	-9.84	<u>618</u>
203	GEN	Best Choice Express & Delivery, Ltd	11339 Albion Vaughan Road Kleinburg ON L0J 1C0	ESE/207.3	-9.84	<u>618</u>
203	FST	BULK TRANSFER SYSTEMS INC	11339 ALBION VAUGHAN RDRR 1 KLEINBURG ON L0J 1C0	ESE/207.3	-9.84	<u>619</u>
203	FST	BULK TRANSFER SYSTEMS INC	11339 ALBION VAUGHAN RDRR 1 KLEINBURG ON L0J 1C0	ESE/207.3	-9.84	<u>619</u>
203	FST	BULK TRANSFER SYSTEMS INC	11339 ALBION VAUGHAN RDRR 1 KLEINBURG ON LOJ 1C0	ESE/207.3	-9.84	<u>619</u>
203	GEN	TransCanada Pipelines LTD	11339 Albion Vaughan Road Kleinburg, Ontario ON L0J 1C0	ESE/207.3	-9.84	<u>620</u>
203	GEN	National Helicopters Inc.	11339 Albion Vaughan Road Kleinburg ON L0J 1C0	ESE/207.3	-9.84	<u>621</u>
203	GEN	Bulk Transfer Systems Inc	11339 Albion Vaughan Line Kleiburg ON L0J 1C0	ESE/207.3	-9.84	<u>621</u>
203	GEN	TANK TRUCK TRANSPORT INC.	11339 ALBION VAUGHAN LINE VAUGHAN ON LOJ 1C0	ESE/207.3	-9.84	621
203	GEN	Best Choice Express & Delivery, Ltd	11339 Albion Vaughan Road Kleinburg ON L0J 1C0	ESE/207.3	-9.84	622
203	GEN	Best Choice Express & Delivery, Ltd	11339 Albion Vaughan Road Kleinburg ON	ESE/207.3	-9.84	622
203	GEN	TANK TRUCK TRANSPORT INC.	11339 ALBION VAUGHAN LINE VAUGHAN ON	ESE/207.3	-9.84	622

Map Key	DB	Company/Site Name	Address	Dir/Dist (m)	Elev Diff (m)	Page Number
203	GEN	TransCanada Pipelines LTD	11339 Albion Vaughan Road Kleinburg, Ontario ON	ESE/207.3	-9.84	<u>623</u>
203	GEN	Bulk Transfer Systems Inc	11339 Albion Vaughan Line Kleiburg ON	ESE/207.3	-9.84	624
203	GEN	National Helicopters Inc.	11339 Albion Vaughan Road Kleinburg ON	ESE/207.3	-9.84	624
<u>203</u>	EASR	TITAN DISPOSAL LTD.	11339 ALBION VAUGHAN RD KLEINBURG ON LOJ 1C0	ESE/207.3	-9.84	<u>625</u>
203	GEN	Best Choice Express & Delivery, Ltd	11339 Albion Vaughan Road Kleinburg ON L0J1C0	ESE/207.3	-9.84	625
203	GEN	National Helicopters Inc.	11339 Albion Vaughan Road Kleinburg ON L0J 1C0	ESE/207.3	-9.84	<u>625</u>
203	GEN	TransCanada Pipelines LTD	11339 Albion Vaughan Road Kleinburg, Ontario ON L0J 1C0	ESE/207.3	-9.84	<u>626</u>
203	GEN	TANK TRUCK TRANSPORT INC.	11339 ALBION VAUGHAN LINE VAUGHAN ON LOJ 1C0	ESE/207.3	-9.84	627
203	GEN	Best Choice Express & Delivery, Ltd	11339 Albion Vaughan Road Kleinburg ON L0J1C0	ESE/207.3	-9.84	<u>627</u>
203	GEN	TransCanada Pipelines LTD	11339 Albion Vaughan Road Kleinburg, Ontario ON L0J 1C0	ESE/207.3	-9.84	<u>628</u>
203	GEN	TANK TRUCK TRANSPORT INC.	11339 ALBION VAUGHAN LINE VAUGHAN ON LOJ 1C0	ESE/207.3	-9.84	629
203	GEN	National Helicopters Inc.	11339 Albion Vaughan Road Kleinburg ON L0J 1C0	ESE/207.3	-9.84	629
203	GEN	TANK TRUCK TRANSPORT INC.	11339 ALBION VAUGHAN LINE VAUGHAN ON LOJ 1C0	ESE/207.3	-9.84	630

Map Key	DB	Company/Site Name	Address	Dir/Dist (m)	Elev Diff (m)	Page Number
203	GEN	TransCanada Pipelines LTD	11339 Albion Vaughan Road Kleinburg, Ontario ON L0J 1C0	ESE/207.3	-9.84	<u>630</u>
203	GEN	National Helicopters Inc.	11339 Albion Vaughan Road Kleinburg ON L0J 1C0	ESE/207.3	-9.84	<u>631</u>
203	GEN	Best Choice Express & Delivery, Ltd	11339 Albion Vaughan Road Kleinburg ON L0J1C0	ESE/207.3	-9.84	<u>632</u>
<u>203</u>	GEN	Best Choice Express & Delivery, Ltd Garage	11339 Albion Vaughan Road Kleinburg ON L0J1C0	ESE/207.3	-9.84	632
203	GEN	TransCanada Pipelines LTD	11339 Albion Vaughan Road Kleinburg, Ontario ON L0J 1C0	ESE/207.3	-9.84	632
203	GEN	TANK TRUCK TRANSPORT INC.	11339 ALBION VAUGHAN LINE VAUGHAN ON LOJ 1C0	ESE/207.3	-9.84	632
203	GEN	National Helicopters Inc.	11339 Albion Vaughan Road Kleinburg ON L0J 1C0	ESE/207.3	-9.84	<u>633</u>
203	EHS		11339 Albion Vaughan Road Kleinburg ON L0J 1C0	ESE/207.3	-9.84	<u>633</u>
203	PES	2030863 ONTARIO INC.	11339 ALBION VAUGHAN RD KLEINBURG ON L0J 1C0	ESE/207.3	-9.84	<u>633</u>
203	EHS		11339 Albion Vaughan Road Kleinburg ON L0J 1C0	ESE/207.3	-9.84	634
203	GEN	Best Choice Express & Delivery, Ltd Garage	11339 Albion Vaughan Road Kleinburg ON L0J1C0	ESE/207.3	-9.84	<u>634</u>
203	GEN	TransCanada Pipelines LTD	11339 Albion Vaughan Road Kleinburg, Ontario ON L0J 1C0	ESE/207.3	-9.84	<u>634</u>
203	GEN	National Helicopters Inc.	11339 Albion Vaughan Road Kleinburg ON L0J 1C0	ESE/207.3	-9.84	<u>634</u>

Map Key	DB	Company/Site Name	Address	Dir/Dist (m)	Elev Diff (m)	Page Number
204	wwis		BOLTON ON Well ID: 7212292	SE/83.8	-10.05	<u>635</u>
<u>205</u>	ECA	1544216 Ontario Ltd.	Caledon ON M9V 1A1	SE/106.2	-9.44	637
206	wwis		TOMORE ON Well ID: 7162056	SE/218.4	-8.05	637
207	WWIS		BRAMPTON ON Well ID: 7104307	SE/204.1	-8.60	<u>640</u>
<u>207</u>	wwis		BRAMPTON ON Well ID: 7113171	SE/204.1	-8.60	<u>642</u>
208	EHS		11221 Highway 50 Bolton ON L7E 5R9	SE/157.8	-10.05	<u>644</u>
209	wwis		TOMORE ON Well ID: 7162057	SE/172.7	-9.44	<u>644</u>
210	EHS		11245 Hwy. 50 Kleinburg ON	ESE/192.9	-10.05	<u>646</u>
211	wwis		lot 29 con 11 ON <i>Well ID</i> : 6917561	SE/169.3	-10.05	<u>647</u>
212	wwis		TOMORE ON Well ID: 7162058	SE/202.7	-9.05	<u>650</u>
213	wwis		lot 28 con 11 ON <i>Well ID:</i> 6916207	SE/186.3	-10.05	<u>653</u>
214	EHS		Part of Broken Lot 17, Concession 12 Brampton ON	SE/237.7	-9.05	<u>656</u>

Executive Summary: Summary By Data Source

BORE - Borehole

A search of the BORE database, dated 1875-Jul 2018 has found that there are 3 BORE site(s) within approximately 0.25 kilometers of the project property.

Site	Address ON	Distance (m) 139.6	Map Key 69
	ON	0.0	115
	ON	39.0	<u>151</u>

CA - Certificates of Approval

A search of the CA database, dated 1985-Oct 30, 2011* has found that there are 20 CA site(s) within approximately 0.25 kilometers of the project property.

<u>Site</u>	<u>Address</u>	Distance (m)	<u>Map Key</u>
	12420 Highway 50 South Caledon ON	80.6	19
	12543 Highway No. 50 Caledon ON	98.8	<u>68</u>
Vincent Dimauro	12553 Highway 50 Caledon ON	79.4	<u>71</u>
HI-TEK ENGINEERED DESIGN TRANSPORTATION	4 INDUSTRIAL ROAD CALEDON TOWN ON	247.6	76
Genant Enterprises Inc.	4 Industrial Rd Vaughan ON	247.6	<u>76</u>

Site	<u>Address</u>	Distance (m)	Map Key
Nor Galaxy Group	21 Parr Blvd Bolton Caledon ON	68.8	111
STEELES-JANE PROPERTIES INC PT. LOT 4	3&5 MCEWAN DR. & 0.1 HWY. #50 CALEDON TOWN ON	62.9	113
STEELES-JANE PROERTIES INCPT. LOT 4	3 & 5 MCEWAN DR./0.1 HWY. #50 CALEDON TOWN ON	62.8	<u>114</u>
Home Depot of Canada Inc.	12760 Highway 50 Bolton Vaughan ON	247.2	164
Penretail Management Limited	Intersection of Highway 50 and Healy Road Caledon ON	0.0	<u>169</u>
CVM Valve Manufacturing Inc.	60 Healey Road Caledon ON	241.6	174
Hammersteel Rustorations Inc.	60 Healey Road, Caledon ON	241.6	174
Monterra Lumber Mills Limited	12833 Highway 50 South, Bolton Caledon ON	94.3	<u>175</u>
MARATEK ENVIRONMENTAL INC.	64 HEALEY RD., UNIT 10, BOLTON CALEDON TOWN ON	249.1	<u>179</u>
MARATEK ENVIRONMENTAL INC.	64 HEALEY ROAD, BOLTON CALEDON TOWN ON	249.1	<u>179</u>
Green Valley Woodworking Ltd.	73 Healey Road Caledon ON	222.9	<u>191</u>

Site	<u>Address</u>	Distance (m)	Map Key
Mayfield & Fifty Developments Inc.	Regional Road 50 & Mayfield Road Part of the East Half of Lot 1, Concession 6 Caledon ON	8.6	<u>199</u>
4-Way Metal Fabricators Limited	81 Healey Road, Bolton Caledon ON	248.5	200
Premium Fine Foods Inc.	730 Hardwick Road, Bolton Caledon ON	247.8	202
MUSCILLO TRANSPORT LIMITED	11339 ALBION-VAUGHAN ROAD VAUGHAN CITY ON	207.3	203

EASR - Environmental Activity and Sector Registry

A search of the EASR database, dated Oct 2011-Jan 31, 2020 has found that there are 6 EASR site(s) within approximately 0.25 kilometers of the project property.

Site RAFAT EQUIPMENT LTD.	Address 8850 George Bolton PKY Caledon ON L7E 2Y4	<u>Distance (m)</u> 233.5	Map Key 41
9135626 CANADA INC.	68 COMMERCIAL RD BOLTON ON L7E 1K4	243.7	79
PICASO TRUCKLINES INC.	68 COMMERCIAL RD BOLTON ON L7E 1K4	243.7	<u>79</u>
HOME DEPOT OF CANADA INC	12760 HIGHWAY 50 BOLTON ON L7E 4G1	247.2	<u>164</u>
MONTERRA LUMBER MILLS LIMITED	12833 Highway 50 S Caledon ON L7E 1M5	94.3	<u>175</u>
TITAN DISPOSAL LTD.	11339 ALBION VAUGHAN RD KLEINBURG ON L0J 1C0	207.3	203

Site Address Distance (m) Map Key

EBR - Environmental Registry

A search of the EBR database, dated 1994-Dec 31, 2019 has found that there are 15 EBR site(s) within approximately 0.25 kilometers of the project property.

<u>Site</u>	<u>Address</u>	Distance (m)	<u>Map Key</u>
Cedar Hills Pontiac Buick Cadillac GMC Inc.	12420 Highway 50 South Caledon Ontario L7E 1M7 Caledon ON	80.6	<u>19</u>
Michael Mario Savo	12543 Highway No. 50 Caledon Ontario L7E 1M4 Caledon ON	98.8	68
Vincent Dimauro	12553 HIghway 50 Caledon Ontario L7E 5T3 Caledon ON	79.4	<u>71</u>
Nor Galaxy Group	21 Parr Boulevard Caledon, Regional Municipality of Peel L7E 4G3 TOWN OF CALEDON ON	68.8	111
Home Depot of Canada Inc.	12760 Highway 50 Caledon, Regional Municipality of Peel L7E 4G1 TOWN OF CALEDON ON	247.2	164
CVM Valve Manufacturing Inc.	60 Healey Road Suite 4 Caledon Ontario L7E 5A6 Caledon ON	235.7	173
Hammersteel Rustorations Inc.	60 Healey Road, Suite 5 Caledon Ontario L7E 5A6 Caledon ON	241.6	174
Monterra Lumber Mills Limited	12833 Highway 50 South, Bolton Caledon Ontario Caledon ON	94.3	<u>175</u>
Maratek Environmental Inc.	64 Healey Road Unit Unit 8-10 Caledon, Regional Municipality of Peel L7E 5A5 TOWN OF CALEDON ON	249.1	<u>179</u>

Site	<u>Address</u>	Distance (m)	Map Key
Maratek Environmental Inc.	64 Healey Road Caledon Regional Municipality of Peel L7E 5A5 TOWN OF CALEDON ON	249.1	179
Maratek Environmental Incorporated	64 Healey Road, Units 4-10 Caledon Ontario Bolton ON	249.1	<u>179</u>
Maratek Environmental Incorporated	64 HEALEY RD,UNITS 8-10,BOLTON, CALEDON TOWN ON	249.1	<u>179</u>
Green Valley Woodworking Ltd.	73 Healey Road Caledon Ontario L7E 5A8 Caledon ON	222.9	<u>191</u>
4-Way Metal Fabricators Limited	81 Healey Road, Bolton Caledon Ontario L7E 5A8 Caledon ON	248.5	<u>200</u>
Premium Fine Foods Inc.	730 Hardwick Road, Bolton Caledon Ontario L7E 5R4 Caledon ON	247.8	202

ECA - Environmental Compliance Approval

A search of the ECA database, dated Oct 2011-Jan 31, 2020 has found that there are 24 ECA site(s) within approximately 0.25 kilometers of the project property.

Site Cedar Hills Pontiac Buick Cadillac GMC Inc.	Address 12420 Highway 50 South Caledon ON L7E 1M7	Distance (m) 80.6	<u>Map Key</u> <u>19</u>
Rafat Equipment Ltd.	8850 George Bolton Pky Caledon ON L7E 2Y4	233.5	41
Rafat Equipment Ltd.	8850 George Bolton Pky Caledon ON L7E 2Y4	233.5	41

Site Rafat Equipment Ltd.	Address 8850 George Bolton Pky Caledon ON L7E 2Y4	<u>Distance (m)</u> 233.5	<u>Map Key</u> <u>41</u>
Michael Mario Savo	12543 Highway No. 50 Caledon ON L7E 1M4	98.8	<u>68</u>
Vincent Dimauro	12553 Highway 50 Caledon ON L7E 5T3	79.4	<u>71</u>
Genant Enterprises Inc.	4 Industrial Rd Vaughan ON L7E 1S1	247.6	<u>76</u>
9135626 Canada Inc.	68 Commercial Road Caledon ON L7E 1C2	243.7	<u>79</u>
Bolton Gateway Developments Inc.	12378, 12370, 12330, 12302, 12262, 12246 Albion-Vaughan Road Caledon ON L5V 1B5	176.2	98
Nor Galaxy Group	21 Parr Blvd Bolton Caledon ON L7E 4G3	68.8	111
2033666 Ontario Limited	Highway 50 and Albion- Vaughan Road Caledon ON L7E 5T3	53.4	153
Home Depot of Canada Inc.	12760 Highway 50 Bolton Caledon ON M3C 4H9	247.2	164
Home Depot of Canada Inc.	12760 Highway 50 Bolton Caledon ON	247.2	164
Home Depot of Canada Inc.	12760 Highway 50 Bolton Vaughan ON M3C 4H9	247.2	164
Penretail Management Limited	Intersection of Highway 50 and Healy Road Caledon ON M5J 2H7	0.0	169

<u>Site</u>	<u>Address</u>	Distance (m)	Map Key
Hammersteel Rustorations Inc.	60 Healey Road, Caledon ON L7E 5A6	241.6	174
CVM Valve Manufacturing Inc.	60 Healey Road Caledon ON	241.6	174
Monterra Lumber Mills Limited	12833 Highway 50 South, Bolton Caledon ON L7E 1M5	94.3	<u>175</u>
Maratek Environmental Inc.	64 Healey Rd Bolton Caledon ON	249.1	179
Maratek Environmental Inc.	64 Healey Rd Bolton Caledon ON L7E 5A5	249.1	<u>179</u>
Green Valley Woodworking Ltd.	73 Healey Road Caledon ON L7E 5A8	222.9	191
4-Way Metal Fabricators Limited	81 Healey Road, Bolton Caledon ON L7E 5A8	248.5	200
Premium Fine Foods Inc.	730 Hardwick Road, Bolton Caledon ON L7E 5R4	247.8	202
1544216 Ontario Ltd.	Caledon ON M9V 1A1	106.2	205

EHS - ERIS Historical Searches

A search of the EHS database, dated 1999-Oct 31, 2019 has found that there are 64 EHS site(s) within approximately 0.25 kilometers of the project property.

C	i	4	^
J	ı	ι	u

Address George Bolton Pky 50 Hwy Caledon ON	Distance (m) 73.5	Map Key 4
12435 Highway 50 South Town of Bolton ON	9.6	<u>8</u>
12465 Highway 50 Bolton ON L7E 1M7	112.6	<u>13</u>
12420 50 Hwy Caledon ON L7E1M7	65.3	16
12476 Highway 50 Bolton ON L7E 1M7	88.2	18
12476 Highway 50 Bolton ON	88.2	<u>18</u>
12476 Hwy 50 Bolton ON L7E 1M7	88.2	18
12420 Highway No. 50 South Caledon ON	80.6	<u>19</u>
8865 George Bolton Parkway Bolton ON L7E 2Y4	153.6	25
12435 50 Hwy Caledon ON L7E1M3	159.1	30
12532 50 Hwy Caledon ON L7E1M7	58.3	<u>31</u>
12373 Highway 50 Bolton ON L7E 1M7	59.2	38

Site	<u>Address</u>	Distance (m)	Мар Кеу
	12525 Highway 50 Bolton ON L7E 1M4	51.3	39
	12544 Highway 50 Caledon ON	37.9	<u>56</u>
	12343 Hwy #50 Bolton ON	61.5	<u>58</u>
	12550 Highway 50 (Queen Street S), Bolton Bolton ON	6.8	63
	12343 Hwy 50 Bolton ON	194.8	<u>67</u>
	12543 Highway 50 Bolton ON L7E 1M4	98.8	68
	12543 Highway 50 Bolton ON L7E 1M4	98.8	<u>68</u>
	4 Industrial Road Bolton ON L7E 1K6	247.6	<u>76</u>
	12596 50 Highway BOLTON ON	44.6	81
	12563 50 Hwy Caledon ON L7E1M4	99.3	<u>85</u>
	8 HOPCROFT ROAD TOWN OF CALEDON (BOLTON) ON	227.6	88

Site	Address	Distance (m)	Map Key
	12295 Regional Road 50 Caledon ON	55.4	<u>89</u>
	12295 50 Hwy Caledon ON L7E1M2	55.4	89
	12295 Highway 50 Bolton ON	55.4	<u>89</u>
	12295 Highway 50 Bolton ON L7E 1M2	55.4	89
	12621 50 Hwy Caledon ON L7E1M4	51.5	94
	12275 Highway 50 Caledon ON	74.6	<u>95</u>
	70 Pillsworth Road Bolton ON L7E 4G7	248.2	96
	70 Pillsworth Rd Caledon ON L7E4G7	248.2	<u>96</u>
	99 McEwan Drive E Bolton ON L7E 2Z7	204.6	97
	7 Loring drive Bolton ON	232.3	99

12684 Highway 50 Bolton ON L7E 1L9

12684 Highway 50 Bolton ON 2.0

2.0

121

<u>121</u>

<u>Address</u>	Distance (m)	Map Key
10 McEwan Drive Bolton ON L7E 1H1	138.0	123
50 McEwan Drive East Bolton ON L7E 2Y3	127.1	125
86 Pillsworth Rd Caledon ON	226.4	128
Queen Street South And Mcewan Drive West Bolton ON	18.0	129
12700 50 Hwy Caledon ON L7E1L9	45.6	<u>137</u>
86 Pillsworth Road Bolton ON L7E 4G8	160.5	140
86 Pillsworth Road Caledon ON	160.5	<u>140</u>
86 Pillsworth Rd Caledon ON L7E4G8	160.5	<u>140</u>
86 Pillsworth Road Caledon ON L7E 1M6	160.5	<u>140</u>
12148 Albion Vaughan Rd Vaughan ON L0J1C0	75.2	<u>146</u>
Pillsworth Road Caledon ON	86.2	149

<u>Site</u>

Address 12720 Highway 50 Bolton ON	Distance (m) 154.7	<u>Map Key</u> <u>157</u>
12720 Highway 50 Bolton ON	150.9	<u>159</u>
12130 Albion-Vaughan Road Bolton ON	105.7	<u>163</u>
South of Healey Rd/Hwy 50 intersection Bolton ON	14.1	166
Healey Rd & Highway 50 Bolton ON	0.0	168
Plan of Survey of Part of the East Half of Lot 1, Concession 6 Caledon ON	113.8	<u>176</u>
64 Healey Road #8-10 Bolton ON L7E 5A5	249.1	179
12833 50 Hwy Caledon ON L7E1M5	60.0	180
12050 Albion Vaughan Road Kleinberg ON	58.9	<u>187</u>
750 Hardwick Rd Caledon ON L7E5R4	181.0	<u>194</u>
75 Healey Road Bolton ON	243.2	<u>197</u>
730 Hardwick Road Bolton ON L7E 5R4	247.8	202

Site	<u>Address</u>	Distance (m)	Map Key
	11339 Albion Vaughan Road Kleinburg ON L0J 1C0	207.3	203
	11339 Albion Vaughan Road Kleinburg ON L0J 1C0	207.3	203
	11339 Albion Vaughan Rd. Kleinburg ON L0J 1C0	207.3	203
	11221 Highway 50 Bolton ON L7E 5R9	157.8	208
	11245 Hwy. 50 Kleinburg ON	192.9	<u>210</u>
	Part of Broken Lot 17, Concession 12 Brampton ON	237.7	214

EXP - List of Expired Fuels Safety Facilities

A search of the EXP database, dated Feb 28, 2017 has found that there are 7 EXP site(s) within approximately 0.25 kilometers of the project property.

<u>Site</u>	<u>Address</u>	Distance (m)	Map Key
MOTOR HOME VACATIONS (CANADA)	12465 HWY 50 BOLTON ON	112.6	13
MOTOR HOME VACATIONS (CANADA)	12465 HWY 50 BOLTON ON	112.6	<u>13</u>
REGIONAL MUNICIPALITY OF PEEL	7 INDUSTRIAL RD BOLTON ON	141.7	45

Site	<u>Address</u>	Distance (m) M	<u>ap Key</u>
REGIONAL MUNICIPALITY OF PEEL	7 INDUSTRIAL RD BOLTON ON	141.7	<u>45</u>
CRUISE CANADA INC	12275 QUEEN ST HWY 50 BOLTON ON	74.6	95
CRUISE CANADA INC	12275 QUEEN ST HWY 50 BOLTON ON	74.6	<u>95</u>
TOLL LEASING LTD	11339 ALBION VAUGHAN LINE KLEINBURG ON	207.3	203

FST - Fuel Storage Tank

A search of the FST database, dated Feb 28, 2017 has found that there are 19 FST site(s) within approximately 0.25 kilometers of the project property.

Site	<u>Address</u>	Distance (m)	Map Key
8493227 CANADA INC	12476 HWY 50 BOLTON ON L7E 1M7	88.2	18
8493227 CANADA INC	12476 HWY 50 BOLTON ON L7E 1M7	88.2	<u>18</u>
8493227 CANADA INC	12476 HWY 50 BOLTON ON L7E 1M7	88.2	18
8493227 CANADA INC	12476 HWY 50 BOLTON ON L7E 1M7	88.2	18
8493227 CANADA INC	12476 HWY 50 BOLTON ON L7E 1M7	88.2	<u>18</u>
1192981 ONTARIO LTD O/A SHAMROCK PETROLEUM	12393 HWY 50 BOLTON ON L7E 5T4	45.5	<u>26</u>

<u>Site</u>	<u>Address</u>	Distance (m)	Map Key
1192981 ONTARIO LTD O/A SHAMROCK PETROLEUM	12393 HWY 50 BOLTON ON L7E 5T4	45.5	26
1192981 ONTARIO LTD O/A SHAMROCK PETROLEUM	12393 HWY 50 BOLTON ON L7E 5T4	45.5	<u>26</u>
1192981 ONTARIO LTD O/A SHAMROCK PETROLEUM	12393 HWY 50 BOLTON ON L7E 5T4	45.5	<u>26</u>
1192981 ONTARIO LTD O/A SHAMROCK PETROLEUM	12393 HWY 50 BOLTON ON L7E 5T4	45.5	<u>26</u>
CANADIAN TIRE CORPORATION, LIMITED	59 MCEWEN DR BOLTON ON L7E 2Z7	50.1	<u>107</u>
CANADIAN TIRE CORPORATION, LIMITED	59 MCEWEN DR BOLTON ON L7E 2Z7	50.1	107
CANADIAN TIRE CORPORATION, LIMITED	59 MCEWEN DR BOLTON ON L7E 2Z7	50.1	107
CANADIAN TIRE CORPORATION, LIMITED	59 MCEWEN DR BOLTON ON L7E 2Z7	50.1	<u>107</u>
PETRO V PLUS LTD.	12182 REGIONAL RD 50 BOLTON ON L7E 1M1	44.2	136
PETRO V PLUS LTD.	12182 REGIONAL RD 50 BOLTON ON L7E 1M1	44.2	136
BULK TRANSFER SYSTEMS INC	11339 ALBION VAUGHAN RDRR 1 KLEINBURG ON LOJ 1C0	207.3	203

Site	<u>Address</u>	Distance (m)	Map Key
BULK TRANSFER SYSTEMS INC	11339 ALBION VAUGHAN RDRR 1 KLEINBURG ON LOJ 1C0	207.3	<u>203</u>
BULK TRANSFER SYSTEMS INC	11339 ALBION VAUGHAN RDRR 1 KLEINBURG ON LOJ 1C0	207.3	203

FSTH - Fuel Storage Tank - Historic

A search of the FSTH database, dated Pre-Jan 2010* has found that there are 7 FSTH site(s) within approximately 0.25 kilometers of the project property.

Site SRAA INC	Address 12476 HWY 50	Distance (m) 88.2	Map Key
SRAA INC	BOLTON ON	00.2	<u>18</u>
1192981 ONTARIO LTD O/A SHAMROCK PETROLEUM	12393 HWY 50 BOLTON ON	45.5	<u>26</u>
1192981 ONTARIO LTD O/A SHAMROCK PETROLEUM	12393 HWY 50 BOLTON ON	45.5	<u>26</u>
CANADIAN TIRE CORP LTD C/O Canadian Tire Petroleum 17 Flr	59 MCEWEN DR BOLTON ON	50.1	<u>107</u>
CANADIAN TIRE CORP LTD **	59 MCEWEN DR BOLTON ON	50.1	107
MUSCILLO TRANSPORT LTD ATTN FRED FRANCESCHINIS	11339 ALBION VAUGHAN RD RR 1 KLEINBURG ON L0J 1C0	207.3	203
MUSCILLO TRANSPORT LTD ATTN FRED FRANCESCHINIS	11339 ALBION VAUGHAN RD RR 1 KLEINBURG ON L0J 1C0	207.3	203

Order No: 20200206257

GEN - Ontario Regulation 347 Waste Generators Summary

A search of the GEN database, dated 1986-Oct 31, 2019 has found that there are 314 GEN site(s) within approximately 0.25 kilometers of the project property.

Site Rafat General Contractor Inc.	Address George Bolton Pky & Hwy 50 NW corner	Distance (m) 0.0	Map Key
	Bolton ON L4K 4K7		_
Rafat General Contractor Inc.	George Bolton Pky & Hwy 50 NW corner Bolton ON	0.0	2_
Rafat General Contractor Inc.	George Bolton Pky & Hwy 50 NW corner Bolton ON	0.0	<u>2</u>
Princess Auto Ltd.	8865 GEORGE BOLTON PKWY BOLTON ON L7E 2G8	112.5	15
Princess Auto Ltd.	8865 GEORGE BOLTON PKWY BOLTON ON L7E 2G8	112.5	<u>15</u>
GO VACATIONS	RR 3 12500 HWY 50 BOLTON ON L7E 1M7	43.6	17
Princess Auto Ltd.	8865 GEORGE BOLTON PKWY BOLTON ON L7E 2G8	153.1	23
Diamond Towing & Float Service Inc	12393 Hiway 50 Bolton ON L7E 1M3	45.5	26
MapleCon Earthworks Ltd.	12525 Highway 50 Unit 2 Bolton ON	51.3	39
Rafat General Contractor Inc.	8850 George Bolton Pkwy. Bolton ON	233.5	<u>41</u>
Rafat General Contractor Inc.	8850 George Bolton Pkwy. Bolton ON	233.5	41

Site	<u>Address</u>	Distance (m)	<u>Map Key</u>
Rafat General Contractor Inc.	8850 George Bolton Pkwy. Bolton ON	233.5	<u>41</u>
Rafat General Contractor Inc.	8850 George Bolton Pkwy. Bolton ON L7E 2Y4	233.5	41
Rafat General Contractor Inc.	8850 George Bolton Pkwy. Bolton ON L7E 2Y4	233.5	<u>41</u>
Rafat General Contractor Inc.	8850 George Bolton Pkwy. Bolton ON L7E 2Y4	233.5	41
Rafat General Contractor Inc.	8850 George Bolton Pkwy. Bolton ON L7E 2Y4	233.5	41
Rafat General Contractor Inc.	8850 George Bolton Pkwy. Bolton ON L7E 2Y4	233.5	<u>41</u>
AUTOMOTIVE LINE TECHNOLOGY EFFICIENCY RELATED EQUI	8841 GEORGE BOLTON PARKWAY BUILDING C, UNITS 5 & 6 BOLTON ON L7E2X8	249.1	43
PEEL, REGIONAL MUNICIPALITY OF	109 INDUSTRIAL ROAD BOLTON TOWN OF CALEDON ON L7E 1K5	206.0	44
PEEL, REGIONAL MUNICIPALITY OF	109 INDUSTRIAL ROAD TOWN OF CALEDON BOLTON ON L7E 1K5	206.0	<u>44</u>
PEEL, REGION OF	109 INDUSTRIAL ROAD BOLTON CRC BOLTON ON L7E 1K5	206.0	44
PEEL, REGION OF	109 INDUSTRIAL ROAD BOLTON CRC BOLTON ON L7E 1K5	206.0	44
PEEL, REGION OF	109 INDUSTRIAL ROAD BOLTON CRC BOLTON ON L7E 1K5	206.0	44

Site	<u>Address</u>	Distance (m)	Мар Кеу
PEEL, REGION OF	109 INDUSTRIAL ROAD BOLTON CRC BOLTON ON L7E 1K5	206.0	44
PEEL, REGION OF	109 INDUSTRIAL ROAD BOLTON CRC BOLTON ON L7E 1K5	206.0	44
PEEL, REGION OF	109 INDUSTRIAL ROAD BOLTON CRC BOLTON ON	206.0	<u>44</u>
PEEL, REGION OF	109 INDUSTRIAL ROAD BOLTON CRC BOLTON ON L7E 1K5	206.0	44
PEEL, REGION OF	109 INDUSTRIAL ROAD BOLTON CRC BOLTON ON L7E 1K5	206.0	<u>44</u>
PEEL, REGION OF	109 INDUSTRIAL ROAD BOLTON CRC BOLTON ON L7E 1K5	206.0	44
PEEL, REGION OF Waste Management	109 INDUSTRIAL ROAD BOLTON CRC BOLTON ON L7E 1K5	206.0	<u>44</u>
PEEL, REGION OF Waste Management	109 INDUSTRIAL ROAD BOLTON CRC BOLTON ON L7E 1K5	206.0	<u>44</u>
PEEL, REGIONAL MUNICIPALITY OF	7 INDUSTRIAL RD.(BOLTON)CALEDON C/O 10 PEEL CENTRE DRIVE BRAMPTON ON L7E 1K5	141.7	<u>45</u>
PEEL, REGIONAL MUNICIPALITY OF 31-536	7 INDUSTRIAL RD.(BOLTON)CALEDON C/O 10 PEEL CENTRE DRIVE BRAMPTON ON L7E 1K5	141.7	<u>45</u>
Banister Pipelines	12380 Albion Vaughn Rd Bolton ON L7E 5R7	245.5	<u>48</u>

Site AUTOMOTIVE LINE TECHNOLOGY EFFICIENCY RELATED EQUI	Address 8841 GEORGE BOLTON PARKWAY BUILDING C, UNITS 5 & 6 BOLTON ON L7E2X8	Distance (m) 248.8	<u>Map Key</u> <u>50</u>
Heading Sales and Consultants Limited	55 Industrial Road Bolton ON L7E1K5	202.3	54
CALEDON EQUIPMENT LTD.	LOT 2, CONCESSION 7, 12343 HIGHWAY 50 CALEDON ON L7E 1M3	61.5	58
CALEDON EQUIPMENT LTD.	LOT 2, CONCESSION 7 12343 HIGHWAY 50 CALEDON ON L7E 1M3	61.5	<u>58</u>
Aggmin Equipment Ltd	12343 Highway 50 Bolton ON	61.5	<u>58</u>
Aggmin Equipment Ltd	12343 Highway 50 Bolton ON	61.5	<u>58</u>
Aggmin Equipment Ltd	12343 Highway 50 Bolton ON	61.5	<u>58</u>
Aggmin Equipment Ltd	12343 Highway 50 Bolton ON	61.5	<u>58</u>
Aggmin Equipment Ltd	12343 Highway 50 Bolton ON	61.5	<u>58</u>
Top Lift Enterprises	12343 Hwy. 50 Bolton ON	61.5	<u>58</u>
Top Lift Enterprises	12343 Highway 50 Bolton ON	61.5	<u>58</u>
Top Lift Enterprises	12343 Highway 50 Bolton ON L7E 1M3	61.5	<u>58</u>

Site	Address	Distance (m)	Мар Кеу
Top Lift Enterprises	12343 Highway 50 Bolton ON L7E 1M3	61.5	58
Top Lift Enterprises	12343 Highway 50 Bolton ON L7E 1M3	61.5	58
Top Lift Enterprises Bolton	12343 Highway 50 Bolton ON L7E 1M3	61.5	<u>58</u>
Top Lift Enterprises Bolton	12343 Highway 50 Bolton ON L7E 1M3	61.5	<u>58</u>
HEADING SALES AND CONSULTANTS LTD.	INDUSTRIAL RD. P.O.BOX 382 BOLTON ON LOP 1A0	217.5	<u>66</u>
HEADING SALES AND CONSULTANTS LTD	INDUSTRIAL ROAD, 200 YARDS FROM HWY 50 BOLTON ON LOP 1A0	217.5	66
HEADING SALES AND CONSULTANTS LTD.20-190	INDUSTRIAL RD. P.O.BOX 382 BOLTON ON LOP 1A0	217.5	<u>66</u>
HEADING SALES AND CONSULTANTS LIMITED	INDUSTRIAL ROAD 200 YARDS FROM HWY 50 BOLTON ON LOP 1A0	217.5	<u>66</u>
ALFA CONSULTANTS	INDUSTRIAL RD. C/O P.O. BOX 382 BOLTON ON LOP 1A0	217.5	<u>66</u>
ALFA CONSULTANTS	622180 ONTARIO LTD. 55 INDUSTRIAL ROAD BOLTON ON L7E 1K5	217.5	66
ALFA (OUT OF BUS) 02-448	622180 ONTARIO LTD. 55 INDUSTRIAL ROAD BOLTON ON L7E 1K5	217.5	66

Site Heading Sales and Consultants Limited	Address 55 Industrial Road Bolton ON L7E1K5	<u>Distance (m)</u> 217.5	<u>Map Key</u> <u>66</u>
Heading Sales and Consultants Limited	55 Industrial Road Bolton ON L7E1K5	217.5	<u>66</u>
Heading Sales and Consultants Limited	55 Industrial Road Bolton ON L7E1K5	217.5	<u>66</u>
Fleetex Transport Ltd	30 Simona Drive Bolton ON L7E 4E8	221.4	<u>70</u>
Fleetex Transport Ltd	30 Simona Drive Bolton ON L7E 4E8	221.4	<u>70</u>
Fleetex Transport Ltd	30 Simona Drive Bolton ON L7E 4E8	236.9	<u>72</u>
Fleetex Transport Ltd	30 Simona Drive Bolton ON L7E 4E8	236.9	<u>72</u>
Peri Formworks Systems, Inc. Canada	45 Nixon Road Bolton ON L7E 1K1	248.7	<u>74</u>
Peri Formworks Systems, Inc. Canada	45 Nixon Road Bolton ON L7E 1K1	248.7	<u>74</u>
Peri Formworks Systems, Inc. Canada	45 Nixon Road Bolton ON	248.7	<u>74</u>
Peri Formworks Systems, Inc. Canada	45 Nixon Road Bolton ON L7E 1K1	248.7	<u>74</u>
Peri Formworks Systems, Inc. Canada	45 Nixon Road Bolton ON L7E 1K1	248.7	74

<u>Site</u>	Address	Distance (m)	Map Key
ALL PURPOSE FLOAT SERVICES INC.	4 INDUSTRIAL ROAD BOLTON ON L7E 1K6	247.6	<u>76</u>
HI-TEK ENGINEERED DESIGN TRANSPORTATION	4 INDUSTRIAL ROAD BOLTON ON L7E 1K6	247.6	<u>76</u>
HI-Tek Engineered Design Transportation	4 Industrial Road Bolton ON L7E 1K6	247.6	<u>76</u>
Hi Tek Engineered	68 Commerial Road Bolton ON L7E1K6	243.7	<u>79</u>
Hi Tek Engineered	68 Commerial Road Bolton ON L7E1K6	243.7	<u>79</u>
Globetrotter Rv Rentals and Sale	12563 Hwy#50 Bolton ON L7E 1M4	95.3	84
Globetrotter Rv inc	12563 Hwy#50 Bolton ON L7E1M4	95.3	84
ALBION RADIOLOGICAL ASSOCIATES 02-799	12295 HIGHWAY 50 BOLTON ON L7E 5R9	55.4	<u>89</u>
ALBION RADIOLOGICAL ASSOCIATES	12295 HIGHWAY 50 BOLTON ON L7E 5R9	55.4	89
Astra Fertility Group	12295 HWY#50 Bolton ON L7E 1M2	55.4	<u>89</u>
Astra Fertility Group	12295 HWY#50 Bolton ON	55.4	89

Site	Address	Distance (m)	<u>Map Key</u>
Astra Fertility Group	12295 HWY#50 Bolton ON	55.4	<u>89</u>
Astra Fertility Group	12295 HWY#50 Bolton ON	55.4	89
Astra Fertility Group	12295 HWY#50 Bolton ON L7E 1M2	55.4	<u>89</u>
Astra Fertility Group	12295 HWY#50 Bolton ON	55.4	89
Dr Essam Michael Medicine Professional Corporation	12295 HWY#50 Bolton ON L7E 1M2	55.4	<u>89</u>
Dr. Pratibha kankaria Medicine professional corp.	12295 Hwy 50, Suite 207 Bolton ON L7E 1M2	55.4	<u>89</u>
Dr. Pratibha kankaria Medicine professional corp.	12295 Hwy 50, Suite 207 Bolton ON L7E 1M2	55.4	<u>89</u>
Astra Fertility Group	12295 HWY#50 Bolton ON L7E 1M2	55.4	<u>89</u>
Astra Fertility Group	12295 HWY#50 Bolton ON L7E 1M2	55.4	<u>89</u>
Dr. Pratibha kankaria Medicine professional corp.	12295 Hwy 50, Suite 207 Bolton ON L7E 1M2	55.4	89
C.M. Weicker Medicine	12295 Highway 50 Suite 209 Bolton ON L7E 1M2	55.4	<u>89</u>
Dr Essam Michael Medicine Professional Corporation	12295 HWY#50 Bolton ON L7E 1M2	55.4	89

Site	<u>Address</u>	Distance (m)	Мар Кеу
Dr. Pratibha kankaria Medicine professional corp.	12295 Hwy 50, Suite 207 Bolton ON L7E 1M2	55.4	89
Dr Essam Michael Medicine Professional Corporation	12295 HWY#50 Bolton ON L7E 1M2	55.4	89
C.M. Weicker Medicine	12295 Highway 50 Suite 209 Bolton ON L7E 1M2	55.4	<u>89</u>
Northpoint Veterinary Hospital Professional Corp	12599 Hwy 50, Unit 4 Bolton ON L7E 1M4	49.2	92
Northpoint Veterinary Hospital Professional Corp	12599 Hwy 50, Unit 4 Bolton ON L7E 1M4	49.2	92
CRUISE CANADA INC.	12275 HIGHWAY # 50 BOLTON ON L7E 1M1	74.6	95
CRUISE CANADA INC.	12275 HIGHWAY 50 BOLTON ON L7E 1M1	74.6	95
CRUISE CANADA INC.	12275 HIGHWAY 50 BOLTON ON	74.6	<u>95</u>
CRUISE CANADA INC.	12275 HIGHWAY 50 BOLTON ON	74.6	95
CRUISE CANADA INC.	12275 HIGHWAY 50 BOLTON ON	74.6	<u>95</u>
CRUISE CANADA INC.	12275 HIGHWAY 50 BOLTON ON L7E 1M1	74.6	95

Site	<u>Address</u>	Distance (m)	<u>Map Key</u>
CRUISE CANADA INC.	12275 HIGHWAY 50 BOLTON ON	74.6	<u>95</u>
CRUISE CANADA INC.	12275 HIGHWAY 50 BOLTON ON L7E 1M1	74.6	<u>95</u>
CRUISE CANADA INC.	12275 HIGHWAY 50 BOLTON ON L7E 1M1	74.6	<u>95</u>
CRUISE CANADA INC.	12275 HIGHWAY 50 BOLTON ON L7E 1M1	74.6	<u>95</u>
CRUISE CANADA INC. YYZ	12275 HIGHWAY 50 BOLTON ON L7E 1M1	74.6	<u>95</u>
CRUISE CANADA INC. YYZ	12275 HIGHWAY 50 BOLTON ON L7E 1M1	74.6	<u>95</u>
EMERSON ELECTRIC CANADA LIMITED	70 PILLSWORTH ROAD UNIT 102 BOLTON ON L7E 4G7	248.2	96
Pactiv Canada Inc	70 Pillsworth Road, Unit 101 Bolton ON	248.2	96
EMERSON ELECTRIC CANADA LIMITED	70 PILLSWORTH ROAD UNIT 102 BOLTON ON L7E 4G7	248.2	96
EMERSON ELECTRIC CANADA LIMITED	70 PILLSWORTH ROAD UNIT 102 BOLTON ON	248.2	96
Pactiv Canada Inc	70 Pillsworth Road, Unit 101 Bolton ON	248.2	<u>96</u>
Pactiv Canada Inc	70 Pillsworth Road, Unit 101 Bolton ON L7E 4G7	248.2	96

Site	<u>Address</u>	Distance (m)	Мар Кеу
EMERSON ELECTRIC CANADA LIMITED	70 PILLSWORTH ROAD UNIT 102 BOLTON ON L7E 4G7	248.2	96
EMERSON ELECTRIC CANADA LIMITED	70 PILLSWORTH ROAD UNIT 102 BOLTON ON L7E 4G7	248.2	96
Pactiv Canada Inc	70 Pillsworth Road, Unit 101 Bolton ON L7E 4G7	248.2	<u>96</u>
EMERSON ELECTRIC CANADA LIMITED	70 PILLSWORTH ROAD UNIT 102 BOLTON ON L7E 4G7	248.2	96
Pactiv Canada Inc	70 Pillsworth Road, Unit 101 Bolton ON L7E 4G7	248.2	<u>96</u>
Pactiv Canada Inc	70 Pillsworth Road, Unit 101 Bolton ON L7E 4G7	248.2	96
Pactiv Canada Inc	70 Pillsworth Road, Unit 101 Bolton ON L7E 4G7	248.2	96
Canadian Tire	99 McEwan Dr. E Bolton ON L7E 2Z7	204.6	<u>97</u>
Canadian Tire #197	99 McEwan Dr. E. Bolton ON L7E 2Z7	204.6	97
Hartwind Sales Limited	99 McEwan Dr. E. Bolton ON L7E 2Z7	204.6	<u>97</u>
Canadian Tire	99 McEwan Dr. E Bolton ON L7E 2Z7	204.6	97

Site	<u>Address</u>	Distance (m)	<u>Map Key</u>
Canadian Tire	99 McEwan Dr. E Bolton ON L7E 2Z7	204.6	<u>97</u>
Hartwind Sales Limited	99 McEwan Dr. E. Bolton ON L7E 2Z7	204.6	<u>97</u>
Canadian Tire	99 McEwan Dr. E Bolton ON L7E 2Z7	204.6	<u>97</u>
Hartwind Sales Limited	99 McEwan Dr. E. Bolton ON L7E 2Z7	204.6	97
Hartwind Sales Limited	99 McEwan Dr. E. Bolton ON L7E 2Z7	204.6	97
Hartwind Sales Limited	99 McEwan Dr. E. Bolton ON	204.6	<u>97</u>
Hartwind Sales Limited	99 McEwan Dr. E. Bolton ON L7E 2Z7	204.6	97
A & J Marshall Holdings Ltd	99 McEwan Dr. E. Bolton ON L7E 2Z7	204.6	<u>97</u>
Hartwind Sales Limited	99 McEwan Dr. E. Bolton ON L7E 2Z7	204.6	97
A & J Marshall Holdings Ltd	99 McEwan Dr. E. Bolton ON L7E 2Z7	204.6	97
A & J Marshall Holdings Ltd	99 McEwan Dr. E. Bolton ON L7E 2Z7	204.6	97
North Hill Animal Hospital Professional Corporatio	12612 Hwy 50 unit 11 Bolton ON	34.1	103

Site	<u>Address</u>	Distance (m)	Map Key
North Hill Animal Hospital Professional Corporatio	12612 Hwy 50 unit 11 Bolton ON	34.1	103
North Hill Animal Hospital Professional Corporatio	12612 Hwy 50 unit 11 Bolton ON	34.1	103
North Hill Animal Hospital Professional Corporatio	12612 Hwy 50 unit 11 Bolton ON	34.1	103
North Hill Animal Hospital Professional Corporatio	12612 Hwy 50 unit 11 Bolton ON	34.1	103
North Hill Animal Hospital Professional Corporatio	12612 Hwy 50 unit 11 Bolton ON L7E1T6	34.1	103
North Hill Animal Hospital Professional Corporatio	12612 Hwy 50 unit 11 Bolton ON L7E1T6	34.1	103
North Hill Animal Hospital Professional Corporatio	12612 Hwy 50 unit 11 Bolton ON L7E1T6	34.1	103
North Hill Animal Hospital Professional Corporatio	12612 Hwy 50 unit 11 Bolton ON L7E1T6	34.1	103
North Hill Animal Hospital Professional Corporatio	12612 Hwy 50 unit 11 Bolton ON L7E1T6	34.1	103
Technical Mold Services Incorporated	5 Loring Drive Bolton ON L7E 1Y1	198.3	104
Technical Mold Services Incorporated	5 Loring Drive Bolton ON L7E 1Y1	198.3	104

Site	<u>Address</u>	Distance (m)	Map Key
Technical Mold Services Incorporated	5 Loring Drive Bolton ON L7E 1Y1	198.3	104
Technical Mold Services Incorporated	5 Loring Drive Bolton ON L7E 1Y1	198.3	104
Technical Mold Services Incorporated	5 Loring Drive Bolton ON L7E 1Y1	198.3	104
Technical Mold Services Incorporated	5 Loring Drive Bolton ON	198.3	104
Technical Mold Services Incorporated	5 Loring Drive Bolton ON L7E 1Y1	198.3	104
Technical Mold Services Incorporated	5 Loring Drive Bolton ON L7E 1Y1	198.3	104
Technical Mold Services Incorporated	5 Loring Drive Bolton ON L7E 1Y1	198.3	104
Premier Stone Ltd	21 Parr Blvd, Unit 9 Bolton ON L7E 4G3	68.8	111
Premier Stone Ltd	21 Parr Blvd, Unit 9 Bolton ON L7E 4G3	68.8	1111
Roopa Knitting Mills Ltd.	77 Pillsworth Road, Unit-7 Bolton ON L7E 4G4	136.3	112
Roopa Knitting Mills Ltd.	77 Pillsworth Road, Unit-7 Bolton ON L7E 4G4	136.3	112
Roopa Knitting Mills Ltd.	77 Pillsworth Road, Unit-7 Bolton ON	136.3	112

Site	<u>Address</u>	Distance (m)	Мар Кеу
Peel Standard Condo Corp. # 852	77 Pillsworth Rd Bolton ON	136.3	112
Roopa Knitting Mills Ltd.	77 Pillsworth Road, Unit-7 Bolton ON L7E 4G4	136.3	112
Roopa Knitting Mills Ltd.	77 Pillsworth Road, Unit-7 Bolton ON L7E 4G4	136.3	112
Roopa Knitting Mills Ltd.	77 Pillsworth Road, Unit-7 Bolton ON L7E 4G4	136.3	112
Roopa Knitting Mills Ltd.	77 Pillsworth Road, Unit-7 Bolton ON L7E 4G4	136.3	<u>112</u>
JOBAL-MACHINING (OUT OF BUSINESS) 22-457	21 LORING COURT BOLTON ON L7E 1H5	230.0	124
EXXOFF INC.	10 MCEWAN DRIVE, UNIT 4C BOLTON ON L7E 1H1	142.3	135
Comco Petroleum Management Inc.	10 McEwan Drive West Unit 4 Bolton ON L7E 1H1	142.3	<u>135</u>
Comco Petroleum Management Inc.	10 McEwan Drive West Unit 4 Bolton ON L7E 1H1	142.3	135
Radio Shack	40 McEwean Dr. East Unit 4 Bolton ON L7E 2Y3	154.6	<u>145</u>
The Source by Circuit City	40 McEwean Dr. East Unit 4 Bolton ON L7E 2Y3	154.6	145

Site	<u>Address</u>	Distance (m)	Map Key
The Source by Circuit City	40 McEwean Dr. East Unit 4 Bolton ON	154.6	<u>145</u>
The Source by Circuit City	40 McEwean Dr. East Unit 4 Bolton ON	154.6	145
The Source by Circuit City	40 McEwean Dr. East Unit 4 Bolton ON	154.6	145
South Bolton Dental Centre	40 McEwan Dr. #5 Bolton ON L7E 2Y3	154.6	145
South Bolton Dental Centre	40 McEwan Dr. #5 Bolton ON L7E 2Y3	154.6	145
South Bolton Dental Centre	40 McEwan Dr. #5 Bolton ON L7E 2Y3	154.6	145
South Bolton Dental Centre	40 McEwan Dr. #5 Bolton ON L7E 2Y3	154.6	145
THE FORZANI GROUP	12730 HIGHWAY 50 UNIT 1 BOLTON ON L7E4G1	94.7	148
FGL SPORTS LIMITED	12730 HIGHWAY 50 UNIT 1 BOLTON ON L7E4G1	94.7	148
THE FORZANI GROUP	12730 HIGHWAY 50 UNIT 1 BOLTON ON L7E4G1	94.7	148
FGL SPORTS LIMITED	12730 HIGHWAY 50 UNIT 1 BOLTON ON L7E4G1	94.7	148
FGL SPORTS LIMITED	12730 HIGHWAY 50 UNIT 1 BOLTON ON L7E4G1	94.7	148

Site	<u>Address</u>	Distance (m)	Map Key
Agrocrop Exports Ltd.	100 Agrocrop Rd. Bolton ON L7E 4K4	100.9	150
Home Depot Canada	12760 Highway 50 Bolton ON L7E 4G1	247.2	<u>164</u>
Home Depot Canada	12760 Highway 50 Bolton ON	247.2	<u>164</u>
Home Depot Canada	12760 Highway 50 Bolton ON	247.2	164
Home Depot Canada	12760 Highway 50 Bolton ON	247.2	<u>164</u>
Home Depot Canada # 7269	12760 Highway 50 Bolton ON L7E 4G1	247.2	164
Home Depot Canada # 7269	12760 Highway 50 Bolton ON	247.2	164
Home Depot Canada # 7269	12760 Highway 50 Bolton ON L7E 4G1	247.2	<u>164</u>
Home Depot Canada # 7269	12760 Highway 50 Bolton ON L7E 4G1	247.2	164
Home Depot Canada # 7269	12760 Highway 50 Bolton ON L7E 4G1	247.2	<u>164</u>
HOME DEPOT CANADA, THE # 7269	12760 Highway 50 Bolton ON L7E 4G1	247.2	164

Site	<u>Address</u>	Distance (m)	<u>Map Key</u>
HOME DEPOT CANADA, THE # 7269	12760 Highway 50 Bolton ON L7E 4G1	247.2	<u>164</u>
PHELAN BROS. ELECTRIC DIST. LTD.	55 HEALY RD. BOLTON ON LOP 1A6	129.1	<u>170</u>
PHELAN BROS. ELECTRIC DIST. LTD. 31-272	55 HEALY RD. BOLTON ON LOP 1A6	129.1	<u>170</u>
EXPLORANIUM G.S. LTD. 49-096	55 HEALEY ROAD, UNIT 7 BOLTON ON L7E 5A2	129.1	<u>170</u>
GEORBON (OUT OF BUS) 17-741	55 HEALEY ROAD C/O 290 HEALEY ROAD BOLTON ON L7E 5A2	129.1	<u>170</u>
Challenger Valve Manufacturing	60-1 Healey RD unit #4 Bolton ON L7E 5S5	30.9	<u>172</u>
Challenger Valve Manufacturing	60-1 Healey RD Unit #4 Bolton ON L7E 5S5	241.6	174
Challenger Valve Manufacturing ALBION RENTAL	60-1 Healey RD Unit #4 Bolton ON L7E 5S5 FRANK DORNEY MGMT. 60 HEALEY	241.6	174
ALBION RENTAL 02-417	ROAD, UNIT 1 & 2 BOLTON ON L7E 5A5		174
	FRANK DORNEY MGMT. 60 HEALEY ROAD, UNIT 1 & 2 BOLTON ON L7E 5A5	241.6	174
Challenger Valve Manufacturing	60-1 Healey RD unit #4 Bolton ON L7E 5S5	241.6	<u>174</u>
Challenger Valve Manufacturing	60-1 Healey RD unit #4 Bolton ON	241.6	<u>174</u>

Site	<u>Address</u>	Distance (m)	Мар Кеу
Challenger Valve Manufacturing	60-1 Healey RD unit #4 Bolton ON	241.6	174
Challenger Valve Manufacturing	60-1 Healey RD unit #4 Bolton ON	241.6	174
Challenger Valve Manufacturing	60-1 Healey RD unit #4 Bolton ON L7E 5S5	241.6	<u>174</u>
Challenger Valve Manufacturing	60-1 Healey RD unit #4 Bolton ON	241.6	<u>174</u>
MONTERRA LUMBER MILLS LIMITED	12833 HWY. #50 SOUTH BOLTON ON L7E 5R9	94.3	<u>175</u>
MONTERRA LUMBER MILLS LIMITED	12833 HWY. #50 BOLTON ON L7E 1M5	94.3	175
MONTERRA LUMBER MILLS LTD.	12833 HIGHWAY 50 SOUTH BOLTON ON L7E 5R9	94.3	<u>175</u>
UNITED LUMBER AND BUILDING SUPPLIES COMPANY LTD	12833 HWY 50 SOUTH BOLTON ON	94.3	<u>175</u>
MONTERRA LUMBER MILLS LTD.	12833 HIGHWAY 50 SOUTH BOLTON ON	94.3	<u>175</u>
MONTERRA LUMBER MILLS LTD.	12833 HIGHWAY 50 SOUTH BOLTON ON	94.3	<u>175</u>
MONTERRA LUMBER MILLS LTD.	12833 HIGHWAY 50 SOUTH BOLTON ON	94.3	175

Site	Address	Distance (m)	<u>Map Key</u>
MARATEK ENVIRONMENTAL INC. 26-800	64 HEALEY ROAD, UNITS 8, 9 & 10 BOLTON ON L7S 5A5	249.1	<u>179</u>
MARATEK ENVIRONMENTAL INC. 26-800	64 HEALEY ROAD UNITS 8, 9, & 10 BOLTON ON L7S 5A5	249.1	179
MARATEK ENVIRONMENTAL INC	64 HEALEY ROAD, UNITS 8, 9 & 10 BOLTON ON L7S 5A5	249.1	<u>179</u>
MARATEK ENVIRONMENTAL INC.	64 HEALEY ROAD, UNITS 8, 9 & 10 BOLTON ON L7S 5A5	249.1	179
MARATEK ENVIRONMENTAL INC.	64 HEALEY ROAD, UNITS 8, 9 & 10 BOLTON ON	249.1	179
MARATEK ENVIRONMENTAL INC.	64 HEALEY ROAD, UNITS 8, 9 & 10 BOLTON ON	249.1	<u>179</u>
MARATEK ENVIRONMENTAL INC.	64 HEALEY ROAD, UNITS 8, 9 & 10 BOLTON ON	249.1	179
MARATEK ENVIRONMENTAL INC.	64 HEALEY ROAD, UNITS 8, 9 & 10 BOLTON ON L7S 5A5	249.1	<u>179</u>
MARATEK ENVIRONMENTAL INC.	64 HEALEY ROAD, UNITS 8, 9 & 10 BOLTON ON	249.1	179
MARATEK ENVIRONMENTAL INC.	64 HEALEY ROAD, UNITS 8, 9 & 10 BOLTON ON L7E 5A5	249.1	179
MARATEK ENVIRONMENTAL INC.	64 HEALEY ROAD, UNITS 8, 9 & 10 BOLTON ON L7E 5A5	249.1	<u>179</u>
MARATEK ENVIRONMENTAL INC.	64 HEALEY ROAD, UNITS 8, 9 & 10 BOLTON ON L7E 5A5	230.1	181

Site	<u>Address</u>	Distance (m)	Map Key
MARATEK ENVIRONMENTAL INC.	64 HEALEY ROAD, UNITS 8, 9 & 10 BOLTON ON L7S 5A5	230.1	<u>181</u>
MARATEK ENVIRONMENTAL INC.	64 HEALEY ROAD, UNITS 8, 9 & 10 BOLTON ON L7S 5A5	230.1	<u>181</u>
John Bianchi grading Ltd.	69 healey rd Bolton ON L7E 5A6	201.4	<u>185</u>
Pentad Construction Limited	69 Healey Road Bolton ON L7E 5A6	201.4	<u>185</u>
Pentad Construction Limited	69 Healey Road Bolton ON L7E 5A6	201.4	<u>185</u>
Pentad Construction Limited	69 Healey Road Bolton ON L7E 5A6	201.4	185
Pentad Construction Limited	69 Healey Road Bolton ON L7E 5A6	201.4	<u>185</u>
Pentad Construction Limited	69 Healey Road Bolton ON	201.4	<u>185</u>
Pentad Construction Limited	69 Healey Road Bolton ON L7E 5A6	201.4	185
Pentad Construction Limited	69 Healey Road Bolton ON L7E 5A6	201.4	<u>185</u>
Pentad Construction Limited	69 Healey Road Bolton ON L7E 5A6	201.4	185

Site Pentad Construction Limited	Address 69 Healey Road Bolton ON L7E 5A6	<u>Distance (m)</u> 201.4	<u>Map Key</u> <u>185</u>
JASNIL MFG. LIMITED 22-535	68 HEALEY ROAD #6 & 7 BOLTON ON L7E 5A4	246.7	186
JASNIL MFG. LIMITED	68 HEALEY ROAD UNIT 6,7 BOLTON ON L7E 5A4	246.7	<u>186</u>
Viper Precision Inc.	760 Hardwick Road Bolton ON	155.6	189
Viper Precision Inc.	760 Hardwick Road Bolton ON	155.6	189
Viper Precision Inc.	760 Hardwick Road Bolton ON L7E 5R4	155.6	189
Viper Precision Inc.	760 Hardwick Road Bolton ON L7E 5R4	155.6	189
Viper Precision Inc.	760 Hardwick Road Bolton ON L7E 5R4	155.6	<u>189</u>
Viper Precision Inc.	760 Hardwick Road Bolton ON L7E 5R4	155.6	189
Viper Precision Inc.	760 Hardwick Road Bolton ON L7E 5R4	155.6	189
Green Valley Woodworking Ltd	73 Healy Road Bolton ON L7E 5A8	222.9	191
G. Cooper Equipment Rentals	750 Hardwick Road Bolton ON L7E 5R4	187.2	<u>196</u>

Site	<u>Address</u>	Distance (m)	Map Key
G. Cooper Equipment Rentals	750 Hardwick Road Bolton ON L7E 5R4	187.2	196
Cooper Equipment Rentals Limited Head Office	750 Hardwick Road Bolton ON L7E 5R4	187.2	196
Cooper Equipment Rentals Limited Head Office	750 Hardwick Road Bolton ON L7E 5R4	187.2	<u>196</u>
4-WAY METAL FABRICATORS LTD.	81 HEALEY ROAD BOLTON ON L7E 5A8	248.5	200
4-WAY METAL FABRICATORS LTD.	81 Healey Rd Bolton ON L7E 5A8	248.5	200
4-WAY METAL FABRICATORS LTD.	81 Healey Rd Bolton ON L7E 5A8	248.5	200
4-WAY METAL FABRICATORS LTD.	81 Healey Rd Bolton ON L7E 5A8	248.5	200
4-WAY METAL FABRICATORS LTD.	81 Healey Rd Bolton ON L7E 5A8	248.5	200
DIPARDO PACKING LTD.	730 HARDWICK ROAD BOLTON ON L7E 5R4	247.8	202
DIPARDO PACKING LTD. 12-136	730 HARDWICK ROAD BOLTON ON L7E 5R4	247.8	202
Premium Fine Foods	730 Hardwick Rd. Bolton ON L7E 5R4	247.8	202

Site	<u>Address</u>	Distance (m)	<u>Map Key</u>
TANK TRUCK TRANSPORT INC.	11339 ALBION VAUGHAN LINE VAUGHAN ON L0J 1C0	207.3	203
BOLTON TRUCK & TRAILER	11339 ALBION VAUGHAN LINE VAUGHAN ON	207.3	203
TransCanada Pipelines LTD	11339 Albion Vaughan Road Kleinburg, Ontario ON L0J 1C0	207.3	203
Bulk Transfer Systems Inc	11339 Albion Vaughan Line Kleinburg ON L0J 1C0	207.3	203
Best Choice Express & Delivery, Ltd	11339 Albion Vaughan Road Kleinburg ON L0J 1C0	207.3	203
National Helicopters Inc.	11339 Albion Vaughan Road Kleinburg ON L0J 1C0	207.3	203
TANK TRUCK TRANSPORT INC.	11339 ALBION VAUGHAN LINE VAUGHAN ON	207.3	203
Bulk Transfer Systems Inc	11339 Albion Vaughan Line Kleiburg ON L0J 1C0	207.3	203
Best Choice Express & Delivery, Ltd	11339 Albion Vaughan Road Kleinburg ON L0J 1C0	207.3	203
National Helicopters Inc.	11339 Albion Vaughan Road Kleinburg ON L0J 1C0	207.3	203
TransCanada Pipelines LTD	11339 Albion Vaughan Road Kleinburg, Ontario ON L0J 1C0	207.3	<u>203</u>
TransCanada Pipelines LTD	11339 Albion Vaughan Road Kleinburg, Ontario ON L0J 1C0	207.3	203

Site	Address	Distance (m)	Map Key
TANK TRUCK TRANSPORT INC.	11339 ALBION VAUGHAN LINE VAUGHAN ON	207.3	203
Bulk Transfer Systems Inc	11339 Albion Vaughan Line Kleiburg ON L0J 1C0	207.3	203
Best Choice Express & Delivery, Ltd	11339 Albion Vaughan Road Kleinburg ON L0J 1C0	207.3	<u>203</u>
National Helicopters Inc.	11339 Albion Vaughan Road Kleinburg ON L0J 1C0	207.3	203
Bulk Transfer Systems Inc	11339 Albion Vaughan Line Kleiburg ON L0J 1C0	207.3	<u>203</u>
TransCanada Pipelines LTD	11339 Albion Vaughan Road Kleinburg, Ontario ON L0J 1C0	207.3	203
National Helicopters Inc.	11339 Albion Vaughan Road Kleinburg ON L0J 1C0	207.3	203
TANK TRUCK TRANSPORT INC.	11339 ALBION VAUGHAN LINE VAUGHAN ON	207.3	<u>203</u>
Best Choice Express & Delivery, Ltd	11339 Albion Vaughan Road Kleinburg ON L0J 1C0	207.3	203
TransCanada Pipelines LTD	11339 Albion Vaughan Road Kleinburg, Ontario ON L0J 1C0	207.3	<u>203</u>
National Helicopters Inc.	11339 Albion Vaughan Road Kleinburg ON L0J 1C0	207.3	203

Site	<u>Address</u>	Distance (m)	Map Key
Bulk Transfer Systems Inc	11339 Albion Vaughan Line Kleiburg ON L0J 1C0	207.3	203
TANK TRUCK TRANSPORT INC.	11339 ALBION VAUGHAN LINE VAUGHAN ON LOJ 1C0	207.3	203
Best Choice Express & Delivery, Ltd	11339 Albion Vaughan Road Kleinburg ON L0J 1C0	207.3	<u>203</u>
Best Choice Express & Delivery, Ltd	11339 Albion Vaughan Road Kleinburg ON	207.3	203
TANK TRUCK TRANSPORT INC.	11339 ALBION VAUGHAN LINE VAUGHAN ON	207.3	203
TransCanada Pipelines LTD	11339 Albion Vaughan Road Kleinburg, Ontario ON	207.3	<u>203</u>
Bulk Transfer Systems Inc	11339 Albion Vaughan Line Kleiburg ON	207.3	203
National Helicopters Inc.	11339 Albion Vaughan Road Kleinburg ON	207.3	203
Best Choice Express & Delivery, Ltd	11339 Albion Vaughan Road Kleinburg ON L0J1C0	207.3	203
National Helicopters Inc.	11339 Albion Vaughan Road Kleinburg ON L0J 1C0	207.3	203
TANK TRUCK TRANSPORT INC.	11339 Albion Vaughan Road Kleinburg, Ontario ON L0J 1C0	207.3	203
TANK TRUCK TRANSPORT INC.	11339 ALBION VAUGHAN LINE VAUGHAN ON LOJ 1C0	207.3	<u>203</u>

Site	<u>Address</u>	Distance (m)	Map Key
Best Choice Express & Delivery, Ltd	11339 Albion Vaughan Road Kleinburg ON L0J1C0	207.3	203
TransCanada Pipelines LTD	11339 Albion Vaughan Road Kleinburg, Ontario ON L0J 1C0	207.3	203
TANK TRUCK TRANSPORT INC.	11339 ALBION VAUGHAN LINE VAUGHAN ON LOJ 1C0	207.3	203
National Helicopters Inc.	11339 Albion Vaughan Road Kleinburg ON L0J 1C0	207.3	203
TANK TRUCK TRANSPORT INC.	11339 ALBION VAUGHAN LINE VAUGHAN ON LOJ 1C0	207.3	203
TransCanada Pipelines LTD	11339 Albion Vaughan Road Kleinburg, Ontario ON L0J 1C0	207.3	203
National Helicopters Inc.	11339 Albion Vaughan Road Kleinburg ON L0J 1C0	207.3	203
Best Choice Express & Delivery, Ltd	11339 Albion Vaughan Road Kleinburg ON L0J1C0	207.3	<u>203</u>
Best Choice Express & Delivery, Ltd Garage	11339 Albion Vaughan Road Kleinburg ON L0J1C0	207.3	203
TransCanada Pipelines LTD	11339 Albion Vaughan Road Kleinburg, Ontario ON L0J 1C0	207.3	203
TANK TRUCK TRANSPORT INC.	11339 ALBION VAUGHAN LINE VAUGHAN ON LOJ 1C0	207.3	203

Site	<u>Address</u>	Distance (m)	<u>Map Key</u>
National Helicopters Inc.	11339 Albion Vaughan Road Kleinburg ON L0J 1C0	207.3	203
Best Choice Express & Delivery, Ltd Garage	11339 Albion Vaughan Road Kleinburg ON L0J1C0	207.3	203
TransCanada Pipelines LTD	11339 Albion Vaughan Road Kleinburg, Ontario ON L0J 1C0	207.3	203
National Helicopters Inc.	11339 Albion Vaughan Road Kleinburg ON L0J 1C0	207.3	203

HINC - TSSA Historic Incidents

A search of the HINC database, dated 2006-June 2009* has found that there are 7 HINC site(s) within approximately 0.25 kilometers of the project property.

<u>Site</u>	Address 12393 HIGHWAY 50	Distance (m) 45.5	Map Key
	BOLTON ON	45.5	<u>26</u>
	12393 HIGHWAY 50 BOLTON ON	45.5	<u>26</u>
	12199 HIGHWAY 50 BOLTON ON	43.7	131
	12720 REGIONAL ROAD 50, BUILDING E BOLTON ON	25.5	147
	12788 REGIONAL ROAD 50 CALEDON ON	75.1	<u>167</u>
	12841 HIGHWAY 50 BOLTON ON	39.9	<u>177</u>

<u>Site</u>	<u>Address</u>	<u>Distance (m)</u>	<u>Map Key</u>	
	750 HARDWICK RD BOLTON ON L7E 5R4	181.0	195	

NPRI - National Pollutant Release Inventory

A search of the NPRI database, dated 1993-May 2017 has found that there are 15 NPRI site(s) within approximately 0.25 kilometers of the project property.

<u>Site</u>	<u>Address</u>	Distance (m)	Map Key
MARATEK ENVIRONMENTAL INC.	64 HEALY ROAD UNIT 8-10 BOLTON ON L7E5A5	249.1	<u>179</u>
MARATEK ENVIRONMENTAL INC.	64 HEALY ROAD UNIT 8-10 BOLTON ON L7E5A5	249.1	<u>179</u>
MARATEK ENVIRONMENTAL INC.	64 HEALY ROAD UNIT 6-10 BOLTON ON L7E5A5	249.1	179
MARATEK ENVIRONMENTAL INC.	64 HEALY ROAD UNIT 6-10 BOLTON ON L7E5A5	249.1	<u>179</u>
MARATEK ENVIRONMENTAL INC.	64 HEALY ROAD UNIT 6-10 BOLTON ON L7E5A5	249.1	<u>179</u>
MARATEK ENVIRONMENTAL INC.	64 HEALY ROAD UNIT 6-10 BOLTON ON L7E5A5	249.1	179
MARATEK ENVIRONMENTAL INC.	64 HEALY ROAD UNIT 6-10 BOLTON ON L7E5A5	249.1	<u>179</u>
MARATEK ENVIRONMENTAL INC.	64 HEALY ROAD UNIT 6-10 BOLTON ON L7E5A5	249.1	179

Site	<u>Address</u>	Distance (m)	Map Key
MARATEK ENVIRONMENTAL INC.	64 HEALY ROAD UNIT 6-10 BOLTON ON L7E5A5	249.1	<u>179</u>
MARATEK ENVIRONMENTAL INC.	64 HEALY ROAD UNIT 8-10 BOLTON ON L7E5A5	249.1	179
MARATEK ENVIRONMENTAL INC.	64 HEALY ROAD UNIT 8-10 BOLTON ON L7E5A5	249.1	<u>179</u>
MARATEK ENVIRONMENTAL INC.	64 HEALY ROAD UNIT 8-10 BOLTON ON L7E5A5	249.1	179
MARATEK ENVIRONMENTAL INC.	64 HEALY ROAD UNIT 8-10 BOLTON ON L7E5A5	249.1	179
MARATEK ENVIRONMENTAL INC.	64 HEALY ROAD UNIT 8-10 BOLTON ON L7E5A5	249.1	<u>179</u>
MARATEK ENVIRONMENTAL INC.	64 HEALY ROAD UNIT 8-10 BOLTON ON L7E5A5	249.1	179

PES - Pesticide Register

A search of the PES database, dated 1988-Jan 2020 has found that there are 14 PES site(s) within approximately 0.25 kilometers of the project property.

Site UNITED LUMBER HOME HARDWARE	Address 12275 HIGHWAY 50 SOUTH BOLTON ON	Distance (m) 74.6	Map Key 95
A+J MARSHALL HOLDINGS LTD. O/A CANADIAN TIRE	99 MCEWAN DR E BOLTON ON L7E2Z7	204.6	<u>97</u>
HARTWIND SALES LIMITED O/A CANADIAN TIRE #197	99 MCEWAN DR. BOLTON ON L7E2Z7	204.6	97

<u>Site</u>	<u>Address</u>	Distance (m)	Мар Кеу
HARTWIND SALES LIMITED O/A CANADIAN TIRE #197	99 MCEWAN DR. BOLTON ON L7E2Z7	204.6	97
CANADIAN TIRE STORE #197	99 MCEWAN DR E BOLTON ON L7E 2Z7	204.6	97
HOME DEPOT OF CANADA INC.	12760 HWY 50 BOLTON ON L7E4G1	247.2	164
HOME DEPOT OF CANADA INC	12760 HWY 50 BOLTON ON L7E4G1	247.2	164
HOME DEPOT OF CANADA INC	12760 HWY 50 BOLTON ON L7E 4G1	247.2	<u>164</u>
UNITED LUMBER HOME HARDWARE	12833 HWY 50 S. BOLTON ON L7E1M5	94.3	175
UNITED LUMBER HOME HARDWARE	12833 HWY 50 ST BOLTON ON L7E1M5	94.3	175
UNITED LUMBER HOME HARDWARE	12833 HWY 50 ST BOLTON ON L7E1M5	94.3	<u>175</u>
UNITED LUMBER HOME HARDWARE	12833 HWY 50 S. BOLTON ON L7E1M5	94.3	175
UNITED LUMBER HOME HARDWARE	12833 HWY 50 ST BOLTON ON L7E 1M5	94.3	<u>175</u>
2030863 ONTARIO INC.	11339 ALBION VAUGHAN RD KLEINBURG ON LOJ 1C0	207.3	203

PINC - Pipeline Incidents

A search of the PINC database, dated Feb 28, 2017 has found that there are 5 PINC site(s) within approximately 0.25 kilometers of the project property.

Site	Address 12465 HWY 50, CALEDON ON	Distance (m) 112.6	Map Key
	8865 GEORGE BOLTON PARKWAY, CALEDON ON	112.5	<u>15</u>
	12550 Regional Road 50, Bolton ON	41.7	<u>61</u>
	12550 Highway 50, Vaughan ON	41.7	<u>61</u>
	12182 HWY 50, BOLTON ON	44.2	136

PRT - Private and Retail Fuel Storage Tanks

A search of the PRT database, dated 1989-1996* has found that there are 3 PRT site(s) within approximately 0.25 kilometers of the project property.

Order No: 20200206257

Site REGIONAL MUNICIPALITY OF PEEL	Address 7 INDUSTRIAL ST BOLTON ON L7E 1K5	Distance (m) 141.7	<u>Map Key</u> <u>45</u>
CRUISE CANADA INC	12275 QUEEN ST HWY 50 BOLTON ON	74.6	<u>95</u>
MUSCILLO TRANSPORT LTD ATTN FRED FRANCESCHINIS	11339 ALBION VAUGHAN RD RR 1 KLEINBURG ON L0J 1C0	207.3	<u>203</u>

REC - Ontario Regulation 347 Waste Receivers Summary

A search of the REC database, dated 1986-2016 has found that there are 11 REC site(s) within approximately 0.25 kilometers of the project property.

<u>Site</u>	<u>Address</u>	Distance (m)	<u>Map Key</u>
MARANATHA ENVIRONMENTAL SERV. LTD.	64 HEALEY ROAD, UNIT 10 BOX 391 BOLTON ON LOP 1A0	249.1	179
MARATEK ENVIRONMENTAL INC.	64 HEALEY ROAD, UNITS 8-10 BOLTON ON L7E 5A5	249.1	<u>179</u>
MARATEK ENVIRONMENTAL INC.	64 HEALEY ROAD UNITS 7-10 BOLTON ON L7E 5A5	249.1	179
MARATEK ENVIRONMENTAL INC.	64 HEALEY ROAD UNITS 7-10 BOLTON ON L7E 5A5	249.1	179
MARATEK ENVIRONMENTAL INC.	64 HEALEY ROAD UNITS 7-10 BOLTON ON L7E 5A5	249.1	<u>179</u>
MARATEK ENVIRONMENTAL INC.	64 HEALEY ROAD UNITS 4-10 BOLTON ON L7E 5A5	249.1	179
MARATEK ENVIRONMENTAL INC.	64 HEALEY ROAD UNITS 7-10 BOLTON ON L7E 5A5	249.1	<u>179</u>
MARATEK ENVIRONMENTAL INC.	64 HEALEY ROAD UNITS 7-10 BOLTON ON L7E 5A5	249.1	<u>179</u>
MARATEK ENVIRONMENTAL INC.	64 HEALEY ROAD UNITS 7-10 BOLTON ON L7E 5A5	249.1	179
MARATEK ENVIRONMENTAL INC.	64 HEALEY ROAD UNITS 7-10 BOLTON ON L7E 5A5	249.1	<u>179</u>
MARATEK ENVIRONMENTAL INC.	64 HEALEY ROAD UNITS 7-10 BOLTON ON	249.1	179

RST - Retail Fuel Storage Tanks

A search of the RST database, dated 1999-Jul 31, 2019 has found that there are 4 RST site(s) within approximately 0.25 kilometers of the project property.

Site	<u>Address</u>	Distance (m)	<u>Map Key</u>
SHAMROCK GAS BAR	12393 HWY 50 BOLTON ON L7E 1M3	45.5	26
12 FLAGS DEVELOPMENTS LTD	12295 HWY 50 BOLTON ON L7E 1M2	55.4	89
CANADIAN TIRE GAS BAR	99 MCEWAN DR E BOLTON ON L7E 2Z7	204.6	<u>97</u>
CANADIAN TIRE GAS BAR	99 MCEWAN DR E BOLTON ON L7E2Z7	204.6	<u>97</u>

SCT - Scott's Manufacturing Directory

A search of the SCT database, dated 1992-Mar 2011* has found that there are 53 SCT site(s) within approximately 0.25 kilometers of the project property.

Site	<u>Address</u>	Distance (m)	Map Key
Saunacore Inc.	8841 George Bolton Pky Bolton ON L7E 2X8	248.8	<u>50</u>
HEADING SALES & CONSULTANTS	55 INDUSTRIAL RD BOLTON ON L7E 1K5	217.5	<u>66</u>
Tru-Spark Tooling Ltd.	55 Industrial Rd Bolton ON L7E 1K5	217.5	<u>66</u>
Peri Formwork Systems Inc.	45 Nixon Rd Bolton ON L7E 1K1	248.7	<u>74</u>
ATTOGRAM CORPORATION	12295 HIGHWAY 50 BOLTON ON L7E 1M2	55.4	<u>89</u>

Site	Address	Distance (m)	Мар Кеу
ATTOGRAM CORP.	12295 Highway 50 Bolton ON L7E 1M2	55.4	89
THE ENTERPRISE	12612 Hwy 50 S Bolton ON L7E 5T1	34.1	103
Caledon Italian Bakery	12612 Hwy 50 Unit 33 Bolton ON L7E 1T6	34.1	<u>103</u>
The Caledon Enterprise	12612 Hwy 50 S Bolton ON L7E 5T1	34.1	103
Flexopedic Mattress Inc	12612 Highway 50 Unit 30 Bolton ON L7E 1T6	34.1	<u>103</u>
Caledon Italian Bakery	12612 Highway 50 Unit 33 Bolton ON L7E 1T6	34.1	103
Metroland Printing, Publishing & Distribution Ltd The Caledon Enterprise	12612 Hwy 50 S Bolton ON L7E 5T1	34.1	103
Caledon Italian Bakery Ltd.	12612 Highway 50 Unit 33 Bolton ON L7E 1T6	34.1	<u>103</u>
The Caledon Enterprise	12612 Hwy 50 Bolton ON L7E 1T6	34.1	103
Flexopedic Mattress Inc.	12612 Hwy 50 Unit 30 Bolton ON L7E 1T6	34.1	<u>103</u>
The Caledon Enterprise	12612 Highway 50 Bolton ON L7E 1T6	34.1	103

Site	<u>Address</u>	Distance (m)	<u>Map Key</u>
Buonissimo Italian Bakery	12612 Hwy 50 Unit 33 Bolton ON L7E 1T6	34.1	<u>103</u>
Technical Mold Services Inc.	5 Loring Dr Bolton ON L7E 1Y1	198.3	104
Roopa Knitting Mills Ltd.	77 Pillsworth Road Unit-7 Bolton ON L7E 4G4	136.3	112
SUN GLO HOUSEHOLD PRODUCTS INC	21 LORING CRT UNIT 4-5 BOLTON ON L7E 1H5	230.0	124
CORRAUDIT CANADA LIMITED	10 MCEWAN DR UNIT 4 BOLTON ON L7E 1H1	142.3	135
CATHODIC TECHNOLOGY LIMITED	10 MCEWAN DR UNIT 4 BOLTON ON L7E 1H1	142.3	<u>135</u>
CORRAUDIT (CANADA) LIMITED	10 McEwan Dr Unit 4 Bolton ON L7E 1H1	142.3	135
EAZE OUT	10 McEwan Dr Unit 4C Bolton ON L7E 1H1	142.3	<u>135</u>
Golden Loaf Bakery Inc.	10 McEwan Dr Unit 5 Bolton ON L7E 1H1	142.3	135
Golden Loaf Bakery Inc.	10 McEwan Dr W Unit 5 Bolton ON L7E 1H1	142.3	135
Induclose Caps and Plugs Ltd.	55 Healey Rd Unit 4 Bolton ON L7E 5A2	129.1	<u>170</u>
Charles Printing Company Ltd.	55 Healey Rd Unit 7 Bolton ON L7E 5A2	129.1	170

<u>Site</u>	<u>Address</u>	Distance (m)	Map Key
Phelan Brothers Elect Dist	55 Healey Rd Unit 1 Bolton ON L7E 5A2	129.1	170
TANCO CHEMICALS LTD.	60 HEALEY RD UNIT 13 BOLTON ON L7E 5T4	241.6	174
TANCO CHEMICALS LTD	60 HEALEY RD UNIT 13 BOLTON ON L7E 5T4	241.6	<u>174</u>
Accurate Acrylics	60 Healey Rd Unit 10 Bolton ON L7E 5A6	241.6	174
Challenger Valve Manufacturing	60 Healey Rd Unit 4 Bolton ON L7E 5A5	241.6	<u>174</u>
Maratek Environmental Inc.	60 Healey Rd Unit 8-9 Bolton ON L7E 5A5	241.6	174
MONTERRA LUMBER MILLS LIMITED	12833 HWY 50 BOLTON ON L7E 1M5	94.3	<u>175</u>
MONTERRA LUMBER MILLS LIMITED	12833 HIGHWAY 50 BOLTON ON L7E 1M5	94.3	<u>175</u>
Monterra Lumber Mills Ltd.	12833 Hwy 50 Bolton ON L7E 1M5	94.3	<u>175</u>
Monterra Lumber Mills Ltd.	12833 Hwy 50 Bolton ON L7E 1M5	94.3	<u>175</u>
R J S METAL PRECISION INC.	64 HEALEY RD BOLTON ON L7E 5A4	249.1	179

Site	<u>Address</u>	Distance (m)	Map Key
RJS Metal Precision Inc.	64 Healey Rd Unit 2-3 Bolton ON L7E 5A4	249.1	<u>179</u>
Tanmach Ltd.	780 Hardwick Rd Bolton ON L7E 5R4	91.7	182
Syntec Process Equipment Ltd.	68 Healey Rd Unit 1 Bolton ON L7E 5A4	246.7	<u>186</u>
LEMM ENTERPRISES LTD.	68 Healey St Unit 8 Bolton ON L7E 5A4	246.7	186
LEWIS NOVELTIES & WOODWORKERS	760 HARDWICK RD BOLTON ON L7E 5R4	155.6	189
Viper Precision Inc.	760 Hardwick Rd Bolton ON L7E 5R4	155.6	<u>189</u>
Green Valley Woodworking Ltd.	73 Healey Rd Bolton ON L7E 5A8	222.9	191
Sardo Foods Inc. 4-WAY METAL FABRICATORS LTD	99 Pillsworth Rd Bolton ON L7E 4E4	248.5	198
4-Way Metal Fabricators Ltd.	BOLTON ON L7E 5A8	248.5	200
DI PARDO PACKING LTD	Bolton ON L7E 5A8	247.8	202
Di Pardo Packing Ltd.	BOLTON ON L7E 5R4 730 Hardwick Rd	247.8	_
Dir ardor doming Etd.	Bolton ON L7E 5R4	∠ ⊤1. ∪	202

Site	Address	Distance (m)	Map Key
Premium Fine Foods Inc.	730 Hardwick Rd Bolton ON L7E 5R4	247.8	202
Litho-Web Inc.	730 Hardwick Rd Bolton ON L7E 5R4	247.8	202

SPL - Ontario Spills

A search of the SPL database, dated 1988-Jun 2019 has found that there are 30 SPL site(s) within approximately 0.25 kilometers of the project property.

Site	<u>Address</u>	Distance (m)	Map Key
	intersection of Hwy 50 and George Bolton Pkwy Caledon ON	0.0	<u>2</u>
A & G The Road Cleaners Ltd.	Hwy 50 and George Bolton Parkway, Bolton Caledon ON	0.0	<u>2</u>
Enbridge Gas <unofficial></unofficial>	12465 hwy 50 Caledon ON	112.6	13
Enbridge Gas Distribution Inc.	8865 George Bolton Parkway Caledon ON L7E 2Y4	112.5	<u>15</u>
Diamond Towing, 2017369 Ontario Inc. <unofficial></unofficial>	12393 REGIONAL ROAD 50 <unofficial> Caledon ON</unofficial>	45.5	<u>26</u>
	12393 Highway 50 Caledon ON L7E 1M3	45.5	<u>26</u>
ONTARIO HYDRO	IN BOLTON ON INDUSTRIAL RD., EAST OF HWY. 50 MOTOR VEHICLE (OPERATING FLUID) CALEDON TOWN ON	0.0	<u>33</u>

<u>Site</u> PRIVATE OWNER	Address DITCH IN FRONT OF 12373 HWY 50. MOTOR VEHICLE (OPERATING FLUID) CALEDON TOWN ON	Distance (m) 76.6	<u>Map Key</u> <u>40</u>
	109 Industrial Rd Caledon ON	206.0	<u>44</u>
Top Lift Enterprises	12343 Hwy 50 Caledon ON NA	61.5	<u>58</u>
	2 INDUSTRIAL RD, CALEDON <unofficial> Caledon ON</unofficial>	135.6	<u>59</u>
	12596 Regional Road 50 Caledon ON	15.1	90
Hydro One Brampton Networks Inc.	12612 Highway 50 Bolton Caledon ON NA	34.1	103
	Southwest corner of Highway 50 and McEwan, Bolton <unofficial> Caledon ON</unofficial>	8.1	110
	86 Pillsworth Drive, Bolton <unofficial> Caledon ON</unofficial>	247.6	<u>155</u>
Krown Rust Control Centre	12760 Hwy 50 and Heeley Rd, Bolton Caledon ON	247.2	164
CONSUMERS' GAS CO. LTD., THE	HWY #50, SOUTH OF HEALEY DRIVE BOLTON NATURAL GAS PIPELINE CALEDON TOWN ON	0.0	168
	55 Healy Rd, Bolton Caledon ON	129.1	<u>170</u>
	HWY 50 and Healy Rd, Bolton BELL CANADA MANHOLE <unofficial> Caledon ON</unofficial>	51.1	178

Site	<u>Address</u>	Distance (m)	Map Key
MARATEK ENVIRONMENTAL	64 HEALY RD BOLTON, ONT CALEDON TOWN ON	249.1	179
MARATEK ENVIRONMENTAL	64 HEALY RD BOLTON, ONT CALEDON TOWN ON	249.1	179
MARATEK ENVIRONMENTAL	64 HEALEY RD, UNITS 8-10 64 HEALY RD BOLTON, ONT CALEDON TOWN ON	249.1	179
MARATEK ENVIRONMENTAL	64 HEALEY RD, BOLTON 64 HEALY RD BOLTON, ONT CALEDON TOWN ON	249.1	179
Maratek Environmental Inc.	Unit 8 - 64 Healey Rd Bolton Caledon ON	249.1	179
TRANSPORT TRUCK	780 HARDWICK ROAD BOLTON MOTOR VEHICLE (OPERATING FLUID) CALEDON TOWN ON	91.7	182
Potatoland Co.	780 Hardwick Rd Caledon ON L7E 5R4	116.8	183
	Hwy 50 and Mayfield Rd , north west corner Caledon ON	14.0	190
	99 Pillsworth Road Caledon ON	246.0	198
ONTARIO HYDRO	EAST OF LOT 5 CONC 3 OF ALBION NORTH OF MAYFIELD RD. TRANSFORMER CALEDON TOWN ON	8.6	199
The Regional Municipality of Peel	Mayfield Rd and Hwy 50, SEcorner Caledon ON	8.6	199

WDS - Waste Disposal Sites - MOE CA Inventory

A search of the WDS database, dated Oct 2011-Jan 31, 2020 has found that there are 16 WDS site(s) within approximately 0.25 kilometers of the project property.

Site The Regional Municipality of Peel	Address 109 Industrial Rd Caledon ON L6S 6G3	Distance (m) 206.0	Map Key 44
Maratek Environmental Inc.	60 Healey Rd Caledon ON L7E 5A5	241.6	<u>174</u>
Maratek Environmental Inc.	64 Healey Rd Caledon ON L7E 5A5	249.1	<u>179</u>
Maratek Environmental Inc.	64 Healey Rd Caledon ON L7E 5A5	249.1	<u>179</u>
Maratek Environmental Inc.	64 Healey Rd Bolton ON L7E 5A5	249.1	179
Maratek Environmental Inc.	64 Healey Rd Caledon ON L7E 5A5	249.1	179
Maratek Environmental Inc.	64 Healey Rd Bolton Caledon ON L7E 5A5	249.1	179
Maratek Environmental Inc.	64 Healey Rd Bolton Caledon ON L7E 5A5	249.1	179
Maratek Environmental Inc.	64 Healy Road, Unit 4-10 Caledon ON L7E 5T3	249.1	<u>179</u>
Maratek Environmental Inc.	64 Healey Rd Bolton Caledon ON L7E 5A5	249.1	179
Maratek Environmental Inc.	64 Healey Rd Caledon ON L7E 5A5	249.1	179

<u>Site</u>	<u>Address</u>	Distance (m)	Map Key
Maratek Environmental Inc.	64 Healey Rd Bolton Caledon ON L7E 5A5	249.1	179
Maratek Environmental Inc.	64 Healy Road, Unit 4-10 Caledon ON L7E 5T3	249.1	179
Maratek Environmental Inc.	64 Healey Rd Caledon ON L7E 5A5	249.1	<u>179</u>
Maratek Environmental Inc.	64 Healey Rd Bolton Caledon ON L7E 5A5	249.1	179
Maratek Environmental Inc.	64 Healey Rd Caledon ON L7E 5A5	249.1	<u>179</u>

WWIS - Water Well Information System

A search of the WWIS database, dated Feb 28, 2019 has found that there are 93 WWIS site(s) within approximately 0.25 kilometers of the project property.

Site	<u>Address</u>	Distance (m)	Map Key
	BOLTON ON	10.8	
	Well ID: 7048899		
	lot 3 con 6 BOLTON ON	29.5	<u>3</u>
	Well ID: 7143512		
	lot 3 con 7 ON	16.5	<u>5</u>
	Well ID: 4900364		
	lot 3 con 6 BOLTON ON	21.6	<u>6</u>
	Well ID: 7143511		

Site	Address	Distance (m)	<u>Map Key</u>
	BOLTON ON	55.1	<u>7</u>
	Well ID: 7230416		
	lot 3 con 7 ON	65.8	<u>9</u>
	Well ID: 4900366		
	BOLTON ON	38.5	<u>10</u>
	Well ID: 7230415		
	BOLTON ON	67.5	<u>11</u>
	Well ID: 7230417		
	BOLTON ON	0.0	12
	Well ID: 7051218		
	BOLTON ON Well ID: 7172123	98.8	<u>14</u>
	ON	120.9	20
	Well ID: 7316556		
	lot 3 con 7 ON	104.3	<u>21</u>
	Well ID: 4900367		
	BOLTON ON	57.2	22

45.5

23.7

59.7

24

27

28

Order No: 20200206257

ON

Well ID: 7172124

Well ID: 4903187

Well ID: 7168757

lot 3 con 7

lot 3 con 7

ON

ON

Site	Address Well ID: 4904191	Distance (m)	Map Key
	lot 4 con 7 ON	87.9	29
	Well ID: 4903715		
	lot 2 con 7 BOLTON ON	63.8	<u>32</u>
	Well ID: 4909892		
	lot 3 con 7 ON	77.0	<u>34</u>
	Well ID: 4905188		
	lot 3 con 7 ON	112.3	35
	Well ID: 4903666		
	lot 3 con 6 ON	125.7	<u>36</u>
	Well ID: 4900316		
	lot 2 con 7 ON	49.1	37
	Well ID: 4900363		
	BOLTON ON	68.5	42
	Well ID: 7196143		
	BOLTON ON	110.8	<u>46</u>
	Well ID: 7196141		
	BOLTON ON	55.2	47
	Well ID: 7196144		
	Caledon ON	18.1	<u>49</u>
	Well ID: 7196588		
	lot 3 con 7 ON	93.1	<u>51</u>
	W-# ID: 4004405		

Well ID: 4904495

Site	Address	Distance (m)	Map Key
	Caledon ON	91.0	<u>52</u>
	Well ID: 7196590		
	lot 3 con 7 ON	14.2	<u>53</u>
	Well ID: 4900365		
	lot 3 con 6 ON	50.6	<u>55</u>
	Well ID: 4905282		
	Caledon ON	132.8	<u>57</u>
	Well ID: 7196589		
	BOLTON ON	109.8	<u>60</u>
	Well ID: 7196142		
	lot 2 con 7 BOLTON ON	212.8	<u>62</u>
	Well ID: 7229211		
	ON	211.4	64
	Well ID: 7205569		
	BOLTON ON	225.6	<u>65</u>
	Well ID: 7219133		
	BOLTON ON	63.8	73
	Well ID: 7263877		
	ON	117.5	<u>75</u>
	Well ID: 7212225		
	lot 3 con 7 ON	212.5	<u>77</u>

<u>78</u>

Order No: 20200206257

116.5

ON

Well ID: 4904095

lot 3 con 6

Site	Address Well ID: 4903682	Distance (m)	Map Key
	lot 2 con 7 ON	29.1	80
	Well ID: 4900361		
	lot 3 con 7 ON	40.7	<u>82</u>
	Well ID: 4904849		
	BOLTON ON	184.1	<u>83</u>
	Well ID: 7263862		
	lot 3 con 7 BOLTON ON	58.8	86
	Well ID: 7263863		
	lot 3 con 6 ON	139.8	<u>87</u>
	Well ID: 4908578		
	BOLTON ON	174.1	91
	Well ID: 7263876		
	BOLTON ON	126.5	93
	Well ID: 7263868		
	lot 2 con 6 ON	17.1	<u>100</u>
	Well ID: 4905070		
	lot 2 con 7 ON	225.9	101
	Well ID: 4903711		
	lot 2 con 7 BOLTON ON	250.2	<u>102</u>
	Well ID: 7235624		
	lot 2 con 7 BOLTON ON	223.5	105
	W-II ID: 7005000		

Well ID: 7235626

0	:	4	_
0		τ	е

Address lot 2 con 7 BOLTON ON Well ID: 7177345	<u>Distance (m)</u> 213.6	<u>Map Key</u> <u>106</u>
lot 4 con 6 ON Well ID: 4900317	13.6	108
lot 4 con 7 ON <i>Well ID:</i> 4900368	32.3	<u>109</u>
lot 2 con 7 ON <i>Well ID:</i> 4904182	10.1	116
lot 2 con 7 ON <i>Well ID:</i> 4904179	155.2	117
lot 2 con 7 ON <i>Well ID:</i> 4904931	132.5	118
lot 2 con 7 BOLTON ON Well ID: 7236035	103.0	119
lot 4 con 7 ON <i>Well ID:</i> 4900370	140.9	120
lot 2 con 7 ON <i>Well ID:</i> 4900362	16.3	122
lot 1 con 7 ON <i>Well ID</i> : 4903812	8.2	126
lot 1 con 7 KLEINBURG ON Well ID: 7302031	30.4	<u>127</u>
lot 1 con 6 ON	74.7	130

<u>Site</u>	Address Well ID: 4903570	Distance (m)	Map Key
	BOLTON ON Well ID: 7231571	17.2	132
	lot 29 con 11 ON	240.5	133
	Well ID: 6907218		
	lot 4 con 6 BOLTON ON	48.6	<u>134</u>
	Well ID: 7206967		
	BOLTON ON	57.6	138
	Well ID: 7231573		
	BOLTON ON	17.3	<u>139</u>
	Well ID: 7231572		
	lot 1 con 7 ON	33.2	141
	Well ID: 4904567		
	BOLTON ON	201.4	142
	Well ID: 7212297		
	lot 1 con 6 ON	25.5	143
	Well ID: 4903571		
	lot 4 con 7 ON	141.8	144
	Well ID: 4900369		
	lot 1 con 7 ON	67.0	<u>152</u>
	Well ID: 4903208		
	lot 8 con 4 MILTON ON	0.6	154
	W-# ID: 0040000		

Well ID: 2810223

Site	Address	Distance (m)	<u> Иар Кеу</u>
	lot 1 con 7 ON	31.2	<u>156</u>
	Well ID: 4903257		
	lot 4 con 6 BOLTON ON	24.2	158
	Well ID: 4909587		
	lot 1 con 7 ON	43.3	<u>160</u>
	Well ID: 7310360		
	lot 1 con 7 ON	59.2	161
	Well ID: 4903323		
	lot 4 con 6 CALEDON ON	158.2	162
	Well ID: 4909668		
	lot 1 con 6 Caledon ON	206.0	<u>165</u>
	Well ID: 7245314		
	lot 1 con 6 Caledon ON	208.5	<u>171</u>
	Well ID: 7245316		
	KLEINBURG ON	211.1	<u>184</u>
	Well ID: 7132481		
		142.3	188
	BOLTON ON		<u></u>
	Well ID: 7212298		
	BOLTON ON	27.7	192
	Well ID: 7212293		
	lot 2 con 7 BOLTON ON	119.0	<u>193</u>

ON

Well ID: 7288339

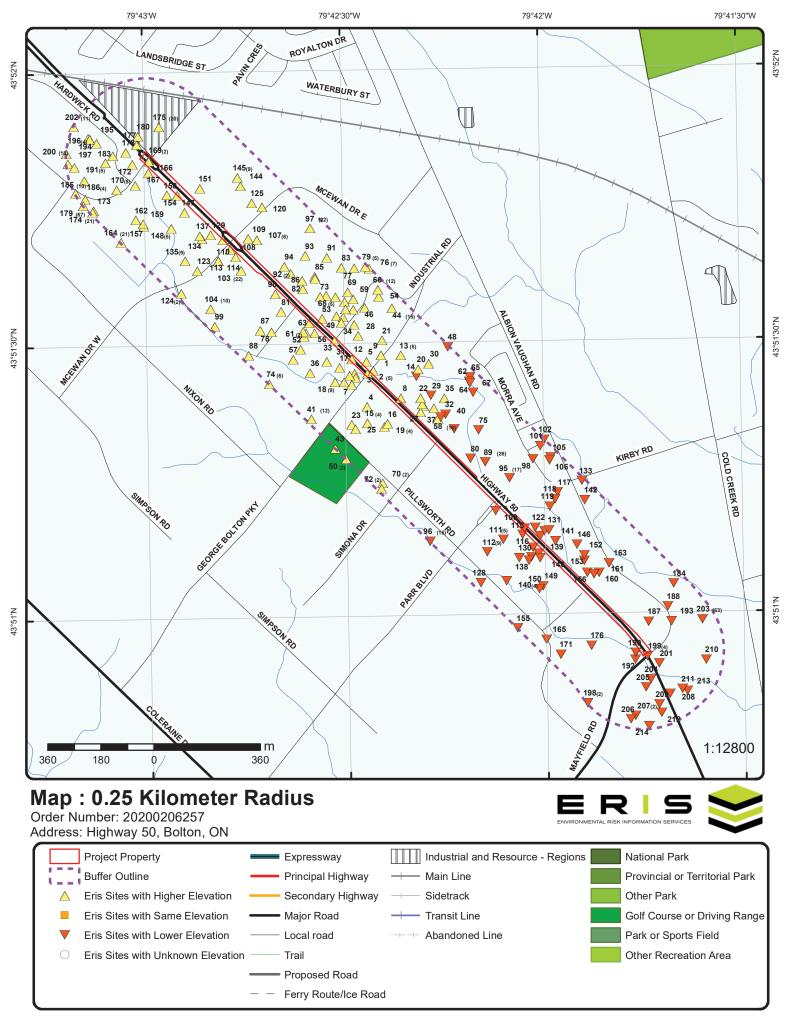
lot 29 con 11

52.4

201

<u>Site</u>	Address Well ID: 6907219	Distance (m)	Map Key
	BOLTON ON Well ID: 7212292	83.8	204
	TOMORE ON Well ID: 7162056	218.4	206
	BRAMPTON ON Well ID: 7104307	204.1	207
	BRAMPTON ON Well ID: 7113171	204.1	207
	TOMORE ON Well ID: 7162057	172.7	209
	lot 29 con 11 ON <i>Well ID:</i> 6917561	169.3	211
	TOMORE ON Well ID: 7162058	202.7	212
	lot 28 con 11 ON	186.3	213

Well ID: 6916207





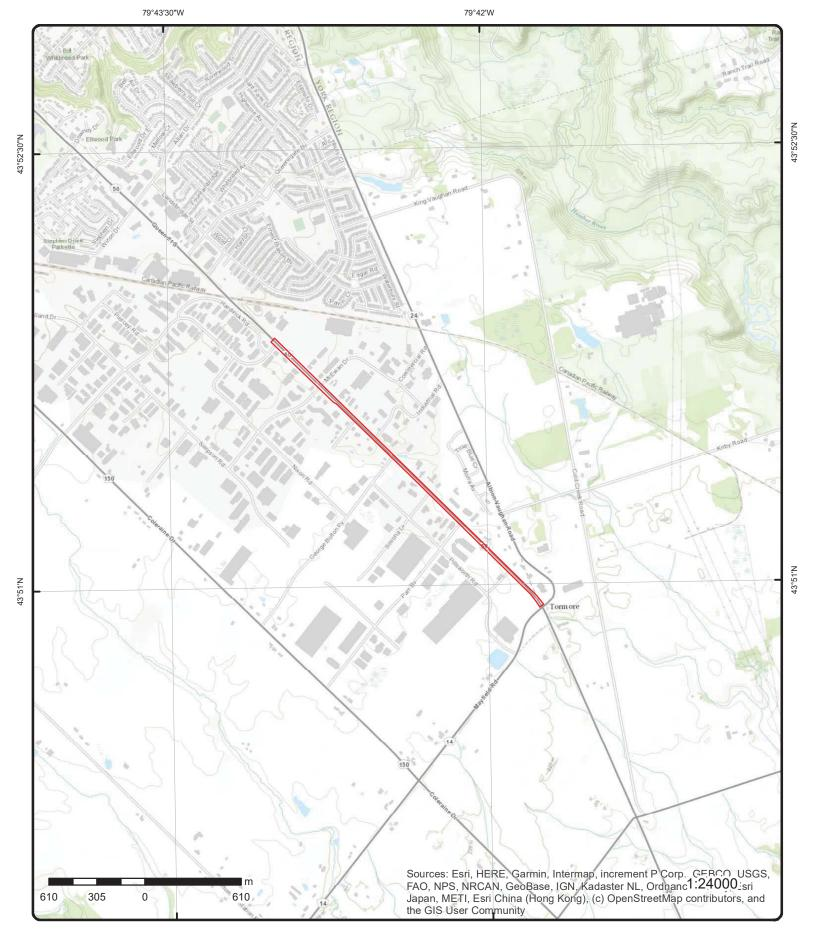
Aerial Year: 2018

Address: Highway 50, Bolton, ON

Source: ESRI World Imagery

Order Number: 20200206257





Topographic Map

Address: Highway 50, ON Source: ESRI World Topographic Map

Order Number: 20200206257



Detail Report

Map Key	Numbe Record			iff Site		DB
<u>2</u>	1 of 5	NW/0.0	235.4 / (Pky & Hwy 50 NW corner	GEN
Generator I	Vo:	ON5963825		PO Box No:		
Status:				Country:		
Approval Y		07,08		Choice of Contac	et:	
Contam. Fa	•			Co Admin:		
MHSW Faci	iity:	811119		Phone No Admir	:	
SIC Descrip	tion:		otive Mechanical	and Electrical Repair and M	aintenance	
Detail(s)						
Waste Class		252				
Waste Class	s Desc:	WASTE OILS	& LUBRICANTS	.		
<u>2</u>	2 of 5	NW/0.0	235.4/	0.45 intersection of Caledon ON	Hwy 50 and George Bolton Pkwy	SPL
Ref No:		2107-8M7DUF		Discharger Repo	rt:	
Site No:				Material Group:		
Incident Dt:		9/30/2011		Health/Env Cons	eq:	
Year: Incident Ca		Other Transport Accide	nt	Client Type: Sector Type:	Transport Truck	
Incident Ev		Other Transport Acoide	111	Agency Involved		
Contaminal		13		Nearest Waterco		
Contaminal	nt Name:	DIESEL FUEL		Site Address:	intersection of Hwy 50 and George Pkwy	Bolton
Contamina				Site District Office		
Contam Lin Contaminal 1:	•			Site Postal Code Site Region:	:	
Environme	nt Impact:	Confirmed		Site Municipality	: Caledon	
Nature of In	npact:	Surface Water Pollution	1	Site Lot:		
Receiving I				Site Conc:		
Receiving E MOE Respo		Planned Field Respons	0	Northing: Easting:		
Dt MOE Arv		Flatilieu Fleiu Respons	е	Site Geo Ref Aco	eu.	
MOE Repor		9/30/2011		Site Map Datum:		
Dt Docume	nt Closed:			SAC Action Clas		
Incident Reason:		Other - Reason not other		Source Type:		
Site Name: Site County/District:		intersection o	f Hwy 50 and Ge	orge Bolton Pkwy <unoffi< td=""><td>JIAL></td><td></td></unoffi<>	JIAL>	
Site Geo Re						
Incident Sur		Topac Expres	ss: mva, 80L dies	el to hwy, cb, cleaned		
Contaminan	it Qty:	80 L		·		
2	3 of 5	NW/0.0	235.4 / (0.45 Rafat General (Contractor Inc	
=	0 01 0	1117,0.0	200.47		Pkv & Hwv 50 NW corner	GEN

George Bolton Pky & Hwy 50 NW corner Bolton ON

Order No: 20200206257

Number of Direction/ Elev/Diff Site DB Map Key Records Distance (m) (m)

ON5963825 PO Box No:

Generator No: Status: Country:

Approval Years: 2009 Choice of Contact: Contam. Facility: Co Admin: MHSW Facility: Phone No Admin:

811119 SIC Code:

SIC Description: Other Automotive Mechanical and Electrical Repair and Maintenance

Detail(s)

Waste Class: 252

WASTE OILS & LUBRICANTS Waste Class Desc:

4 of 5 NW/0.0 235.4 / 0.45 Rafat General Contractor Inc. 2 **GEN**

George Bolton Pky & Hwy 50 NW corner

Bolton ON

Generator No: ON5963825 PO Box No: Status: Country:

Choice of Contact: Approval Years: 2010 Contam. Facility: Co Admin: MHSW Facility: Phone No Admin:

SIC Code: 811119

Other Automotive Mechanical and Electrical Repair and Maintenance SIC Description:

Detail(s)

Waste Class:

Waste Class Desc: WASTE OILS & LUBRICANTS

2 A & G The Road Cleaners Ltd. 5 of 5 NW/0.0 235.4 / 0.45 SPL

Hwy 50 and George Bolton Parkway, Bolton

Order No: 20200206257

Caledon ON

0444-B4DVFL Ref No: Discharger Report: Material Group: Site No: NA

Incident Dt: 2018/09/07 Health/Env Conseq: 2 - Minor Environment

Client Type: Corporation Year: Incident Cause: Sector Type: Unknown / N/A

Leak/Break Agency Involved: Incident Event:

Contaminant Code: Nearest Watercourse:

Contaminant Name: HYDRAULIC OIL Site Address: Hwy 50 and George Bolton Parkway, Bolton Site District Office: Halton-Peel

Contaminant Limit 1: Contam Limit Freq 1: any Site Postal Code:

Contaminant UN No Site Region: Central n/a

1: **Environment Impact:** Site Municipality: Caledon

Nature of Impact: Site Lot:

Receiving Medium: Site Conc: Receiving Env: Northing: 4856833.96 Land MOE Response: 603868.12 No Easting:

Dt MOE Arvl on Scn: Site Geo Ref Accu:

MOE Reported Dt: 2018/09/07 Site Map Datum: **Dt Document Closed:** SAC Action Class: Primary Assessment of Spills

Incident Reason: **Equipment Failure** Motor Vehicle Source Type:

Site Name: Intersection<UNOFFICIAL> Site County/District: Regional Municipality of Peel

Site Geo Ref Meth: A&G Rd Cleaners: 100 L hyd oil to road, cleaning Incident Summary:

100 L

Contaminant Qty:

1 of 1 NW/0.0 239.0 / 4.12 BOLTON ON WWIS

Well ID: 7051218

Construction Date: Primary Water Use: Sec. Water Use:

Final Well Status: Abandoned-Other

Water Type: Casing Material:

Audit No: Z63615 **Tag:** A054666

Construction
Method:
Elevation (m):
Elevation Reliability:
Depth to Bedrock:
Well Depth:
Overburden/Bedrock

Overburden/Bedrock: Pump Rate: Static Water Level: Flowing (Y/N): Flow Rate: Clear/Cloudy: Data Entry Status:

Data Src:

Date Received: 10/22/2007 Selected Flag: Yes Abandonment Rec:

Abandonment Rec:

Contractor: 7241 Form Version: 4

Owner:

Street Name: 12476 REGIONAL RD 50

CALEDON TOWN (BOLTON)

Order No: 20200206257

County: PEEL

Municipality: Site Info: Lot: Concession:

Concession: Concession Name: Easting NAD83: Northing NAD83: Zone: UTM Reliability:

Bore Hole Information

Bore Hole ID: 23051218

DP2BR: Spatial Status: Code OB: Code OB Desc: Open Hole: Cluster Kind:

Date Completed: 8/31/2007

Remarks: Elevrc Desc:

Location Source Date:

Improvement Location Source: Improvement Location Method: Source Revision Comment: Supplier Comment: Elevation: 237.679626 Elevrc:

Elevrc:

Zone: 17
East83: 603826
North83: 4856896
Org CS: UTM83
UTMRC: 3

UTMRC Desc: margin of error : 10 - 30 m

Location Method: wwr

Overburden and Bedrock

Materials Interval

Formation ID: 1000006226

Layer: 1

Color: General Color: Mat1:

Most Common Material:

Mat2: Other Materials:

Mat3:

Other Materials:

Formation Top Depth: 0

Formation End Depth:

Formation End Depth UOM: m

Annular Space/Abandonment

Sealing Record

Plug ID: 1000006228

Layer: Plug From: 0 Plug To: 0.61 Plug Depth UOM: m

Annular Space/Abandonment

Sealing Record

1000006229 Plug ID:

Layer: 0.61 Plug From: Plug To: 14.33 Plug Depth UOM:

Pipe Information

Pipe ID: 1000006224

Casing No:

Comment: Alt Name:

Construction Record - Screen

1000006232 Screen ID:

Layer: Slot:

Screen Top Depth: Screen End Depth: Screen Material: Screen Depth UOM: Screen Diameter UOM: Screen Diameter:

Results of Well Yield Testing

Pump Test ID: 1000006225

Pump Set At: Static Level:

Final Level After Pumping: Recommended Pump Depth:

Pumping Rate: Flowing Rate:

Recommended Pump Rate:

Levels UOM: m LPM Rate UOM: Water State After Test Code: 0

Water State After Test: 0 Pumping Test Method: **Pumping Duration HR:**

Pumping Duration MIN: Flowing:

> 33 1 of 1 NW/0.0 239.8 / 4.94 ONTARIO HYDRO

IN BOLTON ON INDUSTRIAL RD., EAST OF HWY. 50 MOTOR VEHICLE (OPERATING FLUID)

CALEDON TOWN ON

Discharger Report:

Ref No:

131599 Site No: Material Group: **SPL**

Elev/Diff DB Map Key Number of Direction/ Site Records Distance (m) (m)

Incident Dt: 9/9/1996 Health/Env Conseq:

Year: Client Type:

PIPE/HOSE LEAK Sector Type: Incident Cause: Agency Involved: Incident Event: Contaminant Code: Nearest Watercourse: Contaminant Name: Site Address: Contaminant Limit 1: Site District Office: Contam Limit Freq 1: Site Postal Code:

Contaminant UN No Site Region:

1: NOT ANTICIPATED **Environment Impact:**

Nature of Impact: Site Lot: Receiving Medium: LAND Site Conc: Receiving Env: Northing:

MOE Response: Easting: Dt MOE Arvl on Scn: Site Geo Ref Accu: 9/9/1996 Site Map Datum: MOE Reported Dt: **Dt Document Closed:** SAC Action Class:

Incident Reason: **EQUIPMENT FAILURE** Source Type: Site Name:

Site Geo Ref Meth: ONTARIO HYDRO-15 L HYDRO-LIC OIL TO ASPHALT FROM TRUCK SYSTEM Incident Summary:

66 1 of 12 N/217.5 239.9 / 4.95 **HEADING SALES & CONSULTANTS**

> 55 INDUSTRIAL RD **BOLTON ON L7E 1K5**

Site Municipality:

21401

SCT

Order No: 20200206257

1970 Established: Plant Size (ft2): 0 Employment: 16

--Details--

Site County/District:

Contaminant Qty:

Description: CUTTING TOOLS, MACHINE TOOL ACCESSORIES, AND MACHINISTS' PRECISION MEASURING DEVICES

SIC/NAICS Code: 3545

Description: SPECIAL DIES AND TOOLS, DIE SETS, JIGS AND FIXTURES, AND INDUSTRIAL MOLDS

SIC/NAICS Code: 3544

66 2 of 12 N/217.5 239.9 / 4.95 HEADING SALES AND CONSULTANTS LTD. **GEN**

INDUSTRIAL RD. P.O.BOX 382 **BOLTON ON LOP 1A0**

Generator No: ON0733900 PO Box No:

Status: Country: Approval Years: 86,87,88,89,90 Choice of Contact: Contam. Facility: Co Admin: MHSW Facility: Phone No Admin:

SIC Code: 3053 INDUSTRIAL FASTENER SIC Description:

Detail(s)

Waste Class: 213

PETROLEUM DISTILLATES Waste Class Desc:

66 3 of 12 N/217.5239.9 / 4.95 HEADING SALES AND CONSULTANTS LTD **GEN** INDUSTRIAL ROAD, 200 YARDS FROM HWY 50

Number of Direction/ Elev/Diff Site DB Map Key Records Distance (m) (m) **BOLTON ON LOP 1A0** PO Box No:

Country:

Co Admin:

Choice of Contact:

Phone No Admin:

Generator No: ON0733900 Status: Approval Years: 92,93,97,98

Contam. Facility: MHSW Facility:

SIC Code: 3053

SIC Description: INDUSTRIAL FASTENER

Detail(s)

Waste Class: 213

PETROLEUM DISTILLATES Waste Class Desc:

66 4 of 12 N/217.5 239.9 / 4.95 **HEADING SALES AND CONSULTANTS LTD.20-GEN**

INDUSTRIAL RD. P.O.BOX 382 **BOLTON ON LOP 1A0**

Generator No: ON0733900 Status: 94,95,96 Approval Years:

Contam. Facility: MHSW Facility:

SIC Code: 3053

INDUSTRIAL FASTENER SIC Description:

Detail(s)

Waste Class:

Waste Class Desc: PETROLEUM DISTILLATES

66 5 of 12 N/217.5 239.9 / 4.95 HEADING SALES AND CONSULTANTS LIMITED **GEN** INDUSTRIAL ROAD 200 YARDS FROM HWY 50

Order No: 20200206257

BOLTON ON LOP 1A0

Phone No Admin:

PO Box No:

Choice of Contact:

Phone No Admin:

Country:

Co Admin:

ON0733900 Generator No: PO Box No: Country: Status: Choice of Contact: Approval Years: 99,00,01 Co Admin:

Contam. Facility:

MHSW Facility:

3053 SIC Code:

INDUSTRIAL FASTENER SIC Description:

Detail(s)

Waste Class: 213

Waste Class Desc: PETROLEUM DISTILLATES

66 6 of 12 N/217.5 239.9 / 4.95 **ALFA CONSULTANTS GEN**

INDUSTRIAL RD. C/O P.O. BOX 382

BOLTON ON LOP 1A0

Generator No: ON0733901 PO Box No: Status: Country: Approval Years: 88,89 Choice of Contact: Contam. Facility: Co Admin: MHSW Facility: Phone No Admin:

SIC Code: 0000

Мар Кеу	o Key Number of Records		Direction/ Distance (m	Elev/Diff) (m)	Site	DB
SIC Descript	tion:		*** NOT DEFINE	D ***		
<u>66</u>	7 of 12		N/217.5	239.9 / 4.95	ALFA CONSULTANTS 622180 ONTARIO LTD. 55 INDUSTRIAL ROAD BOLTON ON L7E 1K5	GEN
Generator No: Status: Approval Years: Contam. Facility: MHSW Facility: SIC Code: SIC Description:		ON0733 90 3999	0THER MANU. F	PROD.	PO Box No: Country: Choice of Contact: Co Admin: Phone No Admin:	
<u>Detail(s)</u>						
Waste Class Waste Class			213 PETROLEUM DI	STILLATES		
<u>66</u>	8 of 12		N/217.5	239.9 / 4.95	ALFA (OUT OF BUS) 02-448 622180 ONTARIO LTD. 55 INDUSTRIAL ROAD BOLTON ON L7E 1K5	GEN
Generator N Status:	lo:	ON0733901 92,93,94,95,96,97,98			PO Box No: Country:	
Approval Ye					Choice of Contact: Co Admin:	
Contam. Fac		2000			Phone No Admin:	
SIC Code: SIC Description:		3999 OTHER MANU. PROD.				
Detail(s)						
Waste Class. Waste Class			213 PETROLEUM DI	STILLATES		
<u>66</u>	9 of 12		N/217.5	239.9 / 4.95	Tru-Spark Tooling Ltd. 55 Industrial Rd Bolton ON LTE 1K5	SCT
Established: Plant Size (ft Employment	t²):		01-AUG-90			
Details Description: SIC/NAICS C			Cutlery and Hand 332210	l Tool Manufacturing		
Description: SIC/NAICS C			Cutlery and Hand 332210	l Tool Manufacturing	ı	
Description: SIC/NAICS C			Other Metalworki 333519	ng Machinery Manu	facturing	
<u>66</u>	10 of 12		N/217.5	239.9 / 4.95	Heading Sales and Consultants Limited 55 Industrial Road Bolton ON L7E1K5	GEN
Generator No:		ON4882	2883		PO Box No:	

Order No: 20200206257

., .,	mber of cords	Direction/ Distance (m)	Elev/Diff (m)	Site		DB
Status: Approval Years: Contam. Facility: MHSW Facility: SIC Code: SIC Description:	2016 No No 332710	MACHINE SHOPS		Country: Choice of Contact: Co Admin: Phone No Admin:	Canada CO_OFFICIAL SIMON WRIGHT 9058570822 Ext.227	
Detail(s) Waste Class: Waste Class Desc.	:	253 EMULSIFIED OILS				
<u>66</u> 11	of 12	N/217.5	239.9 / 4.95	Heading Sales and Co 55 Industrial Road Bolton ON L7E1K5	onsultants Limited	GEN
Generator No: Status: Approval Years: Contam. Facility: MHSW Facility: SIC Code: SIC Description:	ON4882 2015 No No 332710	883 MACHINE SHOPS		PO Box No: Country: Choice of Contact: Co Admin: Phone No Admin:	Canada CO_OFFICIAL SIMON WRIGHT 9058570822 Ext.227	
<u>Detail(s)</u>						
Waste Class: Waste Class Desc.	:	253 EMULSIFIED OILS				
<u>66</u> 12	of 12	N/217.5	239.9 / 4.95	Heading Sales and Co 55 Industrial Road Bolton ON L7E1K5	onsultants Limited	GEN
Generator No: Status: Approval Years: Contam. Facility: MHSW Facility: SIC Code: SIC Description:	ON4882 Register As of De	red		PO Box No: Country: Choice of Contact: Co Admin: Phone No Admin:	Canada	
<u>Detail(s)</u>						
Waste Class: Waste Class Desc.	:	253 L Emulsified oils				
<u>115</u> 1 o	f 1	SE/0.0	229.9 / -5.05	ON		BORE
Borehole ID: OGF ID: Status: Type: Use: Completion Date: Static Water Leve Primary Water Use: Sec. Water Use:	l: e:	n		Inclin FLG: SP Status: Surv Elev: Piezometer: Primary Name: Municipality: Lot: Township: Latitude DD:	No Initial Entry No No OGS-OLW-62-709	
Total Depth m: Depth Ref: Depth Elev:	1.8 Ground	Surface		Longitude DD: UTM Zone: Easting:	-79.700901 17 604412	

Order No: 20200206257

Accuracy:

Not Applicable

Drill Method: Northing: 4856323

Orig Ground Elev m: 230 Location Accuracy:

Elev Reliabil Note:
DEM Ground Elev m: 231

Concession: Location D: Survey D: Comments:

Borehole Geology Stratum

Geology Stratum ID:218340116Mat Consistency:Top Depth:0Material Moisture:Bottom Depth:1.8Material Texture:

Material Color:

Material 1:

Till

Geologic Formation:

Meterial 2:

Silt

Geologic Group:

Meterial 3:

Clay

Geologic Baried:

Material 3:ClayGeologic Period:Material 4:Depositional Gen:Gsc Material Description:diamicton: cl to cl/si matrix

Stratum Description: Di si cl **Note: Many records provided by the department have a truncated [Stratum Description] field.

Source

 Source Type:
 Data Survey
 Source Appl:
 Spatial/Tabular

 Source Oria:
 Ontario Geological Survey
 Source Iden:
 6

Source Orig:Ontario Geological SurveySource Iden:6Source Date:Varies to 2004Scale or Res:1:50,000Confidence:HHorizontal:NAD83

Observatio: Verticalda: Mean Average Sea Level

Source Name: Ontario Geological Survey Fieldwork Mapping Source Details: YPDT Master Database A: -1076889136

Confiden 1: Location taken from OGS 1:50,000 maps by CAMC staff or consultants.

Source List

Source Identifier: 6 Horizontal Datum: NAD83

Source Type:Data SurveyVertical Datum:Mean Average Sea LevelSource Date:Varies to 2004Projection Name:Universal Transvers Mercator

Scale or Resolution: 1:50,000

Source Name: Ontario Geological Survey Fieldwork Mapping

Source Originators: Ontario Geological Survey

168 1 of 2 NW/0.0 247.5 / 12.57 CONSUMERS' GAS CO. LTD., THE

HWY #50, SOUTH OF HEALEY DRIVE BOLTON

Order No: 20200206257

NATURAL GAS PIPELINE CALEDON TOWN ON

Ref No: 92097 Discharger Report:

Site No:Material Group:Incident Dt:10/7/1993Health/Env Conseq:

Year:
Incident Cause: PIPE/HOSE LEAK Sector Type:
Incident Event: Agency Involved:
Contaminant Code: Nearest Watercourse:
Contaminant Name: Site Address:

Contaminant Limit 1: Site District Office:
Contam Limit Freq 1: Site Postal Code:
Contaminant UN No Site Region:

Environment Impact: POSSIBLE Site Municipality: 21401

Nature of Impact:Air PollutionSite Lot:Receiving Medium:AIRSite Conc:

Direction/ Elev/Diff Site DB Map Key Number of Records Distance (m) (m)

Receiving Env:

Northing: MOE Response: Easting: FD, PD.

Dt MOE Arvl on Scn: MOE Reported Dt:

10/7/1993

Dt Document Closed:

ERROR Incident Reason:

Site Name:

Site County/District: Site Geo Ref Meth: Incident Summary:

Contaminant Qty:

Site Geo Ref Accu:

Site Map Datum: SAC Action Class: Source Type:

CONSUMERS GAS - ONGOING NATURAL GAS LEAK, GAS MAINDAMAGED BY CP CONTRACTOR.

2 of 2 168

NW/0.0

247.5 / 12.57

Healey Rd & Highway 50

Bolton ON

EHS

CA

ECA

Order No: 20200206257

20061004024 Order No: Status: С

Report Type: **Custom Report** 10/10/2006 Report Date: 10/4/2006 Date Received:

Previous Site Name: Lot/Building Size: Additional Info Ordered: Nearest Intersection: Municipality:

Client Prov/State: ON Search Radius (km): 0.25 -79.716802 X:

43.863589 **Y**:

169 1 of 2

NW/0.0

247.8 / 12.85

Penretail Management Limited

Intersection of Highway 50 and Healy Road

Caledon ON

Certificate #: 2353-79JKFW 2007 Application Year: 12/3/2007 Issue Date:

Approval Type:

Status:

Application Type: Client Name: Client Address: Client City: Client Postal Code: Project Description:

Contaminants: **Emission Control:**

169

Municipal and Private Sewage Works

Approved

2 of 2 NW/0.0 247.8 / 12.85

Penretail Management Limited

Intersection of Highway 50 and Healy Road

Halton-Peel

-79.7249

43.8613

Caledon ON M5J 2H7

2353-79JKFW Approval No:

2007-12-03 Approval Date: Status: Approved **ECA** Record Type:

Link Source: IDS SWP Area Name: Toronto Approval Type:

MOE District: City: Longitude:

Latitude: Geometry X: Geometry Y:

ECA-MUNICIPAL AND PRIVATE SEWAGE WORKS MUNICIPAL AND PRIVATE SEWAGE WORKS Intersection of Highway 50 and Healy Road

Full Address: Full PDF Link:

https://www.accessenvironment.ene.gov.on.ca/instruments/1650-79EQQU-14.pdf

erisinfo.com | Environmental Risk Information Services

Project Type:

Address:

NNW/10.8 235.2 / 0.31 1 1 of 1 **WWIS BOLTON ON**

Well ID: 7048899

Construction Date: Data Src: Primary Water Use:

Sec. Water Use: Final Well Status: **Observation Wells**

Water Type: Casing Material:

Audit No: Z72462 A054666 Tag:

Construction Method: Elevation (m): Elevation Reliability: Depth to Bedrock: Well Depth:

Overburden/Bedrock: Pump Rate: Static Water Level: Flowing (Y/N): Flow Rate: Clear/Cloudy:

Data Entry Status:

Date Received: 9/10/2007 Selected Flag: Yes Abandonment Rec: 6607 Contractor:

Form Version: 3

Owner:

12476 REGIONAL ROAD 50 Street Name:

County: CALEDON TOWN (BOLTON)

Municipality: Site Info:

Lot: Concession: Concession Name: Easting NAD83: Northing NAD83: Zone: UTM Reliability:

Bore Hole Information

Bore Hole ID: 23048899 Elevation: 235.109405 Elevrc:

DP2BR: Spatial Status: Code OB: Code OB Desc: Open Hole: Cluster Kind:

Date Completed: 7/10/2007

Remarks: Elevrc Desc:

Location Source Date:

Improvement Location Source: Improvement Location Method: Source Revision Comment: Supplier Comment:

Zone: 17 East83: 603899 North83: 4856857

UTM83 Org CS: UTMRC:

UTMRC Desc: margin of error: 10 - 30 m

Order No: 20200206257

Location Method: wwr

Overburden and Bedrock

Materials Interval

30248899 Formation ID:

Layer: Color: 6

General Color: **BROWN** 06 Mat1: SILT Most Common Material: Mat2: Other Materials: SANDY

Mat3:

Other Materials:

Formation Top Depth: 1.5 Formation End Depth: 4.5 Formation End Depth UOM: m

Overburden and Bedrock

Materials Interval

Formation ID: 30448899

 Layer:
 4

 Color:
 2

 General Color:
 GREY

 Mat1:
 06

 Most Common Material:
 SILT

 Mat2:
 81

 Other Materials:
 SANDY

Mat3:

Other Materials:

Formation Top Depth: 12.1
Formation End Depth: 17.1
Formation End Depth UOM: m

Overburden and Bedrock

Materials Interval

 Formation ID:
 30148899

 Layer:
 1

 Color:
 6

 General Color:
 BROWN

 Mat1:
 28

 Most Common Material:
 SAND

 Mat2:
 11

 Other Materials:
 GRAVEL

Mat3:

Other Materials:
Formation Top Depth:

Formation End Depth:

1.5
Formation End Depth UOM:

Overburden and Bedrock

Materials Interval

Formation ID: 30348899

 Layer:
 3

 Color:
 6

 General Color:
 BROWN

 Mat1:
 05

 Most Common Material:
 CLAY

Most Common Material: CLAY
Mat2: 06
Other Materials: SILT

Mat3:

Other Materials:

Formation Top Depth: 4.5
Formation End Depth: 12.1
Formation End Depth UOM: m

Annular Space/Abandonment

Sealing Record

 Plug ID:
 44004412

 Layer:
 1

 Plug From:
 0

 Plug To:
 7.6

 Plug Depth UOM:
 m

Method of Construction & Well

<u>Use</u>

Method Construction ID: Method Construction Code:

Method Construction Code:6Method Construction:Boring

Other Method Construction:

Pipe Information

Pipe ID: 29048899

Casing No: Comment: Alt Name:

Construction Record - Casing

Casing ID: 42148899

Layer: Material: 5

Open Hole or Material: **PLASTIC**

Depth From: 0 7.6 Depth To: Casing Diameter: 5.1 Casing Diameter UOM: cm Casing Depth UOM:

Construction Record - Screen

43148899 Screen ID: Layer:

20 Slot: Screen Top Depth: 7.6 Screen End Depth: 17.1 Screen Material: 5 Screen Depth UOM: m Screen Diameter UOM: cm Screen Diameter: 6.4

Hole Diameter

3

46003211 Hole ID: 21 Diameter: Depth From: 0 Depth To: 17.1

Hole Depth UOM: m Hole Diameter UOM: cm

236.1 / 1.16

WNW/29.5

Well ID: 7143512 Construction Date:

1 of 1

Primary Water Use: Monitoring and Test Hole

Sec. Water Use:

Final Well Status: Test Hole

Water Type: Casing Material:

Z096101 Audit No:

A069019 Tag: **Construction Method:**

Elevation (m): Elevation Reliability: Depth to Bedrock:

Well Depth: Overburden/Bedrock:

Pump Rate: Static Water Level: Data Entry Status: Data Src:

4/15/2010 Date Received: Selected Flag: Yes

Abandonment Rec:

lot 3 con 6

BOLTON ON

7383 Contractor: 7

Form Version: Owner:

12476 REG RD 50 Street Name: County:

CALEDON TOWN (ALBION) Municipality: Site Info:

WWIS

Order No: 20200206257

Lot: 003 06 Concession: Concession Name: CON

Easting NAD83:

Northing NAD83:

Map Key Number of Direction/ Elev/Diff Site DB

Records Distance (m) (m)

Flowing (Y/N):
Flow Rate:

Clear/Cloudy:

Bore Hole Information

Bore Hole ID: 1002959400

DP2BR:
Spatial Status:
Code OB:
Code OB Desc:
Open Hole:
Cluster Kind:

Date Completed: 9/11/2009

Remarks: Elevrc Desc:

Location Source Date:

Improvement Location Source: Improvement Location Method: Source Revision Comment: Supplier Comment:

Overburden and Bedrock

Materials Interval

Formation ID: 1003117017

 Layer:
 1

 Color:
 6

 General Color:
 BROWN

Mat1:28Most Common Material:SANDMat2:11Other Materials:GRAVEL

Mat3:

Other Materials:

Formation Top Depth: 0
Formation End Depth: 30
Formation End Depth UOM: ft

Annular Space/Abandonment

Sealing Record

Plug ID: 1003117019

 Layer:
 1

 Plug From:
 0

 Plug To:
 2

 Plug Depth UOM:
 ft

Annular Space/Abandonment

Sealing Record

Plug ID: 1003117020

 Layer:
 2

 Plug From:
 2

 Plug To:
 19

 Plug Depth UOM:
 ft

Annular Space/Abandonment

Sealing Record

Plug ID: 1003117021

Layer: 3

Zone:

UTM Reliability:

Elevation: 235.92723

Elevrc:

 Zone:
 17

 East83:
 603839

 North83:
 4856833

 Org CS:
 UTM83

 UTMRC:
 4

UTMRC Desc: margin of error : 30 m - 100 m

Location Method: wwr

19 Plug From: Plug To: 30 Plug Depth UOM: ft

Method of Construction & Well

<u>Use</u>

Method Construction ID: Method Construction Code: 6 **Method Construction:** Boring Other Method Construction:

Pipe Information

Pipe ID: 1003117016

Casing No: Comment: Alt Name:

Construction Record - Casing

1003117023 Casing ID:

Layer: Material: 5

Open Hole or Material: **PLASTIC** Depth From: 0 Depth To: 20 Casing Diameter: 2 Casing Diameter UOM: inch

Casing Depth UOM:

Construction Record - Screen

Screen ID: 1003117024

Layer: 1 10 Slot: Screen Top Depth: 20 Screen End Depth: 30 Screen Material: 5 Screen Depth UOM: ft Screen Diameter UOM: inch Screen Diameter: 2

Hole Diameter

1003117018 Hole ID:

Diameter: 8.5 Depth From:

Depth To: Hole Depth UOM: ft Hole Diameter UOM: inch

Order No: 20140731025 Status: С

1 of 1

Report Type: Standard Report 07-AUG-14 Report Date: 31-JUL-14

Date Received: Previous Site Name: George Bolton Pky 50 Hwy Caledon ON

Nearest Intersection: Municipality:

Client Prov/State: ON Search Radius (km): .25

X: -79.707461 Y: 43.856383

erisinfo.com | Environmental Risk Information Services

SW/73.5

237.6 / 2.69

Order No: 20200206257

EHS

4

Direction/ Elev/Diff Site DB Map Key Number of Records Distance (m) (m)

Lot/Building Size: Additional Info Ordered:

> 5 1 of 1 NNW/16.5 237.8 / 2.88 lot 3 con 7 **WWIS**

4900364 Well ID: Data Entry Status:

Construction Date: Data Src:

12/3/1963 Primary Water Use: Domestic Date Received: Sec. Water Use: Selected Flag: Yes

Final Well Status: Water Supply Abandonment Rec: 1714 Water Type: Contractor:

Casing Material: Form Version: 1 Audit No: Owner: Street Name: Tag:

Construction Method: County: Municipality:

CALEDON TOWN (ALBION) Elevation (m): Elevation Reliability: Site Info:

Depth to Bedrock: Lot: 003 07 Well Depth: Concession:

Overburden/Bedrock: Concession Name: CON

Pump Rate: Easting NAD83: Static Water Level: Northing NAD83:

Flowing (Y/N): Zone: UTM Reliability: Flow Rate:

Bore Hole Information

Clear/Cloudy:

Bore Hole ID: 10315212 Elevation: 237.634628

DP2BR: Elevrc: Spatial Status: 17 Zone: 603876.6 Code OB: East83:

Code OB Desc: Overburden North83: 4856887

Org CS: Open Hole: Cluster Kind: UTMRC:

Date Completed: 9/26/1963 **UTMRC Desc:** margin of error: 100 m - 300 m Remarks:

Order No: 20200206257

Location Method: р5 Elevrc Desc: Location Source Date:

Overburden and Bedrock

Materials Interval

General Color:

Other Materials:

Improvement Location Source: Improvement Location Method: **Source Revision Comment:** Supplier Comment:

Formation ID: 932029748

Layer:

Color:

Mat1. 08

Most Common Material: **FINE SAND**

Mat2:

Mat3: Other Materials:

Formation Top Depth: 42 Formation End Depth: 62 Formation End Depth UOM: ft

Overburden and Bedrock

Materials Interval

Formation ID: 932029749

Layer:

Color: General Color:

General Color:

Mat1: 14

Most Common Material: HARDPAN

Mat2:

Other Materials:

Mat3:

Other Materials:

Formation Top Depth: 62
Formation End Depth: 129
Formation End Depth UOM: ft

Overburden and Bedrock

Materials Interval

Formation ID: 932029750

Layer: 4

Color:

General Color:

Mat1: 09

Most Common Material: MEDIUM SAND

Mat2:

Other Materials:

Mat3:

Other Materials:

Formation Top Depth: 129
Formation End Depth: 133
Formation End Depth UOM: ft

Overburden and Bedrock

Materials Interval

Formation ID: 932029747

 Layer:
 1

 Color:
 6

 General Color:
 BROWN

 Mat1:
 05

 Most Common Material:
 CLAY

Mat2:

Other Materials:

Mat3:

Other Materials:

Formation Top Depth: 0
Formation End Depth: 42
Formation End Depth UOM: ft

Method of Construction & Well

<u>Use</u>

Method Construction ID:

Method Construction Code:

Method Construction: Cable Tool

Other Method Construction:

Pipe Information

Pipe ID: 10863782

Casing No: Comment:

Construction Record - Casing

Casing ID: 930521301 Layer:

Material: Open Hole or Material: **STEEL**

Depth From:

Alt Name:

Depth To: 129 Casing Diameter: 2 Casing Diameter UOM: inch Casing Depth UOM:

Construction Record - Screen

Screen ID: 933358956

Layer:

Slot:

Screen Top Depth: 129 Screen End Depth: 133

Screen Material:

Screen Depth UOM: ft Screen Diameter UOM: inch Screen Diameter: 2

Results of Well Yield Testing

Pump Test ID: 994900364

Pump Set At:

Static Level: 124

Final Level After Pumping:

Recommended Pump Depth: 129 **Pumping Rate:** 3 Flowing Rate: Recommended Pump Rate: 3 Levels UOM: ft

Rate UOM: **GPM** Water State After Test Code: Water State After Test: **CLEAR** Pumping Test Method:

Pumping Duration HR:

Pumping Duration MIN:

Ν Flowing:

Water Details

933788317 Water ID: Layer: Kind Code: 1 **FRESH** Kind:

Water Found Depth: 129 Water Found Depth UOM: ft

1 of 1

7143511 Data Entry Status:

Construction Date: Data Src:

WNW/21.6

Primary Water Use: Monitoring and Test Hole Date Received: 4/15/2010

236.7 / 1.82

lot 3 con 6

BOLTON ON

erisinfo.com | Environmental Risk Information Services

WWIS

Order No: 20200206257

6

Sec. Water Use: 0

Final Well Status: Test Hole

Water Type:

Casing Material:

 Audit No:
 Z096102

 Tag:
 A069019

Construction Method: Elevation (m): Elevation Reliability: Depth to Bedrock:

Depth to Bedrock:
Well Depth:
Overburden/Bedrock:
Pump Rate:
Static Water Level:
Flowing (Y/N):
Flow Rate:
Clear/Cloudy:

Selected Flag: Yes
Abandonment Rec:

Contractor: 7383 Form Version: 7

Owner:

Street Name: 12475 REG RD 50

County: PEEL

Municipality: CALEDON TOWN (ALBION)

Site Info: Lot:

 Lot:
 003

 Concession:
 06

 Concession Name:
 CON

Easting NAD83: Northing NAD83:

Zone:

UTM Reliability:

Bore Hole Information

Bore Hole ID: 1002959398

DP2BR: Spatial Status: Code OB: Code OB Desc: Open Hole: Cluster Kind:

Date Completed: 9/11/2009

Remarks: Elevrc Desc:

Location Source Date:

Improvement Location Source: Improvement Location Method: Source Revision Comment:

Supplier Comment:

Elevation: 235.597732

Elevrc:

Zone: 17
East83: 603836
North83: 4856847
Org CS: UTM83
UTMRC: 4

UTMRC Desc: margin of error : 30 m - 100 m

Order No: 20200206257

Location Method: ww

Overburden and Bedrock

Materials Interval

Formation ID: 1003116961

Layer: Color: 6 **BROWN** General Color: Mat1: 28 Most Common Material: SAND Mat2: 11 Other Materials: **GRAVEL** Mat3: 84 SILTY Other Materials: Formation Top Depth: 0 Formation End Depth: 30 Formation End Depth UOM: ft

Annular Space/Abandonment

Sealing Record

Plug ID: 1003116963

 Layer:
 1

 Plug From:
 0

 Plug To:
 2

 Plug Depth UOM:
 ft

Annular Space/Abandonment

Sealing Record

Plug ID: 1003116965

 Layer:
 3

 Plug From:
 9

 Plug To:
 30

 Plug Depth UOM:
 ft

Annular Space/Abandonment

Sealing Record

Plug ID: 1003116964

 Layer:
 2

 Plug From:
 2

 Plug To:
 9

 Plug Depth UOM:
 ft

Method of Construction & Well

<u>Use</u>

Method Construction ID:
Method Construction Code:
Method Construction:

Boring

Other Method Construction:

Pipe Information

Pipe ID: 1003116960

Casing No: 0

Comment: Alt Name:

Construction Record - Casing

Casing ID: 1003116967

Layer: 1
Material: 5

Open Hole or Material:PLASTICDepth From:0Depth To:10Casing Diameter:2Casing Diameter UOM:inchCasing Depth UOM:ft

Construction Record - Screen

Screen ID: 1003116968

 Layer:
 1

 Slot:
 10

 Screen Top Depth:
 10

 Screen End Depth:
 30

 Screen Material:
 5

 Screen Depth UOM:
 ft

 Screen Diameter UOM:
 inch

 Screen Diameter:
 2

Hole Diameter

Hole ID: 1003116962

Diameter:

Records

Depth From: Depth To:

Hole Depth UOM: ft
Hole Diameter UOM: inch

7 1 of 1 W/55.1 236.2 / 1.32
BOLTON ON WWIS

Well ID: 7230416

Construction Date:

Primary Water Use: Monitoring

Sec. Water Use:

Final Well Status:

Observation Wells

Water Type: Casing Material:

Audit No: Z195422 **Tag:** A168391

Construction Method: Elevation (m): Elevation Reliability: Depth to Bedrock: Well Depth:

Overburden/Bedrock:
Pump Rate:
Static Water Level:
Flowing (Y/N):
Flow Rate:
Clear/Cloudy:

Data Entry Status:

Data Src:

Date Received: 10/30/2014 Selected Flag: Yes

Abandonment Rec:

Contractor: 7472 Form Version: 7

Owner:

Street Name: 12476 REGIONAL RD 50 County: PEEL

Municipality: CALEDON TOWN (ALBION)
Site Info:

Lot: Concession: Concession Name: Easting NAD83: Northing NAD83:

Zone:

UTM Reliability:

Bore Hole Information

Bore Hole ID: 1005189701

DP2BR: Spatial Status: Code OB: Code OB Desc: Open Hole: Cluster Kind:

Date Completed: 8/6/2014

Remarks: Elevrc Desc:

Location Source Date:

Improvement Location Source: Improvement Location Method: Source Revision Comment:

Supplier Comment:

Elevation: 237.752899

Elevrc:

Zone: 17
East83: 603826
North83: 4856810
Org CS: UTM83

UTMRC: 4

UTMRC Desc: margin of error : 30 m - 100 m

Order No: 20200206257

Location Method: ww

Overburden and Bedrock

Materials Interval

Formation ID: 1005412467

 Layer:
 2

 Color:
 6

 General Color:
 BROWN

 Mat1:
 06

 Most Common Material:
 SILT

 Mat2:
 05

 Other Materials:
 CLAY

 Mat3:
 79

 Other Materials:
 PACKED

 Formation Top Depth:
 1.5

4.6

Formation End Depth:

Formation End Depth UOM:

Overburden and Bedrock

Materials Interval

Formation ID: 1005412468

3 Layer: Color: General Color: **GREY** Mat1: 05 Most Common Material: CLAY 06 Mat2: Other Materials: SILT Mat3: 79 Other Materials: **PACKED** Formation Top Depth: 4.6 Formation End Depth: 7.6 Formation End Depth UOM: m

Overburden and Bedrock Materials Interval

Formation ID: 1005412466

Layer: 1 **Color:** 6

General Color: BROWN Mat1: 01
Most Common Material: FILL

Mat2:

Other Materials:

Mat3:77Other Materials:LOOSEFormation Top Depth:0Formation End Depth:1.5Formation End Depth UOM:m

Annular Space/Abandonment

Sealing Record

Plug ID: 1005412475

 Layer:
 1

 Plug From:
 0

 Plug To:
 4.3

 Plug Depth UOM:
 m

Annular Space/Abandonment

Sealing Record

Plug ID: 1005412476

 Layer:
 2

 Plug From:
 4.3

 Plug To:
 7.6

 Plug Depth UOM:
 m

Method of Construction & Well

<u>Use</u>

Method Construction ID:

Method Construction Code:6Method Construction:Boring

Other Method Construction:

Order No: 20200206257

Pipe Information

1005412465 Pipe ID: Casing No:

Comment: Alt Name:

Construction Record - Casing

Casing ID: 1005412471

Layer: 1 Material: 5 **PLASTIC** Open Hole or Material: Depth From: 0 Depth To: 4.6 Casing Diameter: 5.2 Casing Diameter UOM: cm Casing Depth UOM: m

Construction Record - Screen

Screen ID: 1005412472

Layer: 10 Slot: Screen Top Depth: 4.6 Screen End Depth: 7.6 Screen Material: 5 Screen Depth UOM: m Screen Diameter UOM: cm Screen Diameter:

Hole Diameter

Hole ID: 1005412469

Diameter: 21 Depth From: 0 Depth To: 7.6 Hole Depth UOM: m Hole Diameter UOM: cm

8 1 of 1 ESE/9.6 235.6 / 0.71 12435 Highway 50 South **EHS** Town of Bolton ON

X:

Y:

Order No: 20110929016 Status:

Standard Report Report Type: Report Date: 10/4/2011

Date Received: 9/29/2011 11:08:54 AM

Previous Site Name:

Lot/Building Size:

Additional Info Ordered: Fire Insur. Maps and/or Site Plans

9 1 of 1 N/65.8 239.7 / 4.80 lot 3 con 7 **WWIS** ON

Well ID: 4900366

Construction Date:

Primary Water Use: Domestic Sec. Water Use:

Final Well Status: Water Supply

Water Type:

Selected Flag: Yes Abandonment Rec:

Contractor: 5203

Nearest Intersection:

Client Prov/State:

Data Entry Status:

Date Received:

Data Src:

Search Radius (km):

ON

0.25

-79.706028

43.856631

8/14/1967

Order No: 20200206257

Municipality:

Casing Material: Form Version:

Audit No: Owner:
Tag: Street Name:

 Construction Method:
 County:
 PEEL

 Elevation (m):
 Municipality:
 CALEDON TOWN (ALBION)

Elevation Reliability:

Depth to Bedrock:

Site Info:
Lot:

003

Well Depth:Concession:07Overburden/Bedrock:Concession Name:CON

 Overburden/Bedrock:
 Concession Name:
 CON

 Pump Rate:
 Easting NAD83:

Static Water Level:

Flowing (Y/N):

Flow Rate:

Northing NAD83:

Zone:

UTM Reliability:

Clear/Cloudy:

Bore Hole Information

 Bore Hole ID:
 10315214
 Elevation:
 238.313247

 DP2BR:
 Elevrc:

 Spatial Status:
 Zone:
 17

 Code OB:
 0
 East83:
 603925.6

 Code OB:
 0
 Easter:
 603925.0

 Code OB Desc:
 Overburden
 North83:
 4856908

Open Hole: Org CS: Cluster Kind: UTMRC:

Date Completed:6/14/1967UTMRC Desc:margin of error: 100 m - 300 mRemarks:Location Method:p5

Order No: 20200206257

Elevrc Desc:
Location Source Date:

Overburden and Bedrock

Materials Interval

Improvement Location Source: Improvement Location Method: Source Revision Comment: Supplier Comment:

Formation ID: 932029763

Layer: 3

Color:

General Color: 07

Most Common Material: QUICKSAND

Mat2:

Other Materials: Mat3:

Other Materials:

Formation Top Depth: 109
Formation End Depth: 152

Formation End Depth UOM: ft

Overburden and Bedrock
Materials Interval

Formation ID: 932029762

 Layer:
 2

 Color:
 3

 General Color:
 BLUE

 Mat1:
 05

 Most Common Material:
 CLAY

Mat2:

Other Materials:

Mat3:

Other Materials:

Formation Top Depth: 20 Formation End Depth: 109 Formation End Depth UOM: ft

Overburden and Bedrock

Materials Interval

Formation ID: 932029764

Layer: 4

Color: General Color:

Mat1: 10

Most Common Material: COARSE SAND

Mat2:

Other Materials: Mat3: Other Materials:

Formation Top Depth: 152
Formation End Depth: 162
Formation End Depth UOM: ft

Overburden and Bedrock

Materials Interval

Formation ID: 932029761

Layer: 1 **Color:** 6

General Color: BROWN Mat1: 05
Most Common Material: CLAY

Mat2:

Other Materials:

Mat3:

Other Materials:
Formation Top Depth: 0
Formation End Depth: 20
Formation End Depth UOM: ft

Method of Construction & Well

<u>Use</u>

Method Construction ID: Method Construction Code:

Method Construction: Cable Tool

Other Method Construction:

Pipe Information

Pipe ID: 10863784

Casing No:

Comment: Alt Name:

Construction Record - Casing

Casing ID: 930521303

Layer: 1
Material: 1
Open Hole or Material: STEEL

Depth From:

Depth To: 154
Casing Diameter: 5

DB Number of Direction/ Elev/Diff Site Map Key Records Distance (m) (m)

Casing Diameter UOM: inch Casing Depth UOM: ft

Construction Record - Screen

Screen ID: 933358958 Laver: 014 Slot: Screen Top Depth: 154

Screen End Depth: 158 Screen Material: Screen Depth UOM: ft Screen Diameter UOM: inch Screen Diameter: 5

Results of Well Yield Testing

994900366 Pump Test ID:

Pump Set At:

Static Level: 104 Final Level After Pumping: 106 Recommended Pump Depth: 120 **Pumping Rate:** 20

Flowing Rate:

Recommended Pump Rate: 10 Levels UOM: ft Rate UOM: **GPM** Water State After Test Code: Water State After Test: CLEAR Pumping Test Method: **Pumping Duration HR:** 4 **Pumping Duration MIN:** 0

Water Details

159

Flowing:

Water ID: 933788321 Layer: Kind Code: 1 **FRESH** Kind: Water Found Depth: 158 ft Water Found Depth UOM:

Ν

10 1 of 1 WNW/38.5 235.7 / 0.74 **WWIS BOLTON ON**

7230415 Well ID: Data Entry Status:

Construction Date: Data Src:

Primary Water Use: Monitoring Date Received: 10/30/2014 Sec. Water Use: Selected Flag: Yes

Final Well Status: **Observation Wells** Abandonment Rec: 7472 Water Type: Contractor:

Casing Material: Form Version: Z195423 Audit No: Owner:

A168390 Street Name: 12476 REGIONAL RD 50 Tag: **Construction Method:** County: CALEDON TOWN (ALBION) Elevation (m): Municipality: Elevation Reliability: Site Info:

Depth to Bedrock: Lot: Well Depth: Concession: Overburden/Bedrock: Concession Name: Pump Rate: Easting NAD83:

Static Water Level:

Flowing (Y/N):

Flow Rate: Clear/Cloudy: Northing NAD83:

Zone:

UTM Reliability:

Elevation:

Bore Hole Information

1005189698 Bore Hole ID:

DP2BR: Spatial Status: Code OB: Code OB Desc: Open Hole: Cluster Kind:

Date Completed: 8/6/2014

Remarks: Elevrc Desc:

Location Source Date:

Improvement Location Source: Improvement Location Method: Source Revision Comment: **Supplier Comment:**

Overburden and Bedrock

Materials Interval

Formation ID: 1005412456

Layer: 3 Color: 2 General Color: **GREY** 05 Mat1: Most Common Material: CLAY Mat2: 06 Other Materials: SILT Mat3: 79 PACKED Other Materials: Formation Top Depth: 4.6 Formation End Depth: 7.6 Formation End Depth UOM: m

Overburden and Bedrock

Materials Interval

Formation ID: 1005412454

Layer: Color: 6 General Color: **BROWN** Mat1: 01 **FILL** Most Common Material:

Mat2:

Other Materials:

77 Mat3: Other Materials: LOOSE Formation Top Depth: 0 Formation End Depth: 1.5 Formation End Depth UOM:

Overburden and Bedrock

Materials Interval

Formation ID: 1005412455

2 Layer:

235.968963

Order No: 20200206257

Elevrc: Zone: 17 603819 East83: North83: 4856840 UTM83 Org CS: UTMRC:

UTMRC Desc: margin of error: 30 m - 100 m

Location Method:

6 Color: General Color: **BROWN** Mat1: 06 Most Common Material: SILT Mat2: 05 CLAY Other Materials: Mat3: 79 Other Materials: **PACKED** Formation Top Depth: 1.5 Formation End Depth: 4.6 Formation End Depth UOM: m

Annular Space/Abandonment

Sealing Record

Plug ID: 1005412463

 Layer:
 1

 Plug From:
 0

 Plug To:
 4.3

 Plug Depth UOM:
 m

Annular Space/Abandonment

Sealing Record

Plug ID: 1005412464

 Layer:
 2

 Plug From:
 4.3

 Plug To:
 7.6

 Plug Depth UOM:
 m

Method of Construction & Well

<u>Use</u>

Method Construction ID:
Method Construction Code:
Method Construction:

6
Boring

Other Method Construction:

Pipe Information

Pipe ID: 1005412453

Casing No: 0

Comment: Alt Name:

Construction Record - Casing

Casing ID: 1005412459

Layer: 1
Material: 5

Open Hole or Material:PLASTICDepth From:0Depth To:4.6Casing Diameter:5.2Casing Diameter UOM:cmCasing Depth UOM:m

Construction Record - Screen

Screen ID: 1005412460

Layer: 1

Map Key	Number of Records		Elev/Diff) (m)	Site		DB
Slot: Screen Top D Screen End D Screen Mater Screen Depth Screen Diame Screen Diame	Depth: ial: n UOM: eter UOM: eter:	0 4.6 7.6 5 m cm 6.4				
Hole ID: Diameter: Depth From: Depth To: Hole Depth U Hole Diamete	юм:	1005412457 21 0 7.6 m cm				
<u>11</u>	1 of 1	W/67.5	236.1 / 1.21	BOLTON ON		WWIS
Well ID: Construction Primary Wate Sec. Water Use Final Well Stat Water Type: Casing Mater Audit No: Tag: Construction Elevation (m) Elevation Rel Depth to Bed Well Depth: Overburden/E Pump Rate: Static Water I Flowing (Y/N) Flow Rate: Clear/Cloudy	Date: er Use: se: atus: dial: Method: liability: rock: Bedrock: Level:	7230417 Monitoring Observation Wells Z195424 A166032		Data Entry Status: Data Src: Date Received: Selected Flag: Abandonment Rec: Contractor: Form Version: Owner: Street Name: County: Municipality: Site Info: Lot: Concession: Concession Name: Easting NAD83: Northing NAD83: Zone: UTM Reliability:	10/30/2014 Yes 7472 7 12476 REGIONAL RD 50 PEEL CALEDON TOWN (ALBION)	
Bore Hole Inf	ormation					
Bore Hole ID: DP2BR: Spatial Status Code OB: Code OB Des Open Hole:	s: sc:	1005189704		Elevation: Elevrc: Zone: East83: North83: Org CS:	237.386535 17 603801 4856817 UTM83	
Cluster Kind: Date Complete Remarks: Elevrc Desc: Location Sou Improvement Improvement Source Revis Supplier Com	ted: rrce Date: Location So Location Mi ion Commel	ethod:		UTMRC: UTMRC Desc: Location Method:	4 margin of error : 30 m - 100 m wwr	

Order No: 20200206257

Overburden and Bedrock

Materials Interval

Formation ID: 1005412541

Layer: 2 6 Color: General Color: **BROWN** Mat1: 06 Most Common Material: SILT Mat2: 05 Other Materials: CLAY Mat3: 79 Other Materials: **PACKED** Formation Top Depth: 1.5 Formation End Depth: 4.6 Formation End Depth UOM: m

Overburden and Bedrock

Materials Interval

Formation ID: 1005412540

Layer: 1

Color: 6

General Color: BROWN Mat1: 01
Most Common Material: FILL

Mat2:

Other Materials:

Mat3:77Other Materials:LOOSEFormation Top Depth:0Formation End Depth:1.5Formation End Depth UOM:m

Overburden and Bedrock

Materials Interval

Formation ID: 1005412542

Layer: 3 2 Color: General Color: **GREY** Mat1: 05 Most Common Material: CLAY Mat2: 06 Other Materials: SILT Mat3: 79 Other Materials: **PACKED** Formation Top Depth: 4.6 7.6 Formation End Depth: Formation End Depth UOM: m

Annular Space/Abandonment

Sealing Record

Plug ID: 1005412550

 Layer:
 2

 Plug From:
 4.3

 Plug To:
 7.6

 Plug Depth UOM:
 m

Annular Space/Abandonment

Sealing Record

Plug ID: 1005412549

Layer: 1

 Plug From:
 0

 Plug To:
 4.3

 Plug Depth UOM:
 m

Method of Construction & Well

<u>Use</u>

Method Construction ID:Method Construction Code:6Method Construction:Boring

Other Method Construction:

Pipe Information

Pipe ID: 1005412539

Casing No: Comment: Alt Name:

Construction Record - Casing

Casing ID: 1005412545

Layer: 1
Material: 5
Open Hole or Material: P

Open Hole or Material:PLASTICDepth From:0Depth To:4.6Casing Diameter:5.2Casing Diameter UOM:cmCasing Depth UOM:m

Construction Record - Screen

Screen ID: 1005412546

Layer: 1 10 Slot: Screen Top Depth: 4.6 Screen End Depth: 7.6 Screen Material: 5 Screen Depth UOM: m Screen Diameter UOM: cm Screen Diameter: 6.4

Hole Diameter

Hole ID: 1005412543

 Diameter:
 21

 Depth From:
 0

 Depth To:
 7.6

 Hole Depth UOM:
 m

 Hole Diameter UOM:
 cm

13 1 of 5 NE/112.6 236.6 / 1.70 MOTOR HOME VACATIONS (CANADA)

12465 HWY 50 BOLTON ON

Instance No:10252987Instance ID:14800Instance Type:FS Facility

Description: FS Propane Refill Cntr - Motor Fill

Status: EXPIRED

EXP

Elev/Diff Site DB Map Key Number of Direction/ Records Distance (m) (m)

TSSA Program Area: Maximum Hazard Rank:

Facility Type: Expired Date:

> 13 2 of 5 NE/112.6 236.6 / 1.70 **MOTOR HOME VACATIONS (CANADA) EXP** 12465 HWY 50

BOLTON ON Instance No: 11577340

Instance ID: 91116 FS Propane Tank Instance Type: FS Propane Tank Description: **EXPIRED** Status:

TSSA Program Area: Maximum Hazard Rank:

Facility Type: Expired Date:

3 of 5 NE/112.6 236.6 / 1.70 Enbridge Gas<UNOFFICIAL> 13 SPL

Ref No: 7155-9T5Q2Z Site No: NA Incident Dt: 1/26/2015 Year:

Operator/Human error Incident Cause:

Incident Event: Contaminant Code:

Contaminant Limit 1:

Contaminant Name: NATURAL GAS (METHANE)

Contam Limit Freq 1: Contaminant UN No 1: **Environment Impact:** Nature of Impact: Air Receiving Medium: Receiving Env:

MOE Response: Ν Dt MOE Arvl on Scn:

1/26/2015 **MOE** Reported Dt:

Dt Document Closed:

Incident Reason: Operator/Human Error

OPP Station < UNOFFICIAL> Site Name:

Site County/District: Site Geo Ref Meth:

TSSA: 1" line strike -made safe-Incident Summary: 0 other - see incident description Contaminant Qty:

12465 hwy 50

Caledon ON

Discharger Report: Material Group: Health/Env Conseq: Client Type: Sector Type: Agency Involved:

Nearest Watercourse:

12465 hwy 50 Site Address: Site District Office:

Site Postal Code: Site Region: Site Municipality:

Caledon Site Lot: Site Conc:

Northing: Easting: Site Geo Ref Accu:

Site Map Datum: SAC Action Class:

TSSA - Fuel Safety Branch - Hydrocarbon Fuel

Order No: 20200206257

Release/Spill

Source Type:

13 4 of 5 NE/112.6 236.6 / 1.70 12465 HWY 50, CALEDON **PINC** ON

Incident ID: Incident No: 1563494

FS-Pipeline Incident Type:

Status Code:

Fuel Occurrence Tp:

Fuel Type: Tank Status:

Pipeline Damage Reason Est

RC Established

Health Impact: Environment Impact: Property Damage: No Service Interupt:

Enforce Policy: Yes

Public Relation: Pipeline System:

Direction/ Elev/Diff Site DB Map Key Number of Records Distance (m) (m)

Regulator Location:

5341060 Depth: Task No:

Spills Action Centre: Pipe Material: Method Details: E-mail PSIG:

Fuel Category: Natural Gas Attribute Category: FS-Perform P-line Inc Invest

Date of Occurrence: 2015/02/18 Occurrence Start

Date:

Operation Type: Pipeline Type: Regulator Type: 12465 HWY 50, CALEDON - PIPELINE HIT - 1" Summary:

Reported By: Blake Frost - ENBRIDGE Affiliation:

Occurrence Desc:

Damage Reason: Facility marking or location not sufficient

Notes:

13 5 of 5 NE/112.6 236.6 / 1.70 12465 Highway 50 **EHS Bolton ON L7E 1M7**

Order No: 20181016136 Nearest Intersection: Municipality: Status: С

Report Type: Standard Report Client Prov/State: ON 23-OCT-18 Report Date: Search Radius (km): .25 16-OCT-18 -79.706008 Date Received: X: Y: 43.857937

Previous Site Name: Lot/Building Size:

Fire Insur. Maps and/or Site Plans; Topographic Maps Additional Info Ordered:

E/98.8 234.2 / -0.76 14 1 of 1 **WWIS BOLTON ON**

Lot:

Order No: 20200206257

Well ID: 7172123 Data Entry Status:

Construction Date: Data Src:

Primary Water Use: Monitoring and Test Hole Date Received: 11/22/2011 Yes Sec. Water Use: Selected Flag:

Final Well Status: Test Hole Abandonment Rec:

7241 Water Type: Contractor: Casing Material: Form Version:

Audit No: Z138895 Owner: A114296 12435 PROVINCIAL ROUT 50 Street Name: Tag:

Construction Method: County:

Municipality: CALEDON TOWN (ALBION) Elevation (m): Elevation Reliability: WKQ-004341 Site Info:

Well Depth: Concession: Overburden/Bedrock: Concession Name: Pump Rate: Easting NAD83: Static Water Level: Northing NAD83:

Flowing (Y/N): Zone: UTM Reliability: Flow Rate: Clear/Cloudy:

Bore Hole Information

Depth to Bedrock:

1003610417 234.651336 Bore Hole ID: Elevation:

DP2BR: Elevrc: Spatial Status: Zone: 17 604045 Code OB: East83: Code OB Desc: North83: 4856837 UTM83 Open Hole: Org CS:

UTMRC:

UTMRC Desc:

Location Method:

margin of error: 10 - 30 m

Order No: 20200206257

wwr

Cluster Kind:

Date Completed: 10/25/2011

Remarks: Elevrc Desc:

Location Source Date:

Improvement Location Source: Improvement Location Method: Source Revision Comment:

Supplier Comment:

Overburden and Bedrock

Materials Interval

Formation ID: 1004091247

 Layer:
 4

 Color:
 2

 General Color:
 GREY

 Mat1:
 05

 Most Common Material:
 CLAY

 Mat2:
 06

 Other Materials:
 SILT

 Mat3:
 91

Other Materials: WATER-BEARING

Formation Top Depth: 4.57
Formation End Depth: 7.62
Formation End Depth UOM: m

Overburden and Bedrock

Materials Interval

Formation ID: 1004091245

Layer: 2 Color: 6 **BROWN** General Color: Mat1: 05 Most Common Material: CLAY 06 Mat2: Other Materials: SILT Mat3: 66 Other Materials: **DENSE** Formation Top Depth: 0.3 Formation End Depth: 3.1 Formation End Depth UOM:

Overburden and Bedrock

Materials Interval

Formation ID: 1004091246

3 Layer: 2 Color: General Color: **GREY** 05 Mat1: Most Common Material: CLAY Mat2: 06 SILT Other Materials: Mat3: 66 Other Materials: **DENSE** Formation Top Depth: 3.1 Formation End Depth: 4.57 Formation End Depth UOM: m

Overburden and Bedrock

Materials Interval

Formation ID: 1004091244

Layer: Color: 6 **BROWN** General Color: Mat1: 01 Most Common Material: **FILL** Mat2: 11 Other Materials: **GRAVEL** Mat3: 77 LOOSE Other Materials:

Other Materials: LOO
Formation Top Depth: 0
Formation End Depth: 0.3
Formation End Depth UOM: m

Annular Space/Abandonment

Sealing Record

Plug ID: 1004091256

 Layer:
 2

 Plug From:
 0.3

 Plug To:
 4.27

 Plug Depth UOM:
 m

Annular Space/Abandonment

Sealing Record

Plug ID: 1004091255

 Layer:
 1

 Plug From:
 0

 Plug To:
 0.3

 Plug Depth UOM:
 m

Annular Space/Abandonment

Sealing Record

Plug ID: 1004091257

 Layer:
 3

 Plug From:
 4.27

 Plug To:
 7.62

 Plug Depth UOM:
 m

Method of Construction & Well

<u>Use</u>

Method Construction ID:
Method Construction Code:

Method Construction: Direct Push

Other Method Construction:

Pipe Information

Pipe ID: 1004091243

Casing No:

Comment: Alt Name:

Construction Record - Casing

Casing ID: 1004091250

Мар Кеу	Number Records		Elev/Diff (m)	Site		DB
Layer: Material: Open Hole o Depth From: Depth To: Casing Diam Casing Dept	eter: eter UOM:	1 5 PLASTIC 0 4.57 6.2 cm m				
Construction	n Record - S	Screen				
Screen ID: Layer: Slot: Screen Top I Screen End I Screen Mate Screen Depti Screen Diam Screen Diam	Depth: rial: h UOM: eter UOM:	1004091251 1 10 4.57 7.62 5 m cm 6.03				
Hole Diamete	<u>er</u>					
Hole ID: Diameter: Depth From: Depth To: Hole Depth U	ЈОМ:	1004091248 15.24 0 7.62 m cm				
<u>15</u>	1 of 4	SSW/112.5	238.6 / 3.74	8865 GEORGE BOLT ON	ON PARKWAY, CALEDON	PINC
Incident ID: Incident No: Type: Status Code. Fuel Occurre Fuel Type: Tank Status: Task No: Spills Action Method Deta Fuel Categor Date of Occurrence Date: Operation Typ Pipeline Typ	ence Tp: Centre: ils: ry: start pe:	1937468 FS-Pipeline Incident Pipeline Damage Reason Est RC Established 6316523 E-mail Natural Gas 2016/09/09		Health Impact: Environment Impact: Property Damage: Service Interupt: Enforce Policy: Public Relation: Pipeline System: Depth: Pipe Material: PSIG: Attribute Category: Regulator Location:	No Yes FS-Perform P-line Inc Invest	
Regulator Ty Summary: Reported By Affiliation: Occurrence Damage Rea Notes:	: Desc:	8865 GEORGE BOI Blake Frost - ENBR Facility marking or lo	DGE	, CALEDON - PIPELINE HI ent	T - 1/2"	
<u>15</u>	2 of 4	SSW/112.5	238.6 / 3.74	Enbridge Gas Distrib 8865 George Bolton Caledon ON L7E 2Y4	Parkway	SPL
Ref No:		6078-ADLMC3		Discharger Report:		

Elev/Diff DB Map Key Number of Direction/ Site Records Distance (m) (m)

NA Material Group:

Incident Dt: 9/8/2016 Health/Env Conseq:

Year: Client Type:

Incident Cause: Sector Type: Miscellaneous Industrial Incident Event: Leak/Break Agency Involved:

Contaminant Code: Nearest Watercourse: Contaminant Name: NATURAL GAS (METHANE) Site Address:

Contaminant Limit 1: Site District Office: Contam Limit Freg 1: Site Postal Code: L7E 2Y4 Contaminant UN No 1: Site Region:

Environment Impact: Site Municipality: Caledon Nature of Impact: Site Lot: Receiving Medium: Site Conc:

Receiving Env: Air Northing: MOE Response: Easting: Dt MOE Arvl on Scn: Site Geo Ref Accu:

9/8/2016 MOE Reported Dt: Site Map Datum:

Dt Document Closed: SAC Action Class: TSSA - Fuel Safety Branch - Hydrocarbon Fuel Release/Spill

Incident Reason: Operator/Human Error Source Type:

commercial <UNOFFICIAL> Site Name:

Site County/District:

Site Geo Ref Meth: Incident Summary: TSSA - Enbridge, 1" plastic line damaged, made safe

Contaminant Qty: 0 other - see incident description

3 of 4 SSW/112.5 238.6 / 3.74 15 Princess Auto Ltd. **GEN** 8865 GEORGE BOLTON PKWY

BOLTON ON LTE 2G8

8865 George Bolton Parkway

Order No: 20200206257

ON2673676 Generator No: PO Box No:

Status: Country: Canada 2016 Choice of Contact: CO OFFICIAL Approval Years:

HENRY SCHREINERT Contam. Facility: Nο Co Admin: MHSW Facility: 2894991190 Ext. No Phone No Admin:

SIC Code: 418990

ALL OTHER WHOLESALER-DISTRIBUTORS SIC Description:

Detail(s)

Site No:

Waste Class: 263

Waste Class Desc: ORGANIC LABORATORY CHEMICALS

Waste Class: 262

Waste Class Desc: **DETERGENTS/SOAPS**

Waste Class: 242

Waste Class Desc: HALOGENATED PESTICIDES

221 Waste Class:

Waste Class Desc: LIGHT FUELS

Waste Class:

Waste Class Desc: INORGANIC LABORATORY CHEMICALS

Waste Class: 252

WASTE OILS & LUBRICANTS Waste Class Desc:

Waste Class: 213

Waste Class Desc: PETROLEUM DISTILLATES

Waste Class:

Waste Class Desc: OTHER SPECIFIED INORGANICS Map Key Number of Direction/ Elev/Diff Site DB

Waste Class Desc: ALIPHATIC SOLVENTS

Waste Class: 269

Records

Waste Class Desc: NON-HALOGENATED PESTICIDES

212

Waste Class: 331

Waste Class Desc: WASTE COMPRESSED GASES

Waste Class: 145

Waste Class Desc: PAINT/PIGMENT/COATING RESIDUES

15 4 of 4 SSW/112.5 238.6 / 3.74 Princess Auto Ltd.

Distance (m)

8865 GEORGE BOLTON PKWY

GEN

Order No: 20200206257

BOLTON ON L7E 2G8

Generator No: ON2673676
Status: Registered

Approval Years: As of Dec 2018
Contam. Facility:

MHSW Facility: SIC Code: SIC Description:

Waste Class:

PO Box No:

Country: Canada

Choice of Contact: Co Admin: Phone No Admin:

Detail(s)

Waste Class: 146 T

Waste Class Desc: Other specified inorganic sludges, slurries or solids

Waste Class: 145

Waste Class Desc: Wastes from the use of pigments, coatings and paints

Waste Class: 145 L

Waste Class Desc: Wastes from the use of pigments, coatings and paints

Waste Class: 148 A

Waste Class Desc: Misc. wastes and inorganic chemicals

Waste Class: 212

Waste Class Desc: Aliphatic solvents and residues

Waste Class: 212 L

Waste Class Desc: Aliphatic solvents and residues

Waste Class: 213 I

Waste Class Desc: Petroleum distillates

Waste Class: 221 I
Waste Class Desc: Light fuels

Waste Class: 242 T

Waste Class Desc: Halogenated pesticides and herbicides

Waste Class: 252 L

Waste Class Desc: Waste crankcase oils and lubricants

Waste Class: 262 L

Waste Class Desc: Detergents and soaps

Waste Class: 263 A

Waste Class Desc: Misc. waste organic chemicals

Waste Class: 263 l

Elev/Diff Site DB Map Key Number of Direction/ Records Distance (m) Waste Class Desc: Misc. waste organic chemicals Waste Class: 263 L Waste Class Desc: Misc. waste organic chemicals Waste Class: 269 T Waste Class Desc: Organic non-halogenated pesticide and herbicide wastes Waste Class: Waste Class Desc: Waste compressed gases including cylinders Waste Class: Waste compressed gases including cylinders Waste Class Desc: 12420 50 Hwy 1 of 1 16 SSF/65.3 236.8 / 1.90 **EHS** Caledon ON L7E1M7 20141002008 Order No: Nearest Intersection: Status: С Municipality: Bolton Report Type: Standard Express Report Client Prov/State: ON Report Date: Search Radius (km): 02-OCT-14 .25 Date Received: 02-OCT-14 X: -79.706599 Previous Site Name: Y: 43.855862 Lot/Building Size: Additional Info Ordered: 17 1 of 1 WNW/43.6 238.1 / 3.21 **GO VACATIONS GEN** RR 3 12500 HWY 50 **BOLTON ON L7E 1M7** Generator No: ON0797500 PO Box No: Country: Status: Approval Years: 86,87,88,89,90,92,93,94 Choice of Contact: Contam. Facility: Co Admin: MHSW Facility: Phone No Admin: SIC Code: 0000 *** NOT DEFINED *** SIC Description: 18 1 of 9 W/88.2 236.8 / 1.91 12476 Highway 50 **EHS Bolton ON L7E 1M7** Order No: 20030117003 Nearest Intersection: George Bolton Pkwy and Hwy 50 Status: Municipality: Halton Report Type: Site Report ON Client Prov/State: Report Date: 1/21/03 Search Radius (km): 0.25 -79.706302 1/17/03 Date Received: X: 43.856376 Previous Site Name: Y: Lot/Building Size: Fire Insur. Maps and/or Site Plans and/or Inspection Reports Additional Info Ordered: W/88.2 236.8 / 1.91 SRAA INC 18 2 of 9 **FSTH** 12476 HWY 50 **BOLTON ON** 8/18/2008 11:20:00 AM License Issue Date: Tank Status: Licensed Tank Status As Of: December 2008

Order No: 20200206257

Retail Fuel Outlet Operation Type:

Facility Type: Gasoline Station - Self Serve

Number of Direction/ Elev/Diff Site DB Map Key Records Distance (m) (m) --Details--Status: Active Year of Installation: 2007 **Corrosion Protection:** Capacity: 50000 Liquid Fuel Double Wall UST - Gasoline Tank Fuel Type: Active Status: Year of Installation: 2007 **Corrosion Protection:** 50000 Capacity: Tank Fuel Type: Liquid Fuel Double Wall UST - Gasoline Active Status: Year of Installation: 2007 **Corrosion Protection:** 50000 Capacity: Tank Fuel Type: Liquid Fuel Double Wall UST - Gasoline 2007 Year of Installation: **Corrosion Protection:** 25000 Capacity: Liquid Fuel Double Wall UST - Diesel Tank Fuel Type: Active Status: 2007 Year of Installation: **Corrosion Protection:** 25000 Capacity: Tank Fuel Type: Liquid Fuel Double Wall UST - Diesel W/88.2 8493227 CANADA INC 18 3 of 9 236.8 / 1.91 **FST** 12476 HWY 50 **BOLTON ON L7E 1M7** Instance No: 50740246 Cont Name: Instance Type: FS Liquid Fuel Tank Fuel Type: Gasoline Active Status: Capacity: 50000 Fiberglass (FRP) Tank Material: **Corrosion Protection:** Fiberglass Double Wall UST Tank Type: Install Year: 2007 Parent Facility Type: FS Gasoline Station - Self Serve FS Liquid Fuel Tank Facility Type:

18 4 of 9 W/88.2 236.8 / 1.91 8493227 CANADA INC 12476 HWY 50 FST

Order No: 20200206257

BOLTON ON L7E 1M7 50740244

Instance No: Cont Name:

Instance Type: FS Liquid Fuel Tank

Fuel Type:GasolineStatus:ActiveCapacity:50000

Tank Material:Fiberglass (FRP)Corrosion Protection:FiberglassTank Type:Double Wall UST

Install Year: 2007

Parent Facility Type: FS Gasoline Station - Self Serve FS Liquid Fuel Tank 18 5 of 9 W/88.2 236.8 / 1.91 8493227 CANADA INC 12476 HWY 50 BOLTON ON L7E 1M7 Instance No: Cont Name: Instance Type: FS Liquid Fuel Tank Fuel Type: Gasoline Status: Active Capacity: Tank Material: Corrosion Protection: Fiberglass Tank Type: Double Wall UST	FST
Instance No: 50740245 Cont Name: Instance Type: FS Liquid Fuel Tank Fuel Type: Gasoline Status: Active Capacity: 50000 Tank Material: Fiberglass (FRP) Corrosion Protection: Fiberglass	FST
Cont Name: Instance Type: FS Liquid Fuel Tank Fuel Type: Gasoline Status: Active Capacity: 50000 Tank Material: Fiberglass (FRP) Corrosion Protection: Fiberglass	
Instance Type: FS Liquid Fuel Tank Fuel Type: Gasoline Status: Active Capacity: 50000 Tank Material: Fiberglass (FRP) Corrosion Protection: Fiberglass	
Status:ActiveCapacity:50000Tank Material:Fiberglass (FRP)Corrosion Protection:Fiberglass	
Tank Material:Fiberglass (FRP)Corrosion Protection:Fiberglass	
Corrosion Protection: Fiberglass	
Install Year: 2007	
Parent Facility Type: FS Gasoline Station - Self Serve	
Facility Type: FS Liquid Fuel Tank	
18 6 of 9 W/88.2 236.8 / 1.91 8493227 CANADA INC 12476 HWY 50 BOLTON ON LTE 1M7	FST
Instance No: 50740248	
Cont Name:	
Instance Type: FS Liquid Fuel Tank Fuel Type: Diesel	
Fuel Type: Diesel Status: Active	
Capacity: 25000	
Tank Material: Fiberglass (FRP)	
Corrosion Protection: Fiberglass	
Tank Type: Double Wall UST	
Install Year: 2007	
Parent Facility Type: FS Gasoline Station - Self Serve Facility Type: FS Liquid Fuel Tank	
18 7 of 9 W/88.2 236.8 / 1.91 8493227 CANADA INC 12476 HWY 50 BOLTON ON L7E 1M7	FST
<i>Instance No:</i> 50740247	
Cont Name:	
Instance Type: FS Liquid Fuel Tank	
Fuel Type: Diesel	
Status: Active Capacity: 25000	
Capacity: 25000 Tank Material: Fiberglass (FRP)	
Corrosion Protection: Fiberglass	
Tank Type: Double Wall UST	
Install Year: 2007	
Parent Facility Type:FS Gasoline Station - Self ServeFacility Type:FS Liquid Fuel Tank	
18 8 of 9 W/88.2 236.8 / 1.91 12476 Highway 50	
Bolton ON	EHS
Order No:20140905001Nearest Intersection:Status:CMunicipality:	

Elev/Diff Site DB Map Key Number of Direction/

Y:

Records Distance (m) (m)

Custom Report ON Report Type: Client Prov/State: Report Date: 10-SEP-14 Search Radius (km): .25 05-SEP-14 -79.707697 Date Received: X:

Previous Site Name: Lot/Building Size: Additional Info Ordered:

W/88.2 18 9 of 9 236.8 / 1.91 12476 Hwy 50

Bolton ON L7E 1M7

Order No: 20181130041 Nearest Intersection: C

Municipality: Status: Standard Report Client Prov/State: Report Type:

ON 06-DEC-18 Report Date: Search Radius (km): .25 30-NOV-18 -79.708787 Date Received: X: Previous Site Name: Y: 43.857157

Lot/Building Size: Additional Info Ordered:

> 1 of 4 SSE/80.6 237.0 / 2.11 12420 Highway 50 South 19 CA Caledon ON

6081-4X3PVM Certificate #:

Application Year: 01 6/18/01 Issue Date: Industrial air Approval Type: Status: Approved

New Certificate of Approval Application Type:

Client Name: Cedar Hills Pontiac Buick Cadillac GMC Inc.

12420 Highway 50 South Client Address:

Client City: Caledon Client Postal Code: L7E 1M7

Project Description: The proponent seeks approval for the use and operation of one automotive paint spray booth, equipped with dry

type paint arrestors for overspray control and one natural gas fired air make-up unit, for the application of solvent based refinish coatings to repaired auto body components and complete vehicles. The spray booth will discharge

solvent vapours and combustion products to the atmosphere through one roof mounted stack.

Contaminants:

Emission Control: Panel Filter

2 of 4 SSE/80.6 237.0 / 2.11 Cedar Hills Pontiac Buick Cadillac GMC Inc. 19 **EBR**

12420 Highway 50 South Caledon Ontario L7E

43.856211

EHS

Order No: 20200206257

1M7 Caledon

ON

Decision Posted: EBR Registry No: IA01E0260 Ministry Ref No: 7183-4U7PJ6 **Exception Posted:**

Notice Type: Instrument Decision Section: Notice Stage: 800478217 Act 1: Notice Date: July 12, 2001 Act 2:

Proposal Date: February 23, 2001 Site Location Map:

Year: 2001

Instrument Type: (EPA s. 9) - Approval for discharge into the natural environment other than water (i.e. Air)

Off Instrument Name:

Posted By: Company Name: Cedar Hills Pontiac Buick Cadillac GMC Inc.

Site Address: Location Other: Proponent Name:

Proponent Address: 12420 Highway 50 South, Caledon Ontario, L7E 1M7

Comment Period:

URL:

Elev/Diff Site DB Map Key Number of Direction/ Records Distance (m) (m)

Site Location Details:

Additional Info Ordered:

4 of 4

19

12420 Highway 50 South Caledon Ontario L7E 1M7 Caledon

19 3 of 4 SSE/80.6 237.0 / 2.11 12420 Highway No. 50 South **EHS** Caledon ON

Order No: 20090330010 Nearest Intersection: Simona Drive to the south and George Bolton

Parkway to the north of site

Cedar Hills Pontiac Buick Cadillac GMC Inc.

ECA

Order No: 20200206257

Status: Municipality: Caledon Standard Report Client Prov/State: ON Report Type: Report Date: 4/7/2009 Search Radius (km): 0.25 -79.705707 Date Received: 3/30/2009 Y: 43.855899

Previous Site Name: Approx. 1.4 ha Lot/Building Size:

SSE/80.6

12420 Highway 50 South Caledon ON L7E 1M7

237.0 / 2.11

Approval No: 6081-4X3PVM **MOE District:** Halton-Peel Approval Date: 2001-06-18 City:

-79.70537 Status: Approved Longitude: 43.856 **ECA** Record Type: Latitude: Link Source: IDS Geometry X: SWP Area Name: Toronto Geometry Y:

Approval Type: **ECA-AIR** Project Type: **AIR**

12420 Highway 50 South Address:

Full Address:

Full PDF Link: https://www.accessenvironment.ene.gov.on.ca/instruments/7183-4U7PJ6-14.pdf

20 1 of 1 ENE/120.9 235.2 / 0.30 **WWIS** ON

7316556 Well ID: Data Entry Status: Yes

Construction Date: Data Src: 8/13/2018 Primary Water Use: Date Received: Sec. Water Use: Selected Flag: Yes Final Well Status: Abandonment Rec:

Water Type: Contractor: 7230 Casing Material: Form Version: 7

Z296903 Audit No: Owner: A253644 Street Name: Tag: Construction Method: **PEEL**

County: Elevation (m): Municipality: CALEDON TOWN (ALBION) Elevation Reliability: Site Info:

Depth to Bedrock: Lot: Well Depth: Concession: Overburden/Bedrock: Concession Name: Easting NAD83: Pump Rate:

Static Water Level: Northing NAD83: Flowing (Y/N): Zone:

UTM Reliability: Flow Rate: Clear/Cloudy:

Bore Hole Information

Bore Hole ID: 1007248679

DP2BR: Spatial Status: Code OB: Code OB Desc: Open Hole: Cluster Kind:

Date Completed: 7/10/2018

Remarks: Elevrc Desc:

Location Source Date:

Improvement Location Source: Improvement Location Method: Source Revision Comment:

Supplier Comment:

Elevation:

Elevrc:
Zone: 17
East83: 604051
North83: 4856862
Org CS: UTM83

UTMRC: 4
UTMRC Desc: 4
margin of error : 30 m - 100 m

Location Method: ww

21 1 of 1 N/104.3 239.6 / 4.69 lot 3 con 7 ON WWIS

Well ID: 4900367

Construction Date:

Primary Water Use: Livestock
Sec. Water Use: Domestic
Final Well Status: Water Supply

Water Type: Casing Material: Audit No: Tag:

Construction Method:

Elevation (m): Elevation Reliability: Depth to Bedrock: Well Depth:

Overburden/Bedrock:

Pump Rate: Static Water Level: Flowing (Y/N): Flow Rate:

Clear/Cloudy:

Data Entry Status:

Data Src: 1

Date Received: 2/7/1968 Selected Flag: Yes

Abandonment Rec:

Contractor: 3316 Form Version: 1

Owner: Street Name:

County: PEEL

Municipality: CALEDON TOWN (ALBION)

Site Info:

 Lot:
 003

 Concession:
 07

 Concession Name:
 CON

Easting NAD83: Northing NAD83:

Zone:

UTM Reliability:

Bore Hole Information

Bore Hole ID: 10315215

DP2BR: Spatial Status:

Code OB:

Code OB Desc: Overburden

Open Hole:

Cluster Kind:

Date Completed: 10/13/1967

Remarks: Elevrc Desc:

Location Source Date:

Improvement Location Source: Improvement Location Method: Source Revision Comment:

Supplier Comment:

Overburden and Bedrock

Materials Interval

Formation ID: 932029767

Elevation: 240.137435

Elevrc:

Zone: 17 **East83:** 603928.6 **North83:** 4856959

North83: Org CS:

UTMRC: 5

UTMRC Desc: margin of error : 100 m - 300 m

Order No: 20200206257

Location Method: p5

Layer: 3

Color:

General Color:

Mat1: 08

Most Common Material: FINE SAND

Mat2:

Other Materials:

Mat3:

Other Materials:

Formation Top Depth: 138
Formation End Depth: 148
Formation End Depth UOM: ft

Overburden and Bedrock

Materials Interval

Formation ID: 932029766

Layer: 2

Color:

General Color:

Mat1: 09

Most Common Material: MEDIUM SAND

Mat2: 06
Other Materials: SILT

Mat3:

Other Materials:

Formation Top Depth: 90
Formation End Depth: 138
Formation End Depth UOM: ft

Overburden and Bedrock

Materials Interval

Formation ID: 932029765

Layer: 1

Color:

General Color:

Mat1: 05

Most Common Material:CLAYMat2:11Other Materials:GRAVEL

Mat3:

Other Materials:
Formation Top Depth: 0
Formation End Depth: 90

Formation End Depth UOM: ft

Method of Construction & Well

<u>Use</u>

Method Construction ID:

Method Construction Code:

Method Construction: Cable Tool

Other Method Construction:

Pipe Information

Pipe ID: 10863785

Casing No:

Comment: Alt Name:

Construction Record - Casing

Casing ID: 930521304

Layer: 1
Material: 1
Open Hole or Material: STEEL

Depth From:

Depth To: 137
Casing Diameter: 5
Casing Diameter UOM: inch
Casing Depth UOM: ft

Construction Record - Screen

933358959 Screen ID: Layer: Slot: 010 Screen Top Depth: 137 Screen End Depth: 145 Screen Material: ft Screen Depth UOM: Screen Diameter UOM: inch Screen Diameter: 5

Results of Well Yield Testing

Pump Test ID: 994900367

Pump Set At:
Static Level: 112
Final Level After Pumping: 126
Recommended Pump Depth: 135
Pumping Rate: 2

Flowing Rate:

Recommended Pump Rate: 2
Levels UOM: ft
Rate UOM: GPM
Water State After Test Code: 2
Water State After Test: CLOUDY

Pumping Test Method: 1
Pumping Duration HR: 6
Pumping Duration MIN: 0
Flowing: N

Water Details

 Water ID:
 933788322

 Layer:
 1

 Kind Code:
 1

 Kind:
 FRESH

Water Found Depth: 138
Water Found Depth UOM: ft

Water Details

Water Found Depth UOM:

 Water ID:
 933788323

 Layer:
 2

 Kind Code:
 1

 Kind:
 FRESH

 Water Found Depth:
 140

Order No: 20200206257

ft

ESE/57.2 235.6 / 0.73 22 1 of 1 **WWIS BOLTON ON**

Well ID: 7172124

Construction Date:

Primary Water Use: Monitoring and Test Hole

Sec. Water Use:

Final Well Status: Test Hole

Water Type:

Casing Material:

Audit No: Z138896 A121005 Tag:

Construction Method: Elevation (m): Elevation Reliability: Depth to Bedrock: Well Depth: Overburden/Bedrock:

Pump Rate: Static Water Level: Flowing (Y/N): Flow Rate: Clear/Cloudy:

Data Entry Status:

Data Src:

Date Received: 11/22/2011 Selected Flag: Yes

Abandonment Rec:

7241 Contractor: Form Version: 7

Owner:

12435 PROVINCIAL ROUTE 50 Street Name:

County:

CALEDON TOWN (ALBION) Municipality:

Site Info: WKQ-004341

Lot: Concession: Concession Name: Easting NAD83: Northing NAD83: Zone: UTM Reliability:

Bore Hole Information

Bore Hole ID: 1003610419

DP2BR: Spatial Status: Code OB: Code OB Desc: Open Hole: Cluster Kind:

Date Completed: 10/25/2011

Remarks: Elevrc Desc:

Location Source Date:

Improvement Location Source: Improvement Location Method: Source Revision Comment: **Supplier Comment:**

Overburden and Bedrock

Materials Interval

1004091336 Formation ID:

Layer: 2 Color: 6

BROWN General Color: 05 Mat1: CLAY Most Common Material: Mat2: 06 Other Materials: SILT Mat3: 66 Other Materials: **DENSE** Formation Top Depth: 0.61 Formation End Depth: 3.1 Formation End Depth UOM: m

Overburden and Bedrock

Materials Interval

Formation ID: 1004091338 Elevation: 236.084915

Elevrc:

Zone: 17 East83: 604060 North83: 4856764 UTM83 Org CS: UTMRC:

UTMRC Desc: margin of error: 10 - 30 m

Order No: 20200206257

Location Method: wwr

4 Layer: Color: **GREY** General Color: 05 Mat1: Most Common Material: CLAY 06 Mat2: Other Materials: SILT Mat3: 85 Other Materials: SOFT Formation Top Depth: 4.57 Formation End Depth: 6.1 Formation End Depth UOM: m

Overburden and Bedrock

Materials Interval

Formation ID: 1004091335

Layer:

Color: 6

General Color: **BROWN** Mat1: 01 Most Common Material: FILL Mat2: 11 **GRAVEL** Other Materials: Mat3: LOOSE Other Materials: Formation Top Depth: 0 Formation End Depth: 0.61 Formation End Depth UOM: m

Overburden and Bedrock

Materials Interval

Formation ID: 1004091337

Layer: 3 Color: 2 **GREY** General Color: Mat1: 05 Most Common Material: CLAY Mat2: 06 SILT Other Materials: Mat3: 66 Other Materials: **DENSE** Formation Top Depth: 3.1 Formation End Depth: 4.57

Annular Space/Abandonment

Formation End Depth UOM:

Sealing Record

Plug ID: 1004091348

m

 Layer:
 3

 Plug From:
 2.74

 Plug To:
 6.1

 Plug Depth UOM:
 m

Annular Space/Abandonment

Sealing Record

Plug ID: 1004091346

Layer: 1 Plug From: 0

0.3 Plug To:

Plug Depth UOM: m

Annular Space/Abandonment

Sealing Record

Plug ID: 1004091347

2 Layer: Plug From: 0.3 Plug To: 2.74 Plug Depth UOM: m

Method of Construction & Well

<u>Use</u>

Method Construction ID: Method Construction Code:

Direct Push **Method Construction:**

Other Method Construction:

Pipe Information

Alt Name:

Pipe ID: 1004091334

0 Casing No: Comment:

Construction Record - Casing

Casing ID: 1004091341

Layer: 1 Material: 5

PLASTIC Open Hole or Material:

Depth From: 0 Depth To: 3.1 Casing Diameter: 5.2 Casing Diameter UOM: cm Casing Depth UOM:

Construction Record - Screen

Screen ID: 1004091342

Layer: 10 Slot: Screen Top Depth: 3.1 Screen End Depth: 6.1 Screen Material: 5 Screen Depth UOM: m Screen Diameter UOM: cm 6.03 Screen Diameter:

Hole Diameter

Hole ID: 1004091339 Diameter: 15.24 Depth From: 0 Depth To: 6.1 Hole Depth UOM: m Hole Diameter UOM: cm

Map Key Number of Direction/ Elev/Diff Site DB

PO Box No:

Records Distance (m) (m)

ON2673676

SW/153.1

Princess Auto Ltd. 8865 GEORGE BOLTON PKWY

BOLTON ON LITE 2GS

GEN

Order No: 20200206257

BOLTON ON L7E 2G8

Status: Registered Country: Canada

239.7 / 4.80

Approval Years: As of Oct 2019 Choice of Contact:
Contam. Facility: Co Admin:
MHSW Facility: Phone No Admin:

SIC Code: SIC Description:

23

Generator No:

1 of 1

Detail(s)

Waste Class: 221 I
Waste Class Desc: Light fuels
Waste Class: 269 T

Waste Class Desc: Organic non-halogenated pesticide and herbicide wastes

Waste Class: 213 |

Waste Class Desc: Petroleum distillates

Waste Class: 146 T

Waste Class Desc: Other specified inorganic sludges, slurries or solids

Waste Class: 148 A

Waste Class Desc: Misc. wastes and inorganic chemicals

Waste Class: 331

Waste Class Desc: Waste compressed gases including cylinders

Waste Class: 252 L

Waste Class Desc: Waste crankcase oils and lubricants

Waste Class: 242 T

Waste Class Desc: Halogenated pesticides and herbicides

Waste Class: 145 L

Waste Class Desc: Wastes from the use of pigments, coatings and paints

Waste Class: 212 L

Waste Class Desc: Aliphatic solvents and residues

Waste Class: 263 I

Waste Class Desc: Misc. waste organic chemicals

Waste Class: 262 L

Waste Class Desc: Detergents and soaps

Waste Class: 263 A

Waste Class Desc: Misc. waste organic chemicals

Waste Class: 331 L

Waste Class Desc: Waste compressed gases including cylinders

Waste Class: 212 |

Waste Class Desc: Aliphatic solvents and residues

Waste Class: 145 l

Waste Class Desc: Wastes from the use of pigments, coatings and paints

Waste Class: 263 L

Waste Class Desc: Misc. waste organic chemicals

24 1 of 1 ESE/45.5 236.0 / 1.04 lot 3 con 7 WWIS

Well ID: 4903187

Construction Date:
Primary Water Use: Not

Primary Water Use: Not Used Sec. Water Use: 0

Sec. water use:

Final Well Status: Abandoned-Quality

Water Type: Casing Material: Audit No: Tag:

Construction Method: Elevation (m): Elevation Reliability: Depth to Bedrock:

. Well Depth: Overburden/F

Overburden/Bedrock: Pump Rate: Static Water Level: Flowing (Y/N): Flow Rate: Clear/Cloudy: Data Entry Status:

Data Src:

Date Received: 4/11/1969
Selected Flag: Yes
Abandonment Rec:

Contractor: 4813 Form Version: 1 Owner:

Street Name:

County: PEE

Municipality: CALEDON TOWN (ALBION)

Site Info:

 Lot:
 003

 Concession:
 07

 Concession Name:
 CON

Easting NAD83: Northing NAD83: Zone: UTM Reliability:

Bore Hole Information

Bore Hole ID: 10318027 **DP2BR:** 156

Spatial Status:

Code OB:

Code OB Desc: Bedrock

Open Hole: Cluster Kind:

Date Completed: 2/24/1969

Remarks: Elevrc Desc:

Location Source Date:

Improvement Location Source: Improvement Location Method: Source Revision Comment: Supplier Comment:

Overburden and Bedrock

Materials Interval

Formation ID: 932040688

Layer: 1 **Color:** 6

General Color: BROWN Mat1: 05
Most Common Material: CLAY

Mat2:

Other Materials:

Mat3:

Other Materials:

Formation Top Depth: 0
Formation End Depth: 18
Formation End Depth UOM: ft

Overburden and Bedrock

Materials Interval

Elevation: 236.165313

Elevrc: Zone:

East83: 604064.6
North83: 4856743

Org CS:

UTMRC: 4

UTMRC Desc: margin of error : 30 m - 100 m

Order No: 20200206257

Location Method:

Formation ID: 932040690

Layer: 3

Color: General Color:

Mat1: 09

Most Common Material: MEDIUM SAND

Mat2: 06
Other Materials: SILT

Mat3:

Other Materials:

Formation Top Depth: 145
Formation End Depth: 156
Formation End Depth UOM: ft

Overburden and Bedrock

Materials Interval

Formation ID: 932040691

4

Layer:

Color:

General Color:

Mat1: 17
Most Common Material: SHALE

Mat2:

Other Materials:

Mat3:

Other Materials:

Formation Top Depth: 156
Formation End Depth: 167
Formation End Depth UOM: ft

Overburden and Bedrock

Materials Interval

Formation ID: 932040689

 Layer:
 2

 Color:
 3

 General Color:
 BLUE

 Mat1:
 05

 Most Common Material:
 CLAY

Mat2:

Other Materials:

Mat3:

Other Materials:

Formation Top Depth: 18
Formation End Depth: 145
Formation End Depth UOM: ft

Method of Construction & Well

<u>Use</u>

Method Construction ID:

Method Construction Code: 1

Method Construction: Cable Tool

Other Method Construction:

Pipe Information

Pipe ID: 10866597

Casing No:

Comment: Alt Name:

DB Number of Direction/ Elev/Diff Site Map Key Records Distance (m) (m)

Construction Record - Casing

Casing ID: 930525416

Layer:

Material:

Open Hole or Material:

Depth From: Depth To:

Casing Diameter: 6 inch Casing Diameter UOM: Casing Depth UOM: ft

Results of Well Yield Testing

994903187 Pump Test ID:

Pump Set At: 132 Static Level: Final Level After Pumping: 135 Recommended Pump Depth: Pumping Rate: 10

Flowing Rate:

Recommended Pump Rate:

ft Levels UOM: Rate UOM: **GPM** Water State After Test Code: 2 Water State After Test: **CLOUDY** Pumping Test Method: **Pumping Duration HR:** 12 **Pumping Duration MIN:** 0 Flowing: Ν

Water Details

933791203 Water ID:

Layer: Kind Code:

Kind: **FRESH** Water Found Depth: 145 Water Found Depth UOM: ft

25 1 of 1 SW/153.6 238.9 / 4.01 8865 George Bolton Parkway **EHS** Bolton ON L7E 2Y4

Order No: 20190110009

Status: С

Standard Report Report Type: Report Date: 15-JAN-19 Date Received: 10-JAN-19

Previous Site Name: Lot/Building Size: Additional Info Ordered: Municipality: Client Prov/State: ON

Search Radius (km): .25

Nearest Intersection:

X: -79.707665 Y: 43.856217

RST

Order No: 20200206257

1 of 13 ESE/45.5 235.9 / 1.00 SHAMROCK GAS BAR 26 12393 HWY 50

BOLTON ON L7E 1M3

Headcode: 01186800

SERVICE STATIONS-GASOLINE, OIL & NATURAL GAS Headcode Desc:

Phone: List Name:

Number of Direction/ Elev/Diff Site DB Map Key Records Distance (m) (m)

Description:

235.9 / 1.00 26 2 of 13 ESE/45.5 1192981 ONTARIO LTD O/A SHAMROCK

PETROLEUM 12393 HWY 50 **BOLTON ON**

FSTH

License Issue Date: 4/29/2005 Tank Status: Licensed Tank Status As Of: August 2007 Operation Type: Retail Fuel Outlet

Facility Type: Gasoline Station - Full Serve

--Details--

Status: Active Year of Installation: 1985 **Corrosion Protection:**

Capacity:

Liquid Fuel Single Wall UST - Gasoline Tank Fuel Type:

Active Status: 1985 Year of Installation:

Corrosion Protection:

22730 Capacity:

Tank Fuel Type: Liquid Fuel Single Wall UST - Gasoline

Active Status: 1985 Year of Installation:

Corrosion Protection:

Capacity: 22730

Liquid Fuel Single Wall UST - Gasoline Tank Fuel Type:

Status: Active Year of Installation: 1985

Corrosion Protection:

Capacity:

Tank Fuel Type: Liquid Fuel Single Wall UST - Gasoline

Status: Active Year of Installation: 1985

Corrosion Protection:

Capacity:

Tank Fuel Type: Liquid Fuel Single Wall UST - Diesel

26 3 of 13 ESE/45.5 235.9 / 1.00 Diamond Towing, 2017369 Ontario Inc. SPL <UNOFFICIAL>

12393 REGIONAL ROAD 50<UNOFFICIAL>

Order No: 20200206257

Caledon ON

Ref No: 1258-67TKVW Discharger Report: Oil

Site No: Material Group: Incident Dt: 12/19/2004 Health/Env Conseq:

Client Type:

Incident Cause: Other Transport Accident Sector Type: Other Motor Vehicle Incident Event: Agency Involved:

Nearest Watercourse: Contaminant Code: 13 **Contaminant Name: DIESEL FUEL** Site Address:

Contaminant Limit 1: Site District Office: Halton-Peel

Site Postal Code: Contam Limit Freg 1: Contaminant UN No 1: Site Region:

Central Not Anticipated Site Municipality: Caledon Environment Impact:

Year:

Direction/ Elev/Diff Site DB Map Key Number of Records Distance (m) (m)

Soil Contamination Nature of Impact:

Site Lot: Receiving Medium: Land Site Conc: Receiving Env: Northing: MOE Response: Easting:

Dt MOE Arvl on Scn: Site Geo Ref Accu: 12/19/2004 MOE Reported Dt: Site Map Datum: Dt Document Closed: SAC Action Class:

Equipment/Vehicles Incident Reason: Source Type:

Site Name: 12393 REGIONAL ROAD 50<UNOFFICIAL> Site County/District:

Site Geo Ref Meth: Incident Summary: Diamond Towing, diesel to gravel Contaminant Qty:

1192981 ONTARIO LTD O/A SHAMROCK 26 4 of 13 ESE/45.5 235.9 / 1.00 **FSTH**

PETROLEUM 12393 HWY 50 **BOLTON ON**

Spill to Land

Order No: 20200206257

License Issue Date: 4/29/2005 9:39:00 AM

Tank Status: Licensed December 2008 Tank Status As Of: Operation Type: Retail Fuel Outlet

Gasoline Station - Full Serve Facility Type:

--Details--

Active Status: Year of Installation: 1985

Corrosion Protection:

22730 Capacity:

Liquid Fuel Single Wall UST - Gasoline Tank Fuel Type:

Status: Active Year of Installation: 1985

Corrosion Protection:

Capacity:

Tank Fuel Type: Liquid Fuel Single Wall UST - Gasoline

Status: Active Year of Installation: 1985

Corrosion Protection:

Capacity:

Tank Fuel Type: Liquid Fuel Single Wall UST - Gasoline

Active Status: Year of Installation: 1985

Corrosion Protection:

Capacity:

Tank Fuel Type: Liquid Fuel Single Wall UST - Gasoline

Status: Active Year of Installation: 1985

Corrosion Protection:

Capacity: 22730

Tank Fuel Type: Liquid Fuel Single Wall UST - Diesel

5 of 13 ESE/45.5 12393 HIGHWAY 50 26 235.9 / 1.00 HINC **BOLTON ON**

External File Num: FS INC 0810-06001

Discovery of a Petroleum Product Fuel Occurrence Type:

Elev/Diff Site DB Map Key Number of Direction/ Records Distance (m) (m)

10/15/2008 Date of Occurrence: Fuel Type Involved: Gasoline

Completed - Level 2 Root Cause Not Established(End) Status Desc:

Job Type Desc: Incident/Near-Miss Occurrence (FS) Oper. Type Involved: Retail Fuel Station (FS, SS, Multifunctional)

Service Interruptions: Property Damage: No

Fuel Life Cycle Stage: Storage and Dispensing Root Cause:

Reported Details: Shamrock Petroleum Unknown Fuel Category: Incident Occurrence Type:

Safety Authorities (MOL, ESA, Insurers, etc.) Affiliation:

County Name: Peel

Approx. Quant. Rel: Nearby body of water: Enter Drainage Syst.: Approx. Quant. Unit: **Environmental Impact:**

> 12393 HIGHWAY 50 26 6 of 13 ESE/45.5 235.9 / 1.00

BOLTON ON

HINC

GEN

Order No: 20200206257

FS INC 0612-04234 External File Num: Pipeline Strike Fuel Occurrence Type: Date of Occurrence: 10/16/2006 Natural Gas Fuel Type Involved:

Completed - Causal Analysis(End) Status Desc: Job Type Desc: Incident/Near-Miss Occurrence (FS) Retail Fuel Station (FS, SS, Multifunctional) Oper. Type Involved:

Service Interruptions: Yes Property Damage: No

Fuel Life Cycle Stage: Storage and Dispensing

Root Cause: Root Cause: Equipment/Material/Component:No Procedures:Yes Maintenance:No Design:No Training:

Yes Management: Yes Human Factors: Yes

Reported Details:

Gaseous Fuel Fuel Category: Occurrence Type: Incident

Industry Stakeholder (Licensee/Registration/Certificate Holder, Facility Owner, etc.) Affiliation:

County Name: Peel

Approx. Quant. Rel: Nearby body of water: Enter Drainage Syst.: Approx. Quant. Unit: Environmental Impact:

> ESE/45.5 235.9 / 1.00 Diamond Towing & Float Service Inc

12393 Hiway 50 **Bolton ON L7E 1M3**

Generator No: ON3276724 PO Box No: Status:

Country: Approval Years: 2010 Choice of Contact: Contam. Facility: Co Admin: MHSW Facility: Phone No Admin:

SIC Code: 488410

7 of 13

SIC Description: Motor Vehicle Towing

Detail(s)

26

Waste Class: 221

Map Key	Number of Records	Direction/ Distance (m)	Elev/Diff (m)	Site	DB
Waste Class	Desc:	LIGHT FUELS			
26	8 of 13	ESE/45.5	235.9 / 1.00	1192981 ONTARIO LTD O/A SHAMROCK PETROLEUM 12393 HWY 50 BOLTON ON L7E 5T4	FST
Instance No Cont Name:	=	11168679			
Instance Typ		FS Liquid Fuel Tan	k		
Fuel Type:		Gasoline			
Status:		Active			
Capacity:		22700			
Tank Materia		Steel			
Corrosion P	rotection:	Sacrificial anode	Mall LIST		
Tank Type: Install Year:		Liquid Fuel Single \ 1980	Wall UST		
Parent Facil Facility Type	ity Type:		ATION - FULL SERVE		
<u>26</u>	9 of 13	ESE/45.5	235.9 / 1.00	1192981 ONTARIO LTD O/A SHAMROCK PETROLEUM 12393 HWY 50 BOLTON ON L7E 5T4	FST
Instance No		11168699			
Cont Name:		11100000			
Instance Typ		FS Liquid Fuel Tan	k		
Fuel Type:		Gasoline			
Status:		Active			
Capacity: Tank Materia	al:	22700 Steel			
		Sacrificial anode			
Corrosion Protection: Tank Type:		Liquid Fuel Single \	Wall UST		
Install Year:		1980			
Parent Facil		FS GASOLINE STA	ATION - FULL SERVE		
Facility Type	e <i>:</i>				
26	10 of 13	ESE/45.5	235.9 / 1.00	1192981 ONTARIO LTD O/A SHAMROCK PETROLEUM 12393 HWY 50 BOLTON ON L7E 5T4	FST
Instance No		11168719			
Cont Name: Instance Typ Fuel Type:		FS Liquid Fuel Tan Diesel	k		
Status:		Active			
Capacity:		22700			
Tank Materia		Steel			
Corrosion Protection: Tank Type: Install Year: Parent Facility Type: Facility Type:		Sacrificial anode Liquid Fuel Single \	Nall IIcN		
		1980	rvali 001		
		FS GASOLINE STA	ATION - FULL SERVE		
<u>26</u>	11 of 13	ESE/45.5	235.9 / 1.00	1192981 ONTARIO LTD O/A SHAMROCK PETROLEUM 12393 HWY 50	FST
				BOLTON ON L7E 5T4	

Elev/Diff Site DB Map Key Number of Direction/ Records Distance (m) (m)

Instance No: 11168661

Cont Name:

Instance Type: FS Liquid Fuel Tank

Fuel Type: Gasoline Status: Active 22700 Capacity: Tank Material: Steel

Sacrificial anode **Corrosion Protection:**

Liquid Fuel Single Wall UST Tank Type:

Install Year:

FS GASOLINE STATION - FULL SERVE Parent Facility Type:

Facility Type:

12 of 13 ESE/45.5 235.9 / 1.00 1192981 ONTARIO LTD O/A SHAMROCK 26

PETROLEUM 12393 HWY 50 **BOLTON ON L7E 5T4** **FST**

Order No: 20200206257

11168643 Instance No:

Cont Name:

Instance Type: FS Liquid Fuel Tank

Fuel Type: Gasoline Status: Active Capacity: 22700 Tank Material: Steel

Corrosion Protection: Sacrificial anode

Liquid Fuel Single Wall UST Tank Type:

Install Year:

Parent Facility Type: FS GASOLINE STATION - FULL SERVE

Facility Type:

13 of 13 ESE/45.5 235.9 / 1.00 12393 Highway 50 26 SPL Caledon ON L7E 1M3

5087-BBBFAS Ref No: 7593-B4B2NP Site No:

Incident Dt: 4/16/2019 Year: Incident Cause: Incident Event:

Contaminant Code: Contaminant Name: Contaminant Limit 1: Contam Limit Freg 1: Contaminant UN No 1: **Environment Impact:** Nature of Impact: Receiving Medium: Receiving Env: MOE Response: Dt MOE Arvl on Scn:

4/16/2019 **MOE** Reported Dt:

Dt Document Closed: Incident Reason:

Site Name: 12393 Hwy 50

Site County/District: Regional Municipality of Peel

Site Geo Ref Meth: NA Incident Summary:

Contaminant Qty:

TSSA file

Discharger Report: Material Group: Health/Env Conseq: Client Type: Sector Type:

Agency Involved: Nearest Watercourse:

Site Address: 12393 Highway 50 Halton-Peel Site District Office: Site Postal Code: L7E 1M3 Site Region: Central Caledon Site Municipality:

Site Lot:

Site Conc: NA Northing: NA Easting: NA Site Geo Ref Accu: NA Site Map Datum: NA

SAC Action Class: Source Type:

1 of 1 ESE/23.7 235.9 / 0.95 27 **WWIS** ON

Well ID: 7168757 Data Entry Status: Yes Construction Date: Data Src: Primary Water Use: Date Received: 9/16/2011 Sec. Water Use: Selected Flag: Yes

Final Well Status: Abandonment Rec: 6607 Water Type: Contractor: Casing Material: Form Version: 5

M06523 Audit No: Owner: A094856 Street Name: Tag:

Construction Method: County: Municipality: CALEDON TOWN (ALBION) Elevation (m): Elevation Reliability: Site Info: Depth to Bedrock: Lot:

Well Depth: Concession: Overburden/Bedrock: Concession Name: Pump Rate: Easting NAD83: Static Water Level: Northing NAD83: Flowing (Y/N): Zone: Flow Rate: **UTM Reliability:**

Bore Hole Information

Improvement Location Method: Source Revision Comment: Supplier Comment:

Clear/Cloudy:

236.306442 Bore Hole ID: 1003568090 Elevation:

DP2BR: Elevrc: Spatial Status: Zone: 17 Code OB: 604060 East83: Code OB Desc: North83: 4856717

Open Hole: Org CS: UTM83 Cluster Kind: **UTMRC**: Date Completed: 3/9/2010 UTMRC Desc: margin of error: 10 - 30 m

Remarks: Location Method:

Elevrc Desc: Location Source Date: Improvement Location Source:

NNW/59.7 lot 3 con 7 28 1 of 1 240.9 / 5.95 **WWIS** ON

Order No: 20200206257

Well ID: 4904191 Data Entry Status: Construction Date: Data Src:

Primary Water Use: Domestic Date Received: 10/3/1973 Sec. Water Use: Selected Flag: Yes

Water Supply Final Well Status: Abandonment Rec: Water Type: Contractor: 4406 Casing Material: Form Version:

Audit No: Owner: Tag: Street Name: Construction Method: PEEL County:

Elevation (m): Municipality: CALEDON TOWN (ALBION) Elevation Reliability: Site Info: Depth to Bedrock: Lot: 003

Well Depth: Concession: 07 CON Overburden/Bedrock: Concession Name:

Pump Rate: Easting NAD83:

Static Water Level: Northing NAD83: Flowing (Y/N): Zone:

Flow Rate: Clear/Cloudy: UTM Reliability:

Order No: 20200206257

Bore Hole Information

Bore Hole ID: 10318979 **Elevation:** 240.416763

 DP2BR:
 Elevrc:

 Spatial Status:
 Zone:
 17

 Code OB:
 0
 East83:
 603848.6

 Code OB Desc:
 Overburden
 North83:
 4856975

Open Hole: Org CS:

 Cluster Kind:
 UTMRC:
 4

 Date Completed:
 9/10/1973
 UTMRC Desc:
 margin of error : 30 m - 100 m

Remarks: Location Method:
Elevrc Desc:

Overburden and Bedrock

Location Source Date: Improvement Location Source: Improvement Location Method: Source Revision Comment: Supplier Comment:

Materials Interval

Formation ID: 932044662

 Layer:
 1

 Color:
 2

 General Color:
 GREY

 Mat1:
 05

 Most Common Material:
 CLAY

Mat2:

Other Materials:

Mat3:

Other Materials:

Formation Top Depth: 0
Formation End Depth: 171
Formation End Depth UOM: ft

Overburden and Bedrock

Materials Interval

Formation ID: 932044663

 Layer:
 2

 Color:
 3

 General Color:
 BLUE

 Mat1:
 11

 CORACTOR
 CORACTOR

Most Common Material: GRAVEL

Mat2:

Other Materials:

Mat3:

Other Materials:

Formation Top Depth: 171
Formation End Depth: 177
Formation End Depth UOM: ft

Method of Construction & Well

<u>Use</u>

Method Construction ID:

Method Construction Code: 1

Method Construction: Cable Tool

Other Method Construction:

Pipe Information

 Pipe ID:
 10867549

 Casing No:
 1

Comment: Alt Name:

Construction Record - Casing

Casing ID: 930526713

Layer: 1
Material: 1

Open Hole or Material: STEEL

Depth From:

Depth To:177Casing Diameter:6Casing Diameter UOM:inchCasing Depth UOM:ft

Results of Well Yield Testing

Pump Test ID: 994904191

2

Pump Set At:
Static Level: 70
Final Level After Pumping: 170
Recommended Pump Depth: 176

Pumping Rate:

Flowing Rate:
Recommended Pump Rate:
Levels UOM:
Rate UOM:
Water State After Test Code:

1

Flowing Rate:
2
ft
GPM
1

Water State After Test: CLEAR
Pumping Test Method: 2
Pumping Duration HR: 12
Pumping Duration MIN: 0
Flowing: N

Draw Down & Recovery

Pump Test Detail ID:934258071Test Type:Draw Down

Test Duration: 15
Test Level: 95
Test Level UOM: ft

Draw Down & Recovery

Pump Test Detail ID:934532602Test Type:Draw DownTest Duration:30

Test Level: 115
Test Level UOM: ft

Draw Down & Recovery

 Pump Test Detail ID:
 934786736

 Test Type:
 Draw Down

 Test Duration:
 45

 Test Level:
 140

Test Level UOM:

Draw Down & Recovery

Pump Test Detail ID: 935042899 Draw Down Test Type: Test Duration: 165 Test Level: Test Level UOM: ft

ft

Water Details

Water ID: 933792223 Layer: Kind Code:

FRESH Kind: Water Found Depth: 177 Water Found Depth UOM:

1 of 1 E/87.9 234.8 / -0.07 lot 4 con 7 29 **WWIS**

4903715 Well ID: Construction Date: Primary Water Use: Domestic

Sec. Water Use:

Final Well Status: Water Supply Water Type:

Casing Material: Audit No: Tag:

Construction Method: Elevation (m): Elevation Reliability: Depth to Bedrock:

Well Depth: Overburden/Bedrock: Pump Rate: Static Water Level: Flowing (Y/N):

Data Entry Status:

Data Src:

Date Received: 12/13/1971

Selected Flag: Yes

Abandonment Rec: Contractor:

5206 Form Version:

Owner: Street Name:

PEEL County:

CALEDON TOWN (ALBION) Municipality:

Site Info:

Lot: 004 07 Concession: Concession Name: CON

Easting NAD83: Northing NAD83:

Zone:

UTM Reliability:

Bore Hole Information

10318548 Bore Hole ID: Elevation: 235.774047

DP2BR:

Flow Rate: Clear/Cloudy:

Spatial Status: Code OB:

Code OB Desc: Overburden

Open Hole:

Cluster Kind:

Date Completed: 11/12/1971

Remarks: Elevrc Desc:

Location Source Date:

Improvement Location Source: Improvement Location Method: Source Revision Comment:

Supplier Comment:

Elevrc:

Zone: 17 East83: 604094.6 North83: 4856773

Org CS:

UTMRC:

UTMRC Desc: margin of error: 30 m - 100 m

Order No: 20200206257

Location Method:

Overburden and Bedrock

Materials Interval

Formation ID: 932042794

Layer: 3

Color:

General Color:

Mat1: 09

Most Common Material: MEDIUM SAND

Mat2:

Other Materials:

Mat3:

Other Materials:

Formation Top Depth: 159
Formation End Depth: 165
Formation End Depth UOM: ft

Overburden and Bedrock

Materials Interval

Formation ID: 932042793

 Layer:
 2

 Color:
 3

 General Color:
 BLUE

 Mat1:
 05

 Most Common Material:
 CLAY

 Mat2:
 06

 Other Materials:
 SILT

Mat3:

Other Materials:

Formation Top Depth: 35
Formation End Depth: 159
Formation End Depth UOM: ft

Overburden and Bedrock

Materials Interval

Formation ID: 932042792

Layer:

 Color:
 6

 General Color:
 BROWN

 Mat1:
 05

 Most Common Material:
 CLAY

Mat2:

Other Materials:

Mat3:

Other Materials:

Formation Top Depth: 0
Formation End Depth: 35
Formation End Depth UOM: ft

Method of Construction & Well

<u>Use</u>

Method Construction ID:

Method Construction Code: 1

Method Construction: Cable Tool

Other Method Construction:

Pipe Information

 Pipe ID:
 10867118

 Casing No:
 1

Comment: Alt Name:

Construction Record - Casing

Casing ID: 930526131

Layer: 1
Material: 1
Open Hole or Material: STEEL

Depth From:

Casing Depth UOM:

Depth To: 161
Casing Diameter: 5
Casing Diameter UOM: inch

Construction Record - Screen

Screen ID: 933359419

ft

 Layer:
 1

 Slot:
 010

 Screen Top Depth:
 161

 Screen End Depth:
 165

 Screen Material:
 165

Screen Depth UOM: ft Screen Diameter UOM: inch Screen Diameter: 4

Results of Well Yield Testing

Pump Test ID: 994903715

Pump Set At:

Static Level:115Final Level After Pumping:145Recommended Pump Depth:160Pumping Rate:10

Flowing Rate:

Recommended Pump Rate:

Levels UOM:
Rate UOM:
Water State After Test Code:

Water State After Test:
CLEAR
Pumping Test Method:
Pumping Duration HR:
Pumping Duration MIN:

Flowing:

Recommended Pump Rate:
8
CHEAR
CHEAR
0
CH

Draw Down & Recovery

 Pump Test Detail ID:
 934531433

 Test Type:
 Recovery

 Test Duration:
 30

 Test Level:
 115

 Test Level UOM:
 ft

Draw Down & Recovery

 Pump Test Detail ID:
 935050489

 Test Type:
 Recovery

 Test Duration:
 60

 Test Level:
 115

 Test Level UOM:
 ft

Draw Down & Recovery

 Pump Test Detail ID:
 934785574

 Test Type:
 Recovery

 Test Duration:
 45

 Test Level:
 115

 Test Level UOM:
 ft

Draw Down & Recovery

 Pump Test Detail ID:
 934256905

 Test Type:
 Recovery

 Test Duration:
 15

 Test Level:
 115

 Test Level UOM:
 ft

Water Details

 Water ID:
 933791759

 Layer:
 1

 Kind Code:
 1

 Kind:
 FRESH

 Water Found Depth:
 151

 Water Found Depth UOM:
 ft

30 1 of 1 ENE/159.1 235.8 / 0.91 12435 50 Hwy Caledon ON L7E1M3

239.9 / 4.94

235.3 / 0.35

 Order No:
 20171031083

 Status:
 C

Report Type: Standard Report Report Date: 07-NOV-17
Date Received: 31-OCT-17

Previous Site Name: Lot/Building Size: Additional Info Ordered:

31

Nearest Intersection:
Municipality:
Client Prov/State:
Search Radius (km):
25
27
27
270484

X: -79.704841 **Y:** 43.857677

EHS

WWIS

Order No: 20200206257

der No: 20140723039

1 of 1

Order No: 20 Status: C

Report Type: Standard Report Report Date: 30-JUL-14
Date Received: 23-JUL-14

Previous Site Name: Lot/Building Size: Additional Info Ordered: Caledon ON L7E1M7

Nearest Intersection:
Municipality:

12532 50 Hwy

Client Prov/State: ON Search Radius (km): .25

X: -79.709132 **Y**: 43.857788

Well ID: 4909892

1 of 1

Construction Date:

Primary Water Use: Commerical

Sec. Water Use:

32

Final Well Status: Water Supply

Water Type: Casing Material: BOLTON ON

Data Entry Status:
Data Src:

lot 2 con 7

Date Received: 9/16/2005 Selected Flag: Yes

Abandonment Rec:

Contractor: 7143 Form Version: 3

ESE/63.8

WNW/58.3

Audit No: Z15126 **Tag:** A015065

Construction Method: Elevation (m): Elevation Reliability: Depth to Bedrock: Well Depth: Overburden/Bedrock:

Overburden/Bedrock: Pump Rate: Static Water Level:

Flowing (Y/N): Flow Rate: Clear/Cloudy: Owner:

Street Name: 12393 50 HWY

County: PEEL

Municipality: CALEDON TOWN (ALBION)

Site Info:

 Lot:
 002

 Concession:
 07

 Concession Name:
 CON

Easting NAD83: Northing NAD83: Zone: UTM Reliability:

Bore Hole Information

Bore Hole ID: 11323625

DP2BR: Spatial Status:

Code OB: Code OB Desc:

Code OB Desc:
No formation data
Open Hole:

Cluster Kind:

Date Completed: 7/3/2005

Remarks: Elevrc Desc:

Location Source Date:

Improvement Location Source: Improvement Location Method: Source Revision Comment: Supplier Comment:

Pipe Information

Pipe ID: 11338480

Casing No: Comment: Alt Name:

Construction Record - Casing

 Casing ID:
 930866676

 Layer:
 1

 Material:
 1

 Open Hole or Material:
 STEEL

 Depth From:
 0

 Depth To:
 1 21

Depth To:1.21Casing Diameter:12.7Casing Diameter UOM:cmCasing Depth UOM:m

4905188

Construction Date:
Primary Water Use: Domestic

1 of 1

Sec. Water Use: 0

Final Well Status: Water Supply Water Type:

Water Type: Casing Material: Audit No: 240.9 / 5.95

.95 lot 3 con 7 ON

Data Entry Status:

Data Src:

Date Received: 8/22/1977 Selected Flag: Yes

Abandonment Rec:

Contractor: 3108 Form Version: 1

Owner:

Elevation: 235.59793

Elevro:

Zone: 17
East83: 604104
North83: 4856730
Org CS: UTM83
UTMRC: 4

UTMRC Desc: margin of error: 30 m - 100 m

Location Method: www

WWIS

Order No: 20200206257

NNW/77.0

34

Well ID:

Tag: Construction Method:

Elevation (m): Elevation Reliability: Depth to Bedrock:

Well Depth: Overburden/Bedrock:

Pump Rate: Static Water Level: Flowing (Y/N): Flow Rate: Clear/Cloudy: Street Name:

County: PEEL

Municipality: CALEDON TOWN (ALBION)

Site Info:

 Lot:
 003

 Concession:
 07

 Concession Name:
 CON

Easting NAD83: Northing NAD83: Zone:

UTM Reliability:

Bore Hole Information

Bore Hole ID: 10319943 **DP2BR:** 188

Spatial Status:

Code OB:

Code OB Desc: Bedrock Open Hole:

Cluster Kind:

Date Completed: 6/2/1977

Remarks: Elevrc Desc:

Location Source Date:

Improvement Location Source: Improvement Location Method: Source Revision Comment:

Supplier Comment:

Elevation: 240.57225 Elevrc:

Zone: 17

East83: 603834.6 North83: 4857013

Org CS: UTMRC:

UTMRC: 4

UTMRC Desc: margin of error: 30 m - 100 m

Order No: 20200206257

Location Method: p4

Overburden and Bedrock

Materials Interval

Formation ID: 932048959

 Layer:
 1

 Color:
 8

 General Color:
 BLACK

 Mat1:
 02

 Most Common Material:
 TOPSOIL

Mat2:

Other Materials:

Mat3:

Other Materials:
Formation Top Depth: 0
Formation End Depth: 3

Formation End Depth UOM:

Overburden and Bedrock

Materials Interval

Formation ID: 932048960

 Layer:
 2

 Color:
 5

 General Color:
 YELLOW

Mat1:05Most Common Material:CLAYMat2:81

Other Materials: SANDY

Mat3:

Other Materials:

Formation Top Depth: 3
Formation End Depth: 31

Formation End Depth UOM:

Overburden and Bedrock

Materials Interval

Formation ID: 932048966

ft

Layer: 8

Color:

General Color:

Mat1:28Most Common Material:SANDMat2:11Other Materials:GRAVEL

Mat3:

Other Materials:

Formation Top Depth: 158
Formation End Depth: 165
Formation End Depth UOM: ft

Overburden and Bedrock

Materials Interval

Formation ID: 932048968

 Layer:
 10

 Color:
 3

 General Color:
 BLUE

 Mat1:
 17

 Most Common Material:
 SHALE

Mat2:

Other Materials:

Mat3:

Other Materials:

Formation Top Depth: 188
Formation End Depth: 210
Formation End Depth UOM: ft

Overburden and Bedrock

Materials Interval

Formation ID: 932048967

 Layer:
 9

 Color:
 3

 General Color:
 BLUE

 Mat1:
 05

 Most Common Material:
 CLAY

 Mat2:
 85

 Other Materials:
 SOFT

Mat3:

Other Materials:

Formation Top Depth: 165
Formation End Depth: 188
Formation End Depth UOM: ft

Overburden and Bedrock

Materials Interval

Formation ID: 932048962

 Layer:
 4

 Color:
 2

 General Color:
 GREY

 Mat1:
 28

 Most Common Material:
 SAND

72 Mat2:

Other Materials:

GRAVELLY

ft

Mat3:

Other Materials: Formation Top Depth: 51 67 Formation End Depth:

Overburden and Bedrock **Materials Interval**

Formation End Depth UOM:

932048963 Formation ID:

Layer: 5 Color: 3 **BLUE** General Color: Mat1: 05 Most Common Material: CLAY Mat2: 72 **GRAVELLY**

Other Materials:

Mat3:

Other Materials:

Formation Top Depth: 67 Formation End Depth: 92 ft Formation End Depth UOM:

Overburden and Bedrock

Materials Interval

Formation ID: 932048964

Layer: Color:

General Color:

28 Mat1: Most Common Material: SAND Mat2: 11

GRAVEL Other Materials:

Mat3:

Other Materials:

92 Formation Top Depth: Formation End Depth: 101 Formation End Depth UOM: ft

Overburden and Bedrock

Materials Interval

932048961 Formation ID:

Layer: 3 Color: General Color: **GREY** Mat1: 05 Most Common Material: CLAY Mat2: 81 SANDY

Other Materials:

Mat3:

Other Materials:

31 Formation Top Depth: 51 Formation End Depth: Formation End Depth UOM:

Overburden and Bedrock

Materials Interval

Formation ID: 932048965

 Layer:
 7

 Color:
 3

 General Color:
 BLUE

 Mat1:
 05

 Most Common Material:
 CLAY

 Mat2:
 85

 Other Materials:
 SOFT

Mat3:

Other Materials:

Formation Top Depth: 101
Formation End Depth: 158
Formation End Depth UOM: ft

Method of Construction & Well

<u>Use</u>

Method Construction ID: Method Construction Code:

Method Construction: Cable Tool

Other Method Construction:

Pipe Information

 Pipe ID:
 10868513

 Casing No:
 1

Comment: Alt Name:

Construction Record - Casing

Casing ID: 930527979

Layer: 1
Material: 1

Open Hole or Material: STEEL

Depth From:

Depth To: 188
Casing Diameter: 6
Casing Diameter UOM: inch
Casing Depth UOM: ft

Results of Well Yield Testing

Pump Test ID: 994905188

Pump Set At:

Static Level:133Final Level After Pumping:209Recommended Pump Depth:209Pumping Rate:3

Flowing Rate:

Recommended Pump Rate: 3
Levels UOM: ft
Rate UOM: GPM
Water State After Test Code: 2

Water State After Test: CLOUDY

Pumping Test Method:2Pumping Duration HR:3Pumping Duration MIN:0Flowing:N

Water Details

Order No: 20200206257

Water ID: 933793229

Layer: Kind Code: 5 Kind: Not stated Water Found Depth: 207

Water Found Depth UOM: ft

35 1 of 1 E/112.3 235.0 / 0.05 lot 3 con 7 **WWIS** ON

Well ID: 4903666

Construction Date: Primary Water Use: Domestic

Sec. Water Use:

Water Supply Final Well Status:

Water Type: Casing Material:

Audit No: Tag:

Construction Method:

Elevation (m): Elevation Reliability: Depth to Bedrock: Well Depth:

Overburden/Bedrock:

Pump Rate: Static Water Level: Flowing (Y/N): Flow Rate: Clear/Cloudy:

Data Entry Status:

Data Src:

Date Received: 9/14/1971 Selected Flag: Yes

Abandonment Rec:

5206 Contractor: Form Version: Owner:

Street Name:

County:

CALEDON TOWN (ALBION) Municipality:

Site Info:

003 Lot: Concession: CON Concession Name:

Easting NAD83: Northing NAD83: Zone:

UTM Reliability:

Bore Hole Information

Bore Hole ID: 10318499

DP2BR: Spatial Status:

Code OB:

Code OB Desc: Overburden

Open Hole:

Cluster Kind:

6/16/1971 Date Completed:

Remarks: Elevrc Desc:

Location Source Date:

Improvement Location Source: Improvement Location Method: **Source Revision Comment:**

Supplier Comment:

Overburden and Bedrock

Materials Interval

Formation ID: 932042566

Layer: Color: 6 BROWN General Color: Mat1: 05 Most Common Material: CLAY

Mat2:

Other Materials:

Mat3:

Other Materials: 0 Formation Top Depth:

235.042266 Elevation:

Elevrc:

17 Zone: East83: 604139.6 North83: 4856763 Org CS:

UTMRC:

UTMRC Desc: margin of error : 30 m - 100 m

Order No: 20200206257

Location Method:

Formation End Depth: 30
Formation End Depth UOM: ft

Overburden and Bedrock

Materials Interval

Formation ID: 932042568

Layer: 3
Color:

General Color:

Mat1: 08

Wati: 00

Most Common Material: FINE SAND

Mat2:

Other Materials:

Mat3:

Other Materials:

Formation Top Depth: 147
Formation End Depth: 166
Formation End Depth UOM: ft

Overburden and Bedrock

Materials Interval

Formation ID: 932042567

 Layer:
 2

 Color:
 3

 General Color:
 BLUE

 Mat1:
 05

 Most Common Material:
 CLAY

Mat2:

Other Materials:

Mat3:

Other Materials:

Formation Top Depth: 30
Formation End Depth: 147
Formation End Depth UOM: ft

Method of Construction & Well

<u>Use</u>

Method Construction ID:

Method Construction Code:

Method Construction: Cable Tool

Other Method Construction:

Pipe Information

Pipe ID: 10867069

Casing No: Comment:

Alt Name:

Construction Record - Casing

Casing ID: 930526055

Layer: 1
Material: 1
Open Hole or Material: STEEL

Depth From:

Depth To: 158
Casing Diameter: 5
Casing Diameter UOM: inch

Order No: 20200206257

Casing Depth UOM:

Construction Record - Screen

Screen ID: 933359405

ft

 Layer:
 1

 Slot:
 010

 Screen Top Depth:
 158

 Screen End Depth:
 166

Screen Material:
Screen Depth UOM: ft
Screen Diameter UOM: inch
Screen Diameter: 4

Results of Well Yield Testing

Pump Test ID: 994903666

Pump Set At:

Static Level: 120
Final Level After Pumping: 135
Recommended Pump Depth: 140
Pumping Rate: 20
Flowing Rate:

Recommended Pump Rate: 12
Levels UOM: ft
Rate UOM: GPM

Water State After Test Code:
Water State After Test:
Pumping Test Method: 2
Pumping Duration HR: 6
Pumping Duration MIN: 0
Flowing: N

Draw Down & Recovery

 Pump Test Detail ID:
 934530985

 Test Type:
 Recovery

 Test Duration:
 30

 Test Level:
 120

 Test Level UOM:
 ft

Draw Down & Recovery

 Pump Test Detail ID:
 934785543

 Test Type:
 Recovery

 Test Duration:
 45

 Test Level:
 120

 Test Level UOM:
 ft

Draw Down & Recovery

 Pump Test Detail ID:
 935050459

 Test Type:
 Recovery

 Test Duration:
 60

 Test Level:
 120

 Test Level UOM:
 ft

Draw Down & Recovery

Pump Test Detail ID:934256870Test Type:Recovery

Order No: 20200206257

 Test Duration:
 15

 Test Level:
 120

 Test Level UOM:
 ft

Water Details

Water ID: 933791705

Layer: 1
Kind Code: 1

Kind: FRESH
Water Found Depth: 147
Water Found Depth UOM: ft

36 1 of 1 W/125.7 239.8 / 4.92 lot 3 con 6 ON WWIS

Well ID: 4900316

Construction Date:

Primary Water Use: Livestock
Sec. Water Use: Domestic
Final Well Status: Water Supply

Water Type: Casing Material: Audit No:

Tag: Construction Method:

Elevation (m): Elevation Reliability: Depth to Bedrock: Well Depth:

Overburden/Bedrock: Pump Rate: Static Water Level:

Flowing (Y/N): Flow Rate: Clear/Cloudy: Data Entry Status:

Data Src:

Date Received: 12/28/1967 Selected Flag: Yes

Abandonment Rec:

Contractor: 4813 Form Version: 1

Owner: Street Name:

County: PEEL

Municipality: CALEDON TOWN (ALBION)

Site Info:

 Lot:
 003

 Concession:
 06

 Concession Name:
 CON

Easting NAD83: Northing NAD83: Zone:

UTM Reliability:

Bore Hole Information

Bore Hole ID: 10315164

DP2BR: Spatial Status:

Code OB:

Code OB Desc: Overburden

Open Hole:

Cluster Kind:

Date Completed: 12/1/1967

Remarks:

Elevrc Desc:

Location Source Date:

Improvement Location Source: Improvement Location Method: Source Revision Comment:

Supplier Comment:

Overburden and Bedrock Materials Interval

matorialo mitorital

Formation ID: 932029550

Layer:

Color: General Color: **Elevation:** 239.28955

Elevrc:

Zone: 17 **East83:** 603685.6 **North83:** 4856848

Org CS:

UTMRC:

UTMRC Desc: margin of error : 100 m - 300 m

Order No: 20200206257

Location Method: p5

Mat1: 08

Most Common Material: FINE SAND

Mat2:

Other Materials:

Mat3:

Other Materials:

Formation Top Depth: 145
Formation End Depth: 155
Formation End Depth UOM: ft

Overburden and Bedrock

Materials Interval

Formation ID: 932029549

 Layer:
 2

 Color:
 3

 General Color:
 BLUE

 Mat1:
 05

 Most Common Material:
 CLAY

Mat2:

Other Materials:

Mat3:

Other Materials:

Formation Top Depth: 18
Formation End Depth: 145
Formation End Depth UOM: ft

Overburden and Bedrock

Materials Interval

Formation ID: 932029548

 Layer:
 1

 Color:
 6

 General Color:
 BROWN

 Mat1:
 05

 Most Common Material:
 CLAY

Mat2:

Other Materials:

Mat3:

Other Materials:

Formation Top Depth: 0
Formation End Depth: 18
Formation End Depth UOM: ft

Method of Construction & Well

<u>Use</u>

Method Construction ID:

Method Construction Code: 1

Method Construction: Cable Tool

Other Method Construction:

Pipe Information

 Pipe ID:
 10863734

 Casing No:
 1

Comment: Alt Name:

Construction Record - Casing

Casing ID: 930521249

Layer: 1
Material: 1

Open Hole or Material: STEEL

Depth From:

Depth To:146Casing Diameter:5Casing Diameter UOM:inchCasing Depth UOM:ft

Construction Record - Screen

Screen ID: 933358934

 Layer:
 1

 Slot:
 008

 Screen Top Depth:
 146

 Screen End Depth:
 155

 Screen Material:
 155

Screen Depth UOM: ft Screen Diameter UOM: inch Screen Diameter: 5

Results of Well Yield Testing

Pump Test ID: 994900316

120

Ν

Pump Set At: Static Level:

Final Level After Pumping: 147 Recommended Pump Depth: 147 Pumping Rate: 4 Flowing Rate: Recommended Pump Rate: 4 Levels UOM: ft Rate UOM: **GPM** Water State After Test Code: Water State After Test: **CLEAR** Pumping Test Method: 1 Pumping Duration HR: 3 **Pumping Duration MIN:** 0

Water Details

Flowing:

 Water ID:
 933788272

 Layer:
 1

 Kind Code:
 1

 Kind:
 FRESH

 Water Found Depth:
 145

 Water Found Depth UOM:
 ft

37 1 of 1 ESE/49.1 235.3 / 0.42 lot 2 con 7 ON WWIS

Well ID: 4900363 Data Entry Status:

Construction Date: Data Src: Primary Water Use: Date Received: 12/5/1966 Sec. Water Use: Selected Flag: Yes Abandoned-Supply Final Well Status: Abandonment Rec: Water Type: Contractor: 1714 Casing Material: Form Version: 1

Audit No: Owner:
Tag: Street Name:

Construction Method: County: PEEL

Elevation (m):

Elevation Reliability: Depth to Bedrock:

Well Depth: Overburden/Bedrock:

Pump Rate: Static Water Level: Flowing (Y/N):

Flow Rate: Clear/Cloudy: Municipality: Site Info:

CALEDON TOWN (ALBION)

002 Lot: 07 Concession: Concession Name: CON

Easting NAD83: Northing NAD83: Zone:

UTM Reliability:

Bore Hole Information

Bore Hole ID: 10315211

DP2BR: Spatial Status:

Code OB:

Overburden Code OB Desc:

Open Hole:

Cluster Kind:

10/10/1966 Date Completed:

Remarks: Elevrc Desc:

Location Source Date:

Improvement Location Source: Improvement Location Method: **Source Revision Comment:**

Supplier Comment:

Elevation: 235.539642

Elevrc:

Zone: 17

604118.6 East83: 4856695 North83: Org CS:

UTMRC:

UTMRC Desc: margin of error: 100 m - 300 m

Order No: 20200206257

Location Method: р5

Overburden and Bedrock

Materials Interval

932029742 Formation ID:

Layer: 2 Color: **BLUE** General Color: 05 Mat1: **CLAY**

Most Common Material:

Mat2:

Other Materials:

Mat3:

Other Materials:

Formation Top Depth: 15 45 Formation End Depth: Formation End Depth UOM: ft

Overburden and Bedrock

Materials Interval

932029745 Formation ID:

Layer: Color:

General Color:

Mat1: 14

HARDPAN Most Common Material:

Mat2:

Other Materials:

Mat3:

Other Materials:

90 Formation Top Depth: Formation End Depth: 92 Formation End Depth UOM: ft

Overburden and Bedrock

Materials Interval

Formation ID: 932029744

 Layer:
 4

 Color:
 1

 General Color:
 WHITE

 Mat1:
 05

 Most Common Material:
 CLAY

Mat2:

Other Materials:

Mat3:

Other Materials:
Formation Top Depth: 50
Formation End Depth: 90
Formation End Depth UOM: ft

Overburden and Bedrock

Materials Interval

 Formation ID:
 932029746

 Laver:
 6

 Layer:
 6

 Color:
 1

 General Color:
 WHITE

 Mat1:
 05

 Most Common Material:
 CLAY

Mat2:

Other Materials:

Mat3:

Other Materials:

Formation Top Depth: 92
Formation End Depth: 100
Formation End Depth UOM: ft

Overburden and Bedrock

Materials Interval

Formation ID: 932029743

Layer:

Color:

General Color:

Mat1: 14

Most Common Material: HARDPAN

Mat2: 09

Other Materials: MEDIUM SAND

Mat3: 12

Other Materials:STONESFormation Top Depth:45Formation End Depth:50Formation End Depth UOM:ft

Overburden and Bedrock

Materials Interval

Formation ID: 932029741

 Layer:
 1

 Color:
 2

 General Color:
 GREY

 Mat1:
 05

 Most Common Material:
 CLAY

Mat2:

Other Materials:

Order No: 20200206257

DB Number of Direction/ Elev/Diff Site Map Key Records Distance (m) (m) Mat3: Other Materials: 0 Formation Top Depth: 15 Formation End Depth: Formation End Depth UOM: ft Method of Construction & Well **Method Construction ID: Method Construction Code: Method Construction:** Cable Tool Other Method Construction: Pipe Information 10863781 Pipe ID: Casing No: Comment: Alt Name: Construction Record - Casing 930521300 Casing ID: Layer: Material: Open Hole or Material: Depth From: Depth To: 2 Casing Diameter: Casing Diameter UOM: inch Casing Depth UOM: ft 38 1 of 1 ESE/59.2 234.9 / -0.02 12373 Highway 50 **EHS Bolton ON L7E 1M7** Order No: 20190405006 Nearest Intersection: С Status: Municipality: Report Type: Standard Report Client Prov/State: ON Report Date: 10-APR-19 Search Radius (km): .25 05-APR-19 -79.704356 Date Received: X: Y: 43.856041 Previous Site Name: Lot/Building Size: Fire Insur. Maps and/or Site Plans Additional Info Ordered: 39 1 of 2 NW/51.3 240.9 / 5.95 12525 Highway 50 **EHS Bolton ON L7E 1M4** 20031111033 Order No: Nearest Intersection: Status: С Municipality: Report Type: Basic Report Client Prov/State: ON Report Date: 11/20/03 Search Radius (km): 0.25 11/11/03 -79.708877 Date Received: X: Previous Site Name: Y: 43.8588 Lot/Building Size: Additional Info Ordered:

MapleCon Earthworks Ltd.

12525 Highway 50 Unit 2

GEN

Order No: 20200206257

240.9 / 5.95

NW/51.3

39

2 of 2

Map Key Number of Direction/ Elev/Diff Site DB

Records Distance (m) (m)

Bolton ON

Generator No:ON4156921PO Box No:Status:Country:

Approval Years: 2009 Choice of Contact:
Contam. Facility: Co Admin:
MHSW Facility: Phone No Admin:

SIC Code: 236220

SIC Description: Commercial and Institutional Building Construction

Detail(s)

Waste Class: 252

Waste Class Desc: WASTE OILS & LUBRICANTS

40 1 of 1 ESE/76.6 234.0 / -0.88 PRIVATE OWNER SPL

DITCH IN FRONT OF 12373 HWY 50. MOTOR

VEHICLE (OPERATING FLUID)

CALEDON TOWN ON

Ref No: 157377 Discharger Report:
Site No: Material Group:
Incident Dt: 6/28/1998 Health/Env Conseq:
Year: Client Type:
Incident Cause: OTHER CONTAINER LEAK Sector Type:
Incident Event: Agency Involved:

Incident Event:

Contaminant Code:

Contaminant Name:

Contaminant Limit 1:

Contaminant Limit 1:

Contaminant Limit Freq 1:

Contaminant UN No 1:

Sette Type:

Agency Involved:

Nearest Watercourse:

Site Address:

Site District Office:

Site Postal Code:

Site Region:

Environment Impact: NOT ANTICIPATED Site Municipality: 21401

 Nature of Impact:
 Site Lot:

 Receiving Medium:
 LAND

 Receiving Env:
 Northing:

MOE Response: Easting: REGION,FD.

 Dt MOE Arvl on Scn:
 Site Geo Ref Accu:

 MOE Reported Dt:
 6/28/1998
 Site Map Datum:

 Dt Document Closed:
 SAC Action Class:

 Incident Reason:
 FIRE/EXPLOSION
 Source Type:

Site Name:

Site County/District: Site Geo Ref Meth: Incident Summary:

Contaminant Qty:

41

Incident Summary: PRIVATE AUTO-2 L GASOLINETO DITCH, VEHICLE FIRE, BOOMED, PADS, FD, REGION.

239.9 / 4.95

8850 George Bolton Pkwy.

Rafat General Contractor Inc.

GEN

Order No: 20200206257

Bolton ON

Generator No: ON5963825 PO Box No: Status: Country:

WSW/233.5

Approval Years: 2011 Choice of Contact:
Contam. Facility: Co Admin:
MHSW Facility: Phone No Admin:

SIC Code: 811119

1 of 12

SIC Description: Other Automotive Mechanical and Electrical Repair and Maintenance

Detail(s)

Waste Class: 252

Elev/Diff Site DB Map Key Number of Direction/ Records Distance (m) (m) WASTE OILS & LUBRICANTS Waste Class Desc: 2 of 12 WSW/233.5 239.9 / 4.95 Rafat General Contractor Inc. 41 **GEN** 8850 George Bolton Pkwy. **Bolton ON** Generator No: ON5963825 PO Box No: Country: Status: Approval Years: 2012 Choice of Contact: Contam. Facility: Co Admin: MHSW Facility: Phone No Admin: SIC Code: 811119 SIC Description: Other Automotive Mechanical and Electrical Repair and Maintenance Detail(s) Waste Class: 252 Waste Class Desc: WASTE OILS & LUBRICANTS 41 3 of 12 WSW/233.5 239.9 / 4.95 RAFAT EQUIPMENT LTD. **EASR** 8850 George Bolton PKY Caledon ON L7E 2Y4 Approval No: R-004-1395995665 SWP Area Name: REGISTERED **MOE District:** Status: 2014-02-04 Caledon Date: Municipality: Record Type: **EASR** Latitude: 0 **MOFA** 0 Link Source: Longitude: Project Type: Waste Management System Geometry X: Full Address: Geometry Y: Approval Type: **EASR-Waste Management System** http://www.accessenvironment.ene.gov.on.ca/AEWeb/ae/ViewDocument.action?documentRefID=6599 Full PDF Link: 4 of 12 WSW/233.5 239.9 / 4.95 Rafat General Contractor Inc. 41 **GEN** 8850 George Bolton Pkwy. **Bolton ON** ON5963825 Generator No: PO Box No: Country: Status: Approval Years: 2013 Choice of Contact: Contam. Facility: Co Admin: MHSW Facility: Phone No Admin: SIC Code: 811119 OTHER AUTOMOTIVE MECHANICAL AND ELECTRICAL REPAIR AND MAINTENANCE SIC Description: Detail(s) Waste Class:

WASTE OILS & LUBRICANTS Waste Class Desc:

WSW/233.5 Rafat Equipment Ltd. 41 5 of 12 239.9 / 4.95 **ECA** 8850 George Bolton Pky

Caledon ON L7E 2Y4

Order No: 20200206257

MOE District: Approval No: 2766-5T3NXG York-Durham

Approval Date: 2012-06-28 City: Status: Revoked and/or Replaced Longitude:

Record Type: Latitude: **ECA** Link Source: **IDS** Geometry X: SWP Area Name: Toronto Geometry Y:

Elev/Diff Site DB Map Key Number of Direction/ Records Distance (m) (m) **ECA-WASTE MANAGEMENT SYSTEMS** Approval Type: Project Type: WASTE MANAGEMENT SYSTEMS Address: 8850 George Bolton Pky Full Address: Full PDF Link: https://www.accessenvironment.ene.gov.on.ca/instruments/2624-8UDR9U-14.pdf 41 6 of 12 WSW/233.5 239.9 / 4.95 Rafat General Contractor Inc. **GEN** 8850 George Bolton Pkwy. **Bolton ON L7E 2Y4** ON5963825 Generator No: PO Box No: Country: Canada Status: 2016 Choice of Contact: CO ADMIN Approval Years: Su Youn Oh Contam. Facility: No Co Admin: MHSW Facility: 905-951-1063 Ext.202 No Phone No Admin: SIC Code: 811119 OTHER AUTOMOTIVE MECHANICAL AND ELECTRICAL REPAIR AND MAINTENANCE SIC Description: Detail(s) Waste Class: 252 WASTE OILS & LUBRICANTS Waste Class Desc: 41 7 of 12 WSW/233.5 239.9 / 4.95 Rafat General Contractor Inc. **GEN** 8850 George Bolton Pkwy. Bolton ON L7E 2Y4 ON5963825 Generator No: PO Box No: Canada Country: Status: Approval Years: 2015 Choice of Contact: CO ADMIN Su Youn Oh Contam. Facility: No Co Admin: MHSW Facility: No Phone No Admin: 905-951-1063 Ext.202 SIC Code: 811119 OTHER AUTOMOTIVE MECHANICAL AND ELECTRICAL REPAIR AND MAINTENANCE SIC Description: Detail(s) Waste Class: Waste Class Desc: WASTE OILS & LUBRICANTS 41 8 of 12 WSW/233.5 239.9 / 4.95 Rafat General Contractor Inc. **GEN** 8850 George Bolton Pkwy. **Bolton ON L7E 2Y4** Generator No: ON5963825 PO Box No: Status: Country: Canada Approval Years: 2014 Choice of Contact: CO_OFFICIAL Contam. Facility: No Co Admin: MHSW Facility: No Phone No Admin: 236110 SIC Code: SIC Description: RESIDENTIAL BUILDING CONSTRUCTION Detail(s) Waste Class: 252 Waste Class Desc: WASTE OILS & LUBRICANTS

WSW/233.5

239.9 / 4.95

Rafat General Contractor Inc.

8850 George Bolton Pkwy.

GEN

Order No: 20200206257

41

9 of 12

Number of Elev/Diff Site DB Map Key Direction/

Records Distance (m) (m)

Bolton ON L7E 2Y4

Canada

ECA

GEN

ON5963825 PO Box No: Generator No:

Registered Status: Country: Approval Years: As of Dec 2018

Contam. Facility: MHSW Facility: SIC Code: SIC Description:

Choice of Contact: Co Admin: Phone No Admin:

Detail(s)

41

SIC Description:

216

Waste Class: 252 L

Waste Class Desc: Waste crankcase oils and lubricants

41 10 of 12 WSW/233.5 239.9 / 4.95 Rafat Equipment Ltd. **ECA** 8850 George Bolton Pky

City:

Caledon ON L7E 2Y4

5015-B5MK6T Approval No: **MOE District:** Halton-Peel

Approval Date: 2018-10-18 Approved Status:

-79.70976999999999 Longitude: Record Type: **ECA** Latitude: 43.856201999999996 IDS Link Source: Geometry X:

Toronto SWP Area Name: Geometry Y: Approval Type: **ECA-WASTE MANAGEMENT SYSTEMS**

WASTE MANAGEMENT SYSTEMS Project Type:

Address: 8850 George Bolton Pky

Full Address: Full PDF Link: https://www.accessenvironment.ene.gov.on.ca/instruments/9408-B5LSD5-14.pdf

11 of 12 WSW/233.5

8850 George Bolton Pky

Rafat Equipment Ltd.

Caledon ON L7E 2Y4

Approval No: 2766-5T3NXG York-Durham **MOE District:** Approval Date: 2018-10-18 City:

Approved Status: Longitude: -79.70976999999999 Record Type: **ECA** Latitude: 43.856201999999996

239 9 / 4 95

Link Source: IDS Geometry X: SWP Area Name: Toronto Geometry Y:

ECA-WASTE MANAGEMENT SYSTEMS Approval Type: WASTE MANAGEMENT SYSTEMS Project Type:

8850 George Bolton Pky Address:

Full Address: Full PDF Link: https://www.accessenvironment.ene.gov.on.ca/instruments/0754-B3VS8H-14.pdf

12 of 12 WSW/233.5 239.9 / 4.95 Rafat General Contractor Inc. 41 8850 George Bolton Pkwy. Bolton ON L7E 2Y4

Generator No: ON5963825 PO Box No: Status: Registered Country: Canada

As of Oct 2019 Choice of Contact: Approval Years: Contam. Facility: Co Admin: MHSW Facility: Phone No Admin: SIC Code:

Map Key Number of Direction/ Elev/Diff Site DB (m)

Records

Distance (m)

Waste Class: 252 L Waste Class Desc: Waste crankcase oils and lubricants

42 1 of 1 NW/68.5 240.9 / 5.95

Well ID: 7196143

Construction Date: Primary Water Use: Sec. Water Use: Final Well Status: 0

Water Type: Casing Material:

Detail(s)

Audit No: Z165710 Tag: A143768

Construction Method: Elevation (m): Elevation Reliability: Depth to Bedrock: Well Depth: Overburden/Bedrock:

Pump Rate: Static Water Level: Flowing (Y/N): Flow Rate: Clear/Cloudy:

BOLTON ON Data Entry Status:

Data Src:

Date Received: 1/28/2013 Selected Flag: Yes

Abandonment Rec:

Contractor: 7241 Form Version:

Owner:

Site Info:

Street Name: 12525 HIGHWAY 50

PEEL

WWIS

Order No: 20200206257

County: Municipality: **CALEDON TOWN (ALBION)**

Lot: Concession: Concession Name: Easting NAD83: Northing NAD83:

Zone:

UTM Reliability:

Bore Hole Information

Bore Hole ID: 1004244710

DP2BR: Spatial Status: Code OB: Code OB Desc: Open Hole: Cluster Kind:

Date Completed: 1/17/2013

Remarks: Elevrc Desc:

Location Source Date:

Improvement Location Source: Improvement Location Method: Source Revision Comment: Supplier Comment:

Overburden and Bedrock

Materials Interval

Formation ID: 1006139052

Layer: Color: General Color: **GREY** Mat1: 06 Most Common Material: SILT

Mat2:

Other Materials:

Mat3:

Other Materials:

9 Formation Top Depth: Formation End Depth: 19.5 Formation End Depth UOM: ft

Elevation: 240.883941

Elevrc:

Zone: 17 East83: 603797 4857038 North83: Org CS: UTM83

UTMRC:

UTMRC Desc: margin of error: 30 m - 100 m

Location Method:

Overburden and Bedrock

Materials Interval

Formation ID: 1006139051

Layer: 2 Color:

BROWN General Color: Mat1: 06 Most Common Material: SILT

Mat2:

Other Materials:

Mat3:

Other Materials: Formation Top Depth:

2 Formation End Depth: 9 Formation End Depth UOM: ft

Overburden and Bedrock

Materials Interval

1006139050 Formation ID:

Layer: Color: 6

BROWN General Color: Mat1: 01 FILL

Most Common Material:

Mat2:

Other Materials:

Mat3:

Other Materials: 0 Formation Top Depth: Formation End Depth: 2 Formation End Depth UOM: ft

Annular Space/Abandonment

Sealing Record

1006139059 Plug ID:

Layer: 2 Plug From: 0.5 8.5 Plug To: Plug Depth UOM: ft

Annular Space/Abandonment

Sealing Record

Plug ID: 1006139060

Layer: Plug From: 8.5 Plug To: 19.5 Plug Depth UOM: ft

Annular Space/Abandonment

Sealing Record

1006139058 Plug ID:

Layer: 0 Plug From: Plug To: 0.5 Plug Depth UOM: ft

Order No: 20200206257

Pipe Information

Pipe ID: 1006139049

Casing No: Comment:

Alt Name:

Construction Record - Casing

Casing ID: 1006139055

Layer: 1 Material: 5

Open Hole or Material:PLASTICDepth From:0Depth To:9.5Casing Diameter:1.25Casing Diameter UOM:inchCasing Depth UOM:ft

Construction Record - Screen

Screen ID: 1006139056

 Layer:
 1

 Slot:
 10

 Screen Top Depth:
 9.5

 Screen End Depth:
 19.5

 Screen Material:
 5

 Screen Depth UOM:
 ft

 Screen Diameter UOM:
 inch

 Screen Diameter:
 1.5

Hole Diameter

 Hole ID:
 1006139053

 Diameter:
 2.25

 Depth From:
 0

 Depth To:
 19.5

 Hole Depth UOM:
 ft

 Hole Diameter UOM:
 inch

43 1 of 1 SW/249.1 238.8 / 3.92

AUTOMOTIVE LINE TECHNOLOGY EFFICIENCY RELATED EQUI

8841 GEORGE BOLTON PARKWAY BUILDING C, UNITS 5 & 6

GEN

Order No: 20200206257

BOLTON ON L7E2X8

Generator No: ON6633455
Status: Registered

Status: Registered
Approval Years: As of Oct 2019

Contam. Facility: MHSW Facility: SIC Code: SIC Description: PO Box No:

Country: Canada

Choice of Contact: Co Admin: Phone No Admin:

Detail(s)

Waste Class: 211 H

Waste Class Desc: Aromatic solvents and residues

Waste Class: 213 |

Waste Class Desc: Petroleum distillates

Elev/Diff Site DB Map Key Number of Direction/

Waste Class: 252 L

Records

Waste Class Desc: Waste crankcase oils and lubricants

Waste Class: 213 T

Petroleum distillates Waste Class Desc:

44 1 of 15 NNE/206.0 239.6 / 4.66 PEEL, REGIONAL MUNICIPALITY OF 109 INDUSTRIAL ROAD BOLTON

(m)

TOWN OF CALEDON ON L7E 1K5

Choice of Contact:

Phone No Admin:

Co Admin:

Generator No: ON0148314 PO Box No: Status: Country:

Distance (m)

97

Approval Years: Contam. Facility:

MHSW Facility:

SIC Code: 8373

ENVIRON. ADMIN. SIC Description:

Detail(s)

Waste Class:

PATHOLOGICAL WASTES Waste Class Desc:

Waste Class: 331

Waste Class Desc: WASTE COMPRESSED GASES

Waste Class: 112

Waste Class Desc: ACID WASTE - HEAVY METALS

Waste Class: 145

Waste Class Desc: PAINT/PIGMENT/COATING RESIDUES

Waste Class:

Waste Class Desc: INORGANIC LABORATORY CHEMICALS

Waste Class:

ALIPHATIC SOLVENTS Waste Class Desc:

Waste Class:

PETROLEUM DISTILLATES Waste Class Desc:

Waste Class: 221

Waste Class Desc: LIGHT FUELS

241 Waste Class:

Waste Class Desc: HALOGENATED SOLVENTS

Waste Class:

Waste Class Desc: HALOGENATED PESTICIDES

Waste Class:

Waste Class Desc: WASTE OILS & LUBRICANTS

Waste Class:

PHARMACEUTICALS Waste Class Desc:

Waste Class:

Waste Class Desc: ORGANIC LABORATORY CHEMICALS

44 2 of 15 NNE/206.0 239.6 / 4.66 PEEL, REGIONAL MUNICIPALITY OF

109 INDUSTRIAL ROAD TOWN OF CALEDON

BOLTON ON L7E 1K5

GEN

GEN

Elev/Diff Site DB Map Key Number of Direction/

Records Distance (m) (m)

ON0148314 Generator No: PO Box No: Status: Country:

Approval Years: 98 Choice of Contact: Contam. Facility: Co Admin: MHSW Facility: Phone No Admin:

8373 SIC Code: ENVIRON. ADMIN. SIC Description:

Detail(s)

Waste Class: 145

Waste Class Desc: PAINT/PIGMENT/COATING RESIDUES

Waste Class:

Waste Class Desc: ACID WASTE - HEAVY METALS

Waste Class: 148

INORGANIC LABORATORY CHEMICALS Waste Class Desc:

Waste Class:

ALIPHATIC SOLVENTS Waste Class Desc:

Waste Class:

PETROLEUM DISTILLATES Waste Class Desc:

Waste Class: 221

Waste Class Desc: LIGHT FUELS

Waste Class: 241

Waste Class Desc: HALOGENATED SOLVENTS

Waste Class:

Waste Class Desc: HALOGENATED PESTICIDES

Waste Class:

WASTE OILS & LUBRICANTS Waste Class Desc:

Waste Class:

Waste Class Desc: **PHARMACEUTICALS**

Waste Class: 263

Waste Class Desc: ORGANIC LABORATORY CHEMICALS

Waste Class: 312

Waste Class Desc: PATHOLOGICAL WASTES

Waste Class:

Waste Class Desc: WASTE COMPRESSED GASES

PEEL, REGION OF 44 3 of 15 NNE/206.0 239.6 / 4.66

109 INDUSTRIAL ROAD BOLTON CRC **BOLTON ON L7E 1K5**

> ON0148314 PO Box No:

GEN

Order No: 20200206257

Generator No: Status: Country:

Choice of Contact: Approval Years: 99,00,01,02,03,04,05,06,07,08 Contam. Facility: Co Admin: MHSW Facility: Phone No Admin:

8373 SIC Code:

SIC Description: ENVIRON. ADMIN.

Detail(s)

Waste Class: 212

Waste Class Desc: ALIPHATIC SOLVENTS

Waste Class: 262

Waste Class Desc: DETERGENTS/SOAPS

Waste Class: 231

Waste Class Desc: LATEX WASTES

Waste Class: 243
Waste Class Desc: PCB'S

Waste Class: 213

Waste Class Desc: PETROLEUM DISTILLATES

Waste Class: 221

Waste Class Desc: LIGHT FUELS

Waste Class: 241

Waste Class Desc: HALOGENATED SOLVENTS

Waste Class: 242

Waste Class Desc: HALOGENATED PESTICIDES

Waste Class: 252

Waste Class Desc: WASTE OILS & LUBRICANTS

Waste Class: 261

Waste Class Desc: PHARMACEUTICALS

Waste Class: 263

Waste Class Desc: ORGANIC LABORATORY CHEMICALS

Waste Class: 312

Waste Class Desc: PATHOLOGICAL WASTES

Waste Class: 331

Waste Class Desc: WASTE COMPRESSED GASES

Waste Class: 112

Waste Class Desc: ACID WASTE - HEAVY METALS

Waste Class: 145

Waste Class Desc: PAINT/PIGMENT/COATING RESIDUES

Waste Class: 146

Waste Class Desc: OTHER SPECIFIED INORGANICS

Waste Class: 148

Waste Class Desc: INORGANIC LABORATORY CHEMICALS

44 4 of 15 NNE/206.0 239.6 / 4.66 The Regional Municipality of Peel

109 Industrial Rd

Caledon ON L6S 6G3

Approval No: A680247

Mob Unit Cert No: EBR Registry No:

Approved

Facility Type: Record Type:

Status:

222

ECA

Link Source: IDS

Project Type: WASTE DISPOSAL SITES Application Status:

Total Area (ha): Landfill Cap (m³): Transfer Area (ha): Transfer Cap (m³): Transfer Cert No: Inciner. Area (ha): Inciner. Cap (t): Process Area (m³): Process Cap (m³/d):

erisinfo.com | Environmental Risk Information Services

WDS

Number of Direction/ Elev/Diff Site DB Map Key (m)

Toronto

Order No: 20200206257

Records Distance (m)

2007-10-31 Process Vol (m3): Issue Date: Input Date: Process Feed (m3): Date Received: Site Concession: Est Closure Date: Site Region/County: Mobile Capacity: SWP Area Name:

Halton-Peel **MOE District:** Mobile Units: Mobile Description: District Office: 43.859043 Prop City: Latitude: Prop Postal: Longitude: -79.708176

Prop Phone: Geometry X: -79.708176 43.859043 Geometry Y: Serial Link:

Approval Type: **ECA-WASTE DISPOSAL SITES**

Proponent: Prop Address:

Proponent County/District:

109 Industrial Rd Full Address:

Site Lot: Waste Class Code:

Waste Class: Waste Type: Waste Type Other: Waste Description: Landfill Monitoring: Landfill Ctrl Type:

Site Closing Description: Project Description: Municipalities Served: Approval Description: Other Approvals/Permits:

PDF URL: https://www.accessenvironment.ene.gov.on.ca/instruments/1903-6SQJQL-14.pdf

44 5 of 15 NNE/206.0 239.6 / 4.66 PEEL, REGION OF **GEN**

109 INDUSTRIAL ROAD BOLTON CRC **BOLTON ON L7E 1K5**

Generator No: ON0148314 PO Box No:

Status: Country:

Approval Years: 2009 Choice of Contact: Contam. Facility: Co Admin: MHSW Facility: Phone No Admin:

SIC Code: 562112

SIC Description:

Detail(s)

Waste Class:

Waste Class Desc: ACID WASTE - HEAVY METALS

Waste Class: 145

PAINT/PIGMENT/COATING RESIDUES Waste Class Desc:

Waste Class: 146

Waste Class Desc: OTHER SPECIFIED INORGANICS

Waste Class:

Waste Class Desc: INORGANIC LABORATORY CHEMICALS

Waste Class: 212

Waste Class Desc: ALIPHATIC SOLVENTS

Waste Class:

PETROLEUM DISTILLATES Waste Class Desc:

Elev/Diff DB Map Key Number of Direction/ Site Records Distance (m) (m)

221 Waste Class:

Waste Class Desc: LIGHT FUELS

Waste Class:

Waste Class Desc: LATEX WASTES

Waste Class:

HALOGENATED PESTICIDES Waste Class Desc:

Waste Class: 243 Waste Class Desc: **PCBS**

252 Waste Class:

Waste Class Desc: WASTE OILS & LUBRICANTS

Waste Class: 261

Waste Class Desc: **PHARMACEUTICALS**

Waste Class: 263

Waste Class Desc: ORGANIC LABORATORY CHEMICALS

Waste Class:

Waste Class Desc: PATHOLOGICAL WASTES

Waste Class:

WASTE COMPRESSED GASES Waste Class Desc:

44 6 of 15 NNE/206.0 239.6 / 4.66 109 Industrial Rd SPL Caledon ON

2364-8SBMQZ Ref No: Discharger Report:

Site No: Material Group: Incident Dt: 12-MAR-12 Health/Env Conseq: Client Type:

Sewage - Municipal/Private and Commercial

Year:

Incident Cause: Incident Event:

Other Discharges Sector Type: Agency Involved:

Contaminant Code:

POWDER (N.O.S.) Contaminant Name:

Contaminant Limit 1:

Contam Limit Freq 1: Contaminant UN No 1:

Environment Impact: Not Anticipated Nature of Impact: Other Impact(s)

Receiving Medium:

Receiving Env: MOE Response: No Field Response

Dt MOE Arvl on Scn:

12-MAR-12 MOE Reported Dt:

Dt Document Closed: 29-MAY-12

Incident Reason: Other - Reason not otherwise defined

Site Name:

Site County/District: Site Geo Ref Meth:

Incident Summary: Bolton Community Recycl.: orange powder on driveway

Contaminant Qty:

NNE/206.0 239.6 / 4.66 44 7 of 15 PEEL, REGION OF

Bolton Community Recycling Centre

109 INDUSTRIAL ROAD BOLTON CRC

Other

Caledon

Land Spills

GEN

Order No: 20200206257

NA

NA

109 Industrial Rd

BOLTON ON L7E 1K5

Nearest Watercourse:

Site District Office:

Site Postal Code: Site Region:

Site Municipality:

Site Geo Ref Accu:

SAC Action Class:

Site Map Datum:

Source Type:

Site Address:

Site Lot:

Site Conc:

Northing:

Easting:

Generator No: ON0148314 PO Box No: Status: Country:

Approval Years: 2010 Choice of Contact:

Phone No Admin:

Contam. Facility: Co Admin:

MHSW Facility: SIC Code: 562112

SIC Description:

Detail(s)

Waste Class: 263

Waste Class Desc: ORGANIC LABORATORY CHEMICALS

Waste Class: 231

Waste Class Desc: LATEX WASTES

Waste Class: 243
Waste Class Desc: PCBS

Waste Class: 148

Waste Class Desc: INORGANIC LABORATORY CHEMICALS

Waste Class: 112

Waste Class Desc: ACID WASTE - HEAVY METALS

Waste Class: 147

Waste Class Desc: CHEMICAL FERTILIZER WASTES

Waste Class: 252

Waste Class Desc: WASTE OILS & LUBRICANTS

Waste Class: 261

Waste Class Desc: PHARMACEUTICALS

Waste Class: 221

Waste Class Desc: LIGHT FUELS

Waste Class: 331

Waste Class Desc: WASTE COMPRESSED GASES

Waste Class: 242

Waste Class Desc: HALOGENATED PESTICIDES

Waste Class: 212

Waste Class Desc: ALIPHATIC SOLVENTS

Waste Class: 145

Waste Class Desc: PAINT/PIGMENT/COATING RESIDUES

Waste Class: 121

Waste Class Desc: ALKALINE WASTES - HEAVY METALS

Waste Class: 146

Waste Class Desc: OTHER SPECIFIED INORGANICS

Waste Class: 213

Waste Class Desc: PETROLEUM DISTILLATES

Waste Class: 312

Waste Class Desc: PATHOLOGICAL WASTES

44 8 of 15 NNE/206.0 239.6 / 4.66 PEEL, REGION OF

109 INDUSTRIAL ROAD BOLTON CRC

GEN

Order No: 20200206257

BOLTON ON L7E 1K5

Generator No: ON0148314 PO Box No: Status: Country:

Elev/Diff Site DB Map Key Number of Direction/ Records Distance (m) (m)

Approval Years:

2011

Contam. Facility: MHSW Facility:

Choice of Contact: Co Admin: Phone No Admin:

562112 SIC Code:

SIC Description:

Detail(s)

Waste Class: 312

Waste Class Desc: PATHOLOGICAL WASTES

Waste Class:

Waste Class Desc: ALKALINE WASTES - HEAVY METALS

Waste Class:

Waste Class Desc: WASTE COMPRESSED GASES

243 Waste Class: Waste Class Desc: **PCBS** Waste Class: 252

Waste Class Desc: WASTE OILS & LUBRICANTS

Waste Class:

Waste Class Desc: CHEMICAL FERTILIZER WASTES

Waste Class: 213

PETROLEUM DISTILLATES Waste Class Desc:

Waste Class:

PAINT/PIGMENT/COATING RESIDUES Waste Class Desc:

Waste Class: 221

LIGHT FUELS Waste Class Desc:

Waste Class: 263

ORGANIC LABORATORY CHEMICALS Waste Class Desc:

Waste Class:

ACID WASTE - HEAVY METALS Waste Class Desc:

Waste Class: 148

Waste Class Desc: INORGANIC LABORATORY CHEMICALS

Waste Class:

ALIPHATIC SOLVENTS Waste Class Desc:

Waste Class: 261

PHARMACEUTICALS Waste Class Desc:

Waste Class: 231

LATEX WASTES Waste Class Desc:

Waste Class: 146

Waste Class Desc: OTHER SPECIFIED INORGANICS

Waste Class:

Waste Class Desc: HALOGENATED PESTICIDES

PEEL, REGION OF 44 9 of 15 NNE/206.0 239.6 / 4.66

109 INDUSTRIAL ROAD BOLTON CRC

GEN

Order No: 20200206257

BOLTON ON L7E 1K5

ON0148314 Generator No: PO Box No:

Elev/Diff DB Map Key Number of Direction/ Site Records Distance (m) (m)

Status:

Country: 2012 Choice of Contact: Approval Years: Contam. Facility: Co Admin: MHSW Facility: Phone No Admin:

SIC Code: 562112

SIC Description:

Detail(s)

Waste Class: 145

PAINT/PIGMENT/COATING RESIDUES Waste Class Desc:

Waste Class: 213

Waste Class Desc: PETROLEUM DISTILLATES

Waste Class: 147

Waste Class Desc: CHEMICAL FERTILIZER WASTES

Waste Class:

Waste Class Desc: INORGANIC LABORATORY CHEMICALS

Waste Class: 231

Waste Class Desc: LATEX WASTES

Waste Class:

PHARMACEUTICALS Waste Class Desc:

Waste Class: 212

Waste Class Desc: ALIPHATIC SOLVENTS

Waste Class: 331

Waste Class Desc: WASTE COMPRESSED GASES

Waste Class:

Waste Class Desc: HALOGENATED PESTICIDES

Waste Class:

LIGHT FUELS Waste Class Desc:

Waste Class: 252

WASTE OILS & LUBRICANTS Waste Class Desc:

Waste Class:

ACID WASTE - HEAVY METALS Waste Class Desc:

Waste Class: 243 **PCBS** Waste Class Desc:

Waste Class: 146

Waste Class Desc: OTHER SPECIFIED INORGANICS

Waste Class:

Waste Class Desc: PATHOLOGICAL WASTES

Waste Class:

Waste Class Desc: ALKALINE WASTES - HEAVY METALS

Waste Class:

ORGANIC LABORATORY CHEMICALS Waste Class Desc:

> 10 of 15 NNE/206.0 239.6 / 4.66 PEEL, REGION OF

> > 109 INDUSTRIAL ROAD BOLTON CRC

BOLTON ON

GEN

Order No: 20200206257

44

Generator No: ON0148314 PO Box No:

Status:

Approval Years: Contam. Facility:

2013

Choice of Contact: Co Admin: Phone No Admin:

Order No: 20200206257

Country:

Contam. Facility MHSW Facility:

SIC Code: 562112

SIC Description:

Detail(s)

Waste Class: 212

Waste Class Desc: ALIPHATIC SOLVENTS

Waste Class: 147

Waste Class Desc: CHEMICAL FERTILIZER WASTES

Waste Class: 242

Waste Class Desc: HALOGENATED PESTICIDES

Waste Class: 148

Waste Class Desc: INORGANIC LABORATORY CHEMICALS

Waste Class: 146

Waste Class Desc: OTHER SPECIFIED INORGANICS

Waste Class: 112

Waste Class Desc: ACID WASTE - HEAVY METALS

Waste Class: 145

Waste Class Desc: PAINT/PIGMENT/COATING RESIDUES

Waste Class: 243
Waste Class Desc: PCBS

Waste Class: 263

Waste Class Desc: ORGANIC LABORATORY CHEMICALS

Waste Class: 213

Waste Class Desc: PETROLEUM DISTILLATES

Waste Class: 221

Waste Class Desc: LIGHT FUELS

Waste Class: 251

Waste Class Desc: OIL SKIMMINGS & SLUDGES

Waste Class: 261

Waste Class Desc: PHARMACEUTICALS

Waste Class: 252

Waste Class Desc: WASTE OILS & LUBRICANTS

Waste Class: 312

Waste Class Desc: PATHOLOGICAL WASTES

Waste Class: 121

Waste Class Desc: ALKALINE WASTES - HEAVY METALS

Waste Class: 231

Waste Class Desc: LATEX WASTES

Waste Class: 331

Waste Class Desc: WASTE COMPRESSED GASES

44 11 of 15 NNE/206.0 239.6 / 4.66 PEEL, REGION OF

109 INDUSTRIAL ROAD BOLTON CRC

GEN

Order No: 20200206257

BOLTON ON L7E 1K5

Generator No: ON0148314

Status:
Approval Years: 2016
Contam. Facility: No
MHSW Facility: Yes
SIC Code: 562112

PO Box No:
Country: Canada
Choice of Contact: CO_OFFICIAL
Co Admin: Grace McKenzie
Phone No Admin: 905-791-7800 Ext.3966

SIC Description: 562112

Detail(s)

Waste Class: 148

Waste Class Desc: INORGANIC LABORATORY CHEMICALS

Waste Class: 261

Waste Class Desc: PHARMACEUTICALS

Waste Class: 231

Waste Class Desc: LATEX WASTES

Waste Class: 312

Waste Class Desc: PATHOLOGICAL WASTES

Waste Class: 263

Waste Class Desc: ORGANIC LABORATORY CHEMICALS

Waste Class: 145

Waste Class Desc: PAINT/PIGMENT/COATING RESIDUES

Waste Class: 121

Waste Class Desc: ALKALINE WASTES - HEAVY METALS

Waste Class: 212

Waste Class Desc: ALIPHATIC SOLVENTS

Waste Class: 242

Waste Class Desc: HALOGENATED PESTICIDES

Waste Class: 252

Waste Class Desc: WASTE OILS & LUBRICANTS

Waste Class: 243
Waste Class Desc: PCBS

Waste Class: 112

Waste Class Desc: ACID WASTE - HEAVY METALS

Waste Class: 146

Waste Class Desc: OTHER SPECIFIED INORGANICS

Waste Class: 251

Waste Class Desc: OIL SKIMMINGS & SLUDGES

Waste Class: 221

Waste Class Desc: LIGHT FUELS

Waste Class: 331

Waste Class Desc: WASTE COMPRESSED GASES

Waste Class: 213

Waste Class Desc: PETROLEUM DISTILLATES

Map Key Number of Direction/ Elev/Diff Site DB

Records L
Waste Class: 147

Waste Class Desc: CHEMICAL FERTILIZER WASTES

Distance (m)

(m)

44 12 of 15 NNE/206.0 239.6 / 4.66 PEEL, REGION OF 109 INDUSTRIAL ROAD BOLTON CRC GEN

BOLTON ON L7E 1K5

Choice of Contact:

Phone No Admin:

Canada CO_OFFICIAL

Grace McKenzie

905-791-7800 Ext.3966

Order No: 20200206257

PO Box No:

Co Admin:

Country:

Generator No: ON0148314

Status:
Approval Years: 2015
Contam. Facility: No
MHSW Facility: Yes

SIC Code: 562112

SIC Description: 562112

Detail(s)

Waste Class: 252

Waste Class Desc: WASTE OILS & LUBRICANTS

Waste Class: 251

Waste Class Desc: OIL SKIMMINGS & SLUDGES

Waste Class: 221

Waste Class Desc: LIGHT FUELS

Waste Class: 263

Waste Class Desc: ORGANIC LABORATORY CHEMICALS

Waste Class: 243
Waste Class Desc: PCBS

Waste Class: 147

Waste Class Desc: CHEMICAL FERTILIZER WASTES

Waste Class: 242

Waste Class Desc: HALOGENATED PESTICIDES

Waste Class: 331

Waste Class Desc: WASTE COMPRESSED GASES

Waste Class: 121

Waste Class Desc: ALKALINE WASTES - HEAVY METALS

Waste Class: 146

Waste Class Desc: OTHER SPECIFIED INORGANICS

Waste Class: 213

Waste Class Desc: PETROLEUM DISTILLATES

Waste Class: 112

Waste Class Desc: ACID WASTE - HEAVY METALS

Waste Class: 212

Waste Class Desc: ALIPHATIC SOLVENTS

Waste Class: 148

Waste Class Desc: INORGANIC LABORATORY CHEMICALS

Waste Class: 145

Waste Class Desc: PAINT/PIGMENT/COATING RESIDUES

Waste Class: 261

Waste Class Desc: PHARMACEUTICALS

Map Key Number of Direction/ Elev/Diff Site DB

Waste Class: 312

Records

Waste Class Desc: PATHOLOGICAL WASTES

Distance (m)

Waste Class: 231

Waste Class Desc: LATEX WASTES

44 13 of 15 NNE/206.0 239.6 / 4.66 PEEL, REGION OF

(m)

109 INDUSTRIAL ROAD BOLTON CRC

Canada

CO_OFFICIAL
Grace McKenzie

905-791-7800 Ext.3966

GEN

Order No: 20200206257

BOLTON ON L7E 1K5

PO Box No: Country:

Co Admin:

Choice of Contact:

Phone No Admin:

Generator No: ON0148314

Status:

Approval Years: 2014
Contam. Facility: No
MHSW Facility: Yes

SIC Code: 562112

SIC Description: 562112

Detail(s)

Waste Class: 121

Waste Class Desc: ALKALINE WASTES - HEAVY METALS

Waste Class: 145

Waste Class Desc: PAINT/PIGMENT/COATING RESIDUES

Waste Class: 261

Waste Class Desc: PHARMACEUTICALS

Waste Class: 263

Waste Class Desc: ORGANIC LABORATORY CHEMICALS

Waste Class: 252

Waste Class Desc: WASTE OILS & LUBRICANTS

Waste Class: 243
Waste Class Desc: PCBS

Waste Class: 112

Waste Class Desc: ACID WASTE - HEAVY METALS

Waste Class: 147

Waste Class Desc: CHEMICAL FERTILIZER WASTES

Waste Class: 148

Waste Class Desc: INORGANIC LABORATORY CHEMICALS

Waste Class: 212

Waste Class Desc: ALIPHATIC SOLVENTS

Waste Class: 331

Waste Class Desc: WASTE COMPRESSED GASES

Waste Class: 146

Waste Class Desc: OTHER SPECIFIED INORGANICS

Waste Class: 221

Waste Class Desc: LIGHT FUELS

Waste Class: 242

Waste Class Desc: HALOGENATED PESTICIDES

Waste Class: 231

Elev/Diff Site DB Map Key Number of Direction/

Waste Class Desc: LATEX WASTES

Waste Class:

Records

Waste Class Desc: OIL SKIMMINGS & SLUDGES

Waste Class: 213

Waste Class Desc: PETROLEUM DISTILLATES

Waste Class:

Waste Class Desc: PATHOLOGICAL WASTES

14 of 15 NNE/206.0 239.6 / 4.66 PEEL, REGION OF Waste Management 44 109 INDUSTRIAL ROAD BOLTON CRC

(m)

GEN

Order No: 20200206257

BOLTON ON L7E 1K5

ON0148314 Generator No: PO Box No:

Distance (m)

Status: Registered Country: Canada

As of Dec 2018 Approval Years: Choice of Contact: Contam. Facility: Co Admin: MHSW Facility: Phone No Admin: SIC Code:

Detail(s)

SIC Description:

Waste Class: 112 C

Waste Class Desc: Acid solutions - containing heavy metals

Waste Class:

Waste Class Desc: Alkaline slutions - containing heavy metals

Waste Class:

Waste Class Desc: Wastes from the use of pigments, coatings and paints

Waste Class: 145 L

Wastes from the use of pigments, coatings and paints Waste Class Desc:

Waste Class:

Waste Class Desc: Other specified inorganic sludges, slurries or solids

Waste Class: 147 T

Waste Class Desc: Chemical fertilizer wastes

Waste Class: 148 C

Waste Class Desc: Misc. wastes and inorganic chemicals

Waste Class:

Waste Class Desc: Misc. wastes and inorganic chemicals

Waste Class: 212 L

Waste Class Desc: Aliphatic solvents and residues

Waste Class: 213 I

Waste Class Desc: Petroleum distillates

Waste Class: 221 I Waste Class Desc: Light fuels

Waste Class: 231 L Waste Class Desc: Latex wastes

Waste Class: 242 A

Waste Class Desc: Halogenated pesticides and herbicides

Waste Class: 243 D

Waste Class: 251 L

Waste Class Desc:

Waste Class Desc: Waste oils/sludges (petroleum based)

PCB

Waste Class: 252 L

Waste Class Desc: Waste crankcase oils and lubricants

Waste Class: 261 A

Waste Class Desc: Pharmaceuticals

Waste Class: 263 A

Waste Class Desc: Misc. waste organic chemicals

Waste Class: 312 P

Waste Class Desc: Pathological wastes

Waste Class: 331 I

Waste Class Desc: Waste compressed gases including cylinders

44 15 of 15 NNE/206.0 239.6 / 4.66 PEEL, REGION OF Waste Management 109 INDUSTRIAL ROAD BOLTON CRC

Co Admin:

Phone No Admin:

Order No: 20200206257

BOLTON ON LTE 1K5

Generator No: ON0148314 PO Box No:

Status:RegisteredCountry:CanadaApproval Years:As of Oct 2019Choice of Contact:

Contam. Facility:
MHSW Facility:
SIC Code:

Detail(s)

SIC Description:

Waste Class: 147 T

Waste Class Desc: Chemical fertilizer wastes

Waste Class: 231 L
Waste Class Desc: Latex wastes

Waste Class: 121 C

Waste Class Desc: Alkaline slutions - containing heavy metals

Waste Class: 146 T

Waste Class Desc: Other specified inorganic sludges, slurries or solids

Waste Class: 263 A

Waste Class Desc: Misc. waste organic chemicals

Waste Class: 312 P

Waste Class Desc: Pathological wastes

Waste Class: 212 L

Waste Class Desc: Aliphatic solvents and residues

Waste Class: 148 T

Waste Class Desc: Misc. wastes and inorganic chemicals

Waste Class: 331

Waste Class Desc: Waste compressed gases including cylinders

Waste Class: 252 L

Waste Class Desc: Waste crankcase oils and lubricants

Number of Elev/Diff Site DB Map Key Direction/ Records Distance (m) (m) Waste Class: 145 L Waste Class Desc: Wastes from the use of pigments, coatings and paints Waste Class: 221 I Light fuels Waste Class Desc: Waste Class: 242 A Waste Class Desc: Halogenated pesticides and herbicides Waste Class: Waste Class Desc: Waste oils/sludges (petroleum based) Waste Class: 112 C Waste Class Desc: Acid solutions - containing heavy metals Waste Class: 261 A Waste Class Desc: Pharmaceuticals Waste Class: 148 C Waste Class Desc: Misc. wastes and inorganic chemicals Waste Class: 243 D **PCB** Waste Class Desc: Waste Class: 145 B Waste Class Desc: Wastes from the use of pigments, coatings and paints 213 I Waste Class: Waste Class Desc: Petroleum distillates REGIONAL MUNICIPALITY OF PEEL NNW/141.7 45 1 of 5 240.9 / 5.95 PRT 7 INDUSTRIAL ST **BOLTON ON L7E 1K5** 19183 Location ID: retail Type: 1993-01-31 Expiry Date: Capacity (L): 2000 Licence #: 0076350081 2 of 5 NNW/141.7 240.9 / 5.95 PEEL, REGIONAL MUNICIPALITY OF 45 **GEN** 7 INDUSTRIAL RD.(BOLTON)CALEDON C/O 10 PEEL CENTRE DRIVE **BRAMPTON ON L7E 1K5** Generator No: ON0148314 PO Box No: Status: Country: 89,90 Approval Years: Choice of Contact: Contam. Facility: Co Admin: MHSW Facility: Phone No Admin: 8373 SIC Code: SIC Description: ENVIRON. ADMIN.

Detail(s)

Waste Class: 213

Waste Class Desc: PETROLEUM DISTILLATES

PEEL, REGIONAL MUNICIPALITY OF 31-536 45 3 of 5 NNW/141.7 240.9 / 5.95 **GEN** 7 INDUSTRIAL RD.(BOLTON)CALEDON C/O 10

Number of Direction/ Elev/Diff Site DB Map Key

Records Distance (m) (m)

> PEEL CENTRE DRIVE **BRAMPTON ON L7E 1K5**

Generator No: ON0148314

Status: Approval Years:

94,95,96

Contam. Facility: MHSW Facility:

8373 SIC Code: SIC Description:

Choice of Contact: Co Admin:

Phone No Admin:

PO Box No: Country:

Detail(s)

Waste Class:

Waste Class Desc: ACID WASTE - HEAVY METALS

Waste Class: 213

PETROLEUM DISTILLATES Waste Class Desc:

45 4 of 5 NNW/141.7 240.9 / 5.95

REGIONAL MUNICIPALITY OF PEEL 7 INDUSTRIAL RD

BOLTON ON

ENVIRON. ADMIN.

9900580 Instance No: Instance ID: 398448 Instance Type: FS Facility

Description:

Status:

TSSA Program Area: Maximum Hazard Rank:

5 of 5

Facility Type: **Expired Date:**

45

FS Propane Refill Cntr - Cylr Fill

EXPIRED

NNW/141.7

REGIONAL MUNICIPALITY OF PEEL 240.9 / 5.95

7 INDUSTRIAL RD **BOLTON ON**

11099216 Instance No: Instance ID: 68303

Instance Type: FS Propane Tank FS Propane Tank Description: Status: **EXPIRED**

TSSA Program Area: Maximum Hazard Rank:

Facility Type: **Expired Date:**

> 1 of 1 NNW/110.8 240.9 / 5.95 46

WWIS BOLTON ON

EXP

EXP

Order No: 20200206257

Well ID: 7196141 Construction Date:

Primary Water Use: Monitoring and Test Hole

Sec. Water Use:

Final Well Status: Monitoring and Test Hole

Water Type: Casing Material:

Elevation (m):

Audit No: Z165752

A143775 Tag:

Construction Method:

Data Entry Status:

Data Src:

Date Received: 1/28/2013 Selected Flag: Yes

Abandonment Rec:

Contractor: 7241 Form Version:

Owner:

12525 HIGHWAY 50 Street Name:

County: **PEEL**

CALEDON TOWN (ALBION) Municipality:

erisinfo.com | Environmental Risk Information Services

235

Elevation Reliability: Depth to Bedrock:

Well Depth: Overburden/Bedrock: Pump Rate: Static Water Level:

Flowing (Y/N): Flow Rate: Clear/Cloudy: **Site Info:** WKQ-005653 A0-A02

Lot:

Concession: Concession Name: Easting NAD83: Northing NAD83:

Zone:

UTM Reliability:

Bore Hole Information

Bore Hole ID: 1004244704

DP2BR: Spatial Status: Code OB: Code OB Desc: Open Hole: Cluster Kind:

Date Completed: 1/17/2013

Remarks: Elevrc Desc:

Location Source Date:

Improvement Location Source: Improvement Location Method: Source Revision Comment: Supplier Comment:

Supplier Schillent.

Overburden and Bedrock

Materials Interval

 Formation ID:
 1006139012

 Layer:
 1

 Color:
 6

 General Color:
 BROWN

 Mat1:
 01

FILL

Most Common Material:

Mat2:

Other Materials:

Mat3:

Other Materials:
Formation Top Depth: 0
Formation End Depth: 2
Formation End Depth UOM: ft

Overburden and Bedrock

Materials Interval

Formation ID: 1006139014

 Layer:
 3

 Color:
 2

 General Color:
 GREY

 Mat1:
 06

 Most Common Material:
 SILT

Mat2:

Other Materials: Mat3:

Other Materials:

Formation Top Depth: 10
Formation End Depth: 19
Formation End Depth UOM: ft

Elevation: 241.020675

Elevrc:

Zone: 17
East83: 603831
North83: 4857064
Org CS: UTM83
UTMRC: 4

UTMRC Desc: margin of error : 30 m - 100 m

Order No: 20200206257

Location Method: wwr

Overburden and Bedrock

Materials Interval

1006139013 Formation ID:

Layer: 6 Color: General Color: **BROWN** 06 Mat1: SILT

Most Common Material:

Mat2:

Other Materials:

Mat3:

Other Materials: 2 Formation Top Depth: Formation End Depth: 10 Formation End Depth UOM: ft

Annular Space/Abandonment

Sealing Record

1006139022 Plug ID:

Layer: 1 Plug From: 0 8 Plug To: Plug Depth UOM: ft

Annular Space/Abandonment

Sealing Record

Plug ID: 1006139023

2 Layer: 8 Plug From: 19 Plug To: Plug Depth UOM: ft

Method of Construction & Well

<u>Use</u>

Method Construction ID: **Method Construction Code:**

Method Construction: Direct Push

Other Method Construction:

Pipe Information

1006139011 Pipe ID:

Casing No:

Comment: Alt Name:

Construction Record - Casing

1006139017 Casing ID:

Layer: 1

Material: 5

Open Hole or Material: **PLASTIC** 0 Depth From: Depth To: 9 1.25 Casing Diameter: Casing Diameter UOM: inch Casing Depth UOM: ft

Order No: 20200206257

Construction Record - Screen

Screen ID: 1006139018

 Layer:
 1

 Slot:
 10

 Screen Top Depth:
 9

 Screen End Depth:
 19

 Screen Material:
 5

 Screen Depth UOM:
 ft

 Screen Diameter UOM:
 inch

 Screen Diameter:
 1.5

Hole Diameter

 Hole ID:
 1006139015

 Diameter:
 2.25

 Depth From:
 0

 Depth To:
 19

 Hole Depth UOM:
 ft

 Hole Diameter UOM:
 inch

47 1 of 1 NW/55.2 240.9 / 5.95 BOLTON ON

Well ID: 7196144
Construction Date:

Primary Water Use: Monitoring and Test Hole

Sec. Water Use: 0

Final Well Status: Monitoring and Test Hole

Water Type: Casing Material:

Audit No: Z165753 **Tag:** A143774

Construction Method: Elevation (m): Elevation Reliability: Depth to Bedrock: Well Depth: Overburden/Bedrock: Pump Rate:

Static Water Level: Flowing (Y/N): Flow Rate: Clear/Cloudy: Data Entry Status: Data Src:

Date Received: 1/28/2013 Selected Flag: Yes

Abandonment Rec:

Contractor: 7241 Form Version: 7

Owner:

Street Name: 12525 HIGHWAY 50

County: PEEL

Municipality: CALEDON TOWN (ALBION)
Site Info: WKQ-005653 A0-A02

Lot: Concession: Concession I

Concession Name: Easting NAD83: Northing NAD83:

Zone:

UTM Reliability:

Bore Hole Information

Bore Hole ID: 1004244713

DP2BR:

Spatial Status:
Code OB:
Code OB Desc:
Open Hole:
Cluster Kind:

Date Completed: 1/17/2013

Remarks: Elevrc Desc:

Location Source Date:

Improvement Location Source: Improvement Location Method: Source Revision Comment: Supplier Comment: **Elevation:** 241.015182

Elevrc:

Zone: 17
East83: 603775
North83: 4857041
Org CS: UTM83

UTMRC: 4

UTMRC Desc: margin of error : 30 m - 100 m

Location Method: wwr

Overburden and Bedrock

Materials Interval

Formation ID: 1006139094

Layer:

Color: 6

General Color: BROWN Mat1: 01
Most Common Material: FILL

Mat2:

Other Materials:

Mat3:

Other Materials:

Formation Top Depth: 0
Formation End Depth: 2
Formation End Depth UOM: ft

Overburden and Bedrock

Materials Interval

Formation ID: 1006139095

Layer: 2 **Color:** 6

General Color: BROWN
Mat1: 06
Most Common Material: SILT

Mat2:

Other Materials:

Mat3:

Other Materials:
Formation Top Depth: 2
Formation End Depth: 2

Formation End Depth UOM:

Overburden and Bedrock

Materials Interval

Formation ID: 1006139096

 Layer:
 3

 Color:
 2

 General Color:
 GREY

 Mat1:
 06

 Most Common Material:
 SILT

Mat2:

Other Materials: Mat3:

Other Materials:

Formation Top Depth: 2
Formation End Depth:
Formation End Depth UOM: ft

Annular Space/Abandonment

Sealing Record

 Plug ID:
 1006139107

 Layer:
 2

 Plug From:
 8.5

 Plug To:
 19.5

 Plug Depth UOM:
 ft

Annular Space/Abandonment

Sealing Record

1006139102 Plug ID:

Layer: Plug From: 0 8.5 Plug To: Plug Depth UOM: ft

Method of Construction & Well

Method Construction ID: Method Construction Code:

D

Method Construction: Direct Push

Other Method Construction:

Pipe Information

Pipe ID: 1006139093

Casing No:

Comment: Alt Name:

Construction Record - Casing

1006139099 Casing ID:

Layer: 1 Material: 5

PLASTIC Open Hole or Material: Depth From:

9.5 Depth To: 1.25 Casing Diameter: Casing Diameter UOM: inch Casing Depth UOM: ft

Construction Record - Screen

1006139100 Screen ID:

Layer: Slot: 10 Screen Top Depth: 9.5 Screen End Depth: 19.5 Screen Material: 5 Screen Depth UOM: ft Screen Diameter UOM: inch Screen Diameter: 1.5

Hole Diameter

Hole ID: 1006139097 Diameter: 2.25 0 Depth From: Depth To: 19.5 Hole Depth UOM: ft Hole Diameter UOM: inch

48 1 of 1 ENE/245.5 234.9 / -0.05

Banister Pipelines 12380 Albion Vaughn Rd

Bolton ON L7E 5R7

ON2881896 Generator No: PO Box No:

erisinfo.com | Environmental Risk Information Services

GEN

Order No: 20200206257

240

Status: Registered Country: Canada

Approval Years: As of Dec 2018

Contam. Facility: Co Admin:

MHSW Facility: Phone No Admin:

SIC Code:

Detail(s)

SIC Description:

Waste Class: 212 L

Waste Class Desc: Aliphatic solvents and residues

Waste Class: 221 I
Waste Class Desc: Light fuels

Waste Class: 221 L
Waste Class Desc: Light fuels

Waste Class: 252 L

Waste Class Desc: Waste crankcase oils and lubricants

49 1 of 1 WNW/18.1 240.9 / 5.95 WWIS

Contractor:

Owner:

Form Version:

7324

PEEL

12544 HIGHWAY 50

CALEDON TOWN (ALBION)

Order No: 20200206257

7

Well ID: 7196588 Data Entry Status:
Construction Date: Data Src:

Construction Date:
Primary Water Use: Monitoring

 Primary Water Use:
 Monitoring
 Date Received:
 2/4/2013

 Sec. Water Use:
 Selected Flag:
 Yes

 Final Well Status:
 Observation Wells
 Abandonment Rec:

Final Well Status: Observation Wells Water Type:

Casing Material:

 Audit No:
 Z147641

 Tag:
 A139186

Tag: A139186 Street Name:
Construction Method: County:
Elevation (m): Municipality:
Elevation Reliability: Site Info:
Depth to Bedrock: Lot:

Well Depth: Concession:
Overburden/Bedrock: Concession Name:
Pump Rate: Easting NAD83:
Static Water Level: Northing NAD83:

Pump Rate:Easting NAD83:Static Water Level:Northing NAD83:Flowing (Y/N):Zone:Flow Rate:UTM Reliability:

Bore Hole Information

Location Source Date: Improvement Location Source: Improvement Location Method: Source Revision Comment: Supplier Comment:

Clear/Cloudy:

Bore Hole ID: 1004248890 **Elevation:** 240.855041

DP2BR: Elevrc: Spatial Status: Zone: 17 Code OB: East83: 603701 Code OB Desc: 4856983 North83: Open Hole: Org CS: UTM83 Cluster Kind: **UTMRC**:

Date Completed: 12/13/2012 UTMRC Desc: margin of error : 30 m - 100 m

Remarks: Location Method: wwn
Elevro Desc:

Overburden and Bedrock

Materials Interval

Formation ID: 1004751221

Layer: Color: 6 General Color: **BROWN** 05 Mat1: Most Common Material: CLAY Mat2: 06 SILT Other Materials: 73 Mat3: **HARD** Other Materials: Formation Top Depth: 1.83

4.88

m

Overburden and Bedrock

Formation End Depth UOM:

Formation End Depth:

Materials Interval

1004751220 Formation ID: Layer: 2 Color: 2 **GREY** General Color: Mat1: 06 Most Common Material: SILT Mat2: 05 CLAY Other Materials: Mat3: 85 Other Materials: SOFT Formation Top Depth: 0.3 Formation End Depth: 1.83 Formation End Depth UOM: m

Overburden and Bedrock

Materials Interval

Formation ID: 1004751219

Layer: 2 Color: General Color: **GREY** 06 Mat1: Most Common Material: SILT Mat2: 11 Other Materials: **GRAVEL** Mat3: 68 Other Materials: DRY Formation Top Depth: Formation End Depth: 0.3 Formation End Depth UOM: m

Annular Space/Abandonment

Sealing Record

Plug ID: 1004751228

 Layer:
 1

 Plug From:
 0

 Plug To:
 2.95

 Plug Depth UOM:
 m

Annular Space/Abandonment

Sealing Record

Plug ID: 1004751229

 Layer:
 2

 Plug From:
 2.95

 Plug To:
 4.88

 Plug Depth UOM:
 m

Method of Construction & Well

<u>Use</u>

Method Construction ID: Method Construction Code:

Method Construction: Rotary (Convent.)

Other Method Construction:

Pipe Information

Pipe ID: 1004751218

Casing No: 0

Comment: Alt Name:

Construction Record - Casing

Casing ID: 1004751224

Layer: 1 Material: 5

Open Hole or Material:PLASTICDepth From:0Depth To:3.26Coping Pianator:0.05

Casing Diameter: 0.05
Casing Diameter UOM: cm
Casing Depth UOM: m

Construction Record - Screen

Screen ID: 1004751225

 Layer:
 1

 Slot:
 40

 Screen Top Depth:
 3.26

 Screen End Depth:
 4.79

 Screen Material:
 5

 Screen Depth UOM:
 m

 Screen Diameter UOM:
 cm

 Screen Diameter:
 3.06

Water Details

Water ID: 1004751223

 Layer:
 1

 Kind Code:
 1

 Kind:
 FRESH

 Water Found Depth:
 0.65

 Water Found Depth UOM:
 m

Hole Diameter

Hole ID: 1004751222

 Diameter:
 10

 Depth From:
 0

 Depth To:
 4.88

Direction/ Elev/Diff Site DB Map Key Number of Records Distance (m) (m) Hole Depth UOM: m Hole Diameter UOM: cm SSW/248.8 50 1 of 2 237.8 / 2.92 Saunacore Inc. SCT 8841 George Bolton Pky **Bolton ON L7E 2X8** 01-AUG-03 Established: Plant Size (ft2): Employment: --Details--Description: Prefabricated Wood Building Manufacturing SIC/NAICS Code: Description: Small Electrical Appliance Manufacturing SIC/NAICS Code: 335210 Description: All Other General-Purpose Machinery Manufacturing 333990 SIC/NAICS Code: **50** 2 of 2 SSW/248.8 237.8 / 2.92 **AUTOMOTIVE LINE TECHNOLOGY EFFICIENCY GEN** RELATED EQUI 8841 GEORGE BOLTON PARKWAY BUILDING C, **UNITS 5 & 6 BOLTON ON L7E2X8** Generator No: ON6633455 PO Box No: Registered Country: Canada Status: Approval Years: As of Dec 2018 Choice of Contact: Contam. Facility: Co Admin: MHSW Facility: Phone No Admin: SIC Code: SIC Description: Detail(s) Waste Class: 211 H Waste Class Desc: Aromatic solvents and residues Waste Class: 213 I Waste Class Desc: Petroleum distillates Waste Class: 213 T Waste Class Desc: Petroleum distillates Waste Class: 252 I Waste Class Desc: Waste crankcase oils and lubricants NNW/93.1 240.9 / 5.95 lot 3 con 7 51 1 of 1 **WWIS** ON Well ID: 4904495 Data Entry Status: **Construction Date:** Data Src: Primary Water Use: Commerical Date Received: 11/5/1974

Sec. Water Use:

Final Well Status: Water Supply Water Type:

Casing Material: Audit No: Tag:

Selected Flag: Yes

Order No: 20200206257

Abandonment Rec:

Contractor: 1556 Form Version: 1

Owner: Street Name:

Construction Method:

Elevation (m): Elevation Reliability: Depth to Bedrock: Well Depth:

Overburden/Bedrock:

Pump Rate: Static Water Level: Flowing (Y/N): Flow Rate: Clear/Cloudy: County: PEEL

Municipality: CALEDON TOWN (ALBION)

Site Info:

 Lot:
 003

 Concession:
 07

 Concession Name:
 CON

Easting NAD83: Northing NAD83: Zone:

UTM Reliability:

Bore Hole Information

Bore Hole ID: 10319278 **DP2BR:** 193

Spatial Status:

Code OB:

Code OB Desc: Bedrock

Open Hole: Cluster Kind:

Date Completed: 8/26/1974

Remarks: Elevrc Desc:

Location Source Date:

Improvement Location Source: Improvement Location Method: Source Revision Comment: Supplier Comment: **Elevation:** 241.137756

Elevrc:

Zone: 17
East83: 603804.6
North83: 4857065
Org CS:

UTMRC: 4

UTMRC Desc: margin of error: 30 m - 100 m

Order No: 20200206257

Location Method: p

Overburden and Bedrock

Materials Interval

Formation ID: 932045988

 Layer:
 3

 Color:
 3

 General Color:
 BLUE

 Mat1:
 05

 Most Common Material:
 CLAY

 Mat2:
 12

 Other Materials:
 STONES

Mat3:

Other Materials:

Formation Top Depth: 148
Formation End Depth: 180
Formation End Depth UOM: ft

Overburden and Bedrock

Materials Interval

Formation ID: 932045989

 Layer:
 4

 Color:
 2

 General Color:
 GREY

 Mat1:
 11

 Most Common Material:
 GRAVEL

 Mat2:
 05

 Other Materials:
 CLAY

Mat3:13Other Materials:BOULDERSFormation Top Depth:180Formation End Depth:193Formation End Depth UOM:ft

Overburden and Bedrock

Materials Interval

Formation ID: 932045986

Layer:

Color: 6

 General Color:
 BROWN

 Mat1:
 02

 Most Common Material:
 TOPSOIL

 Mat2:
 05

 Other Materials:
 CLAY

Mat3:

Other Materials:

Formation Top Depth: 0
Formation End Depth: 3
Formation End Depth UOM: ft

Overburden and Bedrock

Materials Interval

Formation ID: 932045987

 Layer:
 2

 Color:
 3

 General Color:
 BLUE

 Mat1:
 05

 Most Common Material:
 CLAY

Mat2:

Other Materials:

Mat3:

Other Materials:

Formation Top Depth: 3
Formation End Depth: 148
Formation End Depth UOM: ft

Overburden and Bedrock

Materials Interval

Formation ID: 932045990

 Layer:
 5

 Color:
 2

 General Color:
 GREY

 Mat1:
 17

 Most Common Material:
 SHALE

Mat2:

Other Materials:

Mat3:

Other Materials:

Formation Top Depth: 193
Formation End Depth: 225
Formation End Depth UOM: ft

Method of Construction & Well

<u>Use</u>

Method Construction ID:

Method Construction Code: 1

Method Construction: Cable Tool

Other Method Construction:

Pipe Information

Pipe ID: 10867848

Casing No: Comment: Alt Name:

Construction Record - Casing

Casing ID: 930527115

Layer: 2 Material: 4

Open Hole or Material: OPEN HOLE

Depth From:

Depth To:225Casing Diameter:6Casing Diameter UOM:inchCasing Depth UOM:ft

Construction Record - Casing

Casing ID: 930527114

Layer: 1
Material: 1
Open Hole or Material: STEEL

Depth From:

Depth To:193Casing Diameter:6Casing Diameter UOM:inchCasing Depth UOM:ft

Results of Well Yield Testing

Pump Test ID: 994904495

Pump Set At:

90 Static Level: Final Level After Pumping: 223 Recommended Pump Depth: 224 Pumping Rate: 3 Flowing Rate: Recommended Pump Rate: 1 Levels UOM: ft Rate UOM: **GPM** Water State After Test Code:

Water State After Test: CLEAR
Pumping Test Method: 2
Pumping Duration HR: 2
Pumping Duration MIN: 30
Flowing: N

Draw Down & Recovery

 Pump Test Detail ID:
 934533668

 Test Type:
 Recovery

 Test Duration:
 30

 Test Level:
 180

 Test Level UOM:
 ft

Draw Down & Recovery

 Pump Test Detail ID:
 935043972

 Test Type:
 Recovery

 Test Duration:
 60

 Test Level:
 150

Test Level UOM:

Draw Down & Recovery

 Pump Test Detail ID:
 934259137

 Test Type:
 Recovery

 Test Duration:
 15

 Test Level:
 195

 Test Level UOM:
 ft

ft

Draw Down & Recovery

 Pump Test Detail ID:
 934787795

 Test Type:
 Recovery

 Test Duration:
 45

 Test Level:
 165

 Test Level UOM:
 ft

Water Details

 Water ID:
 933792527

 Layer:
 2

 Kind Code:
 1

 Kind:
 FRESH

 Water Found Depth:
 223

 Water Found Depth UOM:
 ft

Water Details

Well ID:

 Water ID:
 933792526

 Layer:
 1

 Kind Code:
 1

 Kind:
 FRESH

 Water Found Depth:
 205

 Water Found Depth UOM:
 ft

52 1 of 1 WNW/91.0 240.9 / 5.95

7196590 Data Entry Status:

 Construction Date:
 Data Src:

 Primary Water Use:
 Monitoring

 Date Received:
 2/4/2013

Sec. Water Use: Selected Flag: Yes
Final Well Status: Observation Wells Abandonment Rec:

Water Type: Contractor: 7324
Casing Material: Form Version: 7

Audit No: Z147614 Owner:

 Tag:
 A139186
 Street Name:
 12544 HIGHWAY 50

 Construction Method:
 County:
 PEEL

 Elevation (m):
 Municipality:
 CALEDON TOWN (ALBION)

 Elevation Reliability:
 Site Info:

 Depth to Bedrock:
 Lot:

Caledon ON

WWIS

Order No: 20200206257

Well Depth: Concession:
Overburden/Bedrock: Concession Name:
Pump Rate: Easting NAD83:
Static Water Level: Northing NAD83:

Flowing (Y/N): Zone:
Flow Rate: UTM Reliability:

Clear/Cloudy:

Bore Hole Information

Bore Hole ID: 1004248896

DP2BR: Spatial Status: Code OB: Code OB Desc: Open Hole: Cluster Kind:

Date Completed: 12/13/2012

Remarks: Elevrc Desc:

Location Source Date:

Improvement Location Source: Improvement Location Method: Source Revision Comment:

Supplier Comment:

Overburden and Bedrock

Materials Interval

Formation ID: 1004751259

 Layer:
 4

 Color:
 2

 General Color:
 GREY

 Mat1:
 05

 Most Common Material:
 CLAY

Mat2:

Other Materials: Mat3: Other Materials:

Formation Top Depth: 4.19
Formation End Depth: 7.32
Formation End Depth UOM: m

Overburden and Bedrock

Materials Interval

Formation ID: 1004751258

 Layer:
 3

 Color:
 6

 General Color:
 BROWN

 Mat1:
 05

 Most Common Material:
 CLAY

Mat2:

Other Materials:

 Mat3:
 68

 Other Materials:
 DRY

 Formation Top Depth:
 1.14

 Formation End Depth:
 4.19

 Formation End Depth UOM:
 m

Overburden and Bedrock

Materials Interval

Formation ID: 1004751256

 Layer:
 1

 Color:
 2

 General Color:
 GREY

 Mat1:
 06

 Most Common Material:
 SILT

 Mat2:
 28

 Other Materials:
 SAND

 Mat3:
 11

Elevation: 240.960906

Elevrc:

Zone: 17
East83: 603653
North83: 4856928
Org CS: UTM83
UTMRC: 4

UTMRC Desc: margin of error: 30 m - 100 m

Location Method: ww

Other Materials: GRAVEL
Formation Top Depth: 0
Formation End Depth: 0.3
Formation End Depth UOM: m

Overburden and Bedrock Materials Interval

Formation ID: 1004751257

Layer: 6 Color: **BROWN** General Color: 06 Mat1: Most Common Material: SILT Mat2: 05 Other Materials: CLAY Mat3: 68 DRY Other Materials: Formation Top Depth: 0.3

1.14

m

Annular Space/Abandonment

Formation End Depth UOM:

Formation End Depth:

Plug ID: 1004751266

 Layer:
 1

 Plug From:
 0

 Plug To:
 4.9

 Plug Depth UOM:
 m

Annular Space/Abandonment

Sealing Record

Sealing Record

Plug ID: 1004751267

 Layer:
 2

 Plug From:
 4.9

 Plug To:
 7.32

 Plug Depth UOM:
 m

Method of Construction & Well

<u>Use</u>

Method Construction ID:
Method Construction Code:

Method Construction: Rotary (Convent.)

Other Method Construction:

Pipe Information

Pipe ID: 1004751255

Casing No:

Comment: Alt Name:

Construction Record - Casing

Casing ID: 1004751262

Layer: 1 Material: 5

Open Hole or Material: PLASTIC

, ,	nber of ords	Direction/ Distance (m)	Elev/Diff (m)	Site		DB
Depth From: Depth To: Casing Diameter: Casing Diameter UC Casing Depth UOM:		0 5.27 0.05 cm m				
Construction Recor	rd - Screen					
Screen ID: Layer: Slot: Screen Top Depth: Screen End Depth: Screen Material: Screen Depth UOM: Screen Diameter UC Screen Diameter:		1004751263 1 40 5.27 6.8 5 m cm 0.06				
Water Details						
Water ID: Layer: Kind Code: Kind: Water Found Depth: Water Found Depth		1004751261 1 1 FRESH 6.67 m				
Hole Diameter						
Hole ID: Diameter: Depth From: Depth To: Hole Depth UOM: Hole Diameter UOM	l:	1004751260 10 0 7.32 m cm				
<u>53</u> 1 of 1		NW/14.2	240.9 / 5.95	lot 3 con 7 ON		wwis
Well ID: Construction Date: Primary Water Use: Sec. Water Use: Final Well Status: Water Type: Casing Material: Audit No: Tag: Construction Metho Elevation (m): Elevation Reliability Depth to Bedrock: Well Depth: Overburden/Bedroc Pump Rate: Static Water Level: Flowing (Y/N): Flow Rate: Clear/Cloudy:	0 Water St	С		Data Entry Status: Data Src: Date Received: Selected Flag: Abandonment Rec: Contractor: Form Version: Owner: Street Name: County: Municipality: Site Info: Lot: Concession: Concession Name: Easting NAD83: Northing NAD83: Zone: UTM Reliability:	1 12/24/1963 Yes 2613 1 PEEL CALEDON TOWN (ALBION) 003 07 CON	

Elevation:

Elevrc:

East83:

North83:

Org CS:

UTMRC:

UTMRC Desc:

Location Method:

Zone:

241.222427

603725.6

4857032

margin of error: 100 m - 300 m

Order No: 20200206257

17

Bore Hole ID: 10315213

DP2BR: 194

Spatial Status: Code OB: Code OB Desc: Bedrock

Open Hole: Cluster Kind:

12/11/1963 Date Completed:

Remarks: Elevrc Desc:

Location Source Date:

Improvement Location Source: Improvement Location Method: **Source Revision Comment:**

Supplier Comment:

Overburden and Bedrock

Materials Interval

Formation ID: 932029752

Layer: 2 Color: 2 General Color: **GREY** 05 Mat1: Most Common Material: CLAY

Mat2:

Other Materials:

Mat3:

Other Materials:

Formation Top Depth: 23 Formation End Depth: 66 Formation End Depth UOM: ft

Overburden and Bedrock

Materials Interval

932029756 Formation ID:

Layer: 6

Color:

General Color:

09 Mat1:

Most Common Material: MEDIUM SAND

Mat2: Other Materials: CLAY

Mat3:

Other Materials:

176 Formation Top Depth: Formation End Depth: 179 Formation End Depth UOM: ft

Overburden and Bedrock

Materials Interval

Formation ID: 932029755

Layer: 5 2 Color: General Color: **GREY** Mat1: 05 Most Common Material: CLAY

Mat2:

Other Materials:

Mat3:

Other Materials:

Formation Top Depth: 154
Formation End Depth: 176
Formation End Depth UOM: ft

Overburden and Bedrock

Materials Interval

Formation ID: 932029753

 Layer:
 3

 Color:
 2

 General Color:
 GREY

 Mat1:
 05

 Most Common Material:
 CLAY

 Mat2:
 12

 Other Materials:
 STONES

Mat3:

Other Materials:

Formation Top Depth: 66
Formation End Depth: 146
Formation End Depth UOM: ft

Overburden and Bedrock

Materials Interval

Formation ID: 932029757

Layer: 7

Color: General Color:

Mat1:

llat1: 14

Most Common Material: HARDPAN

Mat2:

Other Materials:

Mat3:

Other Materials:

Formation Top Depth: 179
Formation End Depth: 188
Formation End Depth UOM: ft

Overburden and Bedrock

Materials Interval

Formation ID: 932029759

Layer: 9

Color:

General Color:

Mat1: 1

Most Common Material: HARDPAN

Mat2:

Other Materials:

Mat3:

Other Materials:

Formation Top Depth: 189
Formation End Depth: 194
Formation End Depth UOM: ft

Overburden and Bedrock

Materials Interval

Formation ID: 932029758

Layer:

Color:

General Color:

10 Mat1:

Most Common Material:

COARSE SAND

Mat2:

Other Materials:

Mat3:

Other Materials:

Formation Top Depth: 188 189 Formation End Depth: Formation End Depth UOM: ft

Overburden and Bedrock

Materials Interval

Formation ID: 932029751

Layer: Color: 5

General Color: YELLOW Mat1: 05 Most Common Material: CLAY

Other Materials:

Mat3:

Other Materials: 0 Formation Top Depth: Formation End Depth: 23 Formation End Depth UOM: ft

Overburden and Bedrock

Materials Interval

Formation ID: 932029754

4 Layer: Color: 2 **GREY** General Color: Mat1:

FINE SAND Most Common Material:

Mat2:

Other Materials:

Mat3:

Other Materials:

Formation Top Depth: 146 Formation End Depth: 154 Formation End Depth UOM: ft

Overburden and Bedrock

Materials Interval

Formation ID: 932029760

10 Layer: Color:

General Color:

17 Mat1: Most Common Material: SHALE

Mat2:

Other Materials:

Mat3:

Other Materials:

Formation Top Depth: 194 Formation End Depth: 195 Formation End Depth UOM: ft

Method of Construction & Well

<u>Use</u>

Method Construction ID:
Method Construction Code:

Method Construction: Cable Tool

Other Method Construction:

Pipe Information

Pipe ID: 10863783

Casing No:

Comment: Alt Name:

Construction Record - Casing

Casing ID: 930521302

Layer: 1
Material: 1
Open Hole or Material: STEEL

Depth From:

Depth To: 147
Casing Diameter: 4
Casing Diameter UOM: inch
Casing Depth UOM: ft

Construction Record - Screen

Screen ID: 933358957

 Layer:
 1

 Slot:
 025

 Screen Top Depth:
 147

 Screen End Depth:
 151

Screen Material:

Screen Depth UOM: ft Screen Diameter UOM: inch Screen Diameter: 4

Results of Well Yield Testing

Pump Test ID: 994900365

Pump Set At:

Static Level:122Final Level After Pumping:135Recommended Pump Depth:142Pumping Rate:7

Flowing Rate:

Recommended Pump Rate:

Levels UOM:

Rate UOM:

GPM

Water State After Test Code: Water State After Test:

Pumping Test Method: Pumping Duration HR:

Pumping Duration MIN: 0 **Flowing:** N

Water Details

Water ID: 933788319

Layer: 2 Kind Code: 1

Order No: 20200206257

1 12

Number of Direction/ Elev/Diff Site DB Map Key Records Distance (m) (m) **FRESH** Kind: Water Found Depth: 176 Water Found Depth UOM: ft Water Details Water ID: 933788320 3 Layer: Kind Code: 1 Kind: **FRESH** Water Found Depth: 188 Water Found Depth UOM: ft Water Details Water ID: 933788318 Layer: Kind Code: **FRESH** Kind: Water Found Depth: 146 Water Found Depth UOM: ft 54 1 of 1 N/202.3 239.9 / 4.95 Heading Sales and Consultants Limited GEN 55 Industrial Road **Bolton ON L7E1K5** Generator No: ON4882883 PO Box No: Status: Registered Country: Canada Approval Years: As of Oct 2019 Choice of Contact: Contam. Facility: Co Admin: MHSW Facility: Phone No Admin: SIC Code: SIC Description: Detail(s) Waste Class: 253 L Emulsified oils Waste Class Desc: 55 1 of 1 WNW/50.6 240.9 / 5.95 lot 3 con 6 WWIS ON 4905282 Well ID: Data Entry Status: **Construction Date:** Data Src: 2/9/1978 Primary Water Use: Domestic Date Received: Selected Flag: Sec. Water Use: Yes Final Well Status: Water Supply Abandonment Rec: 5206 Water Type: Contractor: Casing Material: Form Version: Audit No: Owner: Street Name: Tag: **Construction Method:** County: Elevation (m): Municipality: **CALEDON TOWN (ALBION)** Elevation Reliability: Site Info: 003 Depth to Bedrock: Lot: Well Depth: 06 Concession: Overburden/Bedrock: Concession Name: CON Pump Rate: Easting NAD83: Static Water Level: Northing NAD83:

Zone:

UTM Reliability:

Order No: 20200206257

Flow Rate:

Flowing (Y/N):

Clear/Cloudy:

Elevrc:

East83:

North83:

Org CS:

UTMRC:

UTMRC Desc:

Location Method:

Zone:

17

603664.6

4856973

margin of error: 100 m - 300 m

Order No: 20200206257

Bore Hole Information

Bore Hole ID: 10320037 Elevation: 240.98085

DP2BR:

Spatial Status:

Code OB:

Code OB Desc: Overburden

Open Hole: Cluster Kind:

11/4/1977 Date Completed:

Remarks: Elevrc Desc:

Location Source Date:

Improvement Location Source: Improvement Location Method: Source Revision Comment: Supplier Comment:

Overburden and Bedrock

Materials Interval

Formation ID: 932049417

2 Layer: Color:

BROWN General Color: Mat1: 05 Most Common Material: CLAY

Mat2:

Other Materials:

Mat3:

Other Materials:

2 Formation Top Depth: Formation End Depth: 6 Formation End Depth UOM:

Overburden and Bedrock

Materials Interval

Formation ID: 932049419

Layer: Color: 2 General Color: **GREY** 80 Mat1:

FINE SAND Most Common Material:

Mat2:

Other Materials:

Mat3:

Other Materials:

Formation Top Depth: 132 Formation End Depth: 143 Formation End Depth UOM: ft

Overburden and Bedrock

Materials Interval

932049420 Formation ID:

Layer: 5 Color: 2 General Color: **GREY** Mat1:

COARSE SAND Most Common Material:

erisinfo.com | Environmental Risk Information Services

Mat2:

Other Materials:

Mat3:

Other Materials:

Formation Top Depth: 143
Formation End Depth: 165
Formation End Depth UOM: ft

Overburden and Bedrock Materials Interval

Formation ID: 932049416

Layer: 1 Color: 6

General Color: BROWN Mat1: 02

Most Common Material: TOPSOIL

Mat2:

Other Materials:

Mat3:

Other Materials:
Formation Top Depth: 0
Formation End Depth: 2
Formation End Depth UOM: ft

Overburden and Bedrock

Materials Interval

Formation ID: 932049418

 Layer:
 3

 Color:
 3

 General Color:
 BLUE

 Mat1:
 05

 Most Common Material:
 CLAY

Mat2:

Other Materials: Mat3: Other Materials:

Formation Top Depth: 6
Formation End Depth: 132
Formation End Depth UOM: ft

Method of Construction & Well

<u>Use</u>

Method Construction ID:

Method Construction Code:

Method Construction: Cable Tool

Other Method Construction:

Pipe Information

Pipe ID: 10868607

Casing No: 1
Comment:
Alt Name:

Construction Record - Casing

Casing ID: 930528114

Layer: 1
Material: 1

Open Hole or Material:

Depth From:

152 Depth To: Casing Diameter: 6 Casing Diameter UOM: inch Casing Depth UOM: ft

STEEL

6

Construction Record - Screen

Screen ID: 933359750 Layer: 006 Slot: Screen Top Depth: 152 Screen End Depth: 160 Screen Material: Screen Depth UOM: ft Screen Diameter UOM: inch

Results of Well Yield Testing

994905282 Pump Test ID:

Pump Set At: Static Level:

Screen Diameter:

94 Final Level After Pumping: 130 Recommended Pump Depth: 160 Pumping Rate: 6 Flowing Rate: Recommended Pump Rate: 5 Levels UOM: ft **GPM** Rate UOM: Water State After Test Code: **CLEAR** Water State After Test: Pumping Test Method: 2 **Pumping Duration HR:** 2 0 **Pumping Duration MIN:** Ν Flowing:

Draw Down & Recovery

Pump Test Detail ID: 935045665 Recovery Test Type: Test Duration: 60 94 Test Level: Test Level UOM: ft

Draw Down & Recovery

934780695 Pump Test Detail ID: Recovery Test Type: Test Duration: 45 94 Test Level: Test Level UOM: ft

Draw Down & Recovery

934526582 Pump Test Detail ID: Recovery Test Type: 30 Test Duration: Test Level: 94 Test Level UOM: ft

Direction/ Elev/Diff Site DB Map Key Number of Records Distance (m) (m)

Draw Down & Recovery

Pump Test Detail ID: 934260834 Test Type: Recovery Test Duration: 15 104 Test Level: Test Level UOM: ft

Water Details

Water ID: 933793319 Layer: Kind Code: **FRESH** Kind: Water Found Depth: 143 Water Found Depth UOM: ft

WNW/37.9 12544 Highway 50 56 1 of 1 240.9 / 5.95 **EHS** Caledon ON

X:

Y:

Nearest Intersection:

Search Radius (km):

Data Entry Status:

Abandonment Rec:

Date Received:

Selected Flag:

Form Version:

Street Name:

Municipality:

Concession:

Concession Name: Easting NAD83:

Northing NAD83:

Contractor:

Owner:

County:

Site Info:

Elevrc:

Lot:

Data Src:

ON

.25

-79.709981

43.858663

2/4/2013

12544 HIGHWAY 50

CALEDON TOWN (ALBION)

Order No: 20200206257

Yes

7324

7

Municipality: Client Prov/State:

20121205007 Order No:

Status:

Report Type: Standard Select Report

Report Date: 13-DEC-12 Date Received: 05-DEC-12

Previous Site Name: Lot/Building Size:

Additional Info Ordered: City Directory; Aerial Photos

57 1 of 1 WNW/132.8 239.8 / 4.92 **WWIS** Caledon ON

Well ID: 7196589

Construction Date: Primary Water Use: Monitoring

Sec. Water Use:

Final Well Status: **Observation Wells**

Water Type: Casing Material:

Z147613 Audit No:

Tag: A139186

Construction Method: Elevation (m): Elevation Reliability:

Depth to Bedrock: Well Depth: Overburden/Bedrock:

Pump Rate: Static Water Level: Flowing (Y/N):

Flow Rate: Clear/Cloudy:

Zone: **UTM Reliability:**

Bore Hole Information

Bore Hole ID: 1004248893 Elevation: 238.69078

DP2BR:

Spatial Status: 17 Zone: 603628 Code OB: East83: Code OB Desc: North83: 4856894 Open Hole: Org CS: UTM83

UTMRC:

UTMRC Desc:

Location Method:

margin of error: 30 m - 100 m

Order No: 20200206257

wwr

Cluster Kind:

Date Completed: 12/13/2012

Remarks: Elevrc Desc:

Location Source Date:

Improvement Location Source: Improvement Location Method: Source Revision Comment:

Supplier Comment:

Overburden and Bedrock

Materials Interval

Formation ID: 1004751232

Layer: 2 Color: General Color: **GREY** Mat1: 06 Most Common Material: SILT 28 SAND Other Materials: Mat3: 81 SANDY Other Materials: 0.15 Formation Top Depth: Formation End Depth: 0.69

Overburden and Bedrock

Formation End Depth UOM:

Materials Interval

Formation ID: 1004751231

Layer: Color: 2 **GREY** General Color: Mat1: 11 **GRAVEL** Most Common Material: 06 Mat2: Other Materials: SILT Mat3: 01 Other Materials: **FILL** Formation Top Depth: 0 Formation End Depth: 0.15 Formation End Depth UOM:

Overburden and Bedrock

Materials Interval

Formation ID: 1004751233

3 Layer: 2 Color: General Color: **GREY** 05 Mat1: Most Common Material: CLAY Mat2: 06 SILT Other Materials: Mat3: 84 Other Materials: SILTY Formation Top Depth: 0.69 Formation End Depth: 1.22 Formation End Depth UOM: m

Overburden and Bedrock

Materials Interval

Formation ID: 1004751234

 Layer:
 4

 Color:
 2

 General Color:
 GREY

 Mat1:
 05

 Most Common Material:
 CLAY

Mat2: Other Materials:

Mat3:

Other Materials:

Formation Top Depth: 1.22
Formation End Depth: 3.66
Formation End Depth UOM: m

Annular Space/Abandonment

Sealing Record

Plug ID: 1004751242

 Layer:
 2

 Plug From:
 1.72

 Plug To:
 3.66

 Plug Depth UOM:
 m

Annular Space/Abandonment

Sealing Record

Plug ID: 1004751241

 Layer:
 1

 Plug From:
 0

 Plug To:
 1.72

 Plug Depth UOM:
 m

Method of Construction & Well

<u>Use</u>

Method Construction ID:
Method Construction Code:

Method Construction: Rotary (Convent.)

Other Method Construction:

Pipe Information

Pipe ID: 1004751230

Casing No:

Comment: Alt Name:

Construction Record - Casing

Casing ID: 1004751237

Layer: Material:

Material: 5
Open Hole or Material: PLASTIC

 Depth From:
 0

 Depth To:
 2.02

 Casing Diameter:
 0.05

 Casing Diameter UOM:
 cm

 Casing Depth UOM:
 m

Construction Record - Screen

Screen ID: 1004751238

 Layer:
 1

 Slot:
 40

 Screen Top Depth:
 2.02

 Screen End Depth:
 3.55

 Screen Material:
 5

 Screen Depth UOM:
 m

 Screen Diameter UOM:
 cm

 Screen Diameter:
 0.06

Water Details

Water ID: 1004751236

Layer: 1
Kind Code: 1

Kind: FRESH
Water Found Depth: 0.31
Water Found Depth UOM: m

Hole Diameter

Hole ID: 1004751235

 Diameter:
 10

 Depth From:
 0

 Depth To:
 3.66

 Hole Depth UOM:
 m

 Hole Diameter UOM:
 cm

58 1 of 16 ESE/61.5 233.3 / -1.60

LOT 2, CONCESSION 7, 12343 HIGHWAY 50

PO Box No:

Choice of Contact:

Phone No Admin:

Country:

Co Admin:

CALEDON ON L7E 1M3

CALEDON EQUIPMENT LTD.

GEN

GEN

Order No: 20200206257

 Generator No:
 ON2263500

 Status:
 97,98,99

Approval Years: 9
Contam. Facility:

MHSW Facility: SIC Code: 3551

SIC Description: READY-MIX CONCRETE

Detail(s)

Waste Class: 252

Waste Class Desc: WASTE OILS & LUBRICANTS

58 2 of 16 ESE/61.5 233.3 / -1.60 CALEDON EQUIPMENT LTD.

LOT 2, CONCESSION 7 12343 HIGHWAY 50

CALEDON ON L7E 1M3

PO Box No:

Choice of Contact:

Phone No Admin:

Country:

Co Admin:

Generator No: ON2263500

Status: Approval Years: 00,01

Contam. Facility: MHSW Facility:

SIC Code: 3551

SIC Description: READY-MIX CONCRETE

Detail(s)

Number of Direction/ Elev/Diff Site DB Map Key Records Distance (m) 252 Waste Class: Waste Class Desc: WASTE OILS & LUBRICANTS **58** 3 of 16 ESE/61.5 233.3 / -1.60 Aggmin Equipment Ltd **GEN** 12343 Highway 50 **Bolton ON** ON4933000 Generator No: PO Box No: Status: Country: Approval Years: 06 Choice of Contact: Contam. Facility: Co Admin: MHSW Facility: Phone No Admin: 532410 SIC Code: SIC Description: Construction Transportation Mining and Forestry Ma Detail(s) Waste Class: 252 Waste Class Desc: WASTE OILS & LUBRICANTS **5**8 4 of 16 ESE/61.5 233.3 / -1.60 Aggmin Equipment Ltd **GEN** 12343 Highway 50 **Bolton ON** Generator No: ON4933000 PO Box No: Status: Country: 2009 Approval Years: Choice of Contact: Contam. Facility: Co Admin: MHSW Facility: Phone No Admin: 532410 SIC Code: SIC Description: Construction Transportation Mining and Forestry Machinery and Equipment Rental and Leasing Detail(s) Waste Class: 252 Waste Class Desc: WASTE OILS & LUBRICANTS **5**8 5 of 16 ESE/61.5 233.3 / -1.60 12343 Hwy #50 **EHS Bolton ON** Order No: 20121207020 Nearest Intersection: Municipality: Status: С ON Report Type: Site Report Client Prov/State: Report Date: 10-DEC-12 Search Radius (km): .25 Date Received: 07-DEC-12 -79.703887 X: Previous Site Name: Y: 43.854938 Lot/Building Size: Additional Info Ordered: 6 of 16 ESE/61.5 233.3 / -1.60 Aggmin Equipment Ltd **5**8 **GEN** 12343 Highway 50 **Bolton ON** ON4933000 Generator No: PO Box No: Status: Country: Approval Years: 2010 Choice of Contact:

Approval Years:2010Choice of ContactContam. Facility:Co Admin:MHSW Facility:Phone No Admin:

SIC Code: 532410

SIC Description: Construction Transportation Mining and Forestry Machinery and Equipment Rental and Leasing

Detail(s)

Waste Class: 252

Waste Class Desc: WASTE OILS & LUBRICANTS

2011

532410

58 7 of 16 ESE/61.5 233.3 / -1.60 Aggmin Equipment Ltd

12343 Highway 50

GEN

GEN

Order No: 20200206257

Bolton ON

Generator No: ON4933000 PO Box No: Status: Country:

Choice of Contact: Co Admin:

Contam. Facility: MHSW Facility:

Approval Years:

Co Admin: Phone No Admin:

SIC Code:

SIC Description: Construction Transportation Mining and Forestry Machinery and Equipment Rental and Leasing

Detail(s)

Waste Class: 252

Waste Class Desc: WASTE OILS & LUBRICANTS

58 8 of 16 ESE/61.5 233.3 / -1.60 Aggmin Equipment Ltd
423.43 History 50

12343 Highway 50

Bolton ON

Generator No: ON4933000 PO Box No: Status: Country:

Approval Years: 2012 Choice of Contact: Contam. Facility: Co Admin:

MHSW Facility: Phone No Admin:

SIC Code: 532410

SIC Description: Construction Transportation Mining and Forestry Machinery and Equipment Rental and Leasing

Detail(s)

Waste Class: 252

Waste Class Desc: WASTE OILS & LUBRICANTS

58 9 of 16 ESE/61.5 233.3 / -1.60 Top Lift Enterprises GEN

12343 Hwy. 50 Bolton ON

Generator No: ON4488007 PO Box No: Status: Country:

Approval Years: 2012 Choice of Contact:
Contam. Facility: Co Admin:
MHSW Facility: Phone No Admin:

SIC Code: 333310
SIC Description: Commercial and Service Industry Machinery Manufacturing

10 of 16 ESE/61.5 233.3 / -1.60 Top Lift Enterprises 12343 Highway 50 Bolton ON

Generator No: ON8157996 PO Box No: Status: Country:

Status: Country: Approval Years: 2013 Choice of Contact:

Contam. Facility: Co Admin:

58

Number of Direction/ Elev/Diff Site DB Map Key Records Distance (m) (m)

MHSW Facility: Phone No Admin:

SIC Code: 532410

CONSTRUCTION, TRANSPORTATION, MINING, AND FORESTRY MACHINERY AND EQUIPMENT RENTAL SIC Description:

AND LEASING

Detail(s)

Waste Class: 251

Waste Class Desc: OIL SKIMMINGS & SLUDGES

Waste Class: 252

Waste Class Desc: WASTE OILS & LUBRICANTS

58 11 of 16 233.3 / -1.60 ESE/61.5 Top Lift Enterprises

12343 Highway 50 **Bolton ON L7E 1M3** **GEN**

Order No: 20200206257

ON8157996 Generator No: PO Box No:

Status:

Country: Canada CO ADMIN Approval Years: 2016 Choice of Contact: Jennifer E Harding Contam. Facility: No Co Admin: MHSW Facility: No Phone No Admin: 905-857-5200 Ext.

532410 SIC Code:

AND LEASING

SIC Description: CONSTRUCTION, TRANSPORTATION, MINING, AND FORESTRY MACHINERY AND EQUIPMENT RENTAL

Detail(s)

Waste Class: 252

Waste Class Desc: WASTE OILS & LUBRICANTS

Waste Class: 251

Waste Class Desc: OIL SKIMMINGS & SLUDGES

58 12 of 16 ESE/61.5 233.3 / -1.60 Top Lift Enterprises **GEN** 12343 Highway 50

Bolton ON L7E 1M3

PO Box No:

Generator No: ON8157996

Country: Canada Status: 2015 CO ADMIN Approval Years: Choice of Contact: No Co Admin: Jennifer E Harding Contam. Facility: MHSW Facility: No Phone No Admin: 905-857-5200 Ext.

SIC Code: 532410

CONSTRUCTION, TRANSPORTATION, MINING, AND FORESTRY MACHINERY AND EQUIPMENT RENTAL SIC Description:

AND LEASING

Detail(s)

Waste Class:

Waste Class Desc: **OIL SKIMMINGS & SLUDGES**

Waste Class:

Waste Class Desc: WASTE OILS & LUBRICANTS

58 ESE/61.5 233.3 / -1.60 Top Lift Enterprises 13 of 16 **GEN**

12343 Highway 50 **Bolton ON L7E 1M3**

Generator No: ON8157996 PO Box No:

Status: Country: Canada

Approval Years:2014Choice of Contact:CO_ADMINContam. Facility:NoCo Admin:Jennifer E HardingMHSW Facility:NoPhone No Admin:905-857-5200 Ext.

SIC Code: 532410
SIC Description: 532410
CONSTRUCTION, TRANSPORTATION, MINING, AND FORESTRY MACHINERY AND EQUIPMENT RENTAL

AND LEASING

Detail(s)

Waste Class: 251

Waste Class Desc: OIL SKIMMINGS & SLUDGES

Waste Class: 252

Waste Class Desc: WASTE OILS & LUBRICANTS

58 14 of 16 ESE/61.5 233.3 / -1.60 Top Lift Enterprises Bolton 12343 Highway 50

Generator No:ON8157996PO Box No:Status:RegisteredCountry:

Approval Years: As of Dec 2018
Contam. Facility:

MHSW Facility: SIC Code: SIC Description: Country: Canada Choice of Contact:

Co Admin: Phone No Admin:

Bolton ON L7E 1M3

Detail(s)

Waste Class: 212 L

Waste Class Desc: Aliphatic solvents and residues

Waste Class: 213 I

Waste Class Desc: Petroleum distillates

Waste Class: 221 I
Waste Class Desc: Light fuels

Waste Class: 251 L

Waste Class Desc: Waste oils/sludges (petroleum based)

Waste Class: 252 L

Waste Class Desc: Waste crankcase oils and lubricants

58 15 of 16 ESE/61.5 233.3 / -1.60 Top Lift Enterprises Bolton 12343 Highway 50 Bolton ON L7E 1M3

Generator No: ON8157996 Status: Registered

Approval Years: As of Oct 2019
Contam. Facility:

Contam. Facility: MHSW Facility: SIC Code: SIC Description: PO Box No:
Country: Canada
Choice of Contact:

Order No: 20200206257

Choice of Contact Co Admin: Phone No Admin:

Detail(s)

Waste Class: 213 I

Waste Class Desc: Petroleum distillates

Waste Class: 221 I

	Number Records		Direction/ Distance (m)	Elev/Diff (m)	Site		DB
Waste Class De	esc:		Light fuels				
Waste Class: Waste Class De	esc:		251 L Waste oils/sludges	(petroleum based)			
Waste Class: Waste Class De	esc:		252 L Waste crankcase oi	ls and lubricants			
Waste Class: Waste Class De	esc:		212 L Aliphatic solvents a	nd residues			
<u>58</u> 1	16 of 16		ESE/61.5	233.3 / -1.60	Top Lift Enterprises 12343 Hwy 50 Caledon ON NA		SPL
Ref No: Site No: Incident Dt: Year: Incident Cause Incident Event: Contaminant N Contaminant L Contaminant U Environment In Nature of Impar Receiving Medi Receiving Env: MOE Response Dt MOE Arvl on MOE Reported Dt Document C Incident Reaso Site Name: Site County/Dis Site Geo Ref M Incident Summ Contaminant Q	code: lame: lame: imit 1: Freq 1: IN No 1: mpact: ct: lium: : e: n Scn: Dt: Closed: on: estrict: leth: hary:		(HBP	ty of Peel	Discharger Report: Material Group: Health/Env Conseq: Client Type: Sector Type: Agency Involved: Nearest Watercourse: Site Address: Site District Office: Site Postal Code: Site Region: Site Municipality: Site Lot: Site Conc: Northing: Easting: Site Geo Ref Accu: Site Map Datum: SAC Action Class: Source Type:	1 - Administrative Corporation 12343 Hwy 50 Halton-Peel NA Central Caledon NA NA NA NA NA	
<u>59</u> 1	1 of 1		NNW/135.6	240.9 / 5.95	2 INDUSTRIAL RD, CA Caledon ON	ALEDON <unofficial></unofficial>	SPL
Ref No: Site No: Incident Dt: Year: Incident Cause Incident Event: Contaminant N Contaminant Li Contaminant U Environment In Nature of Impar Receiving Med Receiving Env: MOE Response Dt MOE Arvl or MOE Reported Dt Document C	: Code: Ilame: Ilame: Imit 1: Freq 1: IN No 1: Impact: Ilium: Ili	4754-66D 11/2/2004 Overturn - 13 DIESEL F Confirmed Soil Contal Land	Truck Or Trailer UEL I		Discharger Report: Material Group: Health/Env Conseq: Client Type: Sector Type: Agency Involved: Nearest Watercourse: Site Address: Site District Office: Site Postal Code: Site Region: Site Municipality: Site Lot: Site Conc: Northing: Easting: Site Geo Ref Accu: Site Map Datum: SAC Action Class:	Oil Halton-Peel Central Caledon Spill to Land	

Number of Direction/ Elev/Diff Site DB Map Key Records Distance (m) (m)

Incident Reason: Other - Reason not otherwise defined Source Type: 2 INDUSTRIAL RD, CALEDON<UNOFFICIAL>

Site Name:

Site County/District: Site Geo Ref Meth: Incident Summary:

MVA caused 530 L diesel to rd. Cleaned

530 L Contaminant Qty:

NNW/109.8 60 1 of 1 240.9 / 5.95 **WWIS BOLTON ON**

7196142 Well ID: Data Entry Status:

Construction Date:

Primary Water Use: Monitoring and Test Hole

Sec. Water Use:

Final Well Status: Monitoring and Test Hole

Water Type: Casing Material:

Audit No: Z165751 Tag: A143690

Construction Method: Elevation (m): Elevation Reliability: Depth to Bedrock: Well Depth:

Overburden/Bedrock: Pump Rate: Static Water Level: Flowing (Y/N): Flow Rate: Clear/Cloudy:

Data Src:

Date Received: 1/28/2013 Selected Flag: Yes Abandonment Rec:

Contractor: 7241 Form Version: Owner:

Street Name: 12525 HIGHWAY 50

PEEL County:

Municipality: CALEDON TOWN (ALBION) WKQ-005653 A0-A02 Site Info:

Lot: Concession: Concession Name: Easting NAD83: Northing NAD83: Zone:

UTM Reliability:

Bore Hole Information

Bore Hole ID: 1004244707 Elevation: 241.351852

DP2BR: Spatial Status: Code OB: Code OB Desc: Open Hole:

Cluster Kind:

Date Completed: 1/17/2013

Remarks: Elevrc Desc:

Location Source Date:

Improvement Location Source: Improvement Location Method: Source Revision Comment:

Supplier Comment:

Elevrc:

Zone: 17 603802 East83: North83: 4857091 Org CS: UTM83 **UTMRC**:

UTMRC Desc: margin of error: 30 m - 100 m

Order No: 20200206257

Location Method:

Overburden and Bedrock

Materials Interval

Formation ID: 1006139026

Layer: Color: 6

General Color: **BROWN** Mat1: 06 Most Common Material: SILT

Mat2:

Other Materials:

Mat3:

Other Materials:

Formation Top Depth: 2 Formation End Depth: 10 ft Formation End Depth UOM:

Overburden and Bedrock

Materials Interval

1006139025 Formation ID:

Layer: 1 Color: 6 General Color: **BROWN** 01 Mat1: **FILL**

Most Common Material:

Mat2:

Other Materials: Mat3: Other Materials:

0 Formation Top Depth: Formation End Depth: 2 Formation End Depth UOM:

Overburden and Bedrock

Materials Interval

Formation ID: 1006139027

3 Layer: Color: **GREY** General Color: Mat1: 06 Most Common Material: SILT

Mat2:

Other Materials:

Mat3:

Other Materials: Formation Top Depth: 10 20 Formation End Depth:

Formation End Depth UOM: ft

Annular Space/Abandonment

Sealing Record

1006139036 Plug ID: Layer:

0.5 Plug From: 8 Plug To: Plug Depth UOM: ft

Annular Space/Abandonment

Sealing Record

1006139037 Plug ID:

3 Layer: Plug From: 9 19 Plug To: Plug Depth UOM: ft

Annular Space/Abandonment

Sealing Record

Plug ID: 1006139035

Layer: 0 Plug From:

0.5 Plug To: Plug Depth UOM: ft

Method of Construction & Well

<u>Use</u>

Method Construction ID: D **Method Construction Code:**

Method Construction: Direct Push

Other Method Construction:

Pipe Information

Pipe ID: 1006139024

Casing No:

Comment: Alt Name:

Construction Record - Casing

Casing ID: 1006139030

Layer: Material: 5

PLASTIC Open Hole or Material:

Depth From:

Depth To: 9 Casing Diameter: 1.25 Casing Diameter UOM: inch Casing Depth UOM: ft

Construction Record - Screen

Screen ID: 1006139031

Layer: Slot: 10 Screen Top Depth: 9 Screen End Depth: 19

Screen Material: 5 Screen Depth UOM: ft Screen Diameter UOM: inch

Hole Diameter

Screen Diameter:

Hole ID: 1006139028 Diameter: 2.25 0 Depth From: Depth To: 19

1.5

Hole Depth UOM: ft Hole Diameter UOM: inch

61 1 of 2 WNW/41.7 240.9 / 5.95 12550 Highway 50, Vaughan **PINC** ON

Incident ID: Incident No: 859806

FS-Pipeline Incident Type: Status Code: Pipeline Damage Reason Est

Fuel Occurrence Tp:

Fuel Type:

RC Established Tank Status:

Health Impact: Environment Impact: Property Damage: No Service Interupt:

Enforce Policy: Yes

Public Relation: Pipeline System:

Direction/ Elev/Diff Site DB Map Key Number of Records Distance (m) (m)

Regulator Location:

3943929 Depth: Task No:

Spills Action Centre: Pipe Material: Method Details: E-mail PSIG:

Fuel Category: Natural Gas Attribute Category: FS-Perform P-line Inc Invest

Date of Occurrence: 2012/08/20 Occurrence Start

Date:

Operation Type: Pipeline Type: Regulator Type: Summary:

12550 Highway 50, Vaughan - Pipeline Hit

Reported By: John Todorovski

Affiliation: Occurrence Desc:

Damage Reason: Notification to one call center made but not sufficient

Notes:

61 2 of 2 WNW/41.7 240.9 / 5.95 12550 Regional Road 50, Bolton **PINC**

Incident ID: Health Impact: 835966 Incident No: Environment Impact:

Type: FS-Pipeline Incident Property Damage: Yes

Status Code: Pipeline Damage Reason Est Service Interupt:

Enforce Policy: Fuel Occurrence Tp: Yes Fuel Type: Public Relation:

Tank Status: RC Established Pipeline System: 3887169 Task No: Depth: Spills Action Centre: Pipe Material: E-mail PSIG:

Method Details: Fuel Category: Natural Gas Attribute Category:

FS-Perform P-line Inc Invest Regulator Location:

Date of Occurrence: 2012/07/05 Occurrence Start

Date:

Operation Type: Pipeline Type: Regulator Type:

Summary: 12550 Regional Road 50, Bolton - 1" Pipeline Hit

Reported By: Bill Reid - Enbridge

Affiliation: Occurrence Desc:

Excavation practices not sufficient Damage Reason:

Notes:

62 1 of 1 E/212.8 232.9 / -2.05 lot 2 con 7 **WWIS BOLTON ON**

Order No: 20200206257

7229211 Well ID: Data Entry Status:

Construction Date: Data Src: Primary Water Use: Test Hole Date Received: 10/10/2014

Sec. Water Use: Selected Flag: Yes Final Well Status: 0 Abandonment Rec:

Water Type: Contractor: 7215 Casing Material: Form Version:

Audit No: Z183544 Owner:

A169227 Street Name: 12379 ALBION VAUGHAN RD Tag: Construction Method: County: Municipality: **CALEDON TOWN (ALBION)** Elevation (m): Elevation Reliability: Site Info:

Depth to Bedrock: 002 Well Depth: 07 Concession: Overburden/Bedrock: CON

Pump Rate:Easting NAD83:Static Water Level:Northing NAD83:Flowing (Y/N):Zone:

Flow Rate: UTM Reliability: Clear/Cloudy:

Bore Hole Information

Bore Hole ID: 1005158883 **Elevation:** 233.014816

 DP2BR:
 Elevrc:

 Spatial Status:
 Zone:
 17

 Code OB:
 East83:
 604224

 Code OB Desc:
 North83:
 4856821

 Open Hole:
 Org CS:
 UTM83

Cluster Kind: UTMRC: 4

Date Completed:9/17/2014UTMRC Desc:margin of error : 30 m - 100 mRemarks:Location Method:digit

Remarks: Location Method: digit
Elevrc Desc:
Location Source Date:

Overburden and Bedrock

Materials Interval

Improvement Location Source: Improvement Location Method: Source Revision Comment: Supplier Comment:

Formation ID: 1005389778

 Layer:
 1

 Color:
 6

 General Color:
 BROWN

 Mat1:
 05

 Most Common Material:
 CLAY

Mat2: 06
Other Materials: SILT

Mat3:

Other Materials:

Formation Top Depth: 0
Formation End Depth: 11.5
Formation End Depth UOM: ft

Annular Space/Abandonment

Sealing Record

Plug ID: 1005389785

 Layer:
 1

 Plug From:
 11.5

 Plug To:
 5.5

 Plug Depth UOM:
 ft

Annular Space/Abandonment

Sealing Record

Plug ID: 1005389786

 Layer:
 2

 Plug From:
 5.5

 Plug To:
 1

 Plug Depth UOM:
 ft

Annular Space/Abandonment

Sealing Record

Plug ID: 1005389787

 Layer:
 3

 Plug From:
 1

 Plug To:
 0

 Plug Depth UOM:
 ft

Method of Construction & Well

<u>Use</u>

Method Construction ID: Method Construction Code:

2

Method Construction: Rotary (Convent.)

Other Method Construction:

Pipe Information

 Pipe ID:
 1005389777

 Casina No:
 0

Casing No: Comment: Alt Name:

Construction Record - Casing

Casing ID: 1005389781

Layer:

Material: 5
Open Hole or Material: PLASTIC

Depth From: 6.5
Depth To: -2
Casing Diameter: 2
Casing Diameter UOM: inch
Casing Depth UOM: ft

Construction Record - Screen

Screen ID: 1005389782

 Layer:
 1

 Slot:
 10

 Screen Top Depth:
 1.5

 Screen End Depth:
 6.5

 Screen Material:
 5

 Screen Depth UOM:
 ft

 Screen Diameter UOM:
 inch

 Screen Diameter:
 2

Hole Diameter

Hole ID: 1005389779

 Diameter:
 9

 Depth From:
 11.5

 Depth To:
 0

 Hole Depth UOM:
 ft

 Hole Diameter UOM:
 inch

1 of 1

Order No: 20111020051 Nearest Intersection:

Status: C Municipality:

Report Type:Standard ReportClient Prov/State:ONReport Date:10/26/2011Search Radius (km):0.25

240.9 / 5.95

12550 Highway 50 (Queen Street S), Bolton

Bolton ON

EHS

Order No: 20200206257

WNW/6.8

63

Number of Direction/ Elev/Diff Site DB Map Key

10/20/2011 4:56:41 PM -79.709846 Date Received: X: Previous Site Name: Y: 43.858962

(m)

Distance (m)

Lot/Building Size: Additional Info Ordered:

Records

64 1 of 1 E/211.4 232.9 / -2.05 **WWIS**

7205569 Well ID: Data Entry Status: Yes

Construction Date: Data Src: Primary Water Use: Date Received: 7/30/2013

Sec. Water Use: Selected Flag: Yes Final Well Status: Abandonment Rec: 7215 Water Type: Contractor:

Casing Material: Form Version: 8 Audit No: C21876 Owner: A145092 Street Name:

Tag: **Construction Method:** County: **PEEL** Elevation (m): Municipality: CALEDON TOWN (ALBION) Elevation Reliability: Site Info:

Depth to Bedrock: Lot: Well Depth: Concession: Overburden/Bedrock: Concession Name: Pump Rate: Easting NAD83: Static Water Level: Northing NAD83:

Flowing (Y/N): Zone:

4/17/2013

UTM Reliability: Flow Rate: Clear/Cloudy:

Bore Hole Information

Improvement Location Method: Source Revision Comment: Supplier Comment:

1 of 1

Bore Hole ID: 1004469461 Elevation: 232.97055

DP2BR: Elevrc: Spatial Status: Zone: 17 East83: 604227 Code OB: Code OB Desc: North83: 4856816

Open Hole: Org CS: UTM83 Cluster Kind: **UTMRC**:

Date Completed: UTMRC Desc: margin of error: 30 m - 100 m Location Method: Remarks: wwr

Elevrc Desc:

Location Source Date: Improvement Location Source:

WWIS BOLTON ON

Order No: 20200206257

Well ID: 7219133 Data Entry Status:

E/225.6

Construction Date: Data Src:

Primary Water Use: Date Received: 4/10/2014 Monitoring Sec. Water Use: Selected Flag: Yes Final Well Status: **Observation Wells** Abandonment Rec:

Water Type: Contractor: 6902

Casing Material: Form Version: Audit No: Z166585 Owner: A159597 Street Name: 12370 ALBION-VAUGHAN RD. Tag:

233.2 / -1.70

Construction Method: PEEL County:

Municipality: CALEDON TOWN (ALBION) Elevation (m): Elevation Reliability: Site Info:

65

Depth to Bedrock:

Well Depth: Overburden/Bedrock: Pump Rate: Static Water Level:

Flowing (Y/N): Flow Rate: Clear/Cloudy: Lot: Concession: Concession Name: Easting NAD83: Northing NAD83:

Zone: UTM Reliability:

Bore Hole Information

Bore Hole ID: 1004731171

DP2BR: Spatial Status: Code OB: Code OB Desc: Open Hole: Cluster Kind:

Date Completed: 3/27/2014

Remarks: Elevrc Desc:

Location Source Date:

Improvement Location Source: Improvement Location Method: Source Revision Comment:

Supplier Comment:

Overburden and Bedrock

Materials Interval

Formation ID: 1005140783

4 Layer: Color: 2 **GREY** General Color: Mat1: 06 Most Common Material: SILT 05 Mat2: Other Materials: CLAY Mat3: 12 Other Materials: **STONES**

Formation Top Depth: 0.8
Formation End Depth: 6.9
Formation End Depth UOM: m

Overburden and Bedrock

Materials Interval

Formation ID: 1005140780

 Layer:
 1

 Color:
 8

 General Color:
 BLACK

Mat1:

Most Common Material:

Mat2:

Other Materials:

Mat3:

Other Materials:

Formation Top Depth: 0
Formation End Depth: 0.1
Formation End Depth UOM: m

Overburden and Bedrock

Elevation: 233.178787

Elevrc:

 Zone:
 17

 East83:
 604227

 North83:
 4856836

 Org CS:
 UTM83

UTMRC: 4

UTMRC Desc: margin of error : 30 m - 100 m

Order No: 20200206257

Location Method: www

Materials Interval

Formation ID: 1005140782

Layer: Color: **GREY** General Color: Mat1: 01 Most Common Material: **FILL** Mat2: 05 Other Materials: CLAY Mat3: 06 Other Materials: SILT 0.4 Formation Top Depth: 8.0 Formation End Depth: Formation End Depth UOM: m

Overburden and Bedrock

Materials Interval

Formation ID: 1005140784

 Layer:
 5

 Color:
 6

 General Color:
 BROWN

 Mat1:
 28

 Most Common Material:
 SAND

Mat2:

Other Materials:

Mat3:66Other Materials:DENSEFormation Top Depth:6.9Formation End Depth:7.6Formation End Depth UOM:m

Overburden and Bedrock

Materials Interval

Formation ID: 1005140781

Layer: 2 Color: General Color: **GREY** Mat1: 11 Most Common Material: **GRAVEL** Mat2: 28 Other Materials: SAND Mat3: 12 **STONES** Other Materials: 0.1 Formation Top Depth: Formation End Depth: 0.4 Formation End Depth UOM: m

Annular Space/Abandonment

Sealing Record

Plug ID: 1005140791

 Layer:
 1

 Plug From:
 0

 Plug To:
 4.6

 Plug Depth UOM:
 m

Method of Construction & Well

Use

Method Construction ID: Method Construction Code: Method Construction:

Other Method Construction:

Boring

Pipe Information

1005140779 Pipe ID:

Casing No:

Comment: Alt Name:

Construction Record - Casing

Casing ID: 1005140787

Layer: Material:

5 **PLASTIC** Open Hole or Material:

Depth From: n Depth To: 4.6 Casing Diameter: 5.1 Casing Diameter UOM: cm Casing Depth UOM:

Construction Record - Screen

Screen ID: 1005140788

Layer: 10 Slot: Screen Top Depth: 4.6 Screen End Depth: 8.5 Screen Material: 5 Screen Depth UOM: m Screen Diameter UOM: cm Screen Diameter: 5.7

Hole Diameter

Hole ID: 1005140785

Diameter: Depth From: Depth To:

Hole Depth UOM: m Hole Diameter UOM: cm

E/194.8 232.9 / -2.05 12343 Hwy 50 67 1 of 1 **EHS Bolton ON**

Order No: 20120807056

Status: С

Report Type: Standard Select Report

Report Date: 16-AUG-12 07-AUG-12 Date Received:

Previous Site Name: Lot/Building Size: Additional Info Ordered: Nearest Intersection: Municipality: ON Client Prov/State: Search Radius (km): .25 -79.70298 X:

Y: 43.85677

NNW/98.8 12543 Highway No. 50 68 1 of 5 241.2 / 6.25 Caledon ON

CA

Elev/Diff Site DB Map Key Number of Direction/ Records Distance (m) (m)

2150-4UBQXB Certificate #:

Application Year: 01 2/26/01 Issue Date: Approval Type: Industrial air Status: Approved

New Certificate of Approval Application Type: Client Name: Michael Mario Savo 12543 Highway No. 50 Client Address:

Client City: Caledon Client Postal Code: L7E 1M4

This application is for one automotive paint spray booth, equipped with dry type paint arrestors for overspray **Project Description:**

control, for the application of solvent based refinish coatings to repaired auto body components and complete

vehicles, discharging solvent based vapours to the atmosphere through one roof mounted stack.

Contaminants: **Emission Control:**

> 68 2 of 5 NNW/98.8 241.2 / 6.25 Michael Mario Savo

12543 Highway No. 50 Caledon Ontario L7E 1M4

EBR

Order No: 20200206257

Caledon ON

EBR Registry No: IA00E1826 Decision Posted: Ministry Ref No: 8572-4RJQA6 **Exception Posted:**

Instrument Decision Section: Notice Type: Notice Stage: 800478261 Act 1: March 02, 2001 Notice Date: Act 2:

November 29, 2000 Proposal Date: Site Location Map:

2000 Year:

Instrument Type: (EPA s. 9) - Approval for discharge into the natural environment other than water (i.e. Air)

Off Instrument Name:

Posted By: Michael Mario Savo Company Name:

Site Address: Location Other: Proponent Name:

Proponent Address: 12543 Highway No. 50, Caledon Ontario, L7E 1M4

Comment Period:

URL:

Site Location Details:

12543 Highway No. 50 Caledon Ontario L7E 1M4 Caledon

3 of 5 NNW/98.8 241.2 / 6.25 12543 Highway 50 68 **EHS Bolton ON L7E 1M4**

20050517022 Order No:

Status:

Report Type:

Report Date: 5/19/2005 5/17/2005 Date Received:

Previous Site Name: Lot/Building Size:

Additional Info Ordered: Title Search Nearest Intersection: Municipality: Regional Municipality of York

ON Client Prov/State: Search Radius (km): 0.25 -79.709197 X: Y: 43.859034

NNW/98.8 68 4 of 5 241.2 / 6.25 12543 Highway 50 **EHS Bolton ON L7E 1M4**

Order No: 20080903011 Nearest Intersection:

С Municipality: Status:

erisinfo.com | Environmental Risk Information Services

Direction/ Elev/Diff Site DB Map Key Number of

> Records Distance (m) (m)

Standard Report Client Prov/State: ON Report Type: Report Date: 9/5/2008 Search Radius (km): 0.25 9/3/2008 -79.709035 Date Received: X: Y: 43.859224 Previous Site Name:

Lot/Building Size:

Title Search Additional Info Ordered:

NNW/98.8 68 5 of 5 241.2 / 6.25 Michael Mario Savo **ECA** 12543 Highway No. 50

Caledon ON L7E 1M4

Longitude:

Geometry X:

Geometry Y:

Latitude:

-79.70975

43.859158

Order No: 20200206257

2150-4UBQXB MOE District: Halton-Peel Approval No: City:

Approval Date: 2001-02-26

Approved Status: Record Type: ECA Link Source: IDS SWP Area Name: Toronto

ECA-AIR Approval Type: Project Type: AIR

Address: 12543 Highway No. 50

Full Address:

https://www.accessenvironment.ene.gov.on.ca/instruments/8572-4RJQA6-14.pdf Full PDF Link:

NNW/139.6 69 1 of 1 240.9 / 5.95 **BORE** ON

Borehole ID: 590486 Inclin FLG: No

215501081 OGF ID: Initial Entry SP Status: Status: Unknown Surv Elev: No Type: Outcrop Piezometer: No

Primary Name: Use: OGS-OLW-62-581

Completion Date: Municipality:

Static Water Level: Lot: Primary Water Use: Township: Latitude DD:

Sec. Water Use: 43.859897 Total Depth m: 1.2 Longitude DD: -79.708209

Depth Ref: **Ground Surface** UTM Zone: 17 603812 Depth Elev: Easting: 4857123 Drill Method: Northing:

Orig Ground Elev m: 240 Location Accuracy:

Not Applicable Elev Reliabil Note: Accuracy:

DEM Ground Elev m: 241 Concession: Location D:

Survey D: Comments:

Borehole Geology Stratum

218340007 Geology Stratum ID: Mat Consistency: Material Moisture: Top Depth: 0 **Bottom Depth:** 1.2 Material Texture: Material Color: Non Geo Mat Type:

Till Material 1: Geologic Formation: Material 2: Silt Geologic Group: Material 3: Clay Geologic Period: Material 4: Depositional Gen:

Gsc Material Description: diamicton: cl to cl/si matrix

Di si cl **Note: Many records provided by the department have a truncated [Stratum Description] field. Stratum Description:

Source

Direction/ Elev/Diff Site DB Map Key Number of Records Distance (m) (m)

Data Survey Source Appl: Spatial/Tabular Source Type:

Ontario Geological Survey Source Orig: Source Iden: 6 Source Date: Varies to 2004 1:50,000 Scale or Res: Confidence: Horizontal: NAD83

Verticalda: Mean Average Sea Level Observatio:

Ontario Geological Survey Fieldwork Mapping Source Name: YPDT Master Database A: 210335794 Source Details:

Confiden 1: Location taken from OGS 1:50,000 maps by CAMC staff or consultants.

Source List

NAD83 Source Identifier: Horizontal Datum:

Data Survey Mean Average Sea Level Source Type: Vertical Datum: Source Date: Varies to 2004 Projection Name: Universal Transvers Mercator

Scale or Resolution: 1:50,000

Source Name: Ontario Geological Survey Fieldwork Mapping

Ontario Geological Survey Source Originators:

S/221.4 236.6 / 1.71 Fleetex Transport Ltd 70 1 of 2 **GEN** 30 Simona Drive

Bolton ON L7E 4E8

ON3635886 Generator No: PO Box No:

Status: Country:

Canada Approval Years: 2016 Choice of Contact: CO OFFICIAL Contam. Facility: No Co Admin: Sam Sharma MHSW Facility: 9059516700 Ext. No Phone No Admin:

484110 SIC Code:

SIC Description: GENERAL FREIGHT TRUCKING, LOCAL

Detail(s)

Waste Class: 252

Waste Class Desc: WASTE OILS & LUBRICANTS

S/221.4 236.6 / 1.71 Fleetex Transport Ltd 70 2 of 2 **GEN**

30 Simona Drive **Bolton ON L7E 4E8**

ON3635886 Generator No: PO Box No: Status: Country: 2015 Choice of Contact: Approval Years:

CO OFFICIAL Contam. Facility: No Co Admin: Sam Sharma MHSW Facility: Phone No Admin: 9059516700 Ext. No SIC Code: 484110

GENERAL FREIGHT TRUCKING, LOCAL SIC Description:

Detail(s)

Waste Class: 252

Waste Class Desc: WASTE OILS & LUBRICANTS

71 1 of 3 NW/79.4 241.7 / 6.80 Vincent Dimauro

12553 Highway 50 Caledon Ontario L7E 5T3

EBR

Order No: 20200206257

Canada

Caledon ON

EBR Registry No: IA04E0613 Decision Posted: Ministry Ref No: 8248-5X4SMQ **Exception Posted:**

Notice Type: Instrument Decision Section:

DB Number of Direction/ Elev/Diff Site Map Key Records Distance (m) (m)

803008662 Notice Stage: Act 1: Notice Date: July 26, 2004 Act 2:

April 07, 2004 Proposal Date: Site Location Map:

2004 Year:

Instrument Type: (EPA s. 9) - Approval for discharge into the natural environment other than water (i.e. Air)

Off Instrument Name:

Posted By:

Company Name: Vincent Dimauro

Site Address: Location Other: Proponent Name: Proponent Address:

12553 Highway 50, Caledon Ontario, L7E 5T3

Comment Period:

URL:

Site Location Details:

12553 HIghway 50 Caledon Ontario L7E 5T3 Caledon

NW/79.4 241.7 / 6.80 Vincent Dimauro 71 2 of 3 CA 12553 Highway 50

Caledon ON

Certificate #: 3962-62VLH9 2004 Application Year: 7/19/2004 Issue Date: Approval Type: Air Approved Status:

Application Type: Client Name: Client Address: Client City: Client Postal Code: Project Description: Contaminants:

Emission Control:

NW/79.4 Vincent Dimauro 71 3 of 3 241.7 / 6.80

12553 Highway 50 Caledon ON L7E 5T3

3962-62VLH9 **MOE District:** Halton-Peel Approval No:

Approval Date: 2004-07-19 City: Approved Longitude: -79.71026599999999 Status: Latitude: Record Type: ECA 43.859524

Link Source: IDS Toronto SWP Area Name:

Approval Type: **ECA-AIR** Project Type: AIR

Address: 12553 Hlghway 50

Full Address:

Full PDF Link: https://www.accessenvironment.ene.gov.on.ca/instruments/8248-5X4SMQ-14.pdf

235.9 / 1.03 Fleetex Transport Ltd S/236.9 72 1 of 2 **GEN**

30 Simona Drive **Bolton ON L7E 4E8**

Geometry X:

Geometry Y:

ECA

Order No: 20200206257

ON3635886 PO Box No: Generator No:

Registered Canada Status: Country:

Number of Direction/ Elev/Diff Site DB Map Key Records Distance (m) (m)

As of Dec 2018 Approval Years: Choice of Contact: Contam. Facility:

Co Admin: MHSW Facility: Phone No Admin: SIC Code:

Detail(s)

SIC Description:

Waste Class: 252 L

Waste Class Desc: Waste crankcase oils and lubricants

Fleetex Transport Ltd **72** 2 of 2 S/236.9 235.9 / 1.03 **GEN** 30 Simona Drive

Bolton ON L7E 4E8

Generator No: ON3635886 PO Box No:

Status: Registered Country: Canada As of Oct 2019 Choice of Contact: Approval Years: Co Admin: Contam. Facility: MHSW Facility: Phone No Admin:

Detail(s)

SIC Code: SIC Description:

252 L Waste Class:

Waste Class Desc: Waste crankcase oils and lubricants

NW/63.8 73 1 of 1 241.9 / 6.95 **WWIS BOLTON ON**

Well ID: 7263877 Data Entry Status:

Construction Date: Data Src: Primary Water Use: Monitoring Date Received: 5/27/2016

Sec. Water Use: Selected Flag: Yes **Observation Wells** Final Well Status: Abandonment Rec:

Water Type: Contractor: 6607 Casing Material: Form Version:

Audit No: Z170061 Owner: A196699 Street Name: 12563 HWY 50

Tag: County: **Construction Method:** PEEL

Elevation (m): Municipality: CALEDON TOWN (ALBION) Elevation Reliability: Site Info: Depth to Bedrock: Lot: Well Depth: Concession:

Overburden/Bedrock: Concession Name: Pump Rate: Easting NAD83: Static Water Level: Northing NAD83: Flowing (Y/N): Zone:

UTM Reliability: Flow Rate: Clear/Cloudy:

Bore Hole Information

Bore Hole ID: 241.982894 1006023696 Elevation:

DP2BR: Elevrc:

Spatial Status: Zone: 17 603719 Code OB: East83: Code OB Desc: 4857108 North83: Open Hole: Org CS: UTM83 Cluster Kind: **UTMRC:**

Date Completed: 5/11/2016 **UTMRC Desc:** margin of error: 30 m - 100 m

Remarks: Location Method: wwr

Elevrc Desc:

Location Source Date:

Improvement Location Source: Improvement Location Method: Source Revision Comment: Supplier Comment:

Overburden and Bedrock Materials Interval

Formation ID: 1006079707

 Layer:
 1

 Color:
 6

 General Color:
 BROWN

Mat1: 28 Most Common Material: SAND Mat2: 11 Other Materials: **GRAVEL** Mat3: 77 LOOSE Other Materials: Formation Top Depth: 0 Formation End Depth: 0.6

Overburden and Bedrock

Formation End Depth UOM:

Materials Interval

Formation ID: 1006079709

m

 Layer:
 3

 Color:
 2

 General Color:
 GREY

 Mat1:
 05

 Most Common Material:
 CLAY

Mat2:

Other Materials:

Mat3:66Other Materials:DENSEFormation Top Depth:4.5Formation End Depth:6Formation End Depth UOM:m

Overburden and Bedrock

Materials Interval

Formation ID: 1006079708

Layer: 2 **Color:** 6

BROWN General Color: Mat1: 05 Most Common Material: CLAY 06 Mat2: Other Materials: SILT Mat3: 66 DENSE Other Materials: Formation Top Depth: 0.6 Formation End Depth: 4.5 Formation End Depth UOM: m

Annular Space/Abandonment

Sealing Record

Plug ID: 1006079716

 Layer:
 1

 Plug From:
 0

 Plug To:
 0.3

 Plug Depth UOM:
 m

Annular Space/Abandonment

Sealing Record

Plug ID: 1006079717

 Layer:
 2

 Plug From:
 0.3

 Plug To:
 2.7

 Plug Depth UOM:
 m

Method of Construction & Well

<u>Use</u>

Method Construction ID:
Method Construction Code:
Method Construction:

6
Boring

Other Method Construction:

Pipe Information

Pipe ID: 1006079706

Casing No:

Comment: Alt Name:

Construction Record - Casing

Casing ID: 1006079712

Layer:

 Material:
 5

 Open Hole or Material:
 PLASTIC

 Depth From:
 0.1

 Depth To:
 3

 Casing Diameter:
 5.1

Casing Diameter UOM: cm
Casing Depth UOM: m

Construction Record - Screen

Screen ID: 1006079713

 Layer:
 1

 Slot:
 10

 Screen Top Depth:
 3

 Screen End Depth:
 6

 Screen Material:
 5

 Screen Depth UOM:
 m

 Screen Diameter UOM:
 cm

 Screen Diameter:
 6.4

Hole Diameter

Hole ID: 1006079710

 Diameter:
 21

 Depth From:
 0

 Depth To:
 6

 Hole Depth UOM:
 m

Мар Кеу	/ Number of Records		Direction/ Elev/Diff Distance (m) (m)		Site	DB	
Hole Diamete	er UOM:		cm				
<u>74</u>	1 of 6		W/248.7	239.9 / 4.95	Peri Formwork Systems Inc. 45 Nixon Rd Bolton ON L7E 1K1	SCT	
Established: Plant Size (ft Employment	t²):		01-JUN-80				
Details Description: SIC/NAICS O			Material Handling E 333920	Equipment Manufa	acturing		
Description: SIC/NAICS C			Other Ornamental a	and Architectural I	Metal Product Manufacturing		
Description: SIC/NAICS C			Hardware Manufac 332510	turing			
Description: SIC/NAICS Code:			Other Ornamental a				
<u>74</u>	2 of 6		W/248.7	239.9 / 4.95	Peri Formworks Systems, Inc. Canada 45 Nixon Road Bolton ON L7E 1K1	GEN	
		ON9358	920		PO Box No:		
Status: Approval Ye		2011			Country: Choice of Contact:		
Contam. Fac MHSW Facili					Co Admin: Phone No Admin:		
SIC Code: SIC Descript	•	327420					
<u>74</u>	3 of 6		W/248.7	239.9 / 4.95	Peri Formworks Systems, Inc. Canada 45 Nixon Road Bolton ON L7E 1K1	GEN	
Generator No: ON935		ON9358	920		PO Box No:		
Status: Approval Ye	ars:	2012			Country: Choice of Contact:		
Contam. Fac	ility:				Co Admin: Phone No Admin:		
MHSW Facility: SIC Code: SIC Description:		327420	Gypsum Product M	lanufacturing	r none no Admin.		
<u>74</u>	4 of 6		W/248.7	239.9 / 4.95	Peri Formworks Systems, Inc. Canada 45 Nixon Road Bolton ON	GEN	
Generator No:		ON9358	920		PO Box No:		
		2013			Country: Choice of Contact:		
Contam. Fac MHSW Facili					Co Admin: Phone No Admin:		
SIC Code:		327420	27420				
SIC Description:		GYPSUM PRODUCT MANUFACTURING					

Map Key Number of Direction/ Elev/Diff Site DB

Waste Class: 122

Records

Waste Class Desc: ALKALINE WASTES - OTHER METALS

Distance (m)

(m)

Waste Class: 212

Waste Class Desc: ALIPHATIC SOLVENTS

Waste Class: 145

Waste Class Desc: PAINT/PIGMENT/COATING RESIDUES

Waste Class: 221

Waste Class Desc: LIGHT FUELS

Waste Class: 112

Waste Class Desc: ACID WASTE - HEAVY METALS

Waste Class: 252

Waste Class Desc: WASTE OILS & LUBRICANTS

Waste Class: 231

Waste Class Desc: LATEX WASTES

74 5 of 6 W/248.7 239.9 / 4.95 Peri Formworks Systems, Inc. Canada 45 Nixon Road

Bolton ON L7E 1K1

Generator No: ON9358920 PO Box No:

Status: Registered Country: Canada

Approval Years:As of Dec 2018Choice of Contact:Contam. Facility:Co Admin:MHSW Facility:Phone No Admin:SIC Code:

Detail(s)

SIC Description:

Waste Class: 112 C

Waste Class Desc: Acid solutions - containing heavy metals

Waste Class: 122 0

Waste Class Desc: Alkaline slutions - containing other metals and non-metals (not cyanide)

Waste Class: 145 l

Waste Class Desc: Wastes from the use of pigments, coatings and paints

Waste Class: 212 L

Waste Class Desc: Aliphatic solvents and residues

Waste Class:
Waste Class Desc:

Waste Class:

Waste Class:

Waste Class Desc:

Light fuels

231 L

Latex wastes

Waste Class: 252 L

Waste Class Desc: Waste crankcase oils and lubricants

Bolton ON L7E 1K1

Order No: 20200206257

Generator No: ON9358920 PO Box No:

Status: Registered Country: Canada

Approval Years: As of Oct 2019 Choice of

Approval Years: As of Oct 2019 Choice of Contact:
Contam. Facility: Co Admin:
MHSW Facility: Phone No Admin:
SIC Code:

Detail(s)

SIC Description:

Waste Class: 221 I
Waste Class Desc: Light fuels

Waste Class: 212 L

Waste Class Desc: Aliphatic solvents and residues

Waste Class: 122 C

Waste Class Desc: Alkaline slutions - containing other metals and non-metals (not cyanide)

Waste Class: 252 L

Waste Class Desc: Waste crankcase oils and lubricants

Waste Class: 145 I

Waste Class Desc: Wastes from the use of pigments, coatings and paints

Waste Class: 231 L
Waste Class Desc: Latex wastes

Waste Class: 112 C

Waste Class Desc: Acid solutions - containing heavy metals

75 1 of 1 ESE/117.5 231.7 / -3.22 WWIS

Well ID: 7212225 Data Entry Status: Yes

 Construction Date:
 Data Src:

 Primary Water Use:
 Date Received:
 12/2/2013

 Sec. Water Use:
 Selected Flag:
 Yes

Final Well Status:Abandonment Rec:Water Type:Contractor:6607Casing Material:Form Version:8

 Audit No:
 C22189
 Owner:

 Tag:
 A146848
 Street Name:

Construction Method: County: PEEL

 Elevation (m):
 Municipality:
 CALEDON TOWN (ALBION)

 Elevation Reliability:
 Site Info:

Depth to Bedrock:

Well Depth:

Overburden/Bedrock:

Pump Rate:

Easting NAD83:

Concession Name:

Easting NAD83:

Fump Rate: Easting NAD83:
Static Water Level: Northing NAD83:
Flowing (Y/N): Zone:
Flow Rate: UTM Reliability:

Clear/Cloudy:

Bore Hole Information

 Bore Hole ID:
 1004658473
 Elevation:
 231.598098

 DP2BR:
 Elevrc:

 Spatial Status:
 Zone:
 17

 Code OB:
 East83:
 604256

 Code OB.
 Eastes.
 604236

 Code OB Desc:
 North83:
 4856656

 Open Hole:
 Org CS:
 UTM83

 Cluster Kind:
 UTMRC:
 4

Date Completed: 10/18/2013 UTMRC Desc: margin of error : 30 m - 100 m

Number of Direction/ Elev/Diff Site DB Map Key

Records Distance (m) (m)

Remarks: Elevrc Desc:

Location Source Date:

Improvement Location Source: Improvement Location Method: Source Revision Comment:

Supplier Comment:

N/247.6 239.9 / 4.95 HI-TEK ENGINEERED DESIGN 76 1 of 7

TRANSPORTATION 4 INDUSTRIAL ROAD **CALEDON TOWN ON**

Location Method:

wwr

CA

GEN

Order No: 20200206257

Certificate #: 8-3065-95-95 Application Year: 3/9/1995 Issue Date: Approval Type: Industrial air Approved Status:

Application Type: Client Name: Client Address: Client City: Client Postal Code:

Project Description: WASTE OIL FURNACE MODEL CB-2800

Suspended Particulate Matter, Nitrogen Oxides, Sulphur Dioxide, Zinc Contaminants:

Emission Control: No Controls

N/247.6 ALL PURPOSE FLOAT SERVICES INC. 76 2 of 7 239.9 / 4.95

4 INDUSTRIAL ROAD

PO Box No:

Choice of Contact:

Phone No Admin:

Country:

Co Admin:

BOLTON ON L7E 1K6

ON1864700 Generator No: Status:

Approval Years:

94,95,96,97,98,99,00,01

Contam. Facility: MHSW Facility:

4569 SIC Code:

SIC Description: OTHER TRUCK./TRANS.

Detail(s)

Waste Class: 252

Waste Class Desc: WASTE OILS & LUBRICANTS

76 3 of 7 N/247.6 239.9 / 4.95 HI-TEK ENGINEERED DESIGN **GEN**

TRANSPORTATION 4 INDUSTRIAL ROAD **BOLTON ON L7E 1K6**

Generator No: ON2010200 PO Box No: Status: Country:

Choice of Contact: Approval Years: 95,96,97,98 Contam. Facility: Co Admin: Phone No Admin: MHSW Facility:

4561 SIC Code: GEN. FREIGHT TRUCK. SIC Description:

Detail(s)

Waste Class: 252

Waste Class Desc: WASTE OILS & LUBRICANTS

4 of 7 N/247.6 239.9 / 4.95 4 Industrial Road 76 **EHS**

Bolton ON L7E 1K6

20071002010 Order No: Nearest Intersection: Status: Municipality: Report Type: CAN - Complete Report Client Prov/State:

10/9/2007 0.25 Report Date: Search Radius (km): Date Received: 10/2/2007 X: -79.707586 43.860846

Previous Site Name: Y: Lot/Building Size:

Fire Insur. Maps And /or Site Plans; City Directory Additional Info Ordered:

76 5 of 7 N/247.6 239.9 / 4.95 Genant Enterprises Inc. CA 4 Industrial Rd

Certificate #: 1608-7E7Q7V 2008 Application Year: Issue Date: 5/15/2008

Approval Type: Waste Management Systems

Status: Approved

Application Type: Client Name: Client Address: Client City: Client Postal Code:

Project Description: Contaminants: **Emission Control:**

76

N/247.6 239.9 / 4.95 HI-Tek Engineered Design Transportation GEN

Vaughan ON

4 Industrial Road **Bolton ON L7E 1K6**

Generator No: ON5024327 PO Box No: Status:

Country: Choice of Contact: Approval Years: 2009 Contam. Facility: Co Admin: Phone No Admin:

MHSW Facility: 484229 SIC Code:

6 of 7

Other Specialized Freight (except Used Goods) Trucking Local SIC Description:

Detail(s)

Waste Class:

Waste Class Desc: ALIPHATIC SOLVENTS

Waste Class:

WASTE OILS & LUBRICANTS Waste Class Desc:

76 7 of 7 N/247.6 239.9 / 4.95 Genant Enterprises Inc. **ECA** 4 Industrial Rd

Order No: 20200206257

Vaughan ON L7E 1S1 Approval No: 1608-7E7Q7V **MOE District:**

Halton-Peel 2008-05-15 Approval Date: City: Longitude:

-79.70712999999999 Status: Approved Record Type: **ECA** Latitude: 43.860237

Link Source: IDS Geometry X:

SWP Area Name: Toronto Geometry Y:

Approval Type:ECA-WASTE MANAGEMENT SYSTEMSProject Type:WASTE MANAGEMENT SYSTEMS

Address: 4 Industrial Rd

Full Address:
Full PDF Link: https://www.accessenvironment.ene.gov.on.ca/instruments/7513-7E2P8T-14.pdf

77 1 of 1 NNW/212.5 240.9 / 5.95 lot 3 con 7 WWIS

Well ID: 4904095 Data Entry Status:

Construction Date: Data Entry Status.

Primary Water Use: Industrial Date Received: 7/3/1973
Sec. Water Use: 0 Selected Flag: Yes
Final Well Status: Water Supply Abandonment Rec:

Water Type:Contractor:4610Casing Material:Form Version:1Audit No:Owner:

Tag: Street Name:

Construction Method: County: PEEL

Elevation (m):Municipality:CALEDON TOWN (ALBION)Elevation Reliability:Site Info:

Depth to Bedrock: Lot: 003
Well Depth: Concession: 07

Well Depth:Concession:07Overburden/Bedrock:Concession Name:CONPump Rate:Easting NAD83:

Pump Rate: Easting NAD83:
Static Water Level: Northing NAD83:
Flowing (Y/N): Zone:

Flowing (Y/N): Zone:
Flow Rate: UTM Reliability:
Clear/Cloudy:

Bore Hole Information

Bore Hole ID: 10318883 **Elevation:** 240.987411

DP2BR: Elevrc:
Spatial Status: Zone: 17

 Code OB:
 0
 East83:
 603834.6

 Code OB Desc:
 Overburden
 North83:
 4857203

Open Hole: Org CS: Cluster Kind: UTMRC:

Date Completed: 3/15/1973 UTMRC Desc: margin of error : 30 m - 100 m

Order No: 20200206257

Remarks: Location Method: p

Location Source Date:

Improvement Location Source:
Improvement Location Method:

Overburden and Bedrock Materials Interval

Source Revision Comment: Supplier Comment:

Formation ID: 932044246

 Layer:
 5

 Color:
 3

 General Color:
 BLUE

 Mat1:
 05

Most Common Material: CLAY

Mat2: Other Materials:

Mat3:

Other Materials:

Formation Top Depth: 98 Formation End Depth: 149 Formation End Depth UOM: ft

Overburden and Bedrock

Materials Interval

932044244 Formation ID:

3 Layer: Color: General Color: **BLUE** 05 Mat1: CLAY Most Common Material:

Mat2:

Other Materials: Mat3: Other Materials:

45 Formation Top Depth: Formation End Depth: 85 Formation End Depth UOM:

Overburden and Bedrock

Materials Interval

Formation ID: 932044243

2 Layer: Color: 3 **BLUE** General Color: 05 Mat1: Most Common Material: CLAY 12 Mat2: **STONES** Other Materials:

Mat3:

Other Materials:

Formation Top Depth: 18 Formation End Depth: 45 Formation End Depth UOM: ft

Overburden and Bedrock

Materials Interval

Formation ID: 932044245

Layer: 3 Color: General Color: **BLUE** Mat1: 05 Most Common Material: CLAY Mat2: **GRAVEL**

Mat3:

Other Materials: Other Materials:

85 Formation Top Depth: Formation End Depth: 98 Formation End Depth UOM: ft

Overburden and Bedrock

Materials Interval

Formation ID: 932044242

Layer: Color: BROWN General Color:

Mat1: 05
Most Common Material: CLAY

Mat2:

Other Materials:

Mat3:

Other Materials:

Formation Top Depth: 0
Formation End Depth: 18
Formation End Depth UOM: ft

Overburden and Bedrock

Materials Interval

Formation ID: 932044247

 Layer:
 6

 Color:
 3

 General Color:
 BLUE

 Mat1:
 08

Most Common Material: FINE SAND

Mat2:

Other Materials:

Mat3:

Other Materials:

Formation Top Depth: 149
Formation End Depth: 162
Formation End Depth UOM: ft

Method of Construction & Well

<u>Use</u>

Method Construction ID:

Method Construction Code:

Method Construction: Cable Tool

Other Method Construction:

Pipe Information

Pipe ID: 10867453

Casing No:

Comment: Alt Name:

Construction Record - Casing

Casing ID: 930526588

Layer: 1
Material: 1
Open Hole or Material: STEEL

Depth From:

Depth To: 158
Casing Diameter: 7
Casing Diameter UOM: inch
Casing Depth UOM: ft

Construction Record - Screen

 Screen ID:
 933359477

 Layer:
 1

 Slot:
 025

 Slot:
 025

 Screen Top Depth:
 159

 Screen End Depth:
 162

Screen Material:

Screen Depth UOM: ft Screen Diameter UOM: inch Screen Diameter: 6

Results of Well Yield Testing

Pump Test ID: 994904095

Pump Set At:
Static Level: 127
Final Level After Pumping: 154
Recommended Pump Depth: 154
Pumping Rate: 5

Flowing Rate: Recommended Pump Rate: 5 Levels UOM: ft Rate UOM: **GPM** Water State After Test Code: **CLEAR** Water State After Test: Pumping Test Method: 2 **Pumping Duration HR:** 0 **Pumping Duration MIN:** Flowing: Ν

Draw Down & Recovery

 Pump Test Detail ID:
 934532526

 Test Type:
 Draw Down

 Test Duration:
 30

 Test Level:
 154

 Test Level UOM:
 ft

Draw Down & Recovery

 Pump Test Detail ID:
 935042820

 Test Type:
 Draw Down

 Test Duration:
 60

 Test Level:
 154

 Test Level UOM:
 ft

Draw Down & Recovery

 Pump Test Detail ID:
 934786660

 Test Type:
 Draw Down

 Test Duration:
 45

 Test Level:
 154

 Test Level UOM:
 ft

Draw Down & Recovery

 Pump Test Detail ID:
 934257994

 Test Type:
 Draw Down

 Test Duration:
 15

 Test Level:
 146

 Test Level UOM:
 ft

Water Details

 Water ID:
 933792130

 Layer:
 1

 Kind Code:
 1

 Kind:
 FRESH

Water Found Depth: 149
Water Found Depth UOM: ft

78 1 of 1 WNW/116.5 240.9 / 5.95 lot 3 con 6 ON WWIS

Well ID: 4903682 Data Entry Status:
Construction Date: Data Src:

Construction Date:

Primary Water Use:

Domestic

Data Src:

1

Pate Received:

9/23/1971

 Sec. Water Use:
 0

 Selected Flag:
 Yes

 Final Well Status:
 Water Supply

 Abandonment Rec:

Water Type: Contractor: 4610
Casing Material: Form Version: 1
Audit No: Owner:

Tag: Street Name:
Construction Method: County: PEEL

 Elevation (m):
 Municipality:
 CALEDON TOWN (ALBION)

 Elevation Reliability:
 Site Info:

Elevation Reliability: Site Info:
Depth to Bedrock: Lot: 003

Well Depth: Concession: 06
Overburden/Bedrock: Concession Name: CON
Pump Pote: Footing NAD93:

Pump Rate: Easting NAD83:
Static Water Level: Northing NAD83:

Flowing (Y/N): Zone:
Flow Rate: UTM Reliability:

Bore Hole Information

Clear/Cloudy:

 Bore Hole ID:
 10318515
 Elevation:
 240.84848

 DP2BR:
 Elevrc:

 Spatial Status:
 Zone:
 17

 Code OB:
 0
 East83:
 603554.6

 Code OB:
 0
 East83:
 603554.6

 Code OB Desc:
 Overburden
 North83:
 4856988

 Open Hole:
 Org CS:

 Cluster Kind:
 UTMRC:
 4

Date Completed: 8/23/1971 UTMRC Desc: margin of error : 30 m - 100 m

Remarks: Location Method: p4
Elevrc Desc:

Order No: 20200206257

Overburden and Bedrock Materials Interval

Location Source Date: Improvement Location Source: Improvement Location Method: Source Revision Comment: Supplier Comment:

Formation ID: 932042637

 Layer:
 7

 Color:
 3

 General Color:
 BLUE

 Mat1:
 09

Most Common Material: MEDIUM SAND

Mat2: 05

Other Materials: CLAY Mat3:

Other Materials:

Formation Top Depth: 104
Formation End Depth: 178
Formation End Depth UOM: ft

Overburden and Bedrock

Materials Interval

932042631 Formation ID:

Layer: 6 Color: General Color: **BROWN** Mat1: 05 Most Common Material: CLAY Mat2: 11 GRAVEL

Other Materials:

Mat3:

Other Materials: 0 Formation Top Depth: Formation End Depth: 13 Formation End Depth UOM: ft

Overburden and Bedrock

Materials Interval

932042638 Formation ID:

Layer: 8 Color: 3 General Color: **BLUE** Mat1: 11 **GRAVEL** Most Common Material: Mat2: 80

Other Materials:

FINE SAND Mat3: 10

Other Materials: **COARSE SAND**

Formation Top Depth: 178 Formation End Depth: 184 Formation End Depth UOM: ft

Overburden and Bedrock

Materials Interval

Formation ID: 932042632

Layer: 2 Color: 3 General Color: **BLUE** Mat1: 05 Most Common Material: CLAY

Mat2:

Other Materials:

Mat3:

Other Materials:

Formation Top Depth: 13 57 Formation End Depth: Formation End Depth UOM: ft

Overburden and Bedrock

Materials Interval

932042634 Formation ID:

Layer: 4 3 Color: General Color: **BLUE** Mat1: 05 CLAY Most Common Material:

Mat2:

Other Materials:

Mat3:

Other Materials:

Formation Top Depth: 66
Formation End Depth: 87
Formation End Depth UOM: ft

Overburden and Bedrock

Materials Interval

Formation ID: 932042636

 Layer:
 6

 Color:
 3

 General Color:
 BLUE

 Mat1:
 09

Most Common Material: MEDIUM SAND

Mat2: 05 Other Materials: CLAY

Mat3:

Other Materials:

Formation Top Depth: 96
Formation End Depth: 104
Formation End Depth UOM: ft

Overburden and Bedrock

Materials Interval

Formation ID: 932042639

 Layer:
 9

 Color:
 3

 General Color:
 BLUE

 Mat1:
 05

 Most Common Material:
 CLAY

Mat2:

Other Materials:

Mat3:

Other Materials:

Formation Top Depth: 184
Formation End Depth: 186
Formation End Depth UOM: ft

Overburden and Bedrock

Materials Interval

Formation ID: 932042635

 Layer:
 5

 Color:
 3

 General Color:
 BLUE

 Mat1:
 05

 Most Common Material:
 CLAY

 Mat2:
 06

 Other Materials:
 SILT

Mat3:

Other Materials:

Formation Top Depth: 87
Formation End Depth: 96
Formation End Depth UOM: ft

Overburden and Bedrock

Materials Interval

Formation ID: 932042633

 Layer:
 3

 Color:
 3

General Color: BLUE Mat1: 14

Most Common Material: HARDPAN

Mat2:

Other Materials:

Mat3:

Other Materials:

Formation Top Depth: 57
Formation End Depth: 66
Formation End Depth UOM: ft

Method of Construction & Well

<u>Use</u>

Method Construction ID: Method Construction Code:

1

Method Construction:
Other Method Construction:

Cable Tool

Pipe Information

 Pipe ID:
 10867085

 Casing No:
 1

Comment: Alt Name:

Construction Record - Casing

Casing ID: 930526077

Layer: 1
Material: 1
Open Hole or Material: STEEL

Depth From:

Depth To: 182
Casing Diameter: 5
Casing Diameter UOM: inch
Casing Depth UOM: ft

Construction Record - Screen

 Screen ID:
 933359413

 Layer:
 1

 Slot:
 035

 Screen Top Depth:
 182

 Screen End Depth:
 186

 Screen Material:

Screen Depth UOM: ft Screen Diameter UOM: inch Screen Diameter: 5

Results of Well Yield Testing

Pump Test ID: 994903682

Pump Set At: Static Level:

Static Level:132Final Level After Pumping:172Recommended Pump Depth:180

Pumping Rate: Flowing Rate:

Recommended Pump Rate:

Levels UOM: ft GPM

Water State After Test Code:

Water State After Test: CLEAR Pumping Test Method: 2

Pumping Duration HR: Pumping Duration MIN:

Flowing: N

Draw Down & Recovery

Pump Test Detail ID:934785559Test Type:Draw DownTest Duration:45

Test Level: 172
Test Level UOM: ft

Draw Down & Recovery

Pump Test Detail ID:934531418Test Type:Draw DownTest Duration:30Test Level:157

Test Level: 157
Test Level UOM: ft

Draw Down & Recovery

 Pump Test Detail ID:
 935050475

 Test Type:
 Draw Down

 Test Duration:
 60

 Test Level:
 172

Test Level: 172
Test Level UOM: ft

Draw Down & Recovery

 Pump Test Detail ID:
 934256886

 Test Type:
 Draw Down

 Test Duration:
 15

 Test Level:
 145

 Test Level UOM:
 ft

Water Details

Water ID: 933791723

Layer: 1
Kind Code: 1

Kind: FRESH
Water Found Depth: 87
Water Found Depth UOM: ft

Water Details

 Water ID:
 933791724

 Layer:
 2

 Kind Code:
 1

 Kind:
 FRESH

 Water Found Depth:
 178

 Water Found Depth UOM:
 ft

79 1 of 5 N/243.7 240.0 / 5.13 PICASO TRUCKLINES INC. 68 COMMERCIAL RD EASR

BOLTON ON L7E 1K4

 Approval No:
 R-004-7678746502
 SWP Area Name:
 Toronto

 Status:
 REGISTERED
 MOE District:
 Halton-Peel

 Date:
 2016-11-16
 Municipality:
 BOLTON

 Date:
 2016-11-16
 Municipality:
 BOLTON

 Record Type:
 EASR
 Latitude:
 43.879166670000004

 Link Source:
 MOFA
 Longitude:
 -79.73805556

Project Type:Waste Management SystemGeometry X:Full Address:Geometry Y:Approval Type:EASR-Waste Management System

Full PDF Link: http://www.accessenvironment.ene.gov.on.ca/AEWeb/ae/ViewDocument.action?documentRefID=2027119

79 2 of 5 N/243.7 240.0 / 5.13 Hi Tek Engineered 68 Commerial Road GEN

Bolton ON L7E1K6

Co Admin: Phone No Admin:

Generator No: ON9330733 PO Box No:

Status:RegisteredCountry:CanadaApproval Years:As of Dec 2018Choice of Contact:

Contam. Facility:
MHSW Facility:
SIC Code:
SIC Description:

Detail(s)

Waste Class: 212 L

Waste Class Desc: Aliphatic solvents and residues

Waste Class: 221 I
Waste Class Desc: Light fuels

Waste Class: 252 L

Waste Class Desc: Waste crankcase oils and lubricants

79 3 of 5 N/243.7 240.0 / 5.13 9135626 CANADA INC.

68 COMMERCIAL RD BOLTON ON L7E 1K4

R-004-1110237880 SWP Area Name: Toronto Approval No: Status: REGISTERED **MOE District:** Halton-Peel 2017-09-19 Municipality: BOLTON Date: Record Type: **EASR** Latitude: 43.86055556

Link Source: MOFA Longitude: -79.70750000000001

Project Type: Waste Management System Geometry X:

Full Address: Geometry Y:

Approval Type:EASR-Waste Management SystemFull PDF Link:http://www.accessenvironment.ene.gov.on.ca/AEWeb/ae/ViewDocument.action?documentRefID=2043259

79 4 of 5 N/243.7 240.0 / 5.13 9135626 Canada Inc.

68 Commercial Road Caledon ON L7E 1C2

Order No: 20200206257

MOE District: Approval No: 6871-BAVJQV 2019-04-15 Approval Date: City: Status: Approved Longitude: Record Type: **ECA** Latitude: Link Source: IDS Geometry X: SWP Area Name: Geometry Y:

Approval Type:ECA-WASTE MANAGEMENT SYSTEMSProject Type:WASTE MANAGEMENT SYSTEMS

Address: 68 Commercial Road

Full Address:

Full PDF Link: https://www.accessenvironment.ene.gov.on.ca/instruments/8450-B9UKSM-14.pdf

79 5 of 5 N/243.7 240.0 / 5.13 Hi Tek Engineered 68 Commerial Road GEN

Co Admin:

Phone No Admin:

Bolton ON L7E1K6

Generator No:ON9330733PO Box No:Status:RegisteredCountry:CanadaApproval Years:As of Oct 2019Choice of Contact:

Contam. Facility: MHSW Facility: SIC Code: SIC Description:

Detail(s)

Waste Class: 212 L

Waste Class Desc: Aliphatic solvents and residues

Waste Class: 252 L

Waste Class Desc: Waste crankcase oils and lubricants

Waste Class: 221 I
Waste Class Desc: Light fuels

80 1 of 1 ESE/29.1 230.9/-4.05 lot 2 con 7 ON WWIS

Well ID: 4900361 Data Entry Status:

Construction Date:
Primary Water Use:
Sec. Water Use:
Sec. Water Use:
Abandoned-Supply
Data Src:
1
2/12/1954
Selected Flag:
Yes
Final Well Status:
Abandonment Rec:

Water Type: Contractor: 1307
Casing Material: Form Version: 1
Audit No: Owner:
Tag: Street Name:

Construction Method: County: PEEL

Elevation (m):Municipality:CALEDON TOWN (ALBION)Elevation Reliability:Site Info:

 Depth to Bedrock:
 Lot:
 002

 Well Depth:
 Concession:
 07

Well Depth: Concession: 07
Overburden/Bedrock: Concession Name: CON
Pump Rate: Easting NAD83:

Static Water Level:

Flowing (Y/N):

Flow Rate:

Clear/Cloudy:

Northing NAD83:

Zone:

UTM Reliability:

Bore Hole Information

Bore Hole ID: 10315209 **Elevation:** 230.921401

DP2BR: Elevrc:
Spatial Status: Zone: 17

 Code OB:
 0
 East83:
 604228.6

 Code OB Desc:
 Overburden
 North83:
 4856559

 Open Hole:
 Org CS:

 Cluster Kind:
 UTMRC:
 5

 Date Completed:
 11/25/1953
 UTMRC Desc:
 margin of error : 100 m - 300 m

Order No: 20200206257

Remarks: Location Method: p5
Elevrc Desc:

Location Source Date:

Improvement Location Source: Improvement Location Method: Source Revision Comment: Supplier Comment:

Overburden and Bedrock Materials Interval

Formation ID: 932029732

 Layer:
 2

 Color:
 2

 General Color:
 GREY

 Mat1:
 05

 Most Common Material:
 CLAY

 Mat2:
 12

 Other Materials:
 STONES

Mat3:

Other Materials:

Formation Top Depth: 12
Formation End Depth: 21
Formation End Depth UOM: ft

Overburden and Bedrock

Materials Interval

Formation ID: 932029735

 Layer:
 5

 Color:
 2

 General Color:
 GREY

 Mat1:
 09

Most Common Material: MEDIUM SAND

Mat2: 11
Other Materials: GRAVEL

Mat3:

Other Materials:

Formation Top Depth: 40
Formation End Depth: 45
Formation End Depth UOM: ft

Overburden and Bedrock

Materials Interval

Formation ID: 932029731

 Layer:
 1

 Color:
 6

 General Color:
 BROWN

 Mat1:
 05

 Most Common Material:
 CLAY

Most Common Material: Mat2:

Other Materials:

Mat3:

Other Materials:

Formation Top Depth: 0
Formation End Depth: 12
Formation End Depth UOM: ft

Overburden and Bedrock

Materials Interval

Formation ID: 932029733

Layer: 3

 Color:
 2

 General Color:
 GREY

 Mat1:
 09

Most Common Material: MEDIUM SAND

Mat2: 11
Other Materials: GRAVEL

Mat3:

Other Materials:

Formation Top Depth: 21
Formation End Depth: 28
Formation End Depth UOM: ft

Overburden and Bedrock

Materials Interval

Formation ID: 932029734

 Layer:
 4

 Color:
 2

 General Color:
 GREY

 Mat1:
 05

 Most Common Material:
 CLAY

 Mat2:
 12

 Other Materials:
 STONES

Mat3:

Other Materials:
Formation Top Depth: 28
Formation End Depth: 40
Formation End Depth UOM: ft

Method of Construction & Well

<u>Use</u>

Method Construction ID:Method Construction Code:6Method Construction:Boring

Other Method Construction:

Pipe Information

Pipe ID: 10863779

Casing No:

Comment: Alt Name:

Construction Record - Casing

Casing ID: 930521298

Layer:

Material:

Open Hole or Material:

Depth From: Depth To:

Casing Diameter: 24
Casing Diameter UOM: inch

1 of 1

Casing Depth UOM: ft

Order No: 20061011007w

Status: C

Report Type: Online Mapless

12596 50 Highway BOLTON ON

Nearest Intersection: Municipality:

Client Prov/State: ON

erisinfo.com | Environmental Risk Information Services

WNW/44.6

241.9 / 6.95

EHS

Order No: 20200206257

81

 Report Date:
 10/11/2006
 Search Radius (km):
 0.25

 Date Received:
 10/11/2006
 X:
 0

 Previous Site Name:
 Y:
 0

Previous Site Name:

Lot/Building Size:

Additional Info Ordered:

82 1 of 1 NW/40.7 241.9 / 6.95 lot 3 con 7 ON WWIS

Well ID: 4904849 Data Entry Status:

Construction Date:Data Src:1Primary Water Use:IndustrialDate Received:3/9/1976Sec. Water Use:DomesticSelected Flag:Yes

Final Well Status:Water SupplyAbandonment Rec:Water Type:Contractor:5206Casing Material:Form Version:1

Audit No: Owner:
Tag: Street Name:

 Construction Method:
 County:
 PEEL

 Elevation (m):
 Municipality:
 CALEDON TOWN (ALBION)

Elevation Reliability: Site Info:

 Depth to Bedrock:
 Lot:
 003

 Well Depth:
 Concession:
 07

 Overhander/Bedrock:
 Concession:
 CON

Overburden/Bedrock: Concession Name: CON Pump Rate: Easting NAD83: Static Water Level: Northing NAD83:

Flowing (Y/N): Zone: Flow Rate: UTM Reliability:

Bore Hole Information

Clear/Cloudy:

 Bore Hole ID:
 10319618
 Elevation:
 242.449066

 DP2BR:
 Elevrc:

 Spatial Status:
 Zone:
 17

 Code OB:
 0
 East83:
 603660.6

Code OB Desc:OverburdenNorth83:4857133Open Hole:Org CS:

 Cluster Kind:
 UTMRC:
 4

 Date Completed:
 1/15/1976
 UTMRC Desc:
 margin of error : 30 m - 100 m

Remarks: Location Method: p4

Elevrc Desc:
Location Source Date:

Order No: 20200206257

Overburden and Bedrock Materials Interval

Improvement Location Source: Improvement Location Method: Source Revision Comment: Supplier Comment:

Formation ID: 932047432

 Layer:
 2

 Color:
 3

 General Color:
 BLUE

 Mat1:
 05

Most Common Material: CLAY
Mat2:

Mat3: Other Materials:

Formation Top Depth: 18

Other Materials:

Formation End Depth: 45
Formation End Depth UOM: ft

Overburden and Bedrock

Materials Interval

Formation ID: 932047431

 Layer:
 1

 Color:
 6

General Color: BROWN Mat1: 05
Most Common Material: CLAY

Mat2:

Other Materials:

Mat3:

Other Materials:

Formation Top Depth: 0
Formation End Depth: 18
Formation End Depth UOM: ft

Overburden and Bedrock

Materials Interval

Formation ID: 932047433

Layer: 3

Color:

General Color:

Mat1:06Most Common Material:SILT

Mat2:

Other Materials:

Mat3:

Other Materials:

Formation Top Depth: 45
Formation End Depth: 68
Formation End Depth UOM: ft

Overburden and Bedrock

Materials Interval

Formation ID: 932047435

Layer:

Color:

General Color:

Mat1: 08

Most Common Material: FINE SAND

Mat2:

Other Materials:

Mat3:

Other Materials:

Formation Top Depth: 140
Formation End Depth: 145
Formation End Depth UOM: ft

Overburden and Bedrock

Materials Interval

Formation ID: 932047434

 Layer:
 4

 Color:
 3

 General Color:
 BLUE

 Mat1:
 05

Most Common Material: CLAY

Other Materials:

Mat3:

Other Materials:

68 Formation Top Depth: Formation End Depth: 140 ft Formation End Depth UOM:

Overburden and Bedrock

Materials Interval

932047436 Formation ID:

Layer:

Color:

General Color:

Mat1:

06 Most Common Material: SILT

Mat2:

Other Materials:

Mat3:

Other Materials:

145 Formation Top Depth: 150 Formation End Depth: Formation End Depth UOM:

Method of Construction & Well

Use

Method Construction ID: Method Construction Code:

Cable Tool **Method Construction:**

Other Method Construction:

Pipe Information

10868188 Pipe ID:

Casing No:

Comment: Alt Name:

Construction Record - Casing

930527552 Casing ID:

Layer: Material: STEEL

Open Hole or Material:

Depth From:

141 Depth To: Casing Diameter: 5 Casing Diameter UOM: inch

ft Casing Depth UOM:

Construction Record - Screen

Screen ID: 933359651

Layer: 012 Slot: Screen Top Depth: 141 Screen End Depth: 144

Screen Material:

Screen Depth UOM: ft

Screen Diameter UOM: inch Screen Diameter: 5

Results of Well Yield Testing

Pump Test ID: 994904849

Pump Set At: Static Level: 130 Final Level After Pumping: 140

Recommended Pump Depth: 145

Pumping Rate: Flowing Rate:

Recommended Pump Rate: 8
Levels UOM: ft
Rate UOM: GPM
Water State After Test Code: 1

Water State After Test: CLEAR
Pumping Test Method: 2
Pumping Duration HR: 6
Pumping Duration MIN: 0
Flowing: N

Draw Down & Recovery

 Pump Test Detail ID:
 934779638

 Test Type:
 Recovery

 Test Duration:
 45

 Test Level:
 130

 Test Level UOM:
 ft

Draw Down & Recovery

 Pump Test Detail ID:
 934525521

 Test Type:
 Recovery

 Test Duration:
 30

 Test Level:
 130

 Test Level UOM:
 ft

Draw Down & Recovery

 Pump Test Detail ID:
 934260182

 Test Type:
 Recovery

 Test Duration:
 15

 Test Level:
 130

 Test Level UOM:
 ft

Draw Down & Recovery

 Pump Test Detail ID:
 935045008

 Test Type:
 Recovery

 Test Duration:
 60

 Test Level:
 130

 Test Level UOM:
 ft

Water Details

Water Found Depth:

 Water ID:
 933792880

 Layer:
 1

 Kind Code:
 1

 Kind:
 FRESH

Order No: 20200206257

140

Number of Direction/ Elev/Diff Site DB Map Key Records Distance (m) (m)

Water Found Depth UOM:

Well ID:

Construction Date:

Primary Water Use:

Sec. Water Use:

Water Type:

Elevation (m):

Audit No:

Tag:

Final Well Status:

Casing Material:

83 1 of 1 NNW/184.1 241.5 / 6.59

Observation Wells

7263862

Monitoring

Z147927

A201547

ft

BOLTON ON

Data Entry Status:

Data Src: 5/27/2016 Date Received: Selected Flag:

Abandonment Rec:

Contractor: 6607 Form Version: 7

Owner:

Street Name: 12653 HWY 50

County: PEEL

Municipality: CALEDON TOWN (ALBION) **WWIS**

Order No: 20200206257

Site Info: Lot: Concession: Concession Name: Easting NAD83: Northing NAD83:

Zone:

UTM Reliability:

Elevation Reliability: Depth to Bedrock:

Construction Method:

Well Depth: Overburden/Bedrock: Pump Rate:

Static Water Level: Flowing (Y/N): Flow Rate:

Clear/Cloudy:

Bore Hole Information

Bore Hole ID: 1006023443

DP2BR: Spatial Status: Code OB: Code OB Desc: Open Hole: Cluster Kind:

5/10/2016 Date Completed:

Remarks: Elevrc Desc:

Location Source Date:

Improvement Location Source: Improvement Location Method: Source Revision Comment:

Supplier Comment:

Overburden and Bedrock

Materials Interval

1006079500 Formation ID:

Layer: 1 Color: 6 General Color: **BROWN** Mat1: 11 Most Common Material: **GRAVEL** Mat2: 28 Other Materials: SAND Mat3: 85 Other Materials: SOFT Formation Top Depth: 0 Formation End Depth: 1.2 Formation End Depth UOM:

Overburden and Bedrock

Elevation: 241.504974

Elevrc:

Zone: 17 East83: 603791 North83: 4857206 Org CS: UTM83 **UTMRC**: 4

margin of error: 30 m - 100 m **UTMRC Desc:**

Location Method:

m

Materials Interval

Formation ID: 1006079501

Layer: 2 Color: **BROWN** General Color: Mat1: 05 Most Common Material: CLAY Mat2: 06 Other Materials: SILT Mat3: 66 **DENSE** Other Materials: Formation Top Depth: 1.2 Formation End Depth: 6

Annular Space/Abandonment

Formation End Depth UOM:

Sealing Record

Plug ID: 1006079509

m

 Layer:
 2

 Plug From:
 0.3

 Plug To:
 2.7

 Plug Depth UOM:
 m

Annular Space/Abandonment

Sealing Record

Plug ID: 1006079508

 Layer:
 1

 Plug From:
 0

 Plug To:
 0.3

 Plug Depth UOM:
 m

Method of Construction & Well

<u>Use</u>

Method Construction ID:
Method Construction Code:
Method Construction:

Boring

Other Method Construction:

Pipe Information

Pipe ID: 1006079499

Casing No: 0

Comment:
Alt Name:

Construction Record - Casing

Casing ID: 1006079504

Layer:

Material: 5
Open Hole or Material: PLASTIC

Open Hole or Material:PLASTDepth From:0Depth To:2.7Casing Diameter:5.1Casing Diameter UOM:cmCasing Depth UOM:m

Мар Кеу	Number Records		Elev/Diff (m)	Site		DB				
Construction Record - Screen										
Screen ID: Layer: Slot: Screen Top I Screen Mate Screen Depti Screen Diam Screen Diam	Depth: rial: h UOM: neter UOM:	1006079505 1 10 2.7 6 5 m cm 6.4								
Hole Diameter										
Hole ID: Diameter: Depth From: Depth To: Hole Depth U	ЈОМ:	1006079502 2 0 6 m cm								
<u>84</u>	1 of 2	NW/95.3	241.9 / 6.95	Globetrotter Rv Renta 12563 Hwy#50 Bolton ON L7E 1M4	als and Sale	GEN				
Generator No: Status: Approval Years: Contam. Facility: MHSW Facility: SIC Code: SIC Description:		ON5808793 02,03,04,06		PO Box No: Country: Choice of Contact: Co Admin: Phone No Admin:						
Detail(s)										
Waste Class: Waste Class Desc:		252 WASTE OILS & LUBRICANTS								
<u>84</u>	2 of 2	NW/95.3	241.9 / 6.95	Globetrotter Rv inc 12563 Hwy#50 Bolton ON L7E1M4		GEN				
Generator No: Status: Approval Years: Contam. Facility: MHSW Facility: SIC Code: SIC Description:		ON7669488 Registered As of Dec 2018		PO Box No: Country: Choice of Contact: Co Admin: Phone No Admin:	Canada					
Detail(s)										
Waste Class: Waste Class Desc:		252 L Waste crankcase oils and lubricants								
85	1 of 1	NW/99.3	241.9 / 6.95	12563 50 Hwy Caledon ON L7E1M4		EHS				
Order No: Status: Report Type:	:	20160920097 C Custom Report		Nearest Intersection: Municipality: Client Prov/State:	ON					

Report Date: 27-SEP-16

Date Received: 20-SEP-16
Previous Site Name:

Lot/Building Size: Additional Info Ordered: Search Radius (km): .25

X: -79.709579 **Y:** 43.860384

86 1 of 1 NW/58.8 241.9 / 6.95 lot 3 con 7 BOLTON ON WWIS

Well ID: 7263863

Construction Date:

Primary Water Use: Monitoring

Sec. Water Use:

Final Well Status: Observation Wells

Water Type: Casing Material:

Audit No: Z162536 **Tag:** A201541

Construction Method: Elevation (m): Elevation Reliability: Depth to Bedrock: Well Depth:

Overburden/Bedrock:

Pump Rate: Static Water Level: Flowing (Y/N): Flow Rate: Clear/Cloudy: Data Entry Status:

Data Src:

Date Received: 5/27/2016 Selected Flag: Yes

Abandonment Rec:

Contractor: 6607 Form Version: 7

Owner:

Street Name: 12585 HWY 50

County: PEEL

Municipality: CALEDON TOWN (ALBION)

Site Info:

 Lot:
 003

 Concession:
 07

 Concession Name:
 CON

Easting NAD83: Northing NAD83: Zone:

UTM Reliability:

Bore Hole Information

Bore Hole ID: 1006023446

DP2BR: Spatial Status: Code OB: Code OB Desc: Open Hole: Cluster Kind:

Date Completed: 5/11/2016

Remarks: Elevrc Desc:

Location Source Date:

Improvement Location Source: Improvement Location Method: Source Revision Comment:

Supplier Comment:

Elevation: 242.694656

Elevrc:

Zone: 17
East83: 603658
North83: 4857161
Org CS: UTM83
UTMRC: 4

UTMRC Desc: margin of error: 30 m - 100 m

Order No: 20200206257

Location Method: ww

Overburden and Bedrock

Materials Interval

Formation ID: 1006079514

 Layer:
 1

 Color:
 6

 General Color:
 BROWN

 Mat1:
 28

 Most Common Material:
 SAND

Mat2:

Other Materials:

Mat3:77Other Materials:LOOSEFormation Top Depth:0

Formation End Depth: 0.7
Formation End Depth UOM: m

Overburden and Bedrock

Materials Interval

Formation ID: 1006079516

 Layer:
 3

 Color:
 2

 General Color:
 GREY

 Mat1:
 05

 Most Common Material:
 CLAY

Mat2:

Other Materials:

Mat3:66Other Materials:DENSEFormation Top Depth:4.5Formation End Depth:6Formation End Depth UOM:m

Overburden and Bedrock

Materials Interval

Formation ID: 1006079515

Layer: 6 Color: General Color: **BROWN** Mat1: 05 Most Common Material: CLAY Mat2: 06 SILT Other Materials: Mat3: 66 **DENSE** Other Materials: Formation Top Depth: 0.7 Formation End Depth: 4.5

Annular Space/Abandonment

Formation End Depth UOM:

Sealing Record

Plug ID: 1006079524

m

 Layer:
 2

 Plug From:
 0.3

 Plug To:
 2.7

 Plug Depth UOM:
 m

Annular Space/Abandonment

Sealing Record

Plug ID: 1006079523

 Layer:
 1

 Plug From:
 0

 Plug To:
 0.3

 Plug Depth UOM:
 m

Method of Construction & Well

<u>Use</u>

Method Construction ID:

Method Construction Code:6Method Construction:Boring

Other Method Construction:

Pipe Information

Pipe ID: 1006079513

Casing No:

Comment: Alt Name:

Construction Record - Casing

Casing ID: 1006079519

Layer: 1 Material: 5

Open Hole or Material: PLASTIC
Depth From: 0.1
Depth To: 3
Casing Diameter: 5.1

Casing Diameter UOM: cm
Casing Depth UOM: m

Construction Record - Screen

Screen ID: 1006079520

Layer: 1 Slot: 10 Screen Top Depth: 3 Screen End Depth: 6 Screen Material: 5 Screen Depth UOM: m Screen Diameter UOM: cm Screen Diameter: 6.4

Hole Diameter

Hole ID: 1006079517

 Diameter:
 21

 Depth From:
 0

 Depth To:
 6

 Hole Depth UOM:
 m

 Hole Diameter UOM:
 cm

87 1 of 1 WNW/139.8 240.9 / 5.95 lot 3 con 6 ON WWIS

Data Entry Status:

PEEL

Order No: 20200206257

Well ID: 4908578

Construction Date:

Primary Water Use: Domestic Date Reco

Primary Water Use:DomesticDate Received:4/13/2000Sec. Water Use:Selected Flag:Yes

Final Well Status: Water Supply Abandonment Rec:

Water Type: Contractor: 6300
Casing Material: Form Version: 1

Casing Material: Form Version:
Audit No: 212395 Owner:

Tag: Street Name: Construction Method: County:

 Elevation (m):
 Municipality:
 CALEDON TOWN (ALBION)

 Elevation Reliability:
 Site Info:

 Depth to Bedrock:
 Lot:
 003

 Well Depth:
 Concession:
 06

 Overburden/Bedrock:
 Concession Name:
 CON

Pump Rate: Easting NAD83:
Static Water Level: Northing NAD83:

Flowing (Y/N): Zone:

Flow Rate: UTM Reliability:

Clear/Cloudy:

Bore Hole Information

Bore Hole ID: 10323113 **Elevation:** 240.827972

DP2BR:Elevrc:Spatial Status:ImprovedZone:17

 Spatial Status:
 Improved
 Zone:
 17

 Code OB:
 0
 East83:
 603517

 Code OB Desc:
 Overburden
 North83:
 4856992

Open Hole: Org CS: N83
Cluster Kind: UTMRC: 4

Date Completed: 3/17/2000 UTMRC Desc: margin of error: 30 m - 100 m

Remarks: Location Method:

Elevrc Desc:

Location Source Date: As of Fall, 2005

Improvement Location Source: YPDT Master A.mdb from Conservation Authority Moraine Coalition

Improvement Location Method: Map

Source Revision Comment: Sourced from Hunter and Assoc. by CAMC. Source notes: HUNTER 2001 ORM AVI STUDY; OBM (UTM 1982)

/Orthophoto (1999)/Parcels 2001; Original units in CAMC's source: UTM NAD83 UTMs and Gnd Elev updated by

Order No: 20200206257

Hunter Brought into CAMC data on: 02/08/2002. Source ID: 4908578

Supplier Comment: Changed from lot/centroid coordinates.

Overburden and Bedrock

Materials Interval

Formation ID: 932064005

 Layer:
 3

 Color:
 3

 General Color:
 BLUE

 Mat1:
 05

 Most Common Material:
 CLAY

Mat2:

Other Materials:

Mat3:

Other Materials:

Formation Top Depth: 14
Formation End Depth: 125
Formation End Depth UOM: ft

Overburden and Bedrock

Materials Interval

Formation ID: 932064004

 Layer:
 2

 Color:
 6

 General Color:
 BROWN

Mat1: 05
Most Common Material: CLAY

Mat2:

Other Materials:

Mat3:

Other Materials:

Formation Top Depth: 1
Formation End Depth: 14
Formation End Depth UOM: ft

Overburden and Bedrock

Materials Interval

Formation ID: 932064008

Layer: 6

Color:

General Color:

Mat1:

Most Common Material: FINE SAND

Mat2:

Other Materials:

Mat3:

Other Materials:

Formation Top Depth: 174 Formation End Depth: 178 Formation End Depth UOM: ft

Overburden and Bedrock

Materials Interval

Formation ID: 932064007

Layer: 5 3 Color: General Color: **BLUE** Mat1: 05 CLAY Most Common Material:

Mat2:

Other Materials:

Mat3:

Other Materials:

136 Formation Top Depth: Formation End Depth: 174 Formation End Depth UOM: ft

Overburden and Bedrock

Materials Interval

932064003 Formation ID:

Layer:

Color:

General Color:

02 Mat1:

Most Common Material: **TOPSOIL**

Mat2:

Other Materials:

Mat3:

Other Materials: 0 Formation Top Depth: Formation End Depth: Formation End Depth UOM: ft

Overburden and Bedrock

Materials Interval

932064006 Formation ID:

Layer: Color:

General Color:

28 Mat1: SAND Most Common Material:

Mat2:

Other Materials: Mat3:

Other Materials:

Formation Top Depth: 125 Formation End Depth: 136 Formation End Depth UOM: ft

Overburden and Bedrock

Materials Interval

Formation ID: 932064009

Layer:

Color: General Color:

Mat1:

28 Most Common Material: SAND Mat2: 62 Other Materials: CLEAN

Mat3:

Other Materials:

Formation Top Depth: 178 Formation End Depth: 186 Formation End Depth UOM: ft

Annular Space/Abandonment

Sealing Record

933171199 Plug ID: Layer: Plug From: 0 170 Plug To:

Plug Depth UOM: ft

Method of Construction & Well

<u>Use</u>

Method Construction ID:

Method Construction Code:

Rotary (Convent.) Method Construction:

Other Method Construction:

Pipe Information

Pipe ID: 10871683

Casing No:

Comment: Alt Name:

Construction Record - Casing

930532773 Casing ID:

Layer: 2 Material: STEEL Open Hole or Material:

Depth From:

178 Depth To: Casing Diameter: 5 Casing Diameter UOM: inch Casing Depth UOM: ft

Construction Record - Casing

Casing ID: 930532772

Layer: Material: Open Hole or Material: STEEL

Depth From:

Depth To: 133

DB Number of Direction/ Elev/Diff Site Map Key Records Distance (m) (m)

6 Casing Diameter: Casing Diameter UOM: inch Casing Depth UOM: ft

Construction Record - Screen

Screen ID: 933360653

Layer: Slot: 800 Screen Top Depth: 178

Screen End Depth: 184 Screen Material:

Screen Depth UOM: ft Screen Diameter UOM: inch Screen Diameter:

Results of Well Yield Testing

Pump Test ID: 994908578

Pump Set At:

Static Level: 126

Final Level After Pumping: Recommended Pump Depth:

175 Pumping Rate:

Flowing Rate:

Recommended Pump Rate:

Levels UOM: ft

Rate UOM: **GPM** Water State After Test Code: Water State After Test: **CLEAR** Pumping Test Method: **Pumping Duration HR:** 10 **Pumping Duration MIN:** 0

Flowing: Ν

Water Details

Water ID: 933796684

ft

Layer: Kind Code: Kind: **FRESH** Water Found Depth: 178

88 1 of 1 W/227.6 239.9 / 4.95 **8 HOPCROFT ROAD EHS** TOWN OF CALEDON (BOLTON) ON

Order No: 20110914009

Status: С

Water Found Depth UOM:

Report Type: Site Report Report Date: 9/15/2011

9/14/2011 9:52:02 AM Date Received:

Previous Site Name: Lot/Building Size: Additional Info Ordered: Nearest Intersection: HOPCROFT ROAD & HIGHWAY 50

Order No: 20200206257

Municipality:

Client Prov/State: ON Search Radius (km): 0.25 -79.712407 X: Y: 43.858004

BOLTON ON L7E 1M2

ESE/55.4 ATTOGRAM CORPORATION 89 1 of 26 230.9 / -4.05 SCT 12295 HIGHWAY 50

Established: 0000

Мар Кеу	Numbe Record		Direction/ Distance (m)	Elev/Diff (m)	Site	DB
Plant Size (ft Employment			0 4			
Details Description: SIC/NAICS C			Pharmaceutical ar 325410	nd Medicine Manufa	acturing	
<u>89</u>	2 of 26		ESE/55.4	230.9 / -4.05	ATTOGRAM CORP. 12295 Highway 50 Bolton ON L7E 1M2	SCT
Established:			0000			
Plant Size (ft Employment			0 4			
Details Description: SIC/NAICS C			Pharmaceutical ar 325410	nd Medicine Manufa	acturing	
<u>89</u>	3 of 26		ESE/55.4	230.9 / -4.05	12 FLAGS DEVELOPMENTS LTD 12295 HWY 50 BOLTON ON L7E 1M2	RST
Headcode: Headcode De Phone: List Name: Description:			1186800 Service Stations-0 9059513951	Gasoline, Oil & Natu	ıral Gas	
<u>89</u>	4 of 26		ESE/55.4	230.9 / -4.05	ALBION RADIOLOGICAL ASSOCIATES 02-799 12295 HIGHWAY 50 BOLTON ON L7E 5R9	GEN
Generator No	o:	ON1724	4800		PO Box No: Country:	
Approval Yea	ility:	93,94,9	5,96,97,98		Choice of Contact: Co Admin:	
MHSW Facili	ty:	8682			Phone No Admin:	
SIC Descript	ion:	0002	RADIOLOGICAL I	LAB.		
<u>Detail(s)</u>						
Waste Class Waste Class			264 PHOTOPROCES	SING WASTES		
<u>89</u>	5 of 26		ESE/55.4	230.9 / -4.05	ALBION RADIOLOGICAL ASSOCIATES 12295 HIGHWAY 50 BOLTON ON L7E 5R9	GEN
Generator No			4800		PO Box No: Country:	
Approval Yea Contam. Fac MHSW Facili	ility:		1,02,03,04		Choice of Contact: Co Admin: Phone No Admin:	
SIC Code: SIC Descripti	ion:	8682	RADIOLOGICAL I	LAB.		

Number of Direction/ Elev/Diff Site Map Key

Records Distance (m)

(m)

DB

Order No: 20200206257

Detail(s)

Waste Class: 263

Waste Class Desc: ORGANIC LABORATORY CHEMICALS

Waste Class: 264

PHOTOPROCESSING WASTES Waste Class Desc:

89 6 of 26 ESE/55.4 230.9 / -4.05 Astra Fertility Group **GEN**

12295 HWY#50 **Bolton ON L7E 1M2**

ON2692398 Generator No: PO Box No: Status: Country:

Approval Years: 07,08 Choice of Contact: Contam. Facility: Co Admin: Phone No Admin: MHSW Facility:

621510 SIC Code:

Medical and Diagnostic Laboratories SIC Description:

Detail(s)

Waste Class:

Waste Class Desc: PATHOLOGICAL WASTES

89 7 of 26 ESE/55.4 230.9 / -4.05 Astra Fertility Group GEN 12295 HWY#50

Bolton ON

Generator No: ON2692398 PO Box No:

Status: Country: 2009 Choice of Contact: Approval Years:

Contam. Facility: Co Admin: MHSW Facility: Phone No Admin:

SIC Code: 621510 SIC Description: Medical and Diagnostic Laboratories

Detail(s)

Waste Class: 312

Waste Class Desc: PATHOLOGICAL WASTES

8 of 26 ESE/55.4 230.9 / -4.05 Astra Fertility Group 89 **GEN** 12295 HWY#50

Bolton ON

ON2692398 Generator No: PO Box No: Status: Country:

2010 Choice of Contact: Approval Years: Contam. Facility: Co Admin: MHSW Facility: Phone No Admin: 621510

SIC Code: SIC Description: Medical and Diagnostic Laboratories

Detail(s)

Waste Class: 312

Waste Class Desc: PATHOLOGICAL WASTES

Мар Кеу	Numbe Record		Direction/ Distance (m)	Elev/Diff (m)	Site		DB
<u>89</u>	9 of 26	E:	SE/55.4	230.9 / -4.05	Astra Fertility Group 12295 HWY#50 Bolton ON		GEN
Generator N Status: Approval Ye Contam. Fac MHSW Facil SIC Code: SIC Descript	ears: cility: lity:	ON2692398 2011 621510 Med	dical and Diagno	stic Laboratories	PO Box No: Country: Choice of Contact: Co Admin: Phone No Admin:		
<u>Detail(s)</u> Waste Class Waste Class		312 PA	! THOLOGICAL W	ASTES			
<u>89</u>	10 of 26	E:	SE/55.4	230.9 / -4.05	Astra Fertility Group 12295 HWY#50 Bolton ON L7E 1M2		GEN
Generator N Status: Approval Ye Contam. Facil SIC Code: SIC Descript	ears: cility: lity:	ON2692398 2012 621510 Med	dical and Diagno	stic Laboratories	PO Box No: Country: Choice of Contact: Co Admin: Phone No Admin:		
<u>Detail(s)</u> Waste Class Waste Class		312 PA	! THOLOGICAL W	ASTES			
89 Order No: Status: Report Type Report Date Date Receiv Previous Sit Lot/Building	: ed: te Name:	20140815059 C Custom Repo 22-AUG-14 15-AUG-14		230.9 / -4.05	12295 Regional Road Caledon ON Nearest Intersection: Municipality: Client Prov/State: Search Radius (km): X: Y:	ON .25 -79.702251 43.855263	EHS
Additional In	nfo Ordered		SE/55.4	230.9 / -4.05	12295 50 Hwy Caledon ON L7E1M2		EHS
Order No: Status: Report Type Report Date Date Receiv Previous Sit Lot/Building Additional In	: ed: te Name: ı Size:	20131022022 C Standard Rep 31-OCT-13 22-OCT-13	oort	l/or Site Plans; Ae	Nearest Intersection: Municipality: Client Prov/State: Search Radius (km): X: Y:	ON .25 -79.702522 43.854648	

Map Key	Number Record		Direction/ Distance (m)	Elev/Diff (m)	Site		DE
89	13 of 26		ESE/55.4	230.9 / -4.05	Astra Fertility Group 12295 HWY#50 Bolton ON		GEN
Generator N Status: Approval Ye Contam. Fac	ears: cility:	ON26923 2013	398		PO Box No: Country: Choice of Contact: Co Admin:		
MHSW Facil SIC Code: SIC Descrip	•	621510	MEDICAL AND DIA	AGNOSTIC LABO	Phone No Admin: RATORIES		
Detail(s)							
Waste Class Waste Class			312 PATHOLOGICAL V	VASTES			
<u>89</u>	14 of 26		ESE/55.4	230.9 / -4.05	12295 Highway 50 Bolton ON		EHS
Order No: Status: Report Type Report Date Date Receiv Previous Sit Lot/Building Additional In	: ed: te Name: ı Size:	05-DEC- 05-DEC-	l Express Report 14		Nearest Intersection: Municipality: Client Prov/State: Search Radius (km): X: Y:	Bolton ON .25 -79.702488 43.853865	
<u>89</u>	15 of 26		ESE/55.4	230.9 / -4.05	Dr Essam Michael Me Corporation 12295 HWY#50 Bolton ON L7E 1M2	dicine Professional	GEN
Generator N Status: Approval Ye Contam. Facil MHSW Facil SIC Code:	ears: cility:	ON26923 2016 No No 621510	398		PO Box No: Country: Choice of Contact: Co Admin: Phone No Admin:	Canada CO_OFFICIAL	
SIC Descrip	tion:		MEDICAL AND DIA	AGNOSTIC LABO	RATORIES		
Detail(s)							
Waste Class Waste Class			312 PATHOLOGICAL V	VASTES			
<u>89</u>	16 of 26		ESE/55.4	230.9 / -4.05	Dr. Pratibha kankaria corp. 12295 Hwy 50, Suite 2 Bolton ON L7E 1M2	Medicine professional	GEN
Generator No:		ON96736	315		PO Box No:		

Country:

Co Admin:

Choice of Contact:

Phone No Admin:

Canada CO_OFFICIAL

Order No: 20200206257

2015 Approval Years: Contam. Facility: MHSW Facility: No No

SIC Code: 621110

SIC Description: OFFICES OF PHYSICIANS

Status:

Мар Кеу	Number Record		Direction/ Distance (m)	Elev/Diff (m)	Site		DB
Detail(s)							
Waste Class Waste Class			312 PATHOLOGICAL V	VASTES			
<u>89</u>	17 of 26		ESE/55.4	230.9 / -4.05	Dr. Pratibha kankaria corp. 12295 Hwy 50, Suite 2 Bolton ON L7E 1M2	Medicine professional	GEN
Generator No Status: Approval Yea Contam. Fac MHSW Facili SIC Code: SIC Descripti	ars: ility: ty:	ON96736 2016 No No 621110	OFFICES OF PHYS	SICIANS	PO Box No: Country: Choice of Contact: Co Admin: Phone No Admin:	Canada CO_OFFICIAL	
Detail(s)							
Waste Class Waste Class			312 PATHOLOGICAL V	VASTES			
89	18 of 26		ESE/55.4	230.9 / -4.05	Astra Fertility Group 12295 HWY#50 Bolton ON L7E 1M2		GEN
Generator No Status: Approval Yea Contam. Facili SIC Code: SIC Descripti	ars: ility: ty:	ON26923 2015 No No 621510	398 MEDICAL AND DIA	GNOSTIC LABOI	PO Box No: Country: Choice of Contact: Co Admin: Phone No Admin:	Canada CO_OFFICIAL	
Detail(s)							
Waste Class: Waste Class			312 PATHOLOGICAL V	VASTES			
<u>89</u>	19 of 26		ESE/55.4	230.9 / -4.05	Astra Fertility Group 12295 HWY#50 Bolton ON L7E 1M2		GEN
Generator No	o:	ON2692	398		PO Box No:		
Status: Approval Yea Contam. Fac MHSW Facili SIC Code:	ility:	2014 No No 621510			Country: Choice of Contact: Co Admin: Phone No Admin:	Canada CO_OFFICIAL	
SIC Descript	ion:		MEDICAL AND DIA	GNOSTIC LABO	RATORIES		
<u>Detail(s)</u>							
Waste Class Waste Class			312 PATHOLOGICAL W	VASTES			
<u>89</u>	20 of 26		ESE/55.4	230.9 / -4.05	Dr. Pratibha kankaria corp. 12295 Hwy 50, Suite 2	Medicine professional	GEN

Number of Direction/ Elev/Diff Site DB Map Key

Records Distance (m) (m)

Bolton ON L7E 1M2

Generator No: ON9673615 Registered Status: As of Dec 2018

Approval Years: Contam. Facility: MHSW Facility: SIC Code: SIC Description:

PO Box No: Country:

Canada

Canada

Choice of Contact: Co Admin: Phone No Admin:

Detail(s)

Waste Class: 312 P

Waste Class Desc: Pathological wastes

89 21 of 26 ESE/55.4 230.9 / -4.05 C.M. Weicker Medicine GEN 12295 Highway 50 Suite 209

Bolton ON L7E 1M2

ON4443364 Generator No: PO Box No:

Status: Approval Years: Contam. Facility: MHSW Facility: SIC Code:

SIC Description:

Registered As of Dec 2018

Country: Choice of Contact: Co Admin: Phone No Admin:

Detail(s)

312 P Waste Class:

Waste Class Desc: Pathological wastes

89 22 of 26 ESE/55.4 230.9 / -4.05 Dr Essam Michael Medicine Professional **GEN** Corporation

12295 HWY#50 **Bolton ON L7E 1M2**

ON2692398 Generator No:

Registered Status: Approval Years: As of Dec 2018

Contam. Facility: MHSW Facility: SIC Code: SIC Description:

PO Box No: Canada Country:

Choice of Contact: Co Admin: Phone No Admin:

Bolton ON L7E 1M2

Detail(s)

Waste Class: 312 P

Waste Class Desc: Pathological wastes

89 23 of 26 ESE/55.4 230.9 / -4.05 12295 Highway 50 **EHS**

Order No: 20190116140 Nearest Intersection:

Status: Municipality: Client Prov/State: Report Type: Standard Report ON 23-JAN-19 Report Date: Search Radius (km): .25 16-JAN-19 Date Received: X:

Previous Site Name: Lot/Building Size:

-79.702569 Y:

43.854622

Map Key	Numbe Record		Elev/Diff (m)	Site	DB
Additional Info Ordered		: Fire Insur. Maps and	d/or Site Plans		
<u>89</u>	24 of 26	ESE/55.4	230.9/-4.05	Dr. Pratibha kankaria Medicine professional corp. 12295 Hwy 50, Suite 207 Bolton ON L7E 1M2	GEN
Generator No: Status: Approval Years: Contam. Facility: MHSW Facility: SIC Code: SIC Description:		ON9673615 Registered As of Oct 2019		PO Box No: Country: Canada Choice of Contact: Co Admin: Phone No Admin:	
<u>Detail(s)</u>					
Waste Class Waste Class		312 P Pathological wastes			
89	25 of 26	ESE/55.4	230.9 / -4.05	Dr Essam Michael Medicine Professional Corporation 12295 HWY#50 Bolton ON LTE 1M2	GEN
Generator N Status: Approval Ye Contam. Facil SIC Code: SIC Descrip	ears: cility: lity:	ON2692398 Registered As of Oct 2019		PO Box No: Country: Canada Choice of Contact: Co Admin: Phone No Admin:	
Detail(s)					
Waste Class Waste Class		312 P Pathological wastes			
<u>89</u>	26 of 26	ESE/55.4	230.9 / -4.05	C.M. Weicker Medicine 12295 Highway 50 Suite 209 Bolton ON LTE 1M2	GEN
Generator No: Status: Approval Years: Contam. Facility: MHSW Facility: SIC Code: SIC Description:		ON4443364 Registered As of Oct 2019		PO Box No: Country: Canada Choice of Contact: Co Admin: Phone No Admin:	
<u>Detail(s)</u>					
Waste Class Waste Class		312 P Pathological wastes			
90	1 of 1	WNW/15.1	241.9 / 6.95	12596 Regional Road 50 Caledon ON	SPL
Ref No: 7		7378-ASC26M		Discharger Report:	

Elev/Diff Site DB Map Key Number of Direction/ Records Distance (m) (m)

Site No: NA

Incident Dt:

2017/10/20

Year:

Incident Cause:

Incident Event: Overflow/Surcharge

Contaminant Code:

Contaminant Name: SEWAGE, RAW UNCHLORINATED

Contaminant Limit 1:

Contam Limit Freg 1: anv Contaminant UN No 1: n/a

Environment Impact: Nature of Impact: Receiving Medium: Receiving Env:

Land MOE Response: No

Dt MOE Arvl on Scn:

2017/10/20 MOE Reported Dt:

Dt Document Closed:

Incident Reason: Blockage Site Name:

Site County/District: Site Geo Ref Meth: Incident Summary: Contaminant Qty:

Plaza<UNOFFICIAL>

Regional Municipality of Peel ROP sani blockage, relieved 0 other - see incident description Material Group:

Health/Env Conseg:

Client Type:

Sector Type: Municipal Sewage

Agency Involved:

Nearest Watercourse:

Site Address:

Site District Office:

Site Postal Code: Site Region:

Site Municipality: Site Lot:

Site Conc: Northing:

Easting: Site Geo Ref Accu: Site Map Datum:

SAC Action Class: Source Type:

Central Caledon

Halton-Peel

2 - Minor Environment

12596 Regional Road 50

4857055.85 603561.73

Primary Assessment of Spills Sewer (Private or Municipal)

WWIS

Order No: 20200206257

NNW/174.1 241.9 / 6.95 91 1 of 1

Well ID: 7263876 **Construction Date:** Primary Water Use: Monitoring

Sec. Water Use:

Observation Wells Final Well Status:

Water Type: Casing Material:

Audit No: Z169992 A196672 Tag:

Construction Method: Elevation (m): Elevation Reliability: Depth to Bedrock: Well Depth: Overburden/Bedrock: Pump Rate: Static Water Level:

Flowing (Y/N): Flow Rate: Clear/Cloudy:

BOLTON ON

Data Entry Status: Data Src:

Date Received: 5/27/2016 Selected Flag: Yes

Abandonment Rec:

Contractor: 6607 Form Version:

Owner:

12653 HWY 50 Street Name:

County: **PEEL**

Municipality: CALEDON TOWN (ALBION)

Site Info: Lot: Concession: Concession Name: Easting NAD83: Northing NAD83:

Zone:

UTM Reliability:

Bore Hole Information

Bore Hole ID: 1006023693

DP2BR:

Spatial Status: Code OB: Code OB Desc: Open Hole: Cluster Kind:

Date Completed: 5/10/2016

Remarks: Elevrc Desc:

Location Source Date:

Improvement Location Source:

Elevation: 241.995666

Elevro:

Zone: 17 603742 East83: North83: 4857240 Org CS: UTM83 **UTMRC**:

UTMRC Desc: margin of error: 30 m - 100 m

Location Method: wwr

Improvement Location Method: Source Revision Comment:

Supplier Comment:

Overburden and Bedrock

Materials Interval

1006079694 Formation ID:

Layer: 2 Color: General Color: BROWN 05 Mat1: CLAY Most Common Material: Mat2: 06 SILT Other Materials: Mat3: 66 Other Materials: **DENSE** Formation Top Depth: 1.2 Formation End Depth: 6

Overburden and Bedrock

Formation End Depth UOM:

Materials Interval

Formation ID: 1006079693

m

Layer:

Color: 6

BROWN General Color: Mat1: 01 Most Common Material: **FILL** Mat2: 11 **GRAVEL** Other Materials: Mat3: 85 SOFT Other Materials: Formation Top Depth: 0 1.2 Formation End Depth: Formation End Depth UOM: m

Annular Space/Abandonment

Sealing Record

1006079701 Plug ID:

Layer: 0 Plug From: Plug To: 0.3 Plug Depth UOM:

Annular Space/Abandonment

Sealing Record

1006079702 Plug ID:

2 Layer: Plug From: 0.3 2.7 Plug To: Plug Depth UOM: m

Method of Construction & Well

<u>Use</u>

Method Construction ID:

Method Construction Code: Method Construction: Boring

Other Method Construction:

Pipe Information

Pipe ID: 1006079692

Casing No:

Comment: Alt Name:

Construction Record - Casing

Casing ID: 1006079697

Layer: 1 Material: 5

Open Hole or Material: PLASTIC

 Depth From:
 0

 Depth To:
 2.7

 Casing Diameter:
 5.1

 Casing Diameter UOM:
 cm

 Casing Depth UOM:
 m

Construction Record - Screen

Screen ID: 1006079698

 Layer:
 1

 Slot:
 10

 Screen Top Depth:
 2.7

 Screen End Depth:
 6

 Screen Material:
 5

 Screen Depth UOM:
 m

 Screen Diameter UOM:
 cm

 Screen Diameter:
 6.4

Hole Diameter

Hole ID: 1006079695

 Diameter:
 21

 Depth From:
 0

 Depth To:
 6

 Hole Depth UOM:
 m

 Hole Diameter UOM:
 cm

92 1 of 2 NW/49.2 242.9 / 7.95 Northpoint Veterinary Hospital Professional GEN

Choice of Contact:

Phone No Admin:

Order No: 20200206257

Co Admin:

12599 Hwy 50, Unit 4 Bolton ON LTE 1M4

Generator No:ON4797449PO Box No:Status:RegisteredCountry:Canada

Contam. Facility: MHSW Facility: SIC Code: SIC Description:

Approval Years:

Detail(s)

Waste Class: 312 P

Waste Class Desc: Pathological wastes

As of Dec 2018

NW/49.2 242.9 / 7.95 92 2 of 2 Northpoint Veterinary Hospital Professional

12599 Hwy 50, Unit 4 Bolton ON LTE 1M4

Canada

GEN

Generator No: ON4797449 Registered Status:

As of Oct 2019 Approval Years: Contam. Facility: MHSW Facility:

PO Box No: Country: Choice of Contact:

Co Admin: Phone No Admin:

SIC Description:

SIC Code:

Detail(s)

Waste Class: 312 P

Waste Class Desc: Pathological wastes

93 1 of 1 NW/126.5 242.9 / 7.95 **WWIS BOLTON ON**

Well ID: 7263868

Construction Date: Primary Water Use: Monitoring

Sec. Water Use: Final Well Status: **Observation Wells**

Water Type: Casing Material:

Audit No: Z223889

A201539 Tag: **Construction Method:**

Elevation (m): Elevation Reliability: Depth to Bedrock: Well Depth: Overburden/Bedrock:

Pump Rate: Static Water Level: Flowing (Y/N): Flow Rate: Clear/Cloudy:

Data Entry Status:

Data Src: 5/27/2016 Date Received: Selected Flag: Yes Abandonment Rec: 6607 Contractor:

Form Version: Owner:

Street Name: 12585 HWY 50

County: **PEEL** CALEDON TOWN (ALBION)

Municipality: Site Info: Lot: Concession: Concession Name:

Easting NAD83: Northing NAD83:

Zone:

UTM Reliability:

Bore Hole Information

Bore Hole ID: 1006023545

DP2BR: Spatial Status: Code OB: Code OB Desc: Open Hole: Cluster Kind:

Date Completed: 5/11/2016

Remarks: Elevrc Desc:

Location Source Date: Improvement Location Source:

Improvement Location Method: Source Revision Comment:

Supplier Comment:

Elevation: 242.776123

Elevrc:

Zone: 17 603668 East83: North83: 4857246 Org CS: UTM83 **UTMRC**:

UTMRC Desc: margin of error: 30 m - 100 m

Order No: 20200206257

Location Method: wwr

Overburden and Bedrock

Materials Interval

Formation ID: 1006079581

Layer: 3 2 Color: General Color: **GREY** Mat1: 05 Most Common Material: CLAY Mat2: 06 Other Materials: SILT Mat3: 66 **DENSE** Other Materials: Formation Top Depth: 3.7 Formation End Depth: 6 Formation End Depth UOM: m

Overburden and Bedrock

Materials Interval

Formation ID: 1006079580

Layer: 2 **Color:** 6

BROWN General Color: Mat1: 06 Most Common Material: SILT 05 Mat2: Other Materials: CLAY 66 Mat3: Other Materials: DENSE Formation Top Depth: 0.3 Formation End Depth: 3.7 Formation End Depth UOM: m

Overburden and Bedrock

Materials Interval

Formation ID: 1006079579

 Layer:
 1

 Color:
 8

 General Color:
 BLACK

 Mat1:
 02

 Most Common Material:
 TOPSOIL

Mat2:

Other Materials:

Mat3:85Other Materials:SOFTFormation Top Depth:0Formation End Depth:0.3Formation End Depth UOM:m

Annular Space/Abandonment

Sealing Record

Plug ID: 1006079588

Layer: 1
Plug From: 0
Plug To: 0.3
Plug Depth UOM: m

Annular Space/Abandonment

Sealing Record

Plug ID: 1006079589

Layer: 2

0.3 Plug From: Plug To: 2.7 Plug Depth UOM: m

Method of Construction & Well

<u>Use</u>

Method Construction ID: Method Construction Code: 6 **Method Construction:** Boring Other Method Construction:

Pipe Information

Pipe ID: 1006079578

Casing No: Comment: Alt Name:

Construction Record - Casing

1006079584 Casing ID:

Layer: Material: 5 Open Hole or Material: **PLASTIC**

Depth From: 0.1 Depth To: 3 Casing Diameter: 5.1 Casing Diameter UOM: cm Casing Depth UOM: m

Construction Record - Screen

Screen ID: 1006079585

Layer: 1 10 Slot: Screen Top Depth: 3 Screen End Depth: 6 Screen Material: 5 Screen Depth UOM: m Screen Diameter UOM: cm Screen Diameter: 6.4

Hole Diameter

1006079582 Hole ID:

Diameter: 21 Depth From: 0 6 Depth To: Hole Depth UOM: m Hole Diameter UOM:

NW/51.5 12621 50 Hwy 94 1 of 1 242.9 / 7.95 Caledon ON L7E1M4

Order No: 20170717036

Status: С

Report Type: **Custom Report** Report Date: 21-JUL-17 Date Received:

Search Radius (km): .2 X: -79.710854

ON

Nearest Intersection:

Client Prov/State:

Municipality:

EHS

Order No: 20200206257

17-JUL-17 Y: 43.860707

Previous Site Name:

Мар Кеу	Number Records		Elev/Diff m) (m)	Site		DB
Lot/Building Additional In						
<u>95</u>	1 of 17	ESE/74.6	230.0 / -4.90	CRUISE CANADA INC 12275 QUEEN ST HWY 5 BOLTON ON	50	PRT
Location ID: Type: Expiry Date: Capacity (L): Licence #:		28731 retail 1995-07-31 1000 0076426964				
95	2 of 17	ESE/74.6	230.0 / -4.90	UNITED LUMBER HOME 12275 HIGHWAY 50 SOU BOLTON ON		PES
Detail Licence Licence No: Status: Approval Dat Report Sourd Licence Type Licence Clas Licence Cont Latitude: Longitude: Lot: Concession: Region: District: County: Trade Name: PDF Link:	te: ce: e: e: Code: s: trol:	Vendor		Operator Box: Operator Class: Operator No: Operator Type: Oper Area Code: Oper Phone No: Operator Ext: Operator Lot: Oper Concession: Operator Region: Operator District: Operator County: Op Municipality: Post Office Box: MOE District: SWP Area Name:		
95	3 of 17	ESE/74.6	230.0 / -4.90	12275 Highway 50 Caledon ON		EHS
Order No: Status: Report Type: Report Date: Date Receive Previous Site Lot/Building Additional In	ed: e Name: Size:	19990614012 C Complete Report 6/17/99 6/14/99		Nearest Intersection: Municipality: Client Prov/State: Search Radius (km): X:	DN 0.50 79.695328 13.848293	
<u>95</u>	4 of 17	ESE/74.6	230.0 / -4.90	CRUISE CANADA INC. 12275 HIGHWAY # 50 BOLTON ON LTE 1M1		GEN
Generator No Status: Approval Yea Contam. Facility	ars: ility:	ON1289801 98		PO Box No: Country: Choice of Contact: Co Admin: Phone No Admin:		
SIC Code: SIC Descripti		9921 AUTO./TRUCK	RENTAL	rnone NO Admin:		

Detail(s)

Waste Class: 212

Waste Class Desc: ALIPHATIC SOLVENTS

Waste Class: 211

Waste Class Desc: AROMATIC SOLVENTS

Waste Class: 213

Waste Class Desc: PETROLEUM DISTILLATES

Waste Class: 252

Waste Class Desc: WASTE OILS & LUBRICANTS

35 STATE ESE/74.5 250.57 4.55 STOIGE GANADA INC.

12275 HIGHWAY 50

BOLTON ON LTE 1M1

CRUISE CANADA INC.

PO Box No:

Choice of Contact:

Phone No Admin:

Country:

Co Admin:

230.0 / -4.90

Generator No: ON1289801

5 of 17

Status: Approval Years:

95

99,00,01,02,03,04,05,06,07,08

ESE/74.6

Contam. Facility: MHSW Facility:

SIC Code: 9921

SIC Description: AUTO./TRUCK RENTAL

Detail(s)

Waste Class: 211

Waste Class Desc: AROMATIC SOLVENTS

Waste Class: 212

Waste Class Desc: ALIPHATIC SOLVENTS

Waste Class: 213

Waste Class Desc: PETROLEUM DISTILLATES

Waste Class: 252

Waste Class Desc: WASTE OILS & LUBRICANTS

95 6 of 17 ESE/74.6 230.0 / -4.90 CRUISE CANADA INC
12275 QUEEN ST HWY 50

BOLTON ON

BOLTON ON

Order No: 20200206257

Instance No:10095380Instance ID:11921Instance Type:FS Facility

Description: FS Propane Refill Cntr - Cylr Fill

Status: EXPIRED

TSSA Program Area: Maximum Hazard Rank:

Facility Type: Expired Date:

•

95 7 of 17 ESE/74.6 230.0 / -4.90 CRUISE CANADA INC 12275 QUEEN ST HWY 50

 Instance No:
 11284950

 Instance ID:
 75801

Number of Direction/ Elev/Diff Site DB Map Key Records Distance (m) (m) FS Propane Tank Instance Type: Description: FS Propane Tank **EXPIRED** Status: TSSA Program Area: Maximum Hazard Rank: Facility Type: Expired Date: 95 8 of 17 ESE/74.6 230.0 / -4.90 CRUISE CANADA INC. **GEN** 12275 HIGHWAY 50 **BOLTON ON** Generator No: ON1289801 PO Box No: Status: Country: Approval Years: 2009 Choice of Contact: Contam. Facility: Co Admin: Phone No Admin: MHSW Facility: 441210 SIC Code: SIC Description: Recreational Vehicle Dealers Detail(s) Waste Class: 211 AROMATIC SOLVENTS Waste Class Desc: Waste Class: Waste Class Desc: PETROLEUM DISTILLATES Waste Class: 252 Waste Class Desc: WASTE OILS & LUBRICANTS 95 9 of 17 ESE/74.6 230.0 / -4.90 CRUISE CANADA INC. **GEN** 12275 HIGHWAY 50 **BOLTON ON** ON1289801 Generator No: PO Box No: Status: Country: Approval Years: 2010 Choice of Contact: Contam. Facility: Co Admin: MHSW Facility: Phone No Admin: SIC Code: 441210 SIC Description: Recreational Vehicle Dealers Detail(s) 213 Waste Class: PETROLEUM DISTILLATES Waste Class Desc: Waste Class: Waste Class Desc: AROMATIC SOLVENTS Waste Class: 252 Waste Class Desc: WASTE OILS & LUBRICANTS

10 of 17

ESE/74.6 230.0 / -4.90 CRUISE CANADA INC. 12275 HIGHWAY 50

GEN

Order No: 20200206257

BOLTON ON

ON1289801 PO Box No: Country:

Status: Approval Years: 2011 Choice of Contact:

95

Generator No:

Number of Elev/Diff Site DB Map Key Direction/ Records Distance (m) (m)

Contam. Facility:

Co Admin: MHSW Facility: Phone No Admin:

441210 SIC Code:

SIC Description: Recreational Vehicle Dealers

Detail(s)

252 Waste Class:

Waste Class Desc: WASTE OILS & LUBRICANTS

Waste Class: 211

Waste Class Desc: AROMATIC SOLVENTS

Waste Class: 213

Waste Class Desc: PETROLEUM DISTILLATES

95 11 of 17 ESE/74.6 230.0 / -4.90 CRUISE CANADA INC. GEN 12275 HIGHWAY 50

BOLTON ON L7E 1M1

PO Box No:

Choice of Contact:

Phone No Admin:

Country:

Co Admin:

Generator No: ON1289801 Status:

Approval Years:

2012

Contam. Facility: MHSW Facility:

SIC Code: 441210

SIC Description: Recreational Vehicle Dealers

Detail(s)

Waste Class: 211

Waste Class Desc: AROMATIC SOLVENTS

Waste Class: 213

Waste Class Desc: PETROLEUM DISTILLATES

Waste Class:

Waste Class Desc: WASTE OILS & LUBRICANTS

95 12 of 17 ESE/74.6 230.0 / -4.90 CRUISE CANADA INC. GEN

PO Box No:

Choice of Contact:

Phone No Admin:

Order No: 20200206257

Country:

Co Admin:

12275 HIGHWAY 50 **BOLTON ON**

Generator No: ON1289801

Status: 2013 Approval Years:

Contam. Facility: MHSW Facility:

441210 SIC Code:

RECREATIONAL VEHICLE DEALERS SIC Description:

Detail(s)

Waste Class:

Waste Class Desc: PETROLEUM DISTILLATES

Waste Class: 211

AROMATIC SOLVENTS Waste Class Desc:

Waste Class:

Waste Class Desc: WASTE OILS & LUBRICANTS

95 13 of 17 ESE/74.6 230.0 / -4.90 CRUISE CANADA INC.

12275 HIGHWAY 50 BOLTON ON L7E 1M1 **GEN**

Order No: 20200206257

Generator No: ON1289801 PO Box No:

Status:Country:CanadaApproval Years:2016Choice of Contact:CO_OFFICIAL

Contam. Facility:NoCo Admin:MICHAEL SMALLEYMHSW Facility:NoPhone No Admin:480-464-7340 Ext.

SIC Code: 532120, 441210

SIC Description: TRUCK, UTILITY TRAILER AND RV (RECREATIONAL VEHICLE) RENTAL AND LEASING, RECREATIONAL

VEHICLE DEALERS

Detail(s)

Waste Class: 211

Waste Class Desc: AROMATIC SOLVENTS

Waste Class: 213

Waste Class Desc: PETROLEUM DISTILLATES

Waste Class: 252

Waste Class Desc: WASTE OILS & LUBRICANTS

95 14 of 17 ESE/74.6 230.0 / -4.90 CRUISE CANADA INC.
12275 HIGHWAY 50 GEN

BOLTON ON LTE 1M1

Generator No: ON1289801 PO Box No:

Status: Country: Canada

Approval Years:2015Choice of Contact:CO_OFFICIALContam. Facility:NoCo Admin:MICHAEL SMALLEYMHSW Facility:NoPhone No Admin:480-464-7340 Ext.

SIC Code: 532120, 441210

SIC Description: TRUCK, UTILITY TRAILER AND RV (RECREATIONAL VEHICLE) RENTAL AND LEASING, RECREATIONAL

VEHICLE DEALERS

Detail(s)

Waste Class: 252

Waste Class Desc: WASTE OILS & LUBRICANTS

Waste Class: 213

Waste Class Desc: PETROLEUM DISTILLATES

Waste Class: 211

Waste Class Desc: AROMATIC SOLVENTS

95 15 of 17 ESE/74.6 230.0 / -4.90 CRUISE CANADA INC.

12275 HIGHWAY 50 BOLTON ON L7E 1M1

Generator No: ON1289801 PO Box No:

Status:Country:CanadaApproval Years:2014Choice of Contact:CO_OFFICIALContam. Facility:NoCo Admin:MICHAEL SMALLEYMHSW Facility:NoPhone No Admin:480-464-7340 Ext.

SIC Code: 532120, 441210

SIC Description: TRUCK, UTILITY TRAILER AND RV (RECREATIONAL VEHICLE) RENTAL AND LEASING, RECREATIONAL

VEHICLE DEALERS

Number of Direction/ Elev/Diff Site DB Map Key Records Distance (m) (m) Detail(s) Waste Class: 252 Waste Class Desc: WASTE OILS & LUBRICANTS Waste Class: Waste Class Desc: AROMATIC SOLVENTS Waste Class: Waste Class Desc: PETROLEUM DISTILLATES ESE/74.6 CRUISE CANADA INC. YYZ 95 16 of 17 230.0 / -4.90 GEN 12275 HIGHWAY 50 **BOLTON ON L7E 1M1** ON1289801 Generator No: PO Box No: Status: Registered Country: Canada As of Dec 2018 Approval Years: Choice of Contact: Contam. Facility: Co Admin: MHSW Facility: Phone No Admin: SIC Code: SIC Description: Detail(s) Waste Class: 211 H Waste Class Desc: Aromatic solvents and residues Waste Class: Waste Class Desc: Petroleum distillates Waste Class: Waste Class Desc: Waste crankcase oils and lubricants 230.0 / -4.90 95 17 of 17 ESE/74.6 CRUISE CANADA INC. YYZ GEN 12275 HIGHWAY 50 **BOLTON ON L7E 1M1** Generator No: ON1289801 PO Box No: Status: Registered Country: Canada As of Oct 2019 Choice of Contact: Approval Years: Contam. Facility: Co Admin: Phone No Admin: MHSW Facility: SIC Code: SIC Description: Detail(s) Waste Class: 252 L Waste Class Desc: Waste crankcase oils and lubricants

Waste Class:

Waste Class Desc: Aromatic solvents and residues

Waste Class: 213 I

1 of 15

Petroleum distillates Waste Class Desc:

Order No: 20100513024 Nearest Intersection: Simona Dr

234.7 / -0.21

70 Pillsworth Road

Bolton ON L7E 4G7

EHS

Order No: 20200206257

Status:

С Municipality:

SSE/248.2

96

Elev/Diff Site DB Map Key Number of Direction/

Y:

Report Type: **Custom Report** Client Prov/State: MA Report Date: 5/19/2010 Search Radius (km): 0.25 5/13/2010 -79.706474 Date Received: X:

(m)

Distance (m)

Previous Site Name: Lot/Building Size:

Additional Info Ordered: Topographic Maps

Records

234.7 / -0.21 96 2 of 15 SSE/248.2 **EMERSON ELECTRIC CANADA LIMITED**

70 PILLSWORTH ROAD UNIT 102

43.852868

GEN

GEN

GEN

Order No: 20200206257

BOLTON ON LTE 4G7

ON3562787 Generator No:

Status:

Approval Years: 2011

Contam. Facility: MHSW Facility:

SIC Code:

416120, 417990, 414220

SIC Description:

96 3 of 15 SSE/248.2 234.7 / -0.21 Pactiv Canada Inc

70 Pillsworth Road, Unit 101

Bolton ON

Choice of Contact: Co Admin:

Phone No Admin:

PO Box No:

Choice of Contact:

Phone No Admin:

Country:

Co Admin:

ON8052393 Generator No: PO Box No: Status: Country:

Approval Years: Contam. Facility:

2012

MHSW Facility:

493110 SIC Code:

SIC Description: General Warehousing and Storage

4 of 15 SSE/248.2 234.7 / -0.21 **EMERSON ELECTRIC CANADA LIMITED** 96

70 PILLSWORTH ROAD UNIT 102

BOLTON ON L7E 4G7

Generator No: ON3562787 PO Box No: Status: Country:

Approval Years: 2012 Choice of Contact: Co Admin: Phone No Admin:

Contam. Facility: MHSW Facility:

416120, 417990, 414220 SIC Code:

Plumbing Heating and Air-Conditioning Equipment and Supplies Wholesaler-Distributors, All Other Machinery SIC Description:

Equipment and Supplies Wholesaler-Distributors, Household Appliance Wholesaler-Distributors

96 5 of 15 SSE/248.2 234.7/-0.21 **EMERSON ELECTRIC CANADA LIMITED** GEN

70 PILLSWORTH ROAD UNIT 102

BOLTON ON

Generator No: ON3562787 PO Box No: Status: Country:

Approval Years: 2013 Choice of Contact: Contam. Facility: Co Admin: MHSW Facility: Phone No Admin:

416120, 417990, 414220 SIC Code:

PLUMBING, HEATING AND AIR-CONDITIONING EQUIPMENT AND SUPPLIES WHOLESALER-SIC Description:

DISTRIBUTORS, ALL OTHER MACHINERY, EQUIPMENT AND SUPPLIES WHOLESALER-DISTRIBUTORS,

HOUSEHOLD APPLIANCE WHOLESALER-DISTRIBUTORS

Detail(s)

Waste Class: 148

Elev/Diff Site DB Map Key Number of Direction/

Records Distance (m) (m)

INORGANIC LABORATORY CHEMICALS Waste Class Desc:

6 of 15 SSE/248.2 234.7 / -0.21 Pactiv Canada Inc 96 **GEN**

70 Pillsworth Road, Unit 101

Bolton ON

Generator No: ON8052393 PO Box No: Country: Status:

Approval Years: 2013 Choice of Contact: Contam. Facility: Co Admin: MHSW Facility: Phone No Admin:

SIC Code: 493110

SIC Description: GENERAL WAREHOUSING AND STORAGE

Detail(s)

Waste Class: 252

Waste Class Desc: WASTE OILS & LUBRICANTS

Waste Class: 145

Waste Class Desc: PAINT/PIGMENT/COATING RESIDUES

96 7 of 15 SSE/248.2 234.7/-0.21 70 Pillsworth Rd **EHS** Caledon ON L7E4G7

20150928033 Order No: Nearest Intersection: Municipality:

Status: С

Standard Express Report Report Type:

Report Date: 28-SEP-15 Search Radius (km): .25 28-SEP-15 -79.706365 Date Received: X: Previous Site Name: 43.851582

Lot/Building Size:

Additional Info Ordered: Title Searches; City Directory; Aerial Photos

96 8 of 15 SSE/248.2 234.7/-0.21 Pactiv Canada Inc

70 Pillsworth Road, Unit 101

ON

GEN

Order No: 20200206257

Bolton ON L7E 4G7

Client Prov/State:

Generator No: ON8052393 PO Box No:

Canada Status: Country: 2016 Choice of Contact: CO_OFFICIAL Approval Years: Contam. Facility: No Co Admin: Mahendra D Sohan MHSW Facility: No Phone No Admin: 905-951-1644 Ext.1002

493110 SIC Code:

SIC Description: GENERAL WAREHOUSING AND STORAGE

Detail(s)

Waste Class: 113

Waste Class Desc: ACID WASTE - OTHER METALS

Waste Class: 263

Waste Class Desc: ORGANIC LABORATORY CHEMICALS

Waste Class:

WASTE OILS & LUBRICANTS Waste Class Desc:

Waste Class: 145

Waste Class Desc: PAINT/PIGMENT/COATING RESIDUES Map Key Number of Direction/ Elev/Diff Site DB

Records Distance (m) (m)

96 9 of 15 SSE/248.2 234.7 / -0.21 EMERSON ELECTRIC CANADA LIMITED

70 PILLSWORTH ROAD UNIT 102

GEN

BOLTON ON LTE 4G7

Generator No: ON3562787 PO Box No:

Status:Country:CanadaApproval Years:2016Choice of Contact:CO_OFFICIALContam. Facility:NoCo Admin:

MHSW Facility: No Phone No Admin:

SIC Code: 416120, 417990, 414220
SIC Description: PLUMBING, HEATING AND AIR-CONDITIONING EQUIPMENT AND SUPPLIES WHOLESALER-

DISTRIBUTORS, ALL OTHER MACHINERY, EQUIPMENT AND SUPPLIES WHOLESALER-DISTRIBUTORS,

HOUSEHOLD APPLIANCE WHOLESALER-DISTRIBUTORS

Detail(s)

Waste Class: 148

Waste Class Desc: INORGANIC LABORATORY CHEMICALS

96 10 of 15 SSE/248.2 234.7/-0.21 EMERSON ELECTRIC CANADA LIMITED

70 PILLSWORTH ROAD UNIT 102

BOLTON ON L7E 4G7

Generator No: ON3562787 PO Box No:

Status:Country:CanadaApproval Years:2015Choice of Contact:CO_OFFICIAL

Contam. Facility:NoCo Admin:MHSW Facility:NoPhone No Admin:

SIC Code: 416120, 417990, 414220

SIC Description: PLUMBING, HEATING AND AIR-CONDITIONING EQUIPMENT AND SUPPLIES WHOLESALER-

DISTRIBUTORS, ALL OTHER MACHINERY, EQUIPMENT AND SUPPLIES WHOLESALER-DISTRIBUTORS,

HOUSEHOLD APPLIANCE WHOLESALER-DISTRIBUTORS

Detail(s)

Waste Class: 148

Waste Class Desc: INORGANIC LABORATORY CHEMICALS

96 11 of 15 SSE/248.2 234.7/-0.21 Pactiv Canada Inc

70 Pillsworth Road, Unit 101

Canada

Order No: 20200206257

Bolton ON L7E 4G7

Generator No: ON8052393 PO Box No:

Status: Country:

Approval Years:2015Choice of Contact:CO_OFFICIALContam. Facility:NoCo Admin:Mahendra D SohanMHSW Facility:NoPhone No Admin:905-951-1644 Ext.1002

SIC Code: 493110

SIC Description: GENERAL WAREHOUSING AND STORAGE

Detail(s)

Waste Class: 252

Waste Class Desc: WASTE OILS & LUBRICANTS

Waste Class: 145

Waste Class Desc: PAINT/PIGMENT/COATING RESIDUES

Waste Class: 113

Waste Class Desc: ACID WASTE - OTHER METALS

Waste Class: 263

Elev/Diff Site DB Map Key Number of Direction/

Records Distance (m) (m)

12 of 15 SSE/248.2 234.7 / -0.21 **EMERSON ELECTRIC CANADA LIMITED** 96 **GEN** 70 PILLSWORTH ROAD UNIT 102

BOLTON ON LTE 4G7

Generator No: ON3562787 PO Box No:

Country: Canada Status: Approval Years: 2014 Choice of Contact: CO_OFFICIAL

ORGANIC LABORATORY CHEMICALS

Contam. Facility: No Co Admin: MHSW Facility: No Phone No Admin:

SIC Code: 416120, 417990, 414220

PLUMBING, HEATING AND AIR-CONDITIONING EQUIPMENT AND SUPPLIES WHOLESALER-SIC Description:

DISTRIBUTORS, ALL OTHER MACHINERY, EQUIPMENT AND SUPPLIES WHOLESALER-DISTRIBUTORS,

HOUSEHOLD APPLIANCE WHOLESALER-DISTRIBUTORS

Detail(s)

Waste Class Desc:

Waste Class:

INORGANIC LABORATORY CHEMICALS Waste Class Desc:

13 of 15 SSE/248.2 234.7/-0.21 Pactiv Canada Inc 96 **GEN** 70 Pillsworth Road, Unit 101

Bolton ON L7E 4G7

Generator No: ON8052393 PO Box No:

Status: Country:

Canada 2014 Choice of Contact: CO OFFICIAL Approval Years: Mahendra D Sohan Contam. Facility: No Co Admin: MHSW Facility: No Phone No Admin: 905-951-1644 Ext.1002

SIC Code: 493110

GENERAL WAREHOUSING AND STORAGE SIC Description:

Detail(s)

Waste Class:

Waste Class Desc: ACID WASTE - OTHER METALS

Waste Class: 145

Waste Class Desc: PAINT/PIGMENT/COATING RESIDUES

Waste Class: 252

Waste Class Desc: WASTE OILS & LUBRICANTS

ON8052393

Waste Class: 263

Waste Class Desc: ORGANIC LABORATORY CHEMICALS

96 14 of 15 SSE/248.2 234.7 / -0.21 Pactiv Canada Inc **GEN**

70 Pillsworth Road, Unit 101 **Bolton ON L7E 4G7**

Order No: 20200206257

PO Box No: Registered Canada Status: Country:

As of Dec 2018 Choice of Contact: Approval Years: Contam. Facility: Co Admin: MHSW Facility: Phone No Admin:

SIC Code:

SIC Description:

Generator No:

Detail(s)

Elev/Diff Site DB Map Key Number of Direction/ Records Distance (m) (m)

113 C Waste Class:

Acid solutions - containing other metals and non-metals Waste Class Desc:

Waste Class:

Waste Class Desc: Wastes from the use of pigments, coatings and paints

Waste Class:

Waste Class Desc: Waste crankcase oils and lubricants

Waste Class: 263 I

Waste Class Desc: Misc. waste organic chemicals

Waste Class:

Waste Class Desc: Waste compressed gases including cylinders

96 15 of 15 SSE/248.2 234.7 / -0.21 Pactiv Canada Inc **GEN**

70 Pillsworth Road, Unit 101 **Bolton ON L7E 4G7**

Generator No: ON8052393 PO Box No:

Country: Registered Canada Status:

Approval Years: As of Oct 2019 Choice of Contact: Contam. Facility: Co Admin: MHSW Facility: Phone No Admin: SIC Code:

Detail(s)

SIC Description:

Waste Class: 252 I

Waste Class Desc: Waste crankcase oils and lubricants

Waste Class: 331 I

Waste Class Desc: Waste compressed gases including cylinders

Waste Class:

Waste Class Desc: Acid solutions - containing other metals and non-metals

Waste Class: 263 I

Waste Class Desc: Misc. waste organic chemicals

Waste Class:

Wastes from the use of pigments, coatings and paints Waste Class Desc:

CANADIAN TIRE STORE #197 97 1 of 22 NNW/204.6 242.9 / 7.95 PES

99 MCEWAN DR E **BOLTON ON L7E 2Z7**

Operator Class:

Operator Type:

Oper Area Code:

Order No: 20200206257

Operator No:

Detail Licence No: Operator Box:

Licence No: Status: Approval Date: Report Source:

Limited Vendor Licence Type:

Oper Phone No: Licence Type Code: 23 Operator Ext: Licence Class: Operator Lot: Licence Control: Oper Concession: Latitude: Operator Region: Longitude: Operator District: Lot: **Operator County:** Concession: Op Municipality: Region: Post Office Box: District: **MOE District:**

Number of Direction/ Elev/Diff Site DB Map Key

SWP Area Name:

Canadian Tire

Choice of Contact:

Phone No Admin:

Co Admin:

GEN

RST

EHS

GEN

Order No: 20200206257

Records Distance (m) (m)

County: Trade Name: PDF Link:

97

99 McEwan Dr. E **Bolton ON L7E 2Z7**

242.9 / 7.95

Generator No: ON9680138 PO Box No: Country: Status:

NNW/204.6

Approval Years: 05,06,07,08

Contam. Facility: MHSW Facility:

441310 SIC Code:

2 of 22

SIC Description: Automotive Parts and Accessories Stores

Detail(s)

Waste Class: 112

Waste Class Desc: ACID WASTE - HEAVY METALS

Waste Class:

ALKALINE WASTES - HEAVY METALS Waste Class Desc:

Waste Class: 146

Waste Class Desc: OTHER SPECIFIED INORGANICS

NNW/204.6 97 3 of 22 242.9 / 7.95 CANADIAN TIRE GAS BAR

99 MCEWAN DR E **BOLTON ON L7E 2Z7**

43.862185

Headcode: 01186800

Headcode Desc: SERVICE STATIONS-GASOLINE, OIL & NATURAL GAS

Phone: List Name: Description:

> 97 4 of 22 NNW/204.6 242.9 / 7.95 99 McEwan Drive E **Bolton ON L7E 2Z7**

Order No: 20080415019 Nearest Intersection: Hwy #50

Status: С Report Type: **Custom Report** Report Date: 4/23/2008

Previous Site Name: Lot/Building Size: Additional Info Ordered:

Municipality: Client Prov/State: ON Search Radius (km): 0.25 4/15/2008 -79.710723 Date Received: X:

NNW/204.6 Canadian Tire #197 97 5 of 22 242.9 / 7.95 99 McEwan Dr. E.

Bolton ON L7E 2Z7

Y:

Generator No: ON3707185 PO Box No:

Country: Status: 07,08 Choice of Contact: Approval Years:

Contam. Facility: Co Admin: MHSW Facility: Phone No Admin:

SIC Code: 452991 452999

SIC Description: Home and Auto Supplies Stores, All Other Miscellaneous General Merchandise Stores

Detail(s)

Waste Class: 145

Waste Class Desc: PAINT/PIGMENT/COATING RESIDUES

Waste Class: 148

Waste Class Desc: INORGANIC LABORATORY CHEMICALS

Waste Class: 213

Waste Class Desc: PETROLEUM DISTILLATES

Waste Class: 221

Waste Class Desc: LIGHT FUELS

Waste Class: 222

Waste Class Desc: HEAVY FUELS

Waste Class: 242

Waste Class Desc: HALOGENATED PESTICIDES

Waste Class: 252

Waste Class Desc: WASTE OILS & LUBRICANTS

Waste Class: 262

Waste Class Desc: DETERGENTS/SOAPS

Waste Class: 331

Waste Class Desc: WASTE COMPRESSED GASES

Waste Class: 147

Waste Class Desc: CHEMICAL FERTILIZER WASTES

Waste Class: 112

Waste Class Desc: ACID WASTE - HEAVY METALS

Waste Class: 122

Waste Class Desc: ALKALINE WASTES - OTHER METALS

97 6 of 22 NNW/204.6 242.9 / 7.95 HARTWIND SALES LIMITED O/A CANADIAN PES

TIRE #197 99 MCEWAN DR. BOLTON ON L7E2Z7

Order No: 20200206257

Detail Licence No: Operator Box:

Licence No: Operator Class:
Status: Operator No:
Approval Date: Operator Type:
Report Source: Oper Area Code:

Licence Type:VendorOper Phone No:Licence Type Code:Operator Ext:Licence Class:Operator Lot:Licence Control:Oper Concession:Latitude:Operator Region:Longitude:Operator District:Lot:Operator County:

Concession: Op Municipality:
Region: Post Office Box:
District: MOE District:
County: SWP Area Name:
Trade Name:

PDF Link:

Elev/Diff Site DB Map Key Number of Direction/

Records Distance (m) (m)

Hartwind Sales Limited 97 7 of 22 NNW/204.6 242.9 / 7.95 GEN 99 McEwan Dr. E.

Bolton ON L7E 2Z7

ON3707185 Generator No: PO Box No: Status: Country: 2009

Choice of Contact: Approval Years: Contam. Facility: Co Admin: MHSW Facility: Phone No Admin:

SIC Code: 452991, 452999

SIC Description: Home and Auto Supplies Stores, All Other Miscellaneous General Merchandise Stores

Detail(s)

Waste Class: 242

HALOGENATED PESTICIDES Waste Class Desc:

Waste Class: 252

WASTE OILS & LUBRICANTS Waste Class Desc:

Waste Class:

DETERGENTS/SOAPS Waste Class Desc:

Waste Class: 331

Waste Class Desc: WASTE COMPRESSED GASES

Waste Class: 221

Waste Class Desc: LIGHT FUELS

Waste Class: 222

Waste Class Desc: **HEAVY FUELS**

Waste Class: 112

Waste Class Desc: ACID WASTE - HEAVY METALS

Waste Class:

Waste Class Desc: ALKALINE WASTES - OTHER METALS

Waste Class:

PAINT/PIGMENT/COATING RESIDUES Waste Class Desc:

Waste Class:

Waste Class Desc: CHEMICAL FERTILIZER WASTES

148 Waste Class:

Waste Class Desc: INORGANIC LABORATORY CHEMICALS

Waste Class:

Waste Class Desc: PETROLEUM DISTILLATES

Canadian Tire 97 8 of 22 NNW/204.6 242.9 / 7.95 **GEN**

99 McEwan Dr. E **Bolton ON L7E 2Z7**

Co Admin:

Phone No Admin:

Order No: 20200206257

Generator No: ON9680138 PO Box No: Status: Country: 2009 Approval Years: Choice of Contact:

Contam. Facility: MHSW Facility:

441310

SIC Code:

SIC Description: Automotive Parts and Accessories Stores

Elev/Diff Site DB Map Key Number of Direction/

Records Distance (m) (m)

Detail(s)

Waste Class:

Waste Class Desc: ACID WASTE - HEAVY METALS

Waste Class: 121

Waste Class Desc: ALKALINE WASTES - HEAVY METALS

Waste Class:

Waste Class Desc: OTHER SPECIFIED INORGANICS

97 9 of 22 NNW/204.6 242.9 / 7.95 Canadian Tire GEN 99 McEwan Dr. E

Bolton ON L7E 2Z7

ON9680138 Generator No: PO Box No: Status: Country:

Approval Years: 2010 Choice of Contact: Contam. Facility: Co Admin: MHSW Facility: Phone No Admin:

441310 SIC Code:

SIC Description: Automotive Parts and Accessories Stores

Detail(s)

Waste Class: 112

Waste Class Desc: ACID WASTE - HEAVY METALS

Waste Class:

Waste Class Desc: ALKALINE WASTES - HEAVY METALS

Waste Class:

OTHER SPECIFIED INORGANICS Waste Class Desc:

97 10 of 22 NNW/204.6 242.9 / 7.95 Hartwind Sales Limited 99 McEwan Dr. E.

Bolton ON L7E 2Z7

GEN

Order No: 20200206257

Generator No: ON3707185 PO Box No:

Country:

Status: Approval Years: 2010 Choice of Contact: Contam. Facility: Co Admin: MHSW Facility: Phone No Admin:

SIC Code: 452991, 452999

Home and Auto Supplies Stores, All Other Miscellaneous General Merchandise Stores SIC Description:

Detail(s)

Waste Class: 222

HEAVY FUELS Waste Class Desc:

Waste Class:

Waste Class Desc: ACID WASTE - HEAVY METALS

Waste Class: 212

Waste Class Desc: ALIPHATIC SOLVENTS

Waste Class:

CHEMICAL FERTILIZER WASTES Waste Class Desc:

Waste Class: 221

Waste Class Desc: LIGHT FUELS

DB Map Key Number of Direction/ Elev/Diff Site Records Distance (m) (m) 145 Waste Class: Waste Class Desc: PAINT/PIGMENT/COATING RESIDUES Waste Class: Waste Class Desc: ORGANIC LABORATORY CHEMICALS Waste Class: WASTE OILS & LUBRICANTS Waste Class Desc: Waste Class: 213 PETROLEUM DISTILLATES Waste Class Desc: 262 Waste Class: Waste Class Desc: **DETERGENTS/SOAPS** Waste Class: 242 Waste Class Desc: HALOGENATED PESTICIDES Waste Class: 122 Waste Class Desc: ALKALINE WASTES - OTHER METALS Waste Class: Waste Class Desc: INORGANIC LABORATORY CHEMICALS Waste Class: 331 WASTE COMPRESSED GASES Waste Class Desc: 97 11 of 22 NNW/204.6 242.9 / 7.95 Canadian Tire GEN 99 McEwan Dr. E **Bolton ON L7E 2Z7** Generator No: ON9680138 PO Box No: Status: Country: 2011 Approval Years: Choice of Contact: Contam. Facility: Co Admin: MHSW Facility: Phone No Admin: SIC Code: 441310 SIC Description: Automotive Parts and Accessories Stores Detail(s) Waste Class: ACID WASTE - HEAVY METALS Waste Class Desc: Waste Class: Waste Class Desc: OTHER SPECIFIED INORGANICS Waste Class: Waste Class Desc: ALKALINE WASTES - HEAVY METALS 97 12 of 22 NNW/204.6 242.9 / 7.95 Hartwind Sales Limited **GEN** 99 McEwan Dr. E. **Bolton ON L7E 2Z7** ON3707185 Generator No: PO Box No: Country: Status:

Approval Years: 2011 Choice of Contact: Contam. Facility: Co Admin: MHSW Facility:

Phone No Admin:

SIC Code: 452991, 452999

Home and Auto Supplies Stores, All Other Miscellaneous General Merchandise Stores SIC Description:

Order No: 20200206257

Detail(s)

Elev/Diff Site DB Map Key Number of Direction/ Records Distance (m) (m)

Waste Class: 252

WASTE OILS & LUBRICANTS Waste Class Desc:

Waste Class:

DETERGENTS/SOAPS Waste Class Desc:

Waste Class: 112

Waste Class Desc: ACID WASTE - HEAVY METALS

Waste Class: 263

Waste Class Desc: ORGANIC LABORATORY CHEMICALS

Waste Class: 212

Waste Class Desc: ALIPHATIC SOLVENTS

Waste Class:

Waste Class Desc: PETROLEUM DISTILLATES

Waste Class:

Waste Class Desc: INORGANIC LABORATORY CHEMICALS

Waste Class: 242

HALOGENATED PESTICIDES Waste Class Desc:

Waste Class: 122

Waste Class Desc: ALKALINE WASTES - OTHER METALS

Waste Class:

Waste Class Desc: CHEMICAL FERTILIZER WASTES

Waste Class:

Waste Class Desc: WASTE COMPRESSED GASES

Waste Class:

PAINT/PIGMENT/COATING RESIDUES Waste Class Desc:

Waste Class:

LIGHT FUELS Waste Class Desc:

Waste Class: 222

HEAVY FUELS Waste Class Desc:

97 13 of 22 NNW/204.6 242.9 / 7.95 HARTWIND SALES LIMITED O/A CANADIAN **PES TIRE #197**

99 MCEWAN DR. **BOLTON ON L7E2Z7**

Detail Licence No:

Licence No: 14689

Status:

Approval Date:

Legacy Licenses (Excluding TS) Report Source:

Licence Type: Limited Vendor

Licence Type Code: 23 01 Licence Class:

Licence Control: Latitude: Longitude: Lot: Concession: Region:

Operator No: Operator Type:

Oper Area Code: 905 Oper Phone No: 8570505

Operator Ext: Operator Lot: Oper Concession: Operator Region: Operator District: **Operator County:** Op Municipality: Post Office Box:

Operator Box:

Operator Class:

MOE District: SWP Area Name:

District:

County:

Trade Name:

Elev/Diff Site DB Map Key Number of Direction/ (m)

Records Distance (m)

PDF Link:

97 14 of 22 NNW/204.6 242.9 / 7.95 Hartwind Sales Limited **GEN** 99 McEwan Dr. E.

Bolton ON L7E 2Z7

ON3707185 PO Box No: Generator No: Status:

Country:

Approval Years: 2012 Choice of Contact: Contam. Facility: Co Admin: MHSW Facility: Phone No Admin:

452991, 452999 SIC Code:

SIC Description: Home and Auto Supplies Stores, All Other Miscellaneous General Merchandise Stores

Detail(s)

Waste Class: 112

Waste Class Desc: ACID WASTE - HEAVY METALS

Waste Class:

Waste Class Desc: CHEMICAL FERTILIZER WASTES

Waste Class: 213

PETROLEUM DISTILLATES Waste Class Desc:

Waste Class:

DETERGENTS/SOAPS Waste Class Desc:

Waste Class: 252

WASTE OILS & LUBRICANTS Waste Class Desc:

Waste Class: 221

LIGHT FUELS Waste Class Desc:

Waste Class:

Waste Class Desc: **HEAVY FUELS**

Waste Class: 331

Waste Class Desc: WASTE COMPRESSED GASES

Waste Class:

HALOGENATED PESTICIDES Waste Class Desc:

Waste Class:

PAINT/PIGMENT/COATING RESIDUES Waste Class Desc:

263 Waste Class:

ORGANIC LABORATORY CHEMICALS Waste Class Desc:

Waste Class:

Waste Class Desc: ALKALINE WASTES - OTHER METALS

Waste Class:

Waste Class Desc: INORGANIC LABORATORY CHEMICALS

Waste Class: 212

ALIPHATIC SOLVENTS Waste Class Desc:

97 15 of 22 NNW/204.6 242.9 / 7.95 **CANADIAN TIRE GAS BAR** RST 99 MCEWAN DR E

Map Key Number of Direction/ Elev/Diff Site DB

Headcode: 01186800

Records

Headcode Desc: SERVICE STATIONS GASOLINE OIL & NATURAL GAS

Distance (m)

Phone: 9058573229

List Name: INFO-DIRECT(TM) BUSINESS FILE

Description:

Approval Years:

97 16 of 22 NNW/204.6 242.9 / 7.95 Hartwind Sales Limited

99 McEwan Dr. E.

GEN

Order No: 20200206257

Bolton ON

Generator No: ON3707185 PO Box No: Status: Country:

2013 Choice of Contact:

(m)

Contam. Facility: Co Admin: MHSW Facility: Phone No Admin:

SIC Code: 452991, 452999

SIC Description: HOME AND AUTO SUPPLIES STORES, ALL OTHER MISCELLANEOUS GENERAL MERCHANDISE STORES

Detail(s)

Waste Class: 263

Waste Class Desc: ORGANIC LABORATORY CHEMICALS

Waste Class: 112

Waste Class Desc: ACID WASTE - HEAVY METALS

Waste Class: 145

Waste Class Desc: PAINT/PIGMENT/COATING RESIDUES

Waste Class: 147

Waste Class Desc: CHEMICAL FERTILIZER WASTES

Waste Class: 122

Waste Class Desc: ALKALINE WASTES - OTHER METALS

Waste Class: 221

Waste Class Desc: LIGHT FUELS

Waste Class: 222

Waste Class Desc: HEAVY FUELS

Waste Class: 148

Waste Class Desc: INORGANIC LABORATORY CHEMICALS

Waste Class: 331

Waste Class Desc: WASTE COMPRESSED GASES

Waste Class: 212

Waste Class Desc: ALIPHATIC SOLVENTS

Waste Class: 242

Waste Class Desc: HALOGENATED PESTICIDES

Waste Class: 252

Waste Class Desc: WASTE OILS & LUBRICANTS

Waste Class: 262

Waste Class Desc: DETERGENTS/SOAPS

Waste Class: 213

Waste Class Desc: PETROLEUM DISTILLATES

97 17 of 22 NNW/204.6 242.9 / 7.95 A+J MARSHALL HOLDINGS LTD. O/A

CANADIAN TIRE 99 MCEWAN DR E BOLTON ON L7E2Z7 PES

GEN

Order No: 20200206257

Detail Licence No:

Licence No: 18043 Status:

Approval Date:

Report Source: Legacy Licenses (Excluding TS)

Licence Type: Limited Vendor

Licence Type Code: 23 Licence Class: 01 Licence Control: Latitude:

Lot: Concession: Region: District: County: Trade Name: PDF Link:

Longitude:

Operator Box:
Operator Class

Operator Class: Operator No: Operator Type:

Oper Area Code: 905
Oper Phone No: 8573229
Operator Ext:

Operator Lot:
Oper Concession:
Operator Region:
Operator District:
Operator County:
Op Municipality:
Post Office Box:
MOE District:
SWP Area Name:

97 18 of 22 NNW/204.6 242.9 / 7.95 Hartwind Sales Limited

99 McEwan Dr. E. Bolton ON L7E 2Z7

Generator No: ON3707185 PO Box No:

Status:Country:CanadaApproval Years:2015Choice of Contact:CO_OFFICIALContam. Facility:NoCo Admin:Matt GunnessMHSW Facility:NoPhone No Admin:905-795-3352 Ext.

SIC Code: 452991, 452999

SIC Description: HOME AND AUTO SUPPLIES STORES, ALL OTHER MISCELLANEOUS GENERAL MERCHANDISE STORES

Detail(s)

Waste Class: 112

Waste Class Desc: ACID WASTE - HEAVY METALS

Waste Class: 263

Waste Class Desc: ORGANIC LABORATORY CHEMICALS

Waste Class: 252

Waste Class Desc: WASTE OILS & LUBRICANTS

Waste Class: 221

Waste Class Desc: LIGHT FUELS

Waste Class: 145

Waste Class Desc: PAINT/PIGMENT/COATING RESIDUES

Waste Class: 122

Waste Class Desc: ALKALINE WASTES - OTHER METALS

Waste Class: 331

Waste Class Desc: WASTE COMPRESSED GASES

Waste Class: 242

Waste Class Desc: HALOGENATED PESTICIDES

Waste Class: 147

Map Key Number of Direction/ Elev/Diff Site DB

Records Distance (m) (m)

Waste Class: 148

Waste Class Desc:

Waste Class Desc: INORGANIC LABORATORY CHEMICALS

Waste Class: 262

Waste Class Desc: DETERGENTS/SOAPS

Waste Class: 212

Waste Class Desc: ALIPHATIC SOLVENTS

Waste Class: 213

Waste Class Desc: PETROLEUM DISTILLATES

Waste Class: 222

Waste Class Desc: HEAVY FUELS

97 19 of 22 NNW/204.6 242.9 / 7.95 A & J Marshall Holdings Ltd

99 McEwan Dr. E. Bolton ON L7E 2Z7 **GEN**

Order No: 20200206257

Generator No: ON3707185 PO Box No:

Status: Country: Canada

CHEMICAL FERTILIZER WASTES

 Approval Years:
 2016
 Choice of Contact:
 CO_OFFICIAL

 Contam. Facility:
 No
 Co Admin:
 Matt Gunness

 MHSW Facility:
 No
 Phone No Admin:
 905-795-3352 Ext.

SIC Code: 452991, 452999

SIC Description: HOME AND AUTO SUPPLIES STORES, ALL OTHER MISCELLANEOUS GENERAL MERCHANDISE STORES

Detail(s)

Waste Class: 263

Waste Class Desc: ORGANIC LABORATORY CHEMICALS

Waste Class: 112

Waste Class Desc: ACID WASTE - HEAVY METALS

Waste Class: 222

Waste Class Desc: HEAVY FUELS

Waste Class: 221

Waste Class Desc: LIGHT FUELS

Waste Class: 145

Waste Class Desc: PAINT/PIGMENT/COATING RESIDUES

Waste Class: 213

Waste Class Desc: PETROLEUM DISTILLATES

Waste Class: 122

Waste Class Desc: ALKALINE WASTES - OTHER METALS

Waste Class: 212

Waste Class Desc: ALIPHATIC SOLVENTS

Waste Class: 148

Waste Class Desc: INORGANIC LABORATORY CHEMICALS

Waste Class: 262

Waste Class Desc: DETERGENTS/SOAPS

Waste Class: 147

Waste Class Desc: CHEMICAL FERTILIZER WASTES

Site DB Map Key Number of Direction/ Elev/Diff Records Distance (m)

331 Waste Class:

Waste Class Desc: WASTE COMPRESSED GASES

Waste Class:

Waste Class Desc: HALOGENATED PESTICIDES

Waste Class:

WASTE OILS & LUBRICANTS Waste Class Desc:

97 20 of 22 NNW/204.6 242.9 / 7.95 Hartwind Sales Limited

> 99 McEwan Dr. E. **Bolton ON L7E 2Z7**

GEN

Order No: 20200206257

Generator No: ON3707185 PO Box No:

Status: Country:

Canada Approval Years: Choice of Contact: CO OFFICIAL 2014 Contam. Facility: No Co Admin: Matt Gunness 905-795-3352 Ext. MHSW Facility: No Phone No Admin:

452991, 452999 SIC Code:

SIC Description: HOME AND AUTO SUPPLIES STORES, ALL OTHER MISCELLANEOUS GENERAL MERCHANDISE STORES

Detail(s)

Waste Class: 252

WASTE OILS & LUBRICANTS Waste Class Desc:

Waste Class:

Waste Class Desc: ORGANIC LABORATORY CHEMICALS

Waste Class: 242

Waste Class Desc: HALOGENATED PESTICIDES

Waste Class: 222

HEAVY FUELS Waste Class Desc:

Waste Class:

Waste Class Desc: PAINT/PIGMENT/COATING RESIDUES

Waste Class: 213

Waste Class Desc: PETROLEUM DISTILLATES

Waste Class:

WASTE COMPRESSED GASES Waste Class Desc:

Waste Class:

CHEMICAL FERTILIZER WASTES Waste Class Desc:

221 Waste Class:

LIGHT FUELS Waste Class Desc:

Waste Class: 148

Waste Class Desc: INORGANIC LABORATORY CHEMICALS

Waste Class: 212

Waste Class Desc: ALIPHATIC SOLVENTS

Waste Class:

Waste Class Desc: ALKALINE WASTES - OTHER METALS

Waste Class:

Waste Class Desc: ACID WASTE - HEAVY METALS

Waste Class: 262

Waste Class Desc: **DETERGENTS/SOAPS**

Number of Direction/ Elev/Diff Site DB Map Key

Records Distance (m) (m)

21 of 22 A & J Marshall Holdings Ltd 97 NNW/204.6 242.9 / 7.95 GEN 99 McEwan Dr. E.

Bolton ON L7E 2Z7

Generator No: ON3707185 PO Box No:

Status: Registered Country: Canada

Choice of Contact: As of Dec 2018 Approval Years: Contam. Facility: Co Admin: MHSW Facility: Phone No Admin: SIC Code:

Detail(s)

SIC Description:

Waste Class: 145 I

Waste Class Desc: Wastes from the use of pigments, coatings and paints

Waste Class:

Waste Class Desc: Misc. wastes and inorganic chemicals

Waste Class:

Waste Class Desc: Misc. wastes and inorganic chemicals

Waste Class: 212 L

Waste Class Desc: Aliphatic solvents and residues

Waste Class: 242 A

Waste Class Desc: Halogenated pesticides and herbicides

Waste Class: 263 I

Waste Class Desc: Misc. waste organic chemicals

Waste Class:

Waste Class Desc: Waste compressed gases including cylinders

A & J Marshall Holdings Ltd 22 of 22 NNW/204.6 97 242.9 / 7.95 **GEN**

Order No: 20200206257

99 McEwan Dr. E. **Bolton ON L7E 2Z7**

ON3707185 Generator No: PO Box No:

Status: Registered Country: Canada As of Oct 2019 Choice of Contact:

Approval Years: Contam. Facility: Co Admin: MHSW Facility: Phone No Admin: SIC Code:

Detail(s)

SIC Description:

Waste Class: 148 C

Waste Class Desc: Misc. wastes and inorganic chemicals

Waste Class:

Waste Class Desc: Misc. waste organic chemicals

Waste Class:

Waste Class Desc: Aliphatic solvents and residues

148 I Waste Class:

Misc. wastes and inorganic chemicals Waste Class Desc:

Waste Class: 331 I

Elev/Diff Site DB Map Key Number of Direction/ Records Distance (m) (m) Waste Class Desc: Waste compressed gases including cylinders Waste Class: Waste Class Desc: Halogenated pesticides and herbicides Waste Class: 145 I Waste Class Desc: Wastes from the use of pigments, coatings and paints 98 1 of 1 ESE/176.2 230.9 / -4.05 Bolton Gateway Developments Inc. **ECA** 12378, 12370, 12330, 12302, 12262, 12246 Albion-Vaughan Road Caledon ON L5V 1B5 **MOE District:** Approval No: 5375-9Z6HZ7 Cornwall Approval Date: 2015-08-12 City: -74.75460000000001 Revoked and/or Replaced Longitude: Status: Record Type: **ECA** Latitude: 45.4332 Link Source: IDS Geometry X: South Nation SWP Area Name: Geometry Y: Approval Type: ECA-MUNICIPAL AND PRIVATE SEWAGE WORKS MUNICIPAL AND PRIVATE SEWAGE WORKS Project Type: Address: 12378, 12370, 12330, 12302, 12262, 12246 Albion-Vaughan Road Full Address: Full PDF Link: https://www.accessenvironment.ene.gov.on.ca/instruments/5163-9Z4PQ8-14.pdf 1 of 1 WNW/232.3 99 241.2 / 6.33 7 Loring drive **EHS Bolton ON** 20051215002 Order No: Nearest Intersection: Status: C Municipality: **Custom Report** ON Report Type: Client Prov/State: Report Date: 12/27/2005 Search Radius (km): 0.25 Date Received: 12/15/2005 X: -79.714079 Previous Site Name: Y: 43.859045 Lot/Building Size: Additional Info Ordered: 100 1 of 1 SE/17.1 230.1 / -4.80 lot 2 con 6 **WWIS** ON Well ID: 4905070 Data Entry Status: **Construction Date:** Data Src: Domestic Date Received: 3/18/1977 Primary Water Use: Sec. Water Use: Selected Flag: Yes Water Supply Abandonment Rec: Final Well Status: 5206 Water Type: Contractor: Casing Material: Form Version: Owner: Audit No: Street Name: Tag: **Construction Method:** PFFI County: CALEDON TOWN (ALBION) Elevation (m): Municipality: Elevation Reliability: Site Info: 002 Depth to Bedrock: I of

Concession:

Zone:

Concession Name:

Easting NAD83:

Northing NAD83:

UTM Reliability:

06

CON

Order No: 20200206257

Well Depth:

Pump Rate:

Flow Rate:

Flowing (Y/N):

Clear/Cloudy:

Overburden/Bedrock:

Static Water Level:

Bore Hole Information

10319829 Bore Hole ID:

DP2BR:

Spatial Status:

Code OB:

Code OB Desc: Overburden

Open Hole:

Cluster Kind:

Date Completed: 3/15/1977

Remarks:

Elevrc Desc:

Location Source Date:

Improvement Location Source: Improvement Location Method: Source Revision Comment:

Supplier Comment:

Overburden and Bedrock

Materials Interval

Formation ID: 932048455

Layer: 6 2 Color: General Color: **GREY** 06 Mat1: SILT Most Common Material:

Mat2:

Other Materials:

Mat3:

Other Materials:

Formation Top Depth: 110 Formation End Depth: 140 Formation End Depth UOM: ft

Overburden and Bedrock

Materials Interval

Formation ID: 932048458

Layer:

Color:

General Color:

Mat1: 11 Most Common Material: **GRAVEL**

Mat2: 67 Other Materials: DIRTY Mat3: 28 Other Materials: SAND Formation Top Depth: 178 182 Formation End Depth: Formation End Depth UOM: ft

Overburden and Bedrock

Materials Interval

932048453 Formation ID:

Layer: Color: 2 General Color: **GREY** Mat1: 05 Most Common Material: CLAY 12 Mat2:

Other Materials: **STONES**

231.71994 Elevation:

Elevrc:

Zone: 604314.6 East83: North83: 4856383

Org CS:

UTMRC:

UTMRC Desc: margin of error: 30 m - 100 m

Location Method:

Mat3:

Other Materials:
Formation Top Depth: 40
Formation End Depth: 85
Formation End Depth UOM: ft

Overburden and Bedrock

Materials Interval

Formation ID: 932048456

Layer:

Color: General Color:

Mat1:06Most Common Material:SILT

Mat2: 28 Other Materials: SAND

Mat3:

Other Materials:

Formation Top Depth: 140
Formation End Depth: 155
Formation End Depth UOM: ft

Overburden and Bedrock

Materials Interval

Formation ID: 932048452

 Layer:
 3

 Color:
 2

 General Color:
 GREY

 Mat1:
 05

 Most Common Material:
 CLAY

Mat2:

Other Materials:

Mat3:

Other Materials:
Formation Top Depth: 20
Formation End Depth: 40

Formation End Depth UOM:

Overburden and Bedrock

Materials Interval

Formation ID: 932048457

ft

Layer: 8

Color: General Color:

General Color:

 Mat1:
 06

 Most Common Material:
 SILT

 Mat2:
 05

 Other Materials:
 CLAY

Mat3:

Other Materials:

Formation Top Depth: 155
Formation End Depth: 178
Formation End Depth UOM: ft

Overburden and Bedrock

Materials Interval

Formation ID: 932048454

Layer: 5

2 Color: General Color: **GREY** Mat1: 05 Most Common Material: CLAY Mat2: 12

STONES Other Materials:

Mat3:

Other Materials:

Formation Top Depth: 85 Formation End Depth: 110 Formation End Depth UOM: ft

Overburden and Bedrock

Materials Interval

Formation ID: 932048451

Layer: 2 6 Color: **BROWN** General Color: 05 CLAY Most Common Material:

Mat2:

Other Materials:

Mat3:

Other Materials: 2 Formation Top Depth: 20 Formation End Depth: Formation End Depth UOM:

Overburden and Bedrock

Materials Interval

Formation ID: 932048450

Layer:

Color:

General Color:

02 Mat1:

Most Common Material: **TOPSOIL**

Mat2:

Other Materials:

Mat3:

Other Materials: 0 Formation Top Depth: Formation End Depth: 2 Formation End Depth UOM: ft

Method of Construction & Well

<u>Use</u>

Method Construction ID: Method Construction Code:

Cable Tool **Method Construction:**

Other Method Construction:

Pipe Information

10868399 Pipe ID:

Casing No:

Comment: Alt Name:

Construction Record - Casing

Casing ID: 930527824

Layer: Material: Open Hole or Material: STEEL

Depth From:

Depth To: 178 Casing Diameter: 6 Casing Diameter UOM: inch Casing Depth UOM: ft

Construction Record - Screen

933359711 Screen ID: Layer: 050 Slot: Screen Top Depth: 178 Screen End Depth: 182 Screen Material: Screen Depth UOM: ft Screen Diameter UOM: inch Screen Diameter: 6

Results of Well Yield Testing

Pump Test ID: 994905070

Pump Set At: 105 Static Level: Final Level After Pumping: 160 Recommended Pump Depth: 2 Pumping Rate:

Flowing Rate:

Recommended Pump Rate:

Levels UOM: ft Rate UOM: **GPM** Water State After Test Code: 2 CLOUDY Water State After Test: Pumping Test Method: 24 **Pumping Duration HR:** Pumping Duration MIN: 0 Flowing: Ν

Water Details

933793108 Water ID: Layer: Kind Code: Kind: **FRESH** Water Found Depth: 180 Water Found Depth UOM: ft

101 1 of 1 ESE/225.9 231.9/-3.06 lot 2 con 7 **WWIS** ON

Well ID: 4903711 Data Entry Status:

Construction Date: Data Src:

12/1/1971 Primary Water Use: Domestic Date Received: Sec. Water Use: Selected Flag: Yes

Final Well Status: Water Supply Abandonment Rec: Water Type: Contractor:

2610 Casing Material: Form Version: 1 Audit No:

Owner:

Tag: Construction Method:

Elevation (m): Elevation Reliability: Depth to Bedrock:

Well Depth:
Overburden/Bedrock:

Overburden/Bedroo Pump Rate: Static Water Level: Flowing (Y/N): Flow Rate: Clear/Cloudy: Street Name:

County: PEEL

Municipality: CALEDON TOWN (ALBION)

Site Info:

 Lot:
 002

 Concession:
 07

 Concession Name:
 CON

Easting NAD83: Northing NAD83: Zone:

UTM Reliability:

Bore Hole Information

Bore Hole ID: 10318544

DP2BR:

Spatial Status:

Code OB:

Code OB Desc: Overburden

Open Hole:

Cluster Kind:

Date Completed: 8/25/1971

Remarks: Elevrc Desc:

Location Source Date:

Improvement Location Source: Improvement Location Method: Source Revision Comment:

Supplier Comment:

Elevation: 231.616104

Elevrc: Zone:

 Zone:
 17

 East83:
 604464.6

 North83:
 4856603

Org CS:

UTMRC:

UTMRC Desc: margin of error : 30 m - 100 m

Order No: 20200206257

Location Method: p4

Overburden and Bedrock

Materials Interval

Formation ID: 932042771

CLAY

 Layer:
 2

 Color:
 2

 General Color:
 GREY

 Mat1:
 05

Most Common Material:

Mat2:

Other Materials:

Mat3:

Other Materials:

Formation Top Depth: 45
Formation End Depth: 159
Formation End Depth UOM: ft

Overburden and Bedrock

Materials Interval

Formation ID: 932042773

 Layer:
 4

 Color:
 2

 General Color:
 GREY

 Mat1:
 05

 Most Common Material:
 CLAY

Mat2:

Other Materials:

Mat3:

Other Materials:

Formation Top Depth: 175 **Formation End Depth:** 185

Formation End Depth UOM:

Overburden and Bedrock

Materials Interval

Formation ID: 932042770

Layer: 1 Color: 6

General Color: BROWN
Mat1: 05
Most Common Material: CLAY

0

Mat2:

Other Materials:

Mat3:

Other Materials: Formation Top Depth:

Formation End Depth: 45
Formation End Depth UOM: ft

Overburden and Bedrock

Materials Interval

Formation ID: 932042774

Layer: 5

Color:

General Color:

Mat1: 08

Most Common Material: FINE SAND

Mat2:

Other Materials:

Mat3:

Other Materials:

Formation Top Depth: 185
Formation End Depth: 206
Formation End Depth UOM: ft

Overburden and Bedrock

Materials Interval

Formation ID: 932042772

Layer: 3

Color:

General Color:

Mat1: 09

Most Common Material: MEDIUM SAND

Mat2:

Other Materials:

Mat3:

Other Materials:

Formation Top Depth: 159
Formation End Depth: 175
Formation End Depth UOM: ft

Method of Construction & Well

<u>Use</u>

Method Construction ID:

Method Construction Code:

Method Construction: Cable Tool

Other Method Construction:

Pipe Information

Pipe ID: 10867114

Casing No: Comment:

Construction Record - Casing

Alt Name:

Casing ID: 930526127

Layer: 1
Material: 1
Open Hole or Material: STEEL

Depth From:

Depth To: 201
Casing Diameter: 5
Casing Diameter UOM: inch
Casing Depth UOM: ft

Construction Record - Screen

Screen ID: 933359416 **Layer:** 1

 Slot:
 008

 Screen Top Depth:
 201

 Screen End Depth:
 205

 Screen Material:
 205

Screen Depth UOM:ftScreen Diameter UOM:inchScreen Diameter:5

Results of Well Yield Testing

Pump Test ID: 994903711

Pump Set At:

Static Level:8Final Level After Pumping:204Recommended Pump Depth:204Pumping Rate:1

Flowing Rate: Recommended Pump Rate: 1 Levels UOM: ft Rate UOM: **GPM** Water State After Test Code: **CLEAR** Water State After Test: Pumping Test Method: 2 **Pumping Duration HR:** 5 **Pumping Duration MIN:** 20

Draw Down & Recovery

Flowing:

 Pump Test Detail ID:
 934531431

 Test Type:
 Draw Down

 Test Duration:
 30

 Test Level:
 32

Test Level: 32
Test Level UOM: ft

Draw Down & Recovery

Pump Test Detail ID:935050487Test Type:Draw DownTest Duration:60

Test Level: 48
Test Level UOM: ft

Draw Down & Recovery

Pump Test Detail ID:934256903Test Type:Draw DownTest Duration:15

Test Level: 21
Test Level UOM: ft

Draw Down & Recovery

Pump Test Detail ID:934785572Test Type:Draw Down

 Test Duration:
 45

 Test Level:
 40

 Test Level UOM:
 ft

Water Details

102

 Water ID:
 933791755

 Layer:
 1

 Kind Code:
 2

 Kind:
 SALTY

 Water Found Depth:
 185

 Water Found Depth UOM:
 ft

1 of 1

BOLTON ON
Well ID: 7235624 Data Entry Status:

ESE/250.2

Construction Date:

Primary Water Use:
Not Used

Date Received:
1/16/2015
See Water Use:
See Water Use:
Ves

Sec. Water Use:Selected Flag:YesFinal Well Status:Abandoned-OtherAbandonment Rec:YesWater Type:Contractor:7219Casing Material:Form Version:7

Casing Material: Form Version:
Audit No: Z200904 Owner:

Tag:A161446Street Name:12262 ALBION VAUGHAN RD.Construction Method:County:PEEL

Elevation (m):

Elevation (e):

Elevation Reliability:

Depth to Bedrock:

CALEDON TOWN (ALBION)

Site Info:

Lot:

002

231.8 / -3.11

lot 2 con 7

WWIS

Order No: 20200206257

 Depth to Bedrock:
 Lot:
 002

 Well Depth:
 Concession:
 07

 Overburden/Bedrock:
 Concession Name:
 CON.

Overburden/Bedrock: Concession. CON
Pump Rate: Easting NAD83:
Static Water Level: Northing NAD83:

Flowing (Y/N): Zone:

Flow Rate: UTM Reliability: Clear/Cloudy:

Bore Hole Information

Bore Hole ID: 1005284486 **Elevation:** 231.638641

 DP2BR:
 Elevrc:

 Spatial Status:
 Zone:
 17

 Code OB:
 East83:
 604478

 Code OB Desc:
 North83:
 4856624

 Open Hole:
 Org CS:
 UTM83

 Cluster Kind:
 UTMRC:
 4

 Date Completed:
 11/3/2014
 UTMRC Desc:
 margin of error : 30 m - 100 m

Remarks: Location Method: wwr

Elevrc Desc:

Location Source Date:

Improvement Location Source: Improvement Location Method: Source Revision Comment:

Supplier Comment:

Annular Space/Abandonment

Sealing Record

Plug ID: 1005512691

 Layer:
 2

 Plug From:
 20

 Plug To:
 190

 Plug Depth UOM:
 ft

Annular Space/Abandonment

Sealing Record

Plug ID: 1005512693

 Layer:
 4

 Plug From:
 210

 Plug To:
 220

 Plug Depth UOM:
 ft

Annular Space/Abandonment

Sealing Record

Plug ID: 1005512690

 Layer:
 1

 Plug From:
 0

 Plug To:
 20

 Plug Depth UOM:
 ft

Annular Space/Abandonment

Sealing Record

Plug ID: 1005512692

 Layer:
 3

 Plug From:
 190

 Plug To:
 210

 Plug Depth UOM:
 ft

Pipe Information

Pipe ID: 1005512681

Casing No: 0

Comment: Alt Name:

Construction Record - Casing

Casing ID: 1005512686

 Layer:
 1

 Material:
 1

 Open Hole or Material:
 STEEL

 Depth From:
 0

 Depth To:
 220

 Casing Diameter:
 5

 Casing Diameter UOM:
 inch

Casing Depth UOM:

Construction Record - Screen

Screen ID: 1005512687

ft

Layer: Slot:

Screen Top Depth:
Screen End Depth:
Screen Material:
Screen Depth UOM:
Screen Diameter UOM:
inch

Screen Diameter:

Results of Well Yield Testing

Pump Test ID: 1005512682

Pump Set At:

Static Level: 100

Final Level After Pumping: Recommended Pump Depth:

Pumping Rate: Flowing Rate:

Recommended Pump Rate:

Levels UOM: ft
Rate UOM: GPM
Water State After Test Code: 0
Water State After Test:
Pumping Test Method: 0

Pumping Duration HR: Pumping Duration MIN:

Flowing: N

Hole Diameter

Hole ID: 1005512684

Diameter: Depth From: Depth To:

Hole Depth UOM: ft
Hole Diameter UOM: inch

103 1 of 22 WNW/34.1 244.5 / 9.58 THE ENTERPRISE 12612 Hwy 50 S

Bolton ON L7E 5T1

Bolton ON L7E 1T6

Order No: 20200206257

Established: 1884
Plant Size (ft²): 0
Employment: 10

--Details--

Description: Newspaper Publishers

SIC/NAICS Code: 511110

103 2 of 22 WNW/34.1 244.5 / 9.58 Caledon Italian Bakery 12612 Hwy 50 Unit 33 SCT

Established: 1989 Plant Size (ft²): 1400

Map Key	Number of Records	Direction/ Distance (m)	Elev/Diff (m)	Site	DB
Employmen	it:	4			
103	3 of 22	WNW/34.1	244.5 / 9.58	The Caledon Enterprise 12612 Hwy 50 S Bolton ON L7E 5T1	SCT
Established Plant Size (f Employmen	ft²):	1884 10			
103	4 of 22	WNW/34.1	244.5 / 9.58	Flexopedic Mattress Inc 12612 Highway 50 Unit 30 Bolton ON L7E 1T6	SCT
Established Plant Size (f Employmen	ft²):	1995 5400 2			
Details Description SIC/NAICS (Mattress Manufacti 337910	uring		
103	5 of 22	WNW/34.1	244.5 / 9.58	Caledon Italian Bakery 12612 Highway 50 Unit 33 Bolton ON L7E 1T6	SCT
Established Plant Size (f Employmen	ft²):	1989 1400 4			
Details Description SIC/NAICS (Cookie and Cracke 311821	er Manufacturing		
Description: SIC/NAICS Code:		Commercial Bakeri 311814	es and Frozen Bak	sery Product Manufacturing	
103	6 of 22	WNW/34.1	244.5 / 9.58	Metroland Printing, Publishing & Distribution Ltd The Caledon Enterprise 12612 Hwy 50 S Bolton ON L7E 5T1	SCT
Established Plant Size (f Employmen	ft²):	1888 1500 10			
Details Description: SIC/NAICS Code:		Newspaper Publish 511110	ners		
103	7 of 22	WNW/34.1	244.5 / 9.58	Caledon Italian Bakery Ltd. 12612 Highway 50 Unit 33 Bolton ON L7E 1T6	SCT

Map Key	Number of Records	Direction/ Distance (m)	Elev/Diff (m)	Site	DB
Established: Plant Size (ft ² Employment:		1989 1400 4			
Details Description: SIC/NAICS Co	ode:	Commercial Bakeri 311814	es and Frozen Bak	ery Product Manufacturing	
Description: SIC/NAICS Co	ode:	Cookie and Cracke 311821	r Manufacturing		
103	8 of 22	WNW/34.1	244.5 / 9.58	The Caledon Enterprise 12612 Hwy 50 Bolton ON L7E 1T6	SCT
Established: Plant Size (ft ² Employment:		01-JUN-88 1500			
Details Description: SIC/NAICS Co	ode:	Newspaper Publish 511110	ers		
103	9 of 22	WNW/34.1	244.5 / 9.58	Flexopedic Mattress Inc. 12612 Hwy 50 Unit 30 Bolton ON L7E 1T6	SCT
Established: Plant Size (ft ² Employment:		01-JUL-95 5400			
Details Description: SIC/NAICS Co	ode:	Mattress Manufactu 337910	uring		
Description: SIC/NAICS Co	ode:	Mattress Manufactu 337910	uring		
103	10 of 22	WNW/34.1	244.5 / 9.58	The Caledon Enterprise 12612 Highway 50 Bolton ON L7E 1T6	SCT
Established: Plant Size (ft ² Employment:		1888 1500 10			
Details Description: SIC/NAICS Co	ode:	Newspaper Publish 511110	ers		
103	11 of 22	WNW/34.1	244.5 / 9.58	Buonissimo Italian Bakery 12612 Hwy 50 Unit 33 Bolton ON L7E 1T6	SCT
Established:		01-MAR-07			

Number of Direction/ Elev/Diff Site DB Map Key Records Distance (m) (m) 1400 Plant Size (ft2): Employment: --Details--Description: Caterers SIC/NAICS Code: 722320 Limited-Service Eating Places Description: SIC/NAICS Code: 722210 Retail Bakeries Description: 311811 SIC/NAICS Code: 103 12 of 22 WNW/34.1 244.5 / 9.58 North Hill Animal Hospital Professional GEN Corporatio 12612 Hwy 50 unit 11 **Bolton ON** ON8051832 Generator No: PO Box No: Status: Country: Approval Years: 2009 Choice of Contact: Contam. Facility: Co Admin: MHSW Facility: Phone No Admin: 541940 SIC Code: SIC Description: Veterinary Services Detail(s) Waste Class: 261 Waste Class Desc: PHARMACEUTICALS Waste Class: 312 Waste Class Desc: PATHOLOGICAL WASTES 103 13 of 22 WNW/34.1 244.5 / 9.58 North Hill Animal Hospital Professional **GEN** Corporatio 12612 Hwy 50 unit 11 **Bolton ON** ON8051832 Generator No: PO Box No: Status: Country: Choice of Contact: Approval Years: 2010 Contam. Facility: Co Admin: Phone No Admin: MHSW Facility: 541940 SIC Code: SIC Description: Veterinary Services Detail(s) Waste Class: Waste Class Desc: **PHARMACEUTICALS**

Waste Class: 312

Waste Class Desc: PATHOLOGICAL WASTES

103 14 of 22 WNW/34.1 244.5 / 9.58

North Hill Animal Hospital Professional

GEN

Order No: 20200206257

Corporatio

12612 Hwy 50 unit 11

Bolton ON

Number of Direction/ Elev/Diff Site DB Map Key Records Distance (m) (m)

PO Box No:

Choice of Contact:

Phone No Admin:

Country:

Co Admin:

ON8051832 Generator No:

Status:

2011 Approval Years:

Contam. Facility:

MHSW Facility:

541940 SIC Code:

SIC Description: Veterinary Services

Detail(s)

Waste Class: 312

PATHOLOGICAL WASTES Waste Class Desc:

Waste Class: 261

Waste Class Desc: **PHARMACEUTICALS**

103 15 of 22 WNW/34.1 244.5 / 9.58 North Hill Animal Hospital Professional **GEN**

Corporatio

12612 Hwy 50 unit 11

Bolton ON PO Box No:

Choice of Contact:

Phone No Admin:

GEN

Order No: 20200206257

Country:

Co Admin:

Country:

Co Admin:

Choice of Contact:

Phone No Admin:

Generator No: ON8051832

Status:

2012 Approval Years:

Contam. Facility:

MHSW Facility:

SIC Code: 541940

SIC Description: Veterinary Services

Detail(s)

Waste Class: 312

Waste Class Desc: PATHOLOGICAL WASTES

Waste Class: 261

PHARMACEUTICALS Waste Class Desc:

16 of 22 WNW/34.1 103 244.5 / 9.58 North Hill Animal Hospital Professional

Corporatio

12612 Hwy 50 unit 11 **Bolton ON**

ON8051832 PO Box No: Generator No:

Status: Approval Years: 2013

Contam. Facility:

MHSW Facility:

541940 SIC Code:

SIC Description: **VETERINARY SERVICES**

Detail(s)

Waste Class: 212

Waste Class Desc: ALIPHATIC SOLVENTS

Waste Class: 261

Waste Class Desc: **PHARMACEUTICALS**

Waste Class:

Waste Class Desc: PATHOLOGICAL WASTES

Map Key	Number Records		Direction/ Distance (m)	Elev/Diff (m)	Site		D
103	17 of 22		WNW/34.1	244.5 / 9.58	Hydro One Brampton 12612 Highway 50 Bo Caledon ON NA		SPL
Ref No: Site No: Incident Dt:		1576-A5J 3771-A5V 12/25/201	'Q4X		Discharger Report: Material Group: Health/Env Conseq:		
Year: Incident Caus Incident Even	nt:	4.0			Client Type: Sector Type: Agency Involved:	Electric Power Generation	
Contaminant (Contaminant) Contaminant (Name: Limit 1:	13 MINERAL	OIL		Nearest Watercourse: Site Address: Site District Office:	12612 Highway 50 Bolton	
Contam Limit Contaminant (Environment)	UN No 1:				Site Postal Code: Site Region: Site Municipality:	NA Caledon	
Nature of Imp Receiving Me Receiving Env	edium:				Site Lot: Site Conc: Northing:	NA	
MOE Respons		Yes			Easting:	NA	
Ot MOE Arvi o	on Scn:	1/5/2016			Site Geo Ref Accu:	NA	
MOE Reported		12/25/201			Site Map Datum:	NA	
Ot Document ncident Reas		1/27/2016 Equipmen			SAC Action Class: Source Type:	Land Spills	
ncident Reas Site Name:	on.		Padmount Transfor	mer	Source Type.		
Site County/D	District:						
Site Geo Ref I			NA				
ncident Sumi Contaminant	•		1100 L	or non-PCB mine	ral oil to transformer vault; cl	eaning	
103	18 of 22		WNW/34.1	244.5 / 9.58	North Hill Animal Hos Corporatio 12612 Hwy 50 unit 11 Bolton ON L7E1T6	pital Professional	GEI
		ON80518		244.5 / 9.58	Corporatio 12612 Hwy 50 unit 11	pital Professional	GE
Generator No.		ON80518		244.5 / 9.58	Corporatio 12612 Hwy 50 unit 11 Bolton ON L7E1T6	pital Professional Canada	GE
Generator No. Status: Approval Yeal	o: ors:	2016		244.5 / 9.58	Corporatio 12612 Hwy 50 unit 11 Bolton ON L7E1T6 PO Box No: Country: Choice of Contact:	Canada CO_ADMIN	GE
Generator No. Status: Approval Yea Contam. Facil	o: ors: lity:	2016 No		244.5 / 9.58	Corporatio 12612 Hwy 50 unit 11 Bolton ON L7E1T6 PO Box No: Country: Choice of Contact: Co Admin:	Canada CO_ADMIN Ruth Hendershot	GE
Generator No. Status: Approval Yea Contam. Facility MHSW Facility	o: ors: lity:	2016		244.5 / 9.58	Corporatio 12612 Hwy 50 unit 11 Bolton ON L7E1T6 PO Box No: Country: Choice of Contact:	Canada CO_ADMIN	GE
Generator No. Status: Approval Yea Contam. Facility MHSW Facility SIC Code:	nrs: llity: ty:	2016 No No 541940			Corporatio 12612 Hwy 50 unit 11 Bolton ON L7E1T6 PO Box No: Country: Choice of Contact: Co Admin:	Canada CO_ADMIN Ruth Hendershot	GEI
Generator No. Status: Approval Yea Contam. Facil MHSW Facility SIC Code: SIC Descriptio	nrs: llity: ty:	2016 No No 541940	32		Corporatio 12612 Hwy 50 unit 11 Bolton ON L7E1T6 PO Box No: Country: Choice of Contact: Co Admin:	Canada CO_ADMIN Ruth Hendershot	GEI
103 Generator No. Status: Approval Year Contam. Facility SIC Code: SIC Description Detail(s) Waste Class:	o: ors: dity: ty: on:	2016 No No 541940	32	VICES	Corporatio 12612 Hwy 50 unit 11 Bolton ON L7E1T6 PO Box No: Country: Choice of Contact: Co Admin:	Canada CO_ADMIN Ruth Hendershot	GEI
Generator No. Status: Approval Yea. Contam. Facility SIC Code: SIC Description Detail(s)	o: onrs: ollity: ty: on: Desc:	2016 No No 541940	32 VETERINARY SER 212	VICES	Corporatio 12612 Hwy 50 unit 11 Bolton ON L7E1T6 PO Box No: Country: Choice of Contact: Co Admin:	Canada CO_ADMIN Ruth Hendershot	GEI
Generator No. Status: Approval Year Contam. Facility SIC Code: SIC Description Detail(s) Waste Class: Waste Class: Waste Class: Waste Class:	nrs: illity: ity: on: Desc:	2016 No No 541940	32 VETERINARY SER 212 ALIPHATIC SOLVE 312	:VICES :NTS WASTES	Corporatio 12612 Hwy 50 unit 11 Bolton ON L7E1T6 PO Box No: Country: Choice of Contact: Co Admin:	Canada CO_ADMIN Ruth Hendershot	GE
Generator No. Status: Approval Yea. Contam. Facility SIC Code: SIC Description Detail(s) Waste Class: Waste Class:	nrs: illity: ity: on: Desc:	2016 No No 541940	VETERINARY SER 212 ALIPHATIC SOLVE 312 PATHOLOGICAL W 261	:VICES :NTS WASTES	Corporatio 12612 Hwy 50 unit 11 Bolton ON L7E1T6 PO Box No: Country: Choice of Contact: Co Admin:	Canada CO_ADMIN Ruth Hendershot 905-689-8005 Ext.	GEI
Generator No. Status: Approval Year Contam. Facility SIC Code: SIC Description Detail(s) Waste Class: Waste Class I Waste Class I Waste Class I Waste Class I	nrs: llity: ty: on: Desc: Desc: 19 of 22	2016 No No 541940	VETERINARY SER 212 ALIPHATIC SOLVE 312 PATHOLOGICAL W 261 PHARMACEUTICA WNW/34.1	:VICES :NTS VASTES LS	Corporatio 12612 Hwy 50 unit 11 Bolton ON L7E1T6 PO Box No: Country: Choice of Contact: Co Admin: Phone No Admin: North Hill Animal Hos Corporatio 12612 Hwy 50 unit 11 Bolton ON L7E1T6	Canada CO_ADMIN Ruth Hendershot 905-689-8005 Ext.	
Generator No. Status: Approval Year Contam. Facility SIC Code: SIC Description Paste Class: Waste Class: Waste Class: Waste Class: Waste Class: Waste Class: Maste Class: Maste Class: Maste Class: Maste Class: Generator No. Status:	nrs: ility: ily: ion: Desc: Desc: 19 of 22	2016 No No 541940	VETERINARY SER 212 ALIPHATIC SOLVE 312 PATHOLOGICAL W 261 PHARMACEUTICA WNW/34.1	:VICES :NTS VASTES LS	Corporatio 12612 Hwy 50 unit 11 Bolton ON L7E1T6 PO Box No: Country: Choice of Contact: Co Admin: Phone No Admin: North Hill Animal Hos Corporatio 12612 Hwy 50 unit 11	Canada CO_ADMIN Ruth Hendershot 905-689-8005 Ext.	
Generator No. Status: Approval Year Contam. Facility SIC Code: SIC Description Detail(s) Waste Class: Waste Class: Waste Class: Waste Class: Waste Class: Waste Class:	nrs: ility: ily: ion: Desc: Desc: 19 of 22	2016 No No 541940	VETERINARY SER 212 ALIPHATIC SOLVE 312 PATHOLOGICAL W 261 PHARMACEUTICA WNW/34.1	:VICES :NTS VASTES LS	Corporatio 12612 Hwy 50 unit 11 Bolton ON L7E1T6 PO Box No: Country: Choice of Contact: Co Admin: Phone No Admin: North Hill Animal Hos Corporatio 12612 Hwy 50 unit 11 Bolton ON L7E1T6 PO Box No:	Canada CO_ADMIN Ruth Hendershot 905-689-8005 Ext.	

Order No: 20200206257

Number of Direction/ Elev/Diff Site DB Map Key

Records Distance (m) (m)

MHSW Facility: No 905-689-8005 Ext. Phone No Admin:

541940 **VETERINARY SERVICES** SIC Description:

Detail(s)

SIC Code:

Waste Class: 261

PHARMACEUTICALS Waste Class Desc:

Waste Class:

PATHOLOGICAL WASTES Waste Class Desc:

Waste Class: 212

Waste Class Desc: ALIPHATIC SOLVENTS

103 20 of 22 WNW/34.1 244.5 / 9.58 North Hill Animal Hospital Professional **GEN**

Corporatio 12612 Hwy 50 unit 11 **Bolton ON L7E1T6**

Canada

CO ADMIN

Ruth Hendershot

905-689-8005 Ext.

GEN

Order No: 20200206257

PO Box No:

Co Admin:

Choice of Contact:

Phone No Admin:

Country:

Generator No: ON8051832

Status:

2014 Approval Years: No Contam. Facility: MHSW Facility: No SIC Code: 541940

SIC Description: **VETERINARY SERVICES**

Detail(s)

Waste Class: 312

Waste Class Desc: PATHOLOGICAL WASTES

Waste Class: 261

Waste Class Desc: **PHARMACEUTICALS**

Waste Class:

Waste Class Desc: ALIPHATIC SOLVENTS

103 21 of 22 WNW/34.1 244.5 / 9.58 North Hill Animal Hospital Professional

Corporatio 12612 Hwy 50 unit 11

Bolton ON L7E1T6

ON8051832 Generator No: PO Box No: Country: Registered Canada Status:

Approval Years: As of Dec 2018 Choice of Contact: Contam. Facility: Co Admin: MHSW Facility: Phone No Admin: SIC Code:

SIC Description:

Detail(s)

Waste Class: 212 L

Waste Class Desc: Aliphatic solvents and residues

261 A Waste Class:

Waste Class Desc: Pharmaceuticals

Waste Class: 261 B

Waste Class Desc: Pharmaceuticals

Map Key Number of Direction/ Elev/Diff Site DB Records Distance (m) (m) Waste Class: 312 P Waste Class Desc: Pathological wastes 103 22 of 22 WNW/34.1 244.5 / 9.58 North Hill Animal Hospital Professional GEN Corporatio 12612 Hwy 50 unit 11 **Bolton ON L7E1T6** ON8051832 Generator No: PO Box No: Status: Registered Country: Canada Approval Years: As of Oct 2019 Choice of Contact: Contam. Facility: Co Admin: MHSW Facility: Phone No Admin: SIC Code: SIC Description: Detail(s) 261 A Waste Class: Waste Class Desc: Pharmaceuticals 312 P Waste Class: Waste Class Desc: Pathological wastes Waste Class: 261 B Waste Class Desc: Pharmaceuticals Waste Class: Waste Class Desc: Aliphatic solvents and residues 104 Technical Mold Services Inc. 1 of 10 WNW/198.3 241.8 / 6.89 SCT 5 Loring Dr **Bolton ON L7E 1Y1** 01-JAN-01 Established: Plant Size (ft2): Employment: --Details--Description: Industrial Mould Manufacturing SIC/NAICS Code: 333511 104 2 of 10 WNW/198.3 241.8 / 6.89 **Technical Mold Services Incorporated GEN** 5 Loring Drive **Bolton ON L7E 1Y1** Generator No: ON7002486 PO Box No: Status: Country: Approval Years: 05,07,08 Choice of Contact: Contam. Facility: Co Admin: MHSW Facility: Phone No Admin: SIC Code: 332710 SIC Description: Machine Shops

Order No: 20200206257

Detail(s)

Waste Class: 251

Waste Class Desc: OIL SKIMMINGS & SLUDGES

Мар Кеу	Numbe Record		Direction/ Distance (m)	Elev/Diff (m)	Site	DB
Waste Class: Waste Class Desc:			253 EMULSIFIED OILS			
104	3 of 10		WNW/198.3	241.8 / 6.89	Technical Mold Services Incorporated 5 Loring Drive Bolton ON L7E 1Y1	GEN
Generator No:		ON7002	486		PO Box No:	
Status: Approval Ye Contam. Fa		2009			Country: Choice of Contact: Co Admin:	
MHSW Facil					Phone No Admin:	
SIC Code: SIC Descrip	tion:	332710	Machine Shops			
<u>Detail(s)</u>						
Waste Class Waste Class			251 OIL SKIMMINGS &	SLUDGES		
Waste Class Waste Class			253 EMULSIFIED OILS			
<u>104</u>	4 of 10		WNW/198.3	241.8 / 6.89	Technical Mold Services Incorporated 5 Loring Drive Bolton ON LTE 1Y1	GEN
Generator N	lo:	ON7002	486		PO Box No:	
Status: Approval Ye	ears:	2010			Country: Choice of Contact:	
Contam. Facility					Co Admin: Phone No Admin:	
SIC Code: SIC Descrip		332710	Machine Shops			
<u>Detail(s)</u>						
Waste Class Waste Class			253 EMULSIFIED OILS			
Waste Class: Waste Class Desc:			251 OIL SKIMMINGS &	SLUDGES		
104	5 of 10		WNW/198.3	241.8 / 6.89	Technical Mold Services Incorporated 5 Loring Drive Bolton ON L7E 1Y1	GEN
Generator No:		ON7002	486		PO Box No:	
Status: Approval Years:		2011			Country: Choice of Contact:	
Contam. Fa	cility: litv:				Co Admin: Phone No Admin:	
SIC Code: SIC Descrip		332710	Machine Shops			
<u>Detail(s)</u>						
Waste Class Waste Class			253 EMULSIFIED OILS			
Waste Class	s:		251			

Number of Elev/Diff Site DB Map Key Direction/ Records Distance (m) (m) OIL SKIMMINGS & SLUDGES Waste Class Desc: 104 6 of 10 WNW/198.3 241.8 / 6.89 **Technical Mold Services Incorporated GEN** 5 Loring Drive **Bolton ON L7E 1Y1** Generator No: ON7002486 PO Box No: Status: Country: Approval Years: 2012 Choice of Contact: Contam. Facility: Co Admin: MHSW Facility: Phone No Admin: SIC Code: 332710 SIC Description: Machine Shops Detail(s) Waste Class: 251 **OIL SKIMMINGS & SLUDGES** Waste Class Desc: Waste Class: 253 Waste Class Desc: **EMULSIFIED OILS** 104 7 of 10 WNW/198.3 241.8 / 6.89 **Technical Mold Services Incorporated GEN** 5 Loring Drive **Bolton ON** ON7002486 PO Box No: Generator No: Status: Country: Approval Years: 2013 Choice of Contact: Contam. Facility: Co Admin: MHSW Facility: Phone No Admin: 332710 SIC Code: SIC Description: MACHINE SHOPS Detail(s) Waste Class: **OIL SKIMMINGS & SLUDGES** Waste Class Desc: Waste Class: 253 **EMULSIFIED OILS** Waste Class Desc: 104 8 of 10 WNW/198.3 241.8 / 6.89 **Technical Mold Services Incorporated GEN** 5 Loring Drive **Bolton ON L7E 1Y1** ON7002486 Generator No: PO Box No: Status: Country: Canada Choice of Contact: CO ADMIN Approval Years: 2015 Brenda Babyn No Co Admin: Contam. Facility: MHSW Facility: Phone No Admin: 905-857-6700 Ext. No SIC Code: 332710 MACHINE SHOPS SIC Description:

Order No: 20200206257

Detail(s)

Waste Class: 253

Waste Class Desc: EMULSIFIED OILS

Waste Class: 251

Waste Class Desc: OIL SKIMMINGS & SLUDGES

Number of Direction/ Elev/Diff Site DB Map Key Records Distance (m) (m) WNW/198.3 241.8 / 6.89 **Technical Mold Services Incorporated** 104 9 of 10 GEN 5 Loring Drive **Bolton ON L7E 1Y1** ON7002486 Generator No: PO Box No: Status: Country: Canada CO_OFFICIAL 2014 Choice of Contact: Approval Years: Contam. Facility: No Co Admin: Brenda Babyn 905-857-6700 Ext. MHSW Facility: No Phone No Admin: SIC Code: 332710 MACHINE SHOPS SIC Description: Detail(s) Waste Class: 251 OIL SKIMMINGS & SLUDGES Waste Class Desc: Waste Class: **EMULSIFIED OILS** Waste Class Desc: **Technical Mold Services Incorporated** 10 of 10 WNW/198.3 241.8 / 6.89 104 GEN 5 Loring Drive Bolton ON L7E 1Y1 ON7002486 Generator No: PO Box No: Canada Status: Country: Approval Years: 2016 Choice of Contact: CO ADMIN Contam. Facility: No Co Admin: Brenda Babyn 905-857-6700 Ext. MHSW Facility: No Phone No Admin: SIC Code: 332710 MACHINE SHOPS SIC Description: Detail(s) Waste Class: 251 Waste Class Desc: **OIL SKIMMINGS & SLUDGES** Waste Class: Waste Class Desc: **EMULSIFIED OILS** 105 1 of 1 ESE/223.5 230.9 / -4.05 lot 2 con 7 **WWIS BOLTON ON** Well ID: 7235626 Data Entry Status: Construction Date: Data Src: 1/16/2015 Primary Water Use: Not Used Date Received:

Sec. Water Use:

Final Well Status: Abandoned-Other

Water Type:

Casing Material: Audit No:

Z200905 A161470 Tag:

Construction Method: Elevation (m): Elevation Reliability: Depth to Bedrock: Well Depth:

Overburden/Bedrock: Pump Rate: Static Water Level: Flowing (Y/N):

Selected Flag: Yes Abandonment Rec: Yes 7219 Contractor: Form Version:

Owner:

Street Name: 12302 ALBION VAUGHAN RD.

Order No: 20200206257

County:

Municipality: CALEDON TOWN (ALBION)

Site Info:

002 Lot: 07 Concession: Concession Name: CON

Easting NAD83: Northing NAD83:

Zone:

Flow Rate:

Clear/Cloudy:

UTM Reliability:

Zone:

East83:

North83:

Org CS:

UTMRC:

UTMRC Desc:

Location Method:

17

604500

4856565 UTM83

margin of error: 30 m - 100 m

Order No: 20200206257

Bore Hole Information

 Bore Hole ID:
 1005284492
 Elevation:
 231.149078

 DP2BR:
 Elevrc:

DP2BR:
Spatial Status:
Code OB:
Code OB Desc:
Open Hole:
Cluster Kind:

Date Completed: 11/3/2014
Remarks:

Elevre Desc:

Location Source Date:

Improvement Location Source: Improvement Location Method: Source Revision Comment: Supplier Comment:

Annular Space/Abandonment

Sealing Record

Plug ID: 1005512764

 Layer:
 1

 Plug From:
 5

 Plug To:
 8

 Plug Depth UOM:
 ft

Pipe Information

Pipe ID: 1005512756

Casing No: 0

Comment: Alt Name:

Construction Record - Casing

Casing ID: 1005512760

Layer: 1
Material: 1
Open Hole or Material: STEEL

Depth From:

Depth To:

Casing Diameter: 5
Casing Diameter UOM: inch
Casing Depth UOM: ft

Construction Record - Screen

Screen ID: 1005512761

Layer: Slot:

Screen Top Depth: Screen End Depth: Screen Material:

Screen Depth UOM: ft Screen Diameter UOM: inch

Screen Diameter:

Number of Direction/ Elev/Diff Site DB Map Key Records Distance (m) (m)

Hole Diameter

1005512758 Hole ID:

Abandoned-Other

Diameter: Depth From: Depth To:

Hole Depth UOM: ft inch Hole Diameter UOM:

106 1 of 1 ESE/213.6 230.9 / -4.05 lot 2 con 7 **WWIS BOLTON ON**

Well ID: 7177345

Construction Date: Other

Primary Water Use:

Sec. Water Use:

Final Well Status: Water Type:

Casing Material:

Audit No: Z144124

Tag:

Construction Method: Elevation (m): Elevation Reliability:

Depth to Bedrock: Well Depth:

Overburden/Bedrock:

Pump Rate: Static Water Level: Flowing (Y/N): Flow Rate: Clear/Cloudy:

Data Entry Status:

Data Src:

3/2/2012 Date Received: Selected Flag: Yes Abandonment Rec: Yes Contractor: 4011

Form Version: Owner:

12246 ALBION/ VAUGHAN ROAD Street Name:

County:

CALEDON TOWN (ALBION) Municipality:

Site Info:

002 Lot: Concession: 07 Concession Name: CON

Easting NAD83: Northing NAD83: Zone: UTM Reliability:

Bore Hole Information

1003697125 Bore Hole ID:

DP2BR: Spatial Status: Code OB: Code OB Desc: Open Hole: Cluster Kind:

12/28/2011 Date Completed:

Remarks: Elevrc Desc:

Location Source Date:

Improvement Location Source: Improvement Location Method: Source Revision Comment: Supplier Comment:

Overburden and Bedrock

Materials Interval

Formation ID: 1004161462

Layer: Color:

General Color:

Mat1:

Most Common Material:

Mat2:

Other Materials:

Mat3:

231.143539 Elevation:

Elevrc:

Zone: 17 604496 East83: North83: 4856555 UTM83 Org CS: **UTMRC**:

margin of error: 30 m - 100 m UTMRC Desc:

Order No: 20200206257

Location Method:

Site DB Map Key Number of Direction/ Elev/Diff Records Distance (m) (m)

Other Materials:

Formation Top Depth: 0 Formation End Depth: Formation End Depth UOM: m

Annular Space/Abandonment

Sealing Record

Plug ID: 1004161472

Layer: Plug From: 54.86 59.4 Plug To: Plug Depth UOM: m

Annular Space/Abandonment

Sealing Record

Plug ID: 1004161471

Layer: 3 1.8 Plug From: 54.86 Plug To: Plug Depth UOM: m

Annular Space/Abandonment

Sealing Record

Plug ID: 1004161470

Layer: 0.3 Plug From: Plug To: 1.8 Plug Depth UOM: m

Annular Space/Abandonment

Sealing Record

1004161469 Plug ID:

1 Layer: Plug From: 0 Plug To: 0.3 Plug Depth UOM: m

Pipe Information

Pipe ID: 1004161460

Casing No:

Comment: Alt Name:

Construction Record - Casing

Casing ID: 1004161465

Layer: 1 Material: STEEL

Open Hole or Material:

Depth From:

Depth To:

12 Casing Diameter: Casing Diameter UOM: cm Casing Depth UOM: m

Construction Record - Screen

Screen ID: 1004161466

Layer: Slot:

Screen Top Depth: Screen End Depth: Screen Material:

Screen Depth UOM: m Screen Diameter UOM: cm

Screen Diameter:

Results of Well Yield Testing

Pump Test ID: 1004161461

Pump Set At:

Static Level: 33 Final Level After Pumping:

Recommended Pump Depth: Pumping Rate: Flowing Rate:

Recommended Pump Rate:

Levels UOM: m
Rate UOM: LPM
Water State After Test Code: 0
Water State After Test:
Pumping Test Method: 0

Pumping Duration HR: Pumping Duration MIN:

Flowing: N

Hole Diameter

Hole ID: 1004161463

Diameter: Depth From: Depth To:

Hole Depth UOM: m
Hole Diameter UOM: cm

107 1 of 6 NW/50.1 243.9 / 8.95 CANADIAN TIRE CORP LTD **

59 MCEWEN DR BOLTON ON **FSTH**

Order No: 20200206257

License Issue Date:9/30/2005Tank Status:LicensedTank Status As Of:August 2007Operation Type:Retail Fuel Outlet

Facility Type: Gasoline Station - Self Serve

--Details--

Status: Active Year of Installation: 2005

Corrosion Protection:

Capacity: 50000

Tank Fuel Type: Liquid Fuel Double Wall UST - Gasoline

Status:ActiveYear of Installation:2005

Corrosion Protection:

Capacity: 50000

Tank Fuel Type: Liquid Fuel Double Wall UST - Gasoline

Number of Direction/ Elev/Diff Site DB Map Key Records Distance (m) (m)

Status: Active Year of Installation: 2005

Corrosion Protection:

Capacity: 50000

Liquid Fuel Double Wall UST - Gasoline Tank Fuel Type:

Active Status: Year of Installation: 2005

Corrosion Protection:

35000 Capacity:

Tank Fuel Type: Liquid Fuel Double Wall UST - Diesel

NW/50.1 CANADIAN TIRE CORP LTD C/O Canadian Tire 107 2 of 6 243.9 / 8.95

Petroleum 17 Flr 59 MCEWEN DR **BOLTON ON**

FSTH

Order No: 20200206257

License Issue Date: 9/30/2005 3:00:00 PM

Tank Status: Licensed Tank Status As Of: December 2008 Retail Fuel Outlet Operation Type:

Facility Type: Gasoline Station - Self Serve

--Details--

Status: Active Year of Installation: 2005 **Corrosion Protection:**

Capacity: 50000

Tank Fuel Type: Liquid Fuel Double Wall UST - Gasoline

Active Status: Year of Installation: 2005

Corrosion Protection:

50000 Capacity:

Tank Fuel Type: Liquid Fuel Double Wall UST - Gasoline

Status: Active 2005 Year of Installation:

Corrosion Protection:

Capacity: 50000

Liquid Fuel Double Wall UST - Gasoline Tank Fuel Type:

Active Year of Installation: 2005

Corrosion Protection:

35000 Capacity:

3 of 6

Tank Fuel Type: Liquid Fuel Double Wall UST - Diesel

NW/50.1

FST 59 MCEWEN DR **BOLTON ON LTE 2Z7**

243.9 / 8.95

CANADIAN TIRE CORPORATION, LIMITED

Instance No: 35226174

Cont Name:

FS Liquid Fuel Tank Instance Type:

Fuel Type: Gasoline Status: Active 50000 Capacity:

Tank Material: Fiberglass (FRP) **Corrosion Protection:** Fiberglass

107

Map Key	Number of Records	Direction/ Distance (m)	Elev/Diff (m)	Site	DB
Tank Type: Install Year: Parent Facilit Facility Type:		Double Wall UST 2005 FS Gasoline Station FS Liquid Fuel Tank			
<u>107</u>	4 of 6	NW/50.1	243.9 / 8.95	CANADIAN TIRE CORPORATION, LIMITED 59 MCEWEN DR BOLTON ON L7E 2Z7	FST
Instance No:		35226175			
Cont Name:		FS Liquid Fuel Tank			
Instance Type Fuel Type:		Diesel			
Status:		Active			
Capacity:		35000			
Tank Material		Fiberglass (FRP)			
Corrosion Pro	otection:	Fiberglass			
Tank Type: Install Year:		Double Wall UST 2005			
Parent Facilit	v Tvne	FS Gasoline Station	- Self Serve		
Facility Type:		FS Liquid Fuel Tank			
107	5 of 6	NW/50.1	243.9 / 8.95	CANADIAN TIRE CORPORATION, LIMITED 59 MCEWEN DR BOLTON ON L7E 2Z7	FST
Instance No:		35226173			
Cont Name:		00220110			
Instance Type	e:	FS Liquid Fuel Tank			
Fuel Type:		Gasoline			
Status:		Active			
Capacity: Tank Material		50000 Fiberglass (FRP)			
Corrosion Pro		Fiberglass			
Tank Type:		Double Wall UST			
Install Year:		2005			
Parent Facility Facility Type:		FS Gasoline Station FS Liquid Fuel Tank			
107	6 of 6	NW/50.1	243.9 / 8.95	CANADIAN TIRE CORPORATION, LIMITED 59 MCEWEN DR BOLTON ON L7E 2Z7	FST
Instance No:		35226172			
Cont Name: Instance Type		FS Liquid Fuel Tank			
Fuel Type:	. .	Gasoline			
Status:		Active			
Capacity:		50000			
Tank Material		Fiberglass (FRP)			
Corrosion Pro	otection:	Fiberglass Double Wall UST			
Tank Type: Install Year:		2005			
Parent Facility	у Туре:	FS Gasoline Station	- Self Serve		
Facility Type:		FS Liquid Fuel Tank			
108	1 of 1	WNW/13.6	244.9 / 9.95	lot 4 con 6 ON	WWIS

Well ID: 4900317

Construction Date: Primary Water Use: Sec. Water Use:

Final Well Status: Abandoned-Supply

Water Type: Casing Material: Audit No:

Tag: Construction Method:

Elevation (m): Elevation Reliability: Depth to Bedrock: Well Depth:

Overburden/Bedrock: Pump Rate: Static Water Level: Flowing (Y/N): Flow Rate: Clear/Cloudy: Data Entry Status:

Data Src:

Date Received: 8/11/1959 Selected Flag: Yes

Abandonment Rec:

Contractor: 1325 Form Version: 1

Owner: Street Name: County:

County: PEEL
Municipality: CALEDON TOWN (ALBION)

Site Info:

 Lot:
 004

 Concession:
 06

 Concession Name:
 CON

Easting NAD83: Northing NAD83:

Zone:

UTM Reliability:

Bore Hole Information

Bore Hole ID: 10315165

DP2BR: Spatial Status:

Code OB:

Code OB Desc: Overburden

Open Hole:

Cluster Kind:

Date Completed: 7/20/1959

Remarks: Elevrc Desc:

Location Source Date:

Improvement Location Source: Improvement Location Method: Source Revision Comment:

Supplier Comment:

Overburden and Bedrock

Materials Interval

Formation ID: 932029554

 Layer:
 4

 Color:
 3

 General Color:
 BLUE

 Mat1:
 05

 Most Common Material:
 CLAY

Mat2:

Other Materials:

Mat3:

Other Materials:

Formation Top Depth: 80
Formation End Depth: 104
Formation End Depth UOM: ft

Overburden and Bedrock

Materials Interval

Formation ID: 932029553

 Layer:
 3

 Color:
 3

 General Color:
 BLUE

Elevation: 245.014144

Elevrc:

Zone: 17

East83: 603432.6 **North83:** 4857241

Org CS:

UTMRC: 5

UTMRC Desc: margin of error: 100 m - 300 m

Order No: 20200206257

Location Method: p5

 Mat1:
 05

 Most Common Material:
 CLAY

 Mat2:
 09

Other Materials: MEDIUM SAND

Mat3:

Other Materials:

Formation Top Depth: 61
Formation End Depth: 80
Formation End Depth UOM: ft

Overburden and Bedrock

Materials Interval

Formation ID: 932029552

 Layer:
 2

 Color:
 3

 General Color:
 BLUE

 Mat1:
 05

 Most Common Material:
 CLAY

Mat2:

Other Materials:

Mat3:

Other Materials:

Formation Top Depth: 18
Formation End Depth: 61
Formation End Depth UOM: ft

Overburden and Bedrock

Materials Interval

Formation ID: 932029551

 Layer:
 1

 Color:
 6

 General Color:
 BROWN

 Mat1:
 05

 Most Common Material:
 CLAY

Mat2:

Other Materials:

Mat3:

Other Materials:

Formation Top Depth: 0
Formation End Depth: 18
Formation End Depth UOM: ft

Method of Construction & Well

<u>Use</u>

Method Construction ID:
Method Construction Code:
Method Construction:

6
Boring

Other Method Construction:

Pipe Information

Pipe ID: 10863735

Casing No: Comment: Alt Name:

Construction Record - Casing

Casing ID: 930521250

DB Map Key Number of Direction/ Elev/Diff Site Records Distance (m) (m) Layer: Material: CONCRETE Open Hole or Material: Depth From: Depth To: 70 36 Casing Diameter: Casing Diameter UOM: inch Casing Depth UOM: ft Construction Record - Casing 930521251 Casing ID: Layer: 2 Material: Open Hole or Material: **STEEL** Depth From: 104 Depth To: Casing Diameter: 18 Casing Diameter UOM: inch Casing Depth UOM: ft 109 1 of 1 NW/32.3 244.2 / 9.29 lot 4 con 7 **WWIS** ON 4900368 Data Entry Status: Well ID: Construction Date: Data Src: 3/9/1964 Primary Water Use: Domestic Date Received: Sec. Water Use: Selected Flag: Yes 0 Final Well Status: Water Supply Abandonment Rec: Water Type: Contractor: 3108 Casing Material: Form Version: 1 Audit No: Owner: Street Name: Tag: Construction Method: County: **PEEL** CALEDON TOWN (ALBION) Elevation (m): Municipality: Elevation Reliability: Site Info: Depth to Bedrock: Lot: 004 Well Depth: Concession: 07 CON Overburden/Bedrock: Concession Name:

Easting NAD83: Northing NAD83:

UTM Reliability:

Order No: 20200206257

Zone:

Bore Hole Information

Source Revision Comment: Supplier Comment:

Pump Rate:

Flow Rate:

Clear/Cloudy:

Static Water Level: Flowing (Y/N):

 Bore Hole ID:
 10315216
 Elevation:
 244.553314

 DP2BR:
 185
 Elevrc:

 DP2BR:
 185
 Elevrc:

 Spatial Status:
 Zone:
 17

 Code OB:
 r
 East83:
 603475.6

 Code OB Desc:
 Bedrock
 North83:
 4857303

 Open Hole:
 Org CS:

 Cluster Kind:
 UTMRC:
 5

Date Completed:10/31/1963UTMRC Desc:margin of error: 100 m - 300 mRemarks:Location Method:p5

Elevrc Desc:
Location Source Date:

Improvement Location Source:
Improvement Location Method:

Overburden and Bedrock

Materials Interval

Formation ID: 932029771

Layer: 4

Color: General Color:

General Color:

Mat1: 09

Most Common Material: MEDIUM SAND

Mat2:

Other Materials:

Mat3:

Other Materials:

Formation Top Depth: 125
Formation End Depth: 142
Formation End Depth UOM: ft

Overburden and Bedrock

Materials Interval

Formation ID: 932029769

 Layer:
 2

 Color:
 2

 General Color:
 GREY

 Mat1:
 05

 Most Common Material:
 CLAY

Mat2:

Other Materials:

Mat3:

Other Materials:

Formation Top Depth: 67
Formation End Depth: 120
Formation End Depth UOM: ft

Overburden and Bedrock

Materials Interval

Formation ID: 932029768

Layer:

Color:

General Color:

Mat1: 23

Most Common Material: PREVIOUSLY DUG

Mat2:

Other Materials:

Mat3:

Other Materials:

Formation Top Depth: 0
Formation End Depth: 67
Formation End Depth UOM: ft

Overburden and Bedrock

Materials Interval

Formation ID: 932029770

 Layer:
 3

 Color:
 2

 General Color:
 GREY

 Mat1:
 05

 Most Common Material:
 CLAY

 Mat2:
 09

Other Materials: MEDIUM SAND

Mat3:

Other Materials:
Formation Top Depth: 120
Formation End Depth: 125
Formation End Depth UOM: ft

Overburden and Bedrock Materials Interval

Formation ID: 932029775

Layer:

Color: General Color:

 Mat1:
 05

 Most Common Material:
 CLAY

 Mat2:
 12

Mat2: 12
Other Materials: STONES

Mat3:

Other Materials:

Formation Top Depth: 180
Formation End Depth: 185
Formation End Depth UOM: ft

Overburden and Bedrock

Materials Interval

Formation ID: 932029774

 Layer:
 7

 Color:
 2

 General Color:
 GREY

 Mat1:
 05

 Most Common Material:
 CLAY

Mat2:

Other Materials:

Mat3:

Other Materials:

Formation Top Depth: 173
Formation End Depth: 180
Formation End Depth UOM: ft

Overburden and Bedrock

Materials Interval

Formation ID: 932029773

Layer: 6

Color:

General Color:

Mat1: 09

Most Common Material: MEDIUM SAND

Mat2:

Other Materials:

Mat3:

Other Materials:

Formation Top Depth: 148
Formation End Depth: 173
Formation End Depth UOM: ft

Overburden and Bedrock

Materials Interval

Formation ID: 932029776

Layer: 9

Color:

General Color:

Mat1: 17
Most Common Material: SHALE

Mat2:

Other Materials:

Mat3:

Other Materials:

Formation Top Depth: 185
Formation End Depth: 230
Formation End Depth UOM: ft

Overburden and Bedrock

Materials Interval

Formation ID: 932029772

 Layer:
 5

 Color:
 2

 General Color:
 GREY

 Mat1:
 05

 Most Common Material:
 CLAY

Mat2:

Other Materials:

Mat3:

Other Materials:

Formation Top Depth: 142
Formation End Depth: 148
Formation End Depth UOM: ft

Method of Construction & Well

<u>Use</u>

Method Construction ID:

Method Construction Code: 1

Method Construction: Cable Tool

Other Method Construction:

Pipe Information

Pipe ID: 10863786

Casing No:

Comment: Alt Name:

Construction Record - Casing

Casing ID: 930521305

Layer: 1
Material: 1
Open Hole or Material: STEEL

Depth From:

Depth To:190Casing Diameter:4Casing Diameter UOM:inchCasing Depth UOM:ft

Construction Record - Casing

Casing ID: 930521306

Layer: 2 Material: 4

Open Hole or Material: OPEN HOLE

Number of Direction/ Elev/Diff Site DB Map Key Records Distance (m) (m) Depth From:

Depth To: 230 Casing Diameter: 4 Casing Diameter UOM: inch

Results of Well Yield Testing

Casing Depth UOM:

Pump Test ID: 994900368

ft

Pump Set At:

70 Static Level: 230 Final Level After Pumping: Recommended Pump Depth: 230 Pumping Rate: 3

Flowing Rate:

2 Recommended Pump Rate: Levels UOM: ft Rate UOM: **GPM** Water State After Test Code: 2 Water State After Test: **CLOUDY** Pumping Test Method: **Pumping Duration HR:** 2 **Pumping Duration MIN:** 0 Ν Flowing:

Water Details

Water ID: 933788324 Layer: Kind Code: 2 SALTY Kind: Water Found Depth: 230 Water Found Depth UOM:

1 of 1 NW/8.1 244.9 / 9.95 110 Southwest corner of Highway 50 and McEwan,

Bolton<UNOFFICIAL>

Other Motor Vehicle

Caledon ON

Ref No: 6076-7L9VUB Discharger Report: Site No: Material Group:

Incident Dt: Health/Env Conseq: Year: Client Type:

Incident Cause: Other Transport Accident Sector Type: Incident Event: Agency Involved:

Contaminant Code: 15 Nearest Watercourse: Contaminant Name: MOTOR OIL Site Address:

Halton-Peel Contaminant Limit 1: Site District Office:

Contam Limit Freq 1: Site Postal Code: Contaminant UN No 1: Site Region: Confirmed

Environment Impact: Site Municipality: Caledon Nature of Impact: Soil Contamination Site Lot:

Receiving Medium: Site Conc: Receiving Env: Northing: MOE Response: No Field Response Easting:

Dt MOE Arvl on Scn: Site Geo Ref Accu: 11/10/2008 Site Map Datum: MOE Reported Dt:

Dt Document Closed: 11/14/2008 SAC Action Class: Land Spills

Incident Reason: Source Type:

Southwest corner of Highway 50 and McEwan, Bolton<UNOFFICIAL> Site Name: Site County/District:

Highway 50: 15L of engine fluids to ground & ditch from MVA Incident Summary:

Contaminant Qty: 15 L

Site Geo Ref Meth:

SPL

Number of Direction/ Elev/Diff Site DB Map Key Records Distance (m) (m)

1 of 5 SE/68.8 230.5 / -4.41 Nor Galaxy Group 111

> 21 Parr Boulevard Caledon, Regional Municipality of Peel L7E 4G3 TOWN OF

CALEDON

ON

EBR Registry No: 011-3109 Decision Posted: Ministry Ref No: 9310-8EZRDF Exception Posted:

Notice Type: Instrument Decision Section: Notice Stage: 803833000 Act 1: October 27, 2011 Notice Date: Act 2:

Proposal Date: April 07, 2011 Site Location Map:

Year: 2011

Instrument Type: (EPA s. 9) - Approval for discharge into the natural environment other than water (i.e. Air)

230.5 / -4.41

Off Instrument Name:

Posted By: Company Name: Nor Galaxy Group

Site Address: Location Other: Proponent Name:

21 Parr boulevard, Caledon Ontario, Canada L7E 4G3 Proponent Address:

Comment Period:

111

URL:

Site Location Details:

2 of 5

21 Parr Boulevard Caledon, Regional Municipality of Peel L7E 4G3 TOWN OF CALEDON

SE/68.8

Nor Galaxy Group 21 Parr Blvd Bolton

Caledon ON

0159-8M6KNV Certificate #:

Application Year: 2011 Issue Date: 10/25/2011 Approval Type: Air Status: Approved Application Type:

Client Address: Client City: Client Postal Code: **Project Description:** Contaminants: **Emission Control:**

Client Name:

111

3 of 5 SE/68.8 230.5 / -4.41 Nor Galaxy Group 21 Parr Blvd Bolton

Caledon ON L7E 4G3

Approval No: 0159-8M6KNV 2011-10-25 Approval Date:

Status: Approved Record Type: **ECA** Link Source: IDS SWP Area Name: Toronto

ECA-AIR Approval Type: AIR Project Type:

MOE District: Halton-Peel

City: Longitude: -79.71258999999999

Latitude: Geometry X: Geometry Y:

43.851684999999996

EBR

CA

ECA

Map Key	Numbe Record		Elev/Diff (m)	Site		DB
Address: Full Address: Full PDF Link:		21 Parr Blvd Bolton https://www.accessenvironment.ene.gov.on.ca/instruments/9310-8EZRDF-13.pdf				
111	4 of 5	SE/68.8	230.5 / -4.41	Premier Stone Ltd 21 Parr Blvd, Unit 9 Bolton ON L7E 4G3		GEN
Generator No: Status: Approval Years: Contam. Facility: MHSW Facility: SIC Code: SIC Description:		ON4376626 Registered As of Dec 2018		PO Box No: Country: Choice of Contact: Co Admin: Phone No Admin:	Canada	
Detail(s)						
Waste Class Waste Class		150 L Inert organic waste	es			
<u>111</u>	5 of 5	SE/68.8	230.5 / -4.41	Premier Stone Ltd 21 Parr Blvd, Unit 9 Bolton ON L7E 4G3		GEN
Generator No Status: Approval Ye Contam. Facili SIC Code: SIC Descript	ars: :ility: ity:	ON4376626 Registered As of Oct 2019		PO Box No: Country: Choice of Contact: Co Admin: Phone No Admin:	Canada	
<u>Detail(s)</u>						
Waste Class: Waste Class Desc:		150 L Inert organic waste	es			
112	1 of 9	SE/136.3 231.8 / -3.09 Roopa Knitting Mills Ltd. 77 Pillsworth Road Unit-7 Bolton ON L7E 4G4			SCT	
Established: Plant Size (fi Employment	t²):	01-JUL-91				
Details Description: SIC/NAICS Code:		Other Clothing Kni 315190	itting Mills			
Description: SIC/NAICS Code:		Knit Fabric Mills 313240				
112	2 of 9	SE/136.3	231.8 / -3.09	Roopa Knitting Mills 77 Pillsworth Road, U Bolton ON L7E 4G4		GEN
Generator No:		ON3285207		PO Box No:		

Мар Кеу	Numbe Record		Direction/ Distance (m)	Elev/Diff (m)	Site		DB
Status: Approval Years: Contam. Facility: MHSW Facility: SIC Code: SIC Description:		2011 313240			Country: Choice of Contact: Co Admin: Phone No Admin:		
112	3 of 9		SE/136.3	231.8 / -3.09	Roopa Knitting Mills L 77 Pillsworth Road, U Bolton ON L7E 4G4		GEN
Generator No Status: Approval Yea Contam. Fac MHSW Facili SIC Code: SIC Descript	ars: :ility: ity:	ON32852 2012 313240	07 Knit Fabric Mills		PO Box No: Country: Choice of Contact: Co Admin: Phone No Admin:		
112	4 of 9		SE/136.3	231.8 / -3.09	Roopa Knitting Mills L 77 Pillsworth Road, Ui Bolton ON		GEN
Generator No Status: Approval Yea Contam. Fac MHSW Facili SIC Code: SIC Descript	ars: :ility: ity:	ON32852 2013 313240	07 KNIT FABRIC MILI	_S	PO Box No: Country: Choice of Contact: Co Admin: Phone No Admin:		
<u>Detail(s)</u> Waste Class: Waste Class Desc:		252 WASTE OILS & LUBRICANTS					
112	5 of 9		SE/136.3	231.8/-3.09	Peel Standard Condo 77 Pillsworth Rd Bolton ON	Corp. # 852	GEN
Generator No Status: Approval Yea Contam. Fac MHSW Facili SIC Code: SIC Descript	ars: :ility: ity:	ON83304 2013 531310	15 REAL ESTATE PR	OPERTY MANAG	PO Box No: Country: Choice of Contact: Co Admin: Phone No Admin:		
<u>Detail(s)</u>							
Waste Class: Waste Class Desc:		212 ALIPHATIC SOLVENTS					
112	6 of 9		SE/136.3	231.8 / -3.09	Roopa Knitting Mills Ltd. 77 Pillsworth Road, Unit-7 Bolton ON L7E 4G4		GEN
Status: Approval Years: 2		ON32852 2016 No	07		PO Box No: Country: Choice of Contact: Co Admin:	Canada CO_OFFICIAL Amit Thakkar	

Number of Direction/ Elev/Diff Site DB Map Key Records Distance (m) (m)

MHSW Facility: No 905-857-3377 Ext.224 Phone No Admin:

313240 SIC Description: KNIT FABRIC MILLS

Detail(s)

SIC Code:

Waste Class: 252

WASTE OILS & LUBRICANTS Waste Class Desc:

112 7 of 9 SE/136.3 231.8 / -3.09 Roopa Knitting Mills Ltd. GEN 77 Pillsworth Road, Unit-7

Bolton ON L7E 4G4

ON3285207 Generator No: PO Box No:

Status: Country: Canada CO OFFICIAL Approval Years: 2015 Choice of Contact: Contam. Facility: No Co Admin: Amit Thakkar MHSW Facility: No Phone No Admin: 905-857-3377 Ext.224 313240 SIC Code:

KNIT FABRIC MILLS SIC Description:

Detail(s)

Waste Class: 252

Waste Class Desc: WASTE OILS & LUBRICANTS

8 of 9 SE/136.3 231.8 / -3.09 Roopa Knitting Mills Ltd. 112 **GEN**

77 Pillsworth Road, Unit-7

Bolton ON L7E 4G4

Generator No: ON3285207 PO Box No: Status: Country: Canada

2014 Choice of Contact: CO OFFICIAL Approval Years: Contam. Facility: No Co Admin: Amit Thakkar Phone No Admin: MHSW Facility: 905-857-3377 Ext.224 No SIC Code: 313240

SIC Description: KNIT FABRIC MILLS

Detail(s)

Waste Class: 252

Waste Class Desc: WASTE OILS & LUBRICANTS

9 of 9 SE/136.3 231.8 / -3.09 Roopa Knitting Mills Ltd. 112 **GEN** 77 Pillsworth Road, Unit-7

Order No: 20200206257

Bolton ON L7E 4G4

ON3285207 Generator No: PO Box No: Status: Registered Country: Canada

As of Jun 2017 Choice of Contact: Approval Years: Contam. Facility: Co Admin: MHSW Facility: Phone No Admin:

SIC Code: SIC Description:

Detail(s)

Waste Class: 252 I

Waste Class Desc: Waste crankcase oils and lubricants

Map Key	Number Records		Elev/Diff (m)	Site		DB
113	113 1 of 1 WNW/62.9		244.9 / 9.95	STEELES-JANE PROPERTIES INCPT. LOT 4 3&5 MCEWAN DR. & 0.1 HWY. #50 CALEDON TOWN ON		CA
Certificate #: Application ! Issue Date: Approval Typ Status: Application ! Client Name: Client Addre Client City: Client Postal Project Desc Contaminant Emission Co	Year: pe: Type: : ess: I Code: cription:	3-0979-90- 90 6/15/1990 Municipal sewage Approved				
114	114 1 of 1 WNW/62.8		244.9 / 9.95	STEELES-JANE PROERTIES INCPT. LOT 4 3 & 5 MCEWAN DR./0.1 HWY. #50 CALEDON TOWN ON		CA
Certificate #: Application \(\) Issue Date: Approval Typ Status: Application \(\) Client Name: Client Addre Client City: Client Postal Project Desc Contaminant Emission Co	Year: pe: Type: : sss: I Code: cription:	7-0808-90- 90 6/15/1990 Municipal water Approved				
116	1 of 1	SE/10.1	229.9 / -5.05	lot 2 con 7 ON		wwis
Well ID: Construction Primary Wate Sec. Water U Final Well St Water Type: Casing Mate Audit No: Tag: Construction Elevation (m Elevation Re Depth to Bed Well Depth: Overburden/ Pump Rate: Static Water Flowing (Y/N Flow Rate: Clear/Cloudy	er Use: Use: Use: Use: Use: Use: Use: Use:	4904182 Industrial Domestic Water Supply		Data Entry Status: Data Src: Date Received: Selected Flag: Abandonment Rec: Contractor: Form Version: Owner: Street Name: County: Municipality: Site Info: Lot: Concession: Concession Name: Easting NAD83: Northing NAD83: Zone: UTM Reliability:	1 10/29/1973 Yes 5206 1 PEEL CALEDON TOWN (ALBION) 002 07 CON	

Bore Hole Information

Bore Hole ID: 10318970

DP2BR: Spatial Status:

Code OB:

Code OB Desc: Overburden

Open Hole:

Cluster Kind:

Date Completed: 2/15/1973

Remarks: Elevrc Desc:

Location Source Date:

Improvement Location Source: Improvement Location Method: Source Revision Comment: Supplier Comment:

Supplier Somment.

Overburden and Bedrock

Materials Interval

Formation ID: 932044618

 Layer:
 2

 Color:
 3

 General Color:
 BLUE

 Mat1:
 05

 Most Common Material:
 CLAY

Mat2:

Other Materials:

Mat3:

Other Materials:

Formation Top Depth: 18
Formation End Depth: 45
Formation End Depth UOM: ft

Overburden and Bedrock

Materials Interval

Formation ID: 932044621

Layer:

Color:

General Color:

Mat1: 11
Most Common Material: GRAVEL
Mat2: 06
Citize Matarials CRAVEL

Other Materials:SILTMat3:05Other Materials:CLAYFormation Top Depth:140Formation End Depth:160Formation End Depth UOM:ft

Overburden and Bedrock

Materials Interval

Formation ID: 932044623

Layer: 7

Color:

General Color:

Mat1: 08

Most Common Material: FINE SAND

Mat2:

Other Materials:

Elevation: 231.234954

Elevrc:

Zone: 17 **East83:** 604405.6 **North83:** 4856303

Org CS:

UTMRC:

UTMRC Desc: margin of error: 30 m - 100 m

Order No: 20200206257

Location Method: p4

Mat3:

Other Materials: 172 Formation Top Depth: Formation End Depth: 176 Formation End Depth UOM: ft

Overburden and Bedrock

Materials Interval

Formation ID: 932044619

Layer:

Color: General Color:

Mat1: 06 SILT

Most Common Material:

Mat2:

Other Materials: Mat3:

Other Materials:

Formation Top Depth: 45 58 Formation End Depth: Formation End Depth UOM: ft

Overburden and Bedrock

Materials Interval

Formation ID: 932044617

Layer: Color: 6

General Color: **BROWN** 05 Mat1: CLAY Most Common Material:

0

Mat2:

Other Materials:

Mat3:

Other Materials: Formation Top Depth:

Formation End Depth: 18 Formation End Depth UOM: ft

Overburden and Bedrock

Materials Interval

Formation ID: 932044620

4 Layer:

Color: General Color:

Mat1:

HARDPAN Most Common Material:

Mat2:

Other Materials:

Mat3:

Other Materials:

Formation Top Depth: 58 140 Formation End Depth: Formation End Depth UOM: ft

Overburden and Bedrock

Materials Interval

Formation ID: 932044622

6 Layer:

3 Color: General Color: **BLUE** Mat1: 05 Most Common Material: CLAY

Mat2:

Other Materials:

Mat3:

Other Materials:

Formation Top Depth: 160 Formation End Depth: 172 Formation End Depth UOM: ft

Method of Construction & Well

<u>Use</u>

Method Construction ID: Method Construction Code:

Cable Tool Method Construction:

Other Method Construction:

Pipe Information

Pipe ID: 10867540 Casing No:

Comment: Alt Name:

Construction Record - Casing

Casing ID: 930526703

Layer: Material: **STEEL**

Open Hole or Material:

Depth From:

172 Depth To: Casing Diameter: 7 Casing Diameter UOM: inch Casing Depth UOM:

Construction Record - Screen

Screen ID: 933359503 Layer: 800 Slot: Screen Top Depth: 172 Screen End Depth: 176 Screen Material: Screen Depth UOM: ft Screen Diameter UOM: inch Screen Diameter:

Results of Well Yield Testing

Pump Test ID: 994904182

Pump Set At: Static Level: 60 Final Level After Pumping: 165 165 Recommended Pump Depth: 2 Pumping Rate:

Flowing Rate: Recommended Pump Rate: 2 ft Levels UOM:

Rate UOM: GPM Water State After Test Code:

CLEAR Water State After Test: Pumping Test Method: 1 **Pumping Duration HR:** 8 0 **Pumping Duration MIN:** Flowing: Ν

Draw Down & Recovery

934258062 Pump Test Detail ID: Recovery Test Type: Test Duration: 15 Test Level: 130 Test Level UOM: ft

Draw Down & Recovery

Pump Test Detail ID: 934786727 Test Type: Recovery Test Duration: 45 85 Test Level: Test Level UOM: ft

Draw Down & Recovery

Pump Test Detail ID: 934532593 Test Type: Recovery 30 Test Duration: Test Level: 105 ft Test Level UOM:

Draw Down & Recovery

Pump Test Detail ID: 935042890 Test Type: Recovery Test Duration: 60 Test Level: 75 Test Level UOM: ft

Water Details

Water ID: 933792214 Layer: Kind Code: **FRESH** Kind: Water Found Depth: 172 Water Found Depth UOM: ft

1 of 1 ESE/155.2 230.8 / -4.12 lot 2 con 7 117 **WWIS** ON

4904179 Well ID:

Construction Date: Primary Water Use: Domestic

Sec. Water Use:

Final Well Status: Water Supply

Water Type: Casing Material: Audit No: Tag:

Data Entry Status: Data Src:

Date Received: 10/29/1973 Selected Flag: Yes

Abandonment Rec:

Contractor: 5206 Form Version: 1

Owner: Street Name:

Construction Method:

Elevation (m): Elevation Reliability: Depth to Bedrock: Well Depth:

Overburden/Bedrock:

Pump Rate: Static Water Level: Flowing (Y/N): Flow Rate: Clear/Cloudy: County: PEEL

Municipality: CALEDON TOWN (ALBION)

Site Info:

 Lot:
 002

 Concession:
 07

 Concession Name:
 CON

Easting NAD83: Northing NAD83: Zone:

UTM Reliability:

Bore Hole Information

Bore Hole ID: 10318967

DP2BR: Spatial Status:

Code OB:

Code OB Desc: Overburden

Open Hole: Cluster Kind:

Date Completed: 7/18/1973

Remarks: Elevrc Desc:

Location Source Date:

Improvement Location Source: Improvement Location Method: Source Revision Comment: Supplier Comment:

Overburden and Bedrock

Materials Interval

Formation ID: 932044601

 Layer:
 3

 Color:
 3

 General Color:
 BLUE

 Mat1:
 05

 Most Common Material:
 CLAY

Mat2:

Other Materials:

Mat3:

Other Materials:

Formation Top Depth: 35
Formation End Depth: 96
Formation End Depth UOM: ft

Overburden and Bedrock

Materials Interval

Formation ID: 932044599

 Layer:
 1

 Color:
 6

 General Color:
 BF

General Color: BROWN Mat1: 05
Most Common Material: CLAY

Mat2:

Other Materials: Mat3: Other Materials:

Formation Top Depth: 0
Formation End Depth: 27
Formation End Depth UOM: ft

Elevation: 230.549316

Elevrc:

Zone: 17
East83: 604523.6
North83: 4856446
Org CS:

UTMRC: 4

UTMRC Desc: margin of error : 30 m - 100 m

Order No: 20200206257

Location Method: p

Overburden and Bedrock

Materials Interval

Formation ID: 932044602

Layer:

Color:

General Color:

Mat1: 14

Most Common Material: **HARDPAN**

Mat2:

Other Materials:

Mat3:

Other Materials:

Formation Top Depth: 96 120 Formation End Depth: Formation End Depth UOM: ft

Overburden and Bedrock

Materials Interval

932044604 Formation ID:

Layer:

Color:

General Color:

80 Mat1:

Most Common Material: **FINE SAND**

Mat2:

Other Materials:

Mat3:

Other Materials:

Formation Top Depth: 161 Formation End Depth: 164 Formation End Depth UOM: ft

Overburden and Bedrock

Materials Interval

932044600 Formation ID:

Layer:

Color: General Color:

Mat1: 06

SILT Most Common Material:

Mat2:

Other Materials:

Mat3:

Other Materials:

Formation Top Depth: 27 Formation End Depth: 35 Formation End Depth UOM: ft

Overburden and Bedrock

Materials Interval

Formation ID: 932044603

Layer: Color:

General Color:

06 Mat1. Most Common Material: SILT Mat2: 07

Other Materials:

Mat3:

Other Materials:

Formation Top Depth: 120
Formation End Depth: 161
Formation End Depth UOM: ft

QUICKSAND

Overburden and Bedrock

Materials Interval

Formation ID: 932044605

Layer:

Color:

General Color:

Mat1: 09

Most Common Material: MEDIUM SAND

Mat2:

Other Materials:

Mat3:

Other Materials:

Formation Top Depth: 164
Formation End Depth: 168
Formation End Depth UOM: ft

Method of Construction & Well

<u>Use</u>

Method Construction ID:

Method Construction Code:

Method Construction: Cable Tool

Other Method Construction:

Pipe Information

Pipe ID: 10867537

Casing No:

Comment: Alt Name:

Construction Record - Casing

Casing ID: 930526700

Layer: 1
Material: 1

Open Hole or Material: STEEL

Depth From:
Depth To: 165
Casing Diameter: 7
Casing Diameter UOM: inch
Casing Depth UOM: ft

Construction Record - Screen

Screen ID: 933359500

 Layer:
 1

 Slot:
 010

 Screen Top Depth:
 165

 Screen End Depth:
 168

Screen Material:

Screen Depth UOM: ft
Screen Diameter UOM: inch
Screen Diameter: 6

Results of Well Yield Testing

Pump Test ID: 994904179

Pump Set At:

Flowing:

Static Level:68Final Level After Pumping:155Recommended Pump Depth:165Pumping Rate:4

Flowing Rate: Recommended Pump Rate: 4 Levels UOM: ft GPM Rate UOM: Water State After Test Code: Water State After Test: **CLEAR** Pumping Test Method: 2 Pumping Duration HR: 6 0 **Pumping Duration MIN:**

Draw Down & Recovery

 Pump Test Detail ID:
 934786724

 Test Type:
 Recovery

 Test Duration:
 45

 Test Level:
 75

 Test Level UOM:
 ft

Ν

Draw Down & Recovery

 Pump Test Detail ID:
 934532590

 Test Type:
 Recovery

 Test Duration:
 30

 Test Level:
 85

 Test Level UOM:
 ft

Draw Down & Recovery

 Pump Test Detail ID:
 934258059

 Test Type:
 Recovery

 Test Duration:
 15

 Test Level:
 100

 Test Level UOM:
 ft

Draw Down & Recovery

 Pump Test Detail ID:
 935042887

 Test Type:
 Recovery

 Test Duration:
 60

 Test Level:
 68

 Test Level UOM:
 ft

Water Details

Water ID: 933792211

 Layer:
 1

 Kind Code:
 1

 Kind:
 FRESH

 Water Found Depth:
 164

Water Found Depth: 16
Water Found Depth UOM: ft

1 of 1 ESE/132.5 230.0 / -4.87 lot 2 con 7 118 **WWIS**

4904931 Well ID:

Construction Date: Primary Water Use:

Sec. Water Use:

Domestic

Final Well Status: Water Supply

Water Type: Casing Material: Audit No: Tag:

Construction Method: Elevation (m):

Elevation Reliability: Depth to Bedrock: Well Depth:

Overburden/Bedrock: Pump Rate: Static Water Level: Flowing (Y/N): Flow Rate: Clear/Cloudy:

ON

Data Entry Status: Data Src:

8/19/1976 Date Received: Selected Flag: Yes Abandonment Rec:

3108 Contractor: Form Version: 1 Owner:

Street Name:

County:

Municipality: CALEDON TOWN (ALBION)

Site Info:

002 Lot: 07 Concession: Concession Name: CON

Easting NAD83: Northing NAD83: Zone: UTM Reliability:

Bore Hole Information

Bore Hole ID: 10319698

DP2BR: Spatial Status:

Code OB:

Code OB Desc: Overburden

Open Hole: Cluster Kind:

Date Completed: 5/13/1976

Remarks:

Elevrc Desc:

Location Source Date:

Improvement Location Source: Improvement Location Method: Source Revision Comment: Supplier Comment:

230.280822 Elevation: Elevrc:

Zone: 17 604514.6 East83: North83: 4856423

Org CS:

UTMRC:

UTMRC Desc: margin of error: 100 m - 300 m

Order No: 20200206257

Location Method:

Overburden and Bedrock

Materials Interval

Formation ID: 932047766

Layer: Color: 6

BROWN General Color: Mat1: 05 Most Common Material: CLAY Mat2: 87 Other Materials: STONEY

Mat3:

Other Materials:

Formation Top Depth: 0 Formation End Depth: 18 Formation End Depth UOM: ft

Overburden and Bedrock

Materials Interval

Formation ID: 932047772

 Layer:
 7

 Color:
 3

 General Color:
 BLUE

 Mat1:
 28

 Most Common Material:
 SAND

Mat2:

Other Materials:
Mat3:
Other Materials:

Formation Top Depth: 132
Formation End Depth: 138
Formation End Depth UOM: ft

Overburden and Bedrock

Materials Interval

Formation ID: 932047769

Layer: 4 Color: **BLUE** General Color: Mat1: 11 **GRAVEL** Most Common Material: 05 Mat2: Other Materials: CLAY 87 Mat3: STONEY Other Materials: Formation Top Depth: 34 Formation End Depth: 59 Formation End Depth UOM:

Overburden and Bedrock

Materials Interval

Formation ID: 932047774

Layer: 9 3 Color: General Color: **BLUE** Mat1: 11 Most Common Material: **GRAVEL** Mat2: 05 Other Materials: CLAY Mat3: 84 SILTY Other Materials: Formation Top Depth: 155 Formation End Depth: 161

Overburden and Bedrock

Formation End Depth UOM:

Materials Interval

Formation ID: 932047768

ft

 Layer:
 3

 Color:
 6

 General Color:
 BROWN

 Mat1:
 05

 Most Common Material:
 CLAY

 Mat2:
 72

 Other Materials:
 GRAVELLY

Mat3:

Other Materials:

Formation Top Depth: 28
Formation End Depth: 34

Formation End Depth UOM:

Overburden and Bedrock

Materials Interval

Formation ID: 932047775

Layer: 10

Color:

General Color:

Mat1:28Most Common Material:SANDMat2:11Other Materials:GRAVEL

Mat3:

Other Materials:

Formation Top Depth: 161
Formation End Depth: 177
Formation End Depth UOM: ft

Overburden and Bedrock

Materials Interval

Formation ID: 932047771

6 Layer: Color: General Color: **BLUE** Mat1: 05 CLAY Most Common Material: Mat2: 05 Other Materials: CLAY 84 Mat3: SILTY Other Materials: Formation Top Depth: 110 Formation End Depth: 132 Formation End Depth UOM: ft

Overburden and Bedrock

Materials Interval

Formation ID: 932047767

 Layer:
 2

 Color:
 3

 General Color:
 BLUE

 Mat1:
 05

 Most Common Material:
 CLAY

Mat2:

Other Materials:

Mat3:

Other Materials:

Formation Top Depth: 18
Formation End Depth: 28
Formation End Depth UOM: ft

Overburden and Bedrock

Materials Interval

Formation ID: 932047773

 Layer:
 8

 Color:
 3

 General Color:
 BLUE

 Mat1:
 05

 Most Common Material:
 CLAY

Mat2:

Other Materials:

Mat3:

Other Materials:

Formation Top Depth: 138
Formation End Depth: 155
Formation End Depth UOM: ft

Overburden and Bedrock

Materials Interval

Formation ID: 932047770

 Layer:
 5

 Color:
 3

 General Color:
 BLUE

 Mat1:
 05

 Most Common Material:
 CLAY

 Mat2:
 72

 Other Materials:
 GRAVELLY

Mat3:

Other Materials:

Formation Top Depth: 59
Formation End Depth: 110
Formation End Depth UOM: ft

Method of Construction & Well

<u>Use</u>

Method Construction ID:

Method Construction Code: 1

Method Construction: Cable Tool

Other Method Construction:

Pipe Information

Pipe ID: 10868268

Casing No: 1

Comment: Alt Name:

Construction Record - Casing

Casing ID: 930527647

Layer: 1
Material: 1

Open Hole or Material:
Depth From:
Depth To:
Casing Diameter:
Casing Diameter UOM:
Casing Depth UOM:

STEEL
174
7
Casing Diameter inch
ft

Construction Record - Screen

Screen ID: 933359673

 Layer:
 1

 Slot:
 020

 Screen Top Depth:
 174

 Screen End Depth:
 177

Screen Material:

Screen Depth UOM: ft Screen Diameter UOM: inch

Number of Direction/ Elev/Diff Site DB Map Key Records Distance (m) (m)

Screen Diameter:

Results of Well Yield Testing

Pump Test ID: 994904931

6

Pump Set At: Static Level:

96 Final Level After Pumping: 175 Recommended Pump Depth: 176 Pumping Rate: 3

Flowing Rate:

Recommended Pump Rate: 3 Levels UOM: ft Rate UOM: **GPM** Water State After Test Code:

Water State After Test: **CLEAR** Pumping Test Method: 2 **Pumping Duration HR:** 3 **Pumping Duration MIN:** 0 Ν Flowing:

Water Details

933792963 Water ID: Layer:

Kind Code: 5

Not stated Kind: Water Found Depth: 172 Water Found Depth UOM: ft

1 of 1 ESE/103.0 229.8 / -5.10 119 lot 2 con 7 **WWIS BOLTON ON**

Contractor:

Owner:

Lot:

Form Version:

7219

CALEDON TOWN (ALBION)

Order No: 20200206257

7236035 Well ID: Data Entry Status: **Construction Date:** Data Src:

1/20/2015 Primary Water Use: Not Used Date Received:

Sec. Water Use: Selected Flag: Yes Final Well Status: Abandoned-Other Abandonment Rec:

Water Type:

Casing Material:

Audit No: Z185089

Tag: A161453 Street Name: 12246- 12378 ALBION VAUGHAN RD

Construction Method: County: Municipality: Elevation (m): Elevation Reliability: Site Info:

Depth to Bedrock: 002 Well Depth: 07 Concession:

CON Overburden/Bedrock: Concession Name: Pump Rate: Easting NAD83: Static Water Level: Northing NAD83:

Flowing (Y/N): Zone: Flow Rate: UTM Reliability:

Clear/Cloudy:

Bore Hole Information

1005290615 229.471939 Bore Hole ID: Elevation:

DP2BR: Elevrc: Spatial Status: 17 Zone: Code OB: East83: 604498 4856398 Code OB Desc: North83: UTM83 Open Hole: Org CS:

UTMRC:

UTMRC Desc:

Location Method:

margin of error: 30 m - 100 m

wwr

Cluster Kind:

Date Completed: 10/14/2014

Remarks: Elevrc Desc:

Location Source Date:

Improvement Location Source: Improvement Location Method: Source Revision Comment:

Supplier Comment:

Annular Space/Abandonment

Sealing Record

Plug ID: 1005497090

 Layer:
 1

 Plug From:
 19

 Plug To:
 5

 Plug Depth UOM:
 ft

Pipe Information

Pipe ID: 1005497082

Casing No:
Comment:

Construction Record - Casing

Casing ID: 1005497086

Layer: Material:

Alt Name:

Open Hole or Material:

Depth From: Depth To:

Casing Diameter:

Casing Diameter UOM: inch Casing Depth UOM: ft

Construction Record - Screen

Screen ID: 1005497087

Layer: Slot:

Screen Top Depth: Screen End Depth: Screen Material:

Screen Depth UOM: ft Screen Diameter UOM: inch

Screen Diameter:

Hole Diameter

Hole ID: 1005497084

Diameter: Depth From: Depth To:

Hole Depth UOM: ft
Hole Diameter UOM: inch

120 1 of 1 NW/140.9 244.3 / 9.35 lot 4 con 7 ON

WWIS

Well ID: 4900370

Construction Date: Primary Water Use:

Sec. Water Use:

Final Well Status: Abandoned-Supply

Water Type: Casing Material: Audit No:

Tag:

Construction Method:

Elevation (m): Elevation Reliability: Depth to Bedrock: Well Depth:

Overburden/Bedrock: Pump Rate: Static Water Level: Flowing (Y/N): Flow Rate: Clear/Cloudy: Data Entry Status:

Data Src: 1

Date Received: 9/29/1964 Selected Flag: Yes

Abandonment Rec:

Contractor: 1714
Form Version: 1

Owner: Street Name:

County: PEE

Municipality: CALEDON TOWN (ALBION)

Site Info:

 Lot:
 004

 Concession:
 07

 Concession Name:
 CON

Easting NAD83: Northing NAD83: Zone:

UTM Reliability:

Bore Hole Information

Bore Hole ID: 10315218

DP2BR:

Spatial Status:

Code OB:

Code OB Desc: Overburden

Open Hole:

Cluster Kind:

Date Completed: 7/2/1964

Remarks: Elevrc Desc:

Location Source Date:

Improvement Location Source: Improvement Location Method: Source Revision Comment:

Supplier Comment:

Elevation: 244.58966

Elevrc:

Zone: 17 **East83:** 603521.6 **North83:** 4857410

Org CS:

UTMRC: 5

UTMRC Desc: margin of error : 100 m - 300 m

Order No: 20200206257

Location Method: p5

Overburden and Bedrock

Materials Interval

Formation ID: 932029789

Layer: 3

Color:

General Color:

Mat1: 0

Most Common Material: FINE SAND

Mat2:

Other Materials:

Mat3:

Other Materials:

Formation Top Depth: 95
Formation End Depth: 100
Formation End Depth UOM: ft

Overburden and Bedrock

Materials Interval

Formation ID: 932029787

Layer: 1

Color:

General Color:

 Mat1:
 02

 Most Common Material:
 TOPSOIL

 Mat2:
 09

Other Materials: MEDIUM SAND

Mat3:

Other Materials:

Formation Top Depth: 0 Formation End Depth: 2 Formation End Depth UOM: ft

Overburden and Bedrock

Materials Interval

Formation ID: 932029788

Layer: 2

Color:

General Color:

Mat1: 05
Most Common Material: CLAY

Mat2:

Other Materials:

Mat3:

Other Materials:
Formation Top Depth: 2
Formation End Depth: 95
Formation End Depth UOM: ft

Overburden and Bedrock

Materials Interval

Formation ID: 932029790

Layer: 4

Color:

General Color:

Mat1: 05
Most Common Material: CLAY

Mat2: 09

Other Materials: MEDIUM SAND

Mat3:

Other Materials:

Formation Top Depth: 100
Formation End Depth: 136
Formation End Depth UOM: ft

Annular Space/Abandonment

Sealing Record

Plug ID: 933169829

 Layer:
 1

 Plug From:
 0

 Plug To:
 136

 Plug Depth UOM:
 ft

Method of Construction & Well

Use

Method Construction ID:

Method Construction Code:

Method Construction: Cable Tool

Other Method Construction:

Number of Direction/ Elev/Diff Site DB Map Key Records Distance (m) (m)

Pipe Information

Pipe ID: 10863788

Casing No: Comment: Alt Name:

Construction Record - Casing

930521308 Casing ID:

Layer:

Material:

Open Hole or Material:

Depth From: Depth To:

Casing Diameter: 2 Casing Diameter UOM: inch Casing Depth UOM: ft

NW/2.0 12684 Highway 50 121 1 of 2 244.9 / 9.95 **EHS Bolton ON L7E 1L9**

> X: Y:

20050504015 McEwan Drive West Order No: Nearest Intersection: Town of Caledon Municipality:

Status:

Report Type:

Report Date: 5/12/2005 Date Received: 5/4/2005

Previous Site Name: Lot/Building Size:

Additional Info Ordered: Fire Insur. Maps and/or Site Plans; Aerials Photos and/or Topographical Maps

121 2 of 2 NW/2.0 244.9 / 9.95 12684 Highway 50 **EHS Bolton ON**

20110711010 Order No:

Status: С

Custom Report Report Type: Report Date: 7/15/2011

Date Received: 7/11/2011 10:18:04 AM

Previous Site Name: Lot/Building Size:

Nearest Intersection:

Municipality:

Client Prov/State:

Search Radius (km):

ON

0.25 -79.713282

43.86147

Client Prov/State: ON Search Radius (km): 0.25 -79.713441 X: Y: 43.861438

Additional Info Ordered:

1 of 1 SE/16.3 229.9 / -5.05 lot 2 con 7 122 **WWIS** ON

4900362 Data Entry Status: Well ID:

Construction Date:

Primary Water Use: Domestic Sec. Water Use:

Final Well Status: Water Supply

Water Type: Casing Material: Audit No:

Tag:

Construction Method:

Elevation (m): Elevation Reliability: Depth to Bedrock: Well Depth:

Overburden/Bedrock:

Data Src:

Date Received: 8/16/1954 Selected Flag: Yes Abandonment Rec:

Contractor: 3512 Form Version: 1 Owner:

Street Name:

PEEL County:

Municipality: CALEDON TOWN (ALBION)

Order No: 20200206257

Site Info:

Lot: 002 Concession: 07 CON Concession Name:

Pump Rate: Easting NAD83: Static Water Level: Northing NAD83:

Flowing (Y/N):
Flow Rate:
UTM Reliability:
Clear/Cloudy:

Bore Hole Information

Bore Hole ID: 10315210 **Elevation**: 230.694549

DP2BR: Elevrc:
Spatial Status: Zone: 17

 Code OB:
 0
 East83:
 604447.6

 Code OB Desc:
 Overburden
 North83:
 4856326

Open Hole: Org CS:
Cluster Kind: UTMRC:

Date Completed: 8/7/1954 UTMRC Desc: unknown UTM

Remarks: Location Method: p9
Elevrc Desc:

Overburden and Bedrock

Location Source Date: Improvement Location Source: Improvement Location Method: Source Revision Comment: Supplier Comment:

Materials Interval

Formation ID: 932029739

 Layer:
 4

 Color:
 3

 General Color:
 BLUE

 Mat1:
 05

 Most Common Material:
 CLAY

Mat2:

Other Materials:

Mat3:

Other Materials:

Formation Top Depth: 78
Formation End Depth: 151
Formation End Depth UOM: ft

Overburden and Bedrock

Materials Interval

Formation ID: 932029737

 Layer:
 2

 Color:
 3

 General Color:
 BLUE

 Mat1:
 05

 Most Common Material:
 CLAY

Mat2:

Other Materials:

Mat3:

Other Materials:

Formation Top Depth: 15
Formation End Depth: 61
Formation End Depth UOM: ft

Overburden and Bedrock

Materials Interval

Formation ID: 932029736

Layer: 1 **Color:** 5

General Color: YELLOW
Mat1: 05
Most Common Meterial: CLAY

Most Common Material:

CLAY

Mat2:

Other Materials:

Mat3: Other Materials:

Formation Top Depth: 0
Formation End Depth: 15
Formation End Depth UOM: ft

Overburden and Bedrock

Materials Interval

Formation ID: 932029740

Layer: 5

Color: General Color:

General Color:

Mat1: 11
Most Common Material: GRAVEL

Mat2:

Other Materials:

Mat3:

Other Materials:

Formation Top Depth: 151
Formation End Depth: 157
Formation End Depth UOM: ft

Overburden and Bedrock

Materials Interval

Formation ID: 932029738

Layer: 3

Color:

General Color:

Mat1: 14

Most Common Material: HARDPAN

Mat2:

Other Materials:

Mat3:

Other Materials:

Formation Top Depth: 61
Formation End Depth: 78
Formation End Depth UOM: ft

Method of Construction & Well

<u>Use</u>

Method Construction ID:

Method Construction Code:

Method Construction: Cable Tool

Other Method Construction:

Pipe Information

Pipe ID: 10863780

Casing No:

Comment: Alt Name:

DB Number of Direction/ Elev/Diff Site Map Key Records Distance (m) (m) Construction Record - Casing 930521299 Casing ID: Layer: Material: STEEL Open Hole or Material: Depth From: 157 Depth To: Casing Diameter: 5 Casing Diameter UOM: inch ft Casing Depth UOM: Results of Well Yield Testing Pump Test ID: 994900362 Pump Set At: Static Level: 106 Final Level After Pumping: 136 Recommended Pump Depth: Pumping Rate: 4 Flowing Rate: Recommended Pump Rate: ft Levels UOM: Rate UOM: GPM Water State After Test Code: Water State After Test: **CLEAR** Pumping Test Method: **Pumping Duration HR: Pumping Duration MIN:** Flowing: Ν Water Details 933788316 Water ID: Layer: Kind Code: **FRESH** Kind: Water Found Depth: 157 Water Found Depth UOM: ft 123 1 of 1 WNW/138.0 243.8 / 8.93 10 McEwan Drive **EHS Bolton ON L7E 1H1** Order No: 20130809100 Nearest Intersection: Status: С Municipality: Report Type: Site Report Client Prov/State: VA Search Radius (km): Report Date: 14-AUG-13 .001 09-AUG-13 -79.714528 Date Received: X: **Y**: Previous Site Name: 43.8606 Lot/Building Size: Additional Info Ordered: 124 1 of 2 WNW/230.0 241.9 / 6.95 SUN GLO HOUSEHOLD PRODUCTS INC SCT 21 LORING CRT UNIT 4-5 **BOLTON ON L7E 1H5** 1979 Established: 4250 Plant Size (ft2):

Order No: 20200206257

Employment:

10

Elev/Diff DB Map Key Number of Direction/ Site Records Distance (m) (m)

HOUSEFURNISHINGS, EXCEPT CURTAINS AND DRAPERIES Description:

SIC/NAICS Code:

Description: SPECIALTY CLEANING, POLISHING, AND SANITATION PREPARATIONS

SIC/NAICS Code: 2842

Description: PLASTICS PRODUCTS, NOT ELSEWHERE CLASSIFIED

SIC/NAICS Code:

ABRASIVE PRODUCTS Description:

SIC/NAICS Code: 3291

BROOMS AND BRUSHES Description:

SIC/NAICS Code: 3991

> 124 2 of 2 WNW/230.0 241.9 / 6.95 JOBAL-MACHINING (OUT OF BUSINESS) 22-457

21 LORING COURT **BOLTON ON L7E 1H5**

PO Box No:

Choice of Contact:

Phone No Admin:

Country:

Co Admin:

GEN

ON1430600 Generator No:

Status:

92,93,94,95,96,97,98

Approval Years: Contam. Facility: MHSW Facility:

3259 SIC Code:

SIC Description: OTHER VEHICLE ACCES.

Detail(s)

Waste Class: 213

Waste Class Desc: PETROLEUM DISTILLATES

125 1 of 1 NW/127.1 244.9 / 9.95 50 McEwan Drive East **EHS Bolton ON L7E 2Y3**

20190529193 Order No:

Status: C

Report Type: Site Report 30-MAY-19 Report Date: 29-MAY-19 Date Received:

Previous Site Name: Lot/Building Size: Additional Info Ordered: Nearest Intersection: Municipality:

Client Prov/State: ON Search Radius (km): .001 -79.712188 X: Y: 43.862653

126 1 of 1 SE/8.2 229.9 / -5.05 lot 1 con 7 **WWIS**

Well ID: 4903812

Construction Date:

Primary Water Use: Domestic

Sec. Water Use:

Final Well Status: Water Supply

Water Type: Casing Material: Audit No: Tag:

Construction Method: Elevation (m):

Elevation Reliability: Depth to Bedrock: Well Depth:

Data Entry Status:

Data Src:

4/28/1972 Date Received: Selected Flag: Yes Abandonment Rec: Contractor: 5206

Form Version: Owner: Street Name:

County:

CALEDON TOWN (ALBION) Municipality:

Order No: 20200206257

1

Site Info:

Lot: 001 Concession: 07

Overburden/Bedrock:

Pump Rate: Static Water Level: Flowing (Y/N): Flow Rate: Concession Name: Easting NAD83: Northing NAD83:

Zone:

UTM Reliability:

Bore Hole Information

Bore Hole ID: 10318643

DP2BR: Spatial Status:

Clear/Cloudy:

on Status:

Code OB:

Code OB Desc: Overburden

Open Hole: Cluster Kind:

Date Completed: 4/25/1972

Remarks:

Elevrc Desc:

Location Source Date:

Improvement Location Source: Improvement Location Method: Source Revision Comment:

Supplier Comment:

Overburden and Bedrock

Materials Interval

Formation ID: 932043174

 Layer:
 3

 Color:
 2

 General Color:
 GREY

 Mat1:
 05

 Most Common Material:
 CLAY

Mat2:

Other Materials:

Mat3:

Other Materials:

Formation Top Depth: 94
Formation End Depth: 132
Formation End Depth UOM: ft

Overburden and Bedrock

Materials Interval

Formation ID: 932043173

 Layer:
 2

 Color:
 2

 General Color:
 GREY

 Mat1:
 05

 Most Common Material:
 CLAY

 Mat2:
 11

 Other Materials:
 GRAVEL

Mat3:

Other Materials:

Formation Top Depth: 18
Formation End Depth: 94
Formation End Depth UOM: ft

Overburden and Bedrock

Materials Interval

Elevation: 230.411071

Elevrc:

Zone: 17 **East83:** 604464.6 **North83:** 4856298

Org CS:

UTMRC: 5

UTMRC Desc: margin of error : 100 m - 300 m

Order No: 20200206257

CON

Location Method: p5

Formation ID: 932043172

 Layer:
 1

 Color:
 6

 General Color:
 BROWN

 Mat1:
 05

 Most Common Material:
 CLAY

Mat2:

Other Materials:
Mat3:
Other Materials:
Formation Top Depth:
Formation End Depth:

Formation End Depth UOM:

ft

Overburden and Bedrock

Materials Interval

Formation ID: 932043176

Layer: 5

Color:

General Color:

Mat1:11Most Common Material:GRAVELMat2:09

Other Materials: MEDIUM SAND

Mat3:

Other Materials:

Formation Top Depth: 159
Formation End Depth: 163
Formation End Depth UOM: ft

Overburden and Bedrock

Materials Interval

Formation ID: 932043177

Layer: 6

Color:

General Color:

 Mat1:
 28

 Most Common Material:
 SAND

 Mat2:
 11

 Other Materials:
 GRAVEL

Other Materials: Mat3:

Other Materials:

Formation Top Depth: 163
Formation End Depth: 165
Formation End Depth UOM: ft

Overburden and Bedrock

Materials Interval

Formation ID: 932043175

Layer:

Color:

General Color:

 Mat1:
 06

 Most Common Material:
 SILT

 Mat2:
 08

Other Materials: FINE SAND

Mat3:

Other Materials:

Formation Top Depth: 132 **Formation End Depth:** 159

Formation End Depth UOM:

Method of Construction & Well

<u>Use</u>

Method Construction ID:

Method Construction Code: Method Construction:

Cable Tool

Other Method Construction:

Pipe Information

Pipe ID: 10867213

Casing No: Comment:

Alt Name:

Construction Record - Casing

Casing ID: 930526272

Layer: Material:

Open Hole or Material: STEEL

Depth From:

Depth To: 159 Casing Diameter: 7 Casing Diameter UOM: inch Casing Depth UOM:

Construction Record - Screen

Screen ID: 933359429 Layer:

050 Slot: Screen Top Depth: 159

Screen End Depth: 163 Screen Material:

Screen Depth UOM: ft Screen Diameter UOM: inch Screen Diameter:

Results of Well Yield Testing

994903812 Pump Test ID:

Pump Set At: Static Level:

92 150 Final Level After Pumping: Recommended Pump Depth: 155 6 Pumping Rate:

Flowing Rate:

Recommended Pump Rate: 6 Levels UOM: ft

Rate UOM: **GPM** Water State After Test Code: Water State After Test: **CLEAR** Pumping Test Method: 6 **Pumping Duration HR:**

Pumping Duration MIN: 0 Flowing: Ν

Draw Down & Recovery

Number of Direction/ Elev/Diff Site DB Map Key Records Distance (m) (m)

Pump Test Detail ID: 934256966 Test Type: Recovery Test Duration: 15 Test Level: 105 Test Level UOM: ft

Draw Down & Recovery

Pump Test Detail ID: 935050550 Recovery Test Type: Test Duration: 60 92 Test Level: Test Level UOM: ft

Draw Down & Recovery

934531493 Pump Test Detail ID: Recovery Test Type: Test Duration: 30 92 Test Level: Test Level UOM: ft

Draw Down & Recovery

934785632 Pump Test Detail ID: Recovery Test Type: Test Duration: 45 92 Test Level: Test Level UOM: ft

Water Details

Water ID: 933791858 Layer: 1 Kind Code: **FRESH** Kind: Water Found Depth: 159 Water Found Depth UOM: ft

1 of 1 ESE/30.4 229.9 / -5.05 lot 1 con 7 127 **WWIS** KLEINBURG ON

Owner:

Order No: 20200206257

Well ID: 7302031 Data Entry Status:

Construction Date: Data Src:

Primary Water Use: Date Received: 12/22/2017 Sec. Water Use: Selected Flag: Yes

Final Well Status: Abandoned-Other Abandonment Rec: Yes 7147 Water Type: Contractor: Casing Material: Form Version: Z271269

Tag: Street Name: 12199 HIGHWAY 50

Construction Method: County: CALEDON TOWN (ALBION) Elevation (m): Municipality:

Elevation Reliability: Site Info: 001 Lot:

Depth to Bedrock: Well Depth: Concession: 07 Overburden/Bedrock: Concession Name: CON Pump Rate: Easting NAD83:

Static Water Level: Northing NAD83: Flowing (Y/N): Zone:

Flow Rate: UTM Reliability:

Audit No:

17 604480

4856314

Order No: 20200206257

UTM83

Clear/Cloudy:

Bore Hole Information

Location Source Date: Improvement Location Source: Improvement Location Method: Source Revision Comment: Supplier Comment:

Bore Hole ID: 1006918137 **Elevation:** 230.383132

 DP2BR:
 Elevrc:

 Spatial Status:
 Zone:

 Code OB:
 East83:

 Code OB Desc:
 North83:

 Open Hole:
 Org CS:

 Cluster Kind:
 UTMRC:

Date Completed: 11/24/2017 UTMRC Desc: margin of error : 30 m - 100 m

Remarks: Location Method: wwr Elevro Desc:

Annular Space/Abandonment

Sealing Record

Plug ID: 1007093937

 Layer:
 1

 Plug From:
 0

 Plug To:
 0.3

 Plug Depth UOM:
 m

Annular Space/Abandonment

Sealing Record

Plug ID: 1007093938

 Layer:
 2

 Plug From:
 0.3

 Plug To:
 48.8

 Plug Depth UOM:
 m

Annular Space/Abandonment

Sealing Record

Plug ID: 1007093939

Layer: 3

Plug From:

Plug To: 48.8 Plug Depth UOM: m

Pipe Information

Pipe ID: 1007093930

Casing No:

Comment: Alt Name:

Construction Record - Casing

Casing ID: 1007093934

 Layer:
 1

 Material:
 1

 Open Hole or Material:
 STEEL

 Depth From:
 0

Number of Direction/ Elev/Diff Site DB Map Key Records Distance (m) (m) 48.8 Depth To: Casing Diameter: 15 Casing Diameter UOM: cm Casing Depth UOM: m Construction Record - Screen 1007093935 Screen ID:

Solution Screen Top Depth:
Screen End Depth:

Screen Material:
Screen Depth UOM:
Screen Diameter UOM:
Screen Diameter:

Water Details

Water ID: 1007093933

 Layer:
 1

 Kind Code:
 8

 Kind:
 Untested

 Water Found Depth:
 21.9

 Water Found Depth UOM:
 m

Hole Diameter

Hole ID: 1007093932

Diameter:
Depth From:
Depth To:

Hole Depth UOM: m
Hole Diameter UOM: cm

128 1 of 1 SE/226.4 230.9 / -4.05 86 Pillsworth Rd Caledon ON EHS

Order No: 20130219021

Status:

Report Type: RSC Report (Rural)
Report Date: 28-FEB-13

Date Received: 28-FEB-13

Previous Site Name: Lot/Building Size: Additional Info Ordered: Nearest Intersection:
Municipality:
Client Prov/State:
Search Radius (km):
3

X: -79.702775 *Y:* 43.850971

1 of 1 WNW/18.0 245.9 / 10.95 Queen Street South And Mcewan Drive West Bolton ON

Order No: 20120925038
Status: C
Report Type: Standard Repo

Report Type:Standard ReportReport Date:04-OCT-12Date Received:25-SEP-12

Previous Site Name: Lot/Building Size:

Additional Info Ordered: Fire Insur. Maps and/or Site Plans

Nearest Intersection:
Municipality:
Client Prov/State:
Search Radius (km):
X:
-79.713938
Y:
43.8617

erisinfo.com | Environmental Risk Information Services Order No: 20200206257

130 1 of 1 SE/74.7 229.9 / -5.05 lot 1 con 6

Well ID: 4903570

Construction Date:

Primary Water Use: Not Used

Sec. Water Use:

Final Well Status: Abandoned-Supply

Water Type: Casing Material: Audit No: Tag:

Construction Method:

Elevation (m): Elevation Reliability: Depth to Bedrock: Well Depth:

Overburden/Bedrock: Pump Rate: Static Water Level: Flowing (Y/N):

Flowing (Y/N): Flow Rate: Clear/Cloudy: Data Entry Status:

Data Src: 1

Date Received: 3/1/1971 Selected Flag: Yes Abandonment Rec:

Contractor: 1622 Form Version: 1 Owner:

Street Name:

County: PEEL

Municipality: CALEDON TOWN (ALBION)

Site Info:

 Lot:
 001

 Concession:
 06

 Concession Name:
 CON

Easting NAD83: Northing NAD83: Zone: UTM Reliability:

Bore Hole Information

Bore Hole ID: 10318404 **DP2BR:** 156

Spatial Status:

Code OB:

Code OB Desc: Bedrock

Open Hole:

Cluster Kind:

Date Completed: 9/29/1970

Remarks: Elevrc Desc:

Location Source Date:

Improvement Location Source: Improvement Location Method: Source Revision Comment:

Supplier Comment:

Elevation: 230.596893

Elevrc:

Zone: 17 **East83:** 604394.6 **North83:** 4856223

Org CS:

UTMRC:

UTMRC Desc: margin of error : 30 m - 100 m

Order No: 20200206257

Location Method: p4

Overburden and Bedrock

Materials Interval

Formation ID: 932042185

Layer: 1

Color:

General Color:

Mat1: 02

Most Common Material: TOPSOIL

Mat2:

Other Materials:

Mat3:

Other Materials:

Formation Top Depth: 0
Formation End Depth: 1
Formation End Depth UOM: ft

Overburden and Bedrock

Materials Interval

Formation ID: 932042189

Map Key Number of Records Direction/ Elev/Diff Site DB

Layer: 5

 Layer:
 5

 Color:
 3

 General Color:
 BLUE

 Mat1:
 17

 Most Common Material:
 SHALE

Mat2:

Other Materials:

Mat3:

Other Materials:
Formation Top Depth: 156
Formation End Depth: 178
Formation End Depth UOM: ft

Overburden and Bedrock

Materials Interval

Formation ID: 932042187

 Layer:
 3

 Color:
 3

 General Color:
 BLUE

 Mat1:
 05

 Most Common Material:
 CLAY

Mat2:

Other Materials:

Mat3:

Other Materials:
Formation Top Depth: 39
Formation End Depth: 149
Formation End Depth UOM: ft

Overburden and Bedrock

Materials Interval

Formation ID: 932042186

 Layer:
 2

 Color:
 6

 General Color:
 BROWN

Mat1: 05
Most Common Material: CLAY

Mat2:

Other Materials:

Mat3:

Other Materials:
Formation Top Depth: 1
Formation End Depth: 39
Formation End Depth UOM: ft

Overburden and Bedrock

Materials Interval

Formation ID: 932042188

Layer: 4

Color:

General Color:

Mat1: 14

Most Common Material: HARDPAN

Mat2:

Other Materials:

Mat3:

Other Materials:

Formation Top Depth: 149
Formation End Depth: 156
Formation End Depth UOM: ft

Number of Direction/ Elev/Diff Site DB Map Key

Records

Distance (m)

(m)

Method of Construction & Well

Method Construction ID: Method Construction Code:

Cable Tool Method Construction:

Other Method Construction:

Pipe Information

Pipe ID: 10866974 Casing No:

Comment: Alt Name:

Construction Record - Casing

930525917 Casing ID:

Layer:

Material:

Open Hole or Material:

Depth From: Depth To:

Casing Diameter: 5 Casing Diameter UOM: inch Casing Depth UOM: ft

Water Details

933791605 Water ID: Layer: 1 Kind Code: SALTY Kind: Water Found Depth: 170

Water Found Depth UOM:

1 of 1 ESE/43.7 229.9 / -5.05 12199 HIGHWAY 50 131 HINC **BOLTON ON**

FS INC 0801-00038 External File Num: Fuel Occurrence Type: Pipeline Strike Date of Occurrence: 12/14/2007 Natural Gas Fuel Type Involved:

Status Desc: Completed - Causal Analysis(End) Job Type Desc: Incident/Near-Miss Occurrence (FS) Oper. Type Involved: Construction Site (pipeline strike)

ft

Service Interruptions: Yes Nο Property Damage:

Fuel Life Cycle Stage: Transmission, Distribution and Transportation

Root Cause: Equipment/Material/Component:No Procedures:No Maintenance:No Design:No Training:No Root Cause:

Management:No Human Factors:Yes

Reported Details:

Gaseous Fuel Fuel Category: Occurrence Type: Incident

Industry Stakeholder (Licensee/Registration/Certificate Holder, Facility Owner, etc.) Affiliation:

County Name:

Approx. Quant. Rel: Nearby body of water: Enter Drainage Syst.: Approx. Quant. Unit: **Environmental Impact:** Records Distance (m) (m)

1 of 1 SE/17.2 229.9 / -5.05 132 **WWIS BOLTON ON**

7231571 Well ID:

Construction Date: Monitoring and Test Hole Primary Water Use:

Sec. Water Use:

Final Well Status: Test Hole

Water Type: Casing Material:

Audit No: Z196685 A174730 Tag:

Construction Method: Elevation (m): Elevation Reliability: Depth to Bedrock: Well Depth: Overburden/Bedrock:

Pump Rate: Static Water Level: Flowing (Y/N):

Flow Rate: Clear/Cloudy: Data Entry Status:

Data Src:

11/12/2014 Date Received:

Selected Flag: Yes

Abandonment Rec:

Contractor: 7241 Form Version: 7

Owner:

Street Name: **HWY 50** County: PEEL

Municipality: CALEDON TOWN (ALBION)

Site Info: Lot: Concession: Concession Name: Easting NAD83: Northing NAD83:

Zone:

UTM Reliability:

Bore Hole Information

Bore Hole ID: 1005216919

DP2BR: Spatial Status: Code OB: Code OB Desc: Open Hole: Cluster Kind:

10/16/2014 Date Completed:

Remarks: Elevrc Desc:

Location Source Date:

Improvement Location Source: Improvement Location Method: Source Revision Comment:

Supplier Comment:

Elevation: 230.402389

Elevrc:

Zone: 17 East83: 604441 North83: 4856258 Org CS: UTM83 **UTMRC**: 4

margin of error: 30 m - 100 m **UTMRC Desc:**

Order No: 20200206257

Location Method:

Overburden and Bedrock

Materials Interval

1005299714 Formation ID:

2 Layer: Color: 6 General Color: **BROWN** Mat1: 05 Most Common Material: CLAY Mat2: 06 Other Materials: SILT Mat3: 66 Other Materials: DENSE Formation Top Depth: 0.3 Formation End Depth: 3.1 Formation End Depth UOM: m

Overburden and Bedrock

Materials Interval

1005299713 Formation ID:

Layer: Color: 6 **BROWN** General Color: Mat1: 02 Most Common Material: **TOPSOIL**

Mat2:

Other Materials:

Mat3: 85 Other Materials: SOFT Formation Top Depth: 0 0.3 Formation End Depth: Formation End Depth UOM: m

Overburden and Bedrock

Materials Interval

Formation ID: 1005299715

Layer: 3 Color: 2 **GREY** General Color: 05 Mat1: Most Common Material: CLAY 06 Mat2: Other Materials: SILT Mat3: 66 Other Materials: **DENSE** Formation Top Depth: 3.1 Formation End Depth: 6.1 Formation End Depth UOM: m

Annular Space/Abandonment

Sealing Record

1005299724 Plug ID:

Layer: 2 Plug From: 2.74 Plug To: 6.1 Plug Depth UOM: m

Annular Space/Abandonment

Sealing Record

Plug ID: 1005299723

Layer: 1 Plug From: 0 2.74 Plug To: Plug Depth UOM:

Method of Construction & Well

<u>Use</u>

Method Construction ID: **Method Construction Code:**

Direct Push Method Construction:

Other Method Construction:

Pipe Information

1005299712 Pipe ID:

Casing No: 0

Comment: Alt Name:

Construction Record - Casing

Casing ID: 1005299718

Layer: 1 Material: 5

Open Hole or Material:PLASTICDepth From:0.91Depth To:3.1Casing Diameter:3.8Casing Diameter UOM:cmCasing Depth UOM:m

Construction Record - Screen

Screen ID: 1005299719

 Layer:
 1

 Slot:
 10

 Screen Top Depth:
 3.1

 Screen End Depth:
 6.1

 Screen Material:
 5

 Screen Depth UOM:
 m

 Screen Diameter UOM:
 cm

 Screen Diameter:
 4.45

Hole Diameter

 Hole ID:
 1005299716

 Diameter:
 8.89

 Depth From:
 0

 Depth To:
 6.1

 Hole Depth UOM:
 m

 Hole Diameter UOM:
 cm

133 1 of 1 ESE/240.5 229.9 / -5.05 lot 29 con 11 WW/S

Site Info:

Zone:

Order No: 20200206257

Well ID: 6907218 Data Entry Status:

Construction Date:Data Src:1Primary Water Use:Date Received:8/4/1964Sec. Water Use:Selected Flag:YesFinal Well Status:Abandoned-SupplyAbandonment Rec:

Final Well Status: Abandoned-Supply Abandonment Rec:
Water Type: Contractor: 1307
Casing Material: Form Version: 1

Audit No:
Owner:
Tag:
Street Name:
Construction Method:
County:
YOM Version.
Owner:
Street Name:
County:
YOM
Owner:
YOM
O

Elevation (m): VAUGHAN TOWN (VAUGHAN TWP)

 Depth to Bedrock:
 Lot:
 029

 Well Depth:
 Concession:
 11

Well Depth: Concession: 11
Overburden/Bedrock: Concession Name: CON
Pump Rate: Easting NAD83:
Static Water Level: Northing NAD83:

Flow Rate: UTM Reliability: Clear/Cloudy:

Bore Hole Information

Elevation Reliability:

Flowing (Y/N):

Bore Hole ID: 10497914

DP2BR:

Spatial Status:

Code OB:

Code OB Desc: Overburden

Open Hole:

Cluster Kind:

Date Completed: 7/16/1964

Remarks:

Elevrc Desc:

Location Source Date:

Improvement Location Source: Improvement Location Method: Source Revision Comment:

Supplier Comment:

Overburden and Bedrock

Materials Interval

Formation ID: 932737802

 Layer:
 2

 Color:
 2

 General Color:
 GREY

 Mat1:
 05

 Most Common Material:
 CLAY

Mat2:

Other Materials: Mat3: Other Materials:

Other Materials:

Formation Top Depth: 15
Formation End Depth: 70
Formation End Depth UOM: ft

Overburden and Bedrock

Materials Interval

Formation ID: 932737803

Layer: 3 **Color:** 6

General Color: BROWN Mat1: 09

Most Common Material: MEDIUM SAND

Mat2:

Other Materials:

Mat3:

Other Materials:

Formation Top Depth: 70
Formation End Depth: 75
Formation End Depth UOM: ft

Overburden and Bedrock

Materials Interval

Formation ID: 932737801

Layer: 1 **Color:** 6

General Color:BROWNMat1:02Most Common Material:TOPSOIL

Mat2: 09

Other Materials: MEDIUM SAND

Mat3:

ilevro:

Elevation: Elevro:

Zone: 17 **East83:** 604605.6 **North83:** 4856485

Org CS:

UTMRC:

UTMRC Desc: margin of error : 100 m - 300 m

229.844787

Location Method: p5

Other Materials:

Formation Top Depth: 0
Formation End Depth: 15
Formation End Depth UOM: ft

Method of Construction & Well

Use

Method Construction ID:
Method Construction Code:
Method Construction:

6
Boring

Other Method Construction:

Pipe Information

 Pipe ID:
 11046484

 Casing No:
 1

Comment: Alt Name:

Construction Record - Casing

 Casing ID:
 930810377

 Laver:
 1

ft

Layer: Material:

Open Hole or Material:

Casing Depth UOM:

Depth From: Depth To:

Casing Diameter: 30
Casing Diameter UOM: inch

134 1 of 1 WNW/48.6 245.4 / 10.46 lot 4 con 6
BOLTON ON

Well ID: 7206967 Construction Date:

Primary Water Use: Domestic

Sec. Water Use:

Sec. Water Use:

Final Well Status: Abandoned-Other

Water Type: Casing Material:

Audit No: Z174498

Tag: Construction Method: Elevation (m):

Elevation (III).
Elevation Reliability:
Depth to Bedrock:
Well Depth:

Overburden/Bedrock:

Pump Rate: Static Water Level: Flowing (Y/N):

Flow Rate: Clear/Cloudy: Form Version: 7

498

Owner:

Street Name: QUEEN ST (HWY 50)

Street Name: County:

Data Entry Status:

Abandonment Rec:

Date Received:

Selected Flag:

Contractor:

Data Src:

Municipality: CALEDON TOWN (ALBION)
Site Info:

CON

8/27/2013

Yes

Yes

3599

WWIS

Order No: 20200206257

Lot: 004
Concession: 06

Concession Name: Easting NAD83: Northing NAD83:

Zone:

UTM Reliability:

Bore Hole Information

Bore Hole ID: 1004546318 **Elevation:** 245.1221

DP2BR: Elevro:

 Spatial Status:
 Zone:
 17

 Code OB:
 East83:
 603319

North83:

Org CS:

UTMRC:

UTMRC Desc:

Location Method:

4857302

margin of error : 30 m - 100 m

Order No: 20200206257

UTM83

Code OB Desc: Open Hole: Cluster Kind:

Date Completed: 7/3/2013

Remarks: Elevrc Desc:

Location Source Date:

Improvement Location Source: Improvement Location Method: Source Revision Comment: Supplier Comment:

Annular Space/Abandonment

Sealing Record

 Plug ID:
 1005003629

 Layer:
 4

 Plug From:
 30

 Plug To:
 35

 Plug Depth UOM:
 ft

Annular Space/Abandonment

Sealing Record

Plug ID: 1005003626

 Layer:
 1

 Plug From:
 0

 Plug To:
 10

 Plug Depth UOM:
 ft

Annular Space/Abandonment

Sealing Record

Plug ID: 1005003628

 Layer:
 3

 Plug From:
 28

 Plug To:
 30

 Plug Depth UOM:
 ft

Annular Space/Abandonment

Sealing Record

Plug ID: 1005003627

 Layer:
 2

 Plug From:
 10

 Plug To:
 28

 Plug Depth UOM:
 ft

Method of Construction & Well

<u>Use</u>

Method Construction ID:
Method Construction Code:

Method Construction: Digging

Other Method Construction:

Pipe Information

Pipe ID: 1005003618

Casing No:

Comment:

Alt Name:

Construction Record - Casing

Casing ID: 1005003622

Layer: Material:

Open Hole or Material:

Depth From: -2 Depth To: 35 36 Casing Diameter: Casing Diameter UOM: inch Casing Depth UOM: ft

Construction Record - Screen

1005003623 Screen ID:

Layer: Slot:

Screen Top Depth: Screen End Depth: Screen Material:

Screen Depth UOM: ft inch Screen Diameter UOM:

Screen Diameter:

Hole Diameter

1005003620 Hole ID:

Diameter: 6 Depth From: 4 Depth To: 35 Hole Depth UOM: ft Hole Diameter UOM: inch

> 135 1 of 9 WNW/142.3 243.3 / 8.43 **CORRAUDIT CANADA LIMITED** 10 MCEWAN DR UNIT 4

> > **BOLTON ON L7E 1H1**

Established: 1980 10000 Plant Size (ft2): Employment:

--Details--

Description: COMPUTER STORAGE DEVICES

SIC/NAICS Code: 3572

INDUSTRIAL INSTRUMENTS FOR MEASUREMENT, DISPLAY, AND CONTROL OF PROCESS VARIABLES; & Description:

RELATED ITEMS

SIC/NAICS Code: 3823

Description: MEASURING AND CONTROLLING DEVICES, NOT ELSEWHERE CLASSIFIED

SIC/NAICS Code: 3829

CATHODIC TECHNOLOGY LIMITED 135 2 of 9 WNW/142.3 243.3 / 8.43 SCT

10 MCEWAN DR UNIT 4 **BOLTON ON L7E 1H1**

SCT

Order No: 20200206257

Established: 1980 Plant Size (ft2):

Map Key Number of Direction/ Elev/Diff Site DB

Records Distance (m)

--Details--

Employment:

Description: CARBON AND GRAPHITE PRODUCTS

6

SIC/NAICS Code: 3624

Description: ELECTRONIC COMPONENTS, NOT ELSEWHERE CLASSIFIED

SIC/NAICS Code: 3679

Description: INDUSTRIAL INSTRUMENTS FOR MEASUREMENT, DISPLAY, AND CONTROL OF PROCESS VARIABLES; &

RELATED ITEMS

SIC/NAICS Code: 3823

Description: MEASURING AND CONTROLLING DEVICES, NOT ELSEWHERE CLASSIFIED

(m)

SIC/NAICS Code: 3829

Description: Non-Ferrous Metal (except Aluminum) Smelting and Refining

SIC/NAICS Code: 331410

Description: Non-Ferrous Metal (except Copper and Aluminum) Rolling, Drawing, Extruding and Alloying

SIC/NAICS Code: 331490

Description: Commercial and Service Industry Machinery Manufacturing

SIC/NAICS Code: 333310

Description: Semiconductor and Other Electronic Component Manufacturing

SIC/NAICS Code: 334410

Description: Measuring, Medical and Controlling Devices Manufacturing

SIC/NAICS Code: 334512

Description: All Other Electrical Equipment and Component Manufacturing

SIC/NAICS Code: 335990

Description: PRIMARY SMELTING AND REFINING OF NONFERROUS METALS, EXCEPT COPPER AND ALUMINUM

SIC/NAICS Code: 333

Description: ROLLING, DRAWING, AND EXTRUDING OF NONFERROUS METALS, EXCEPT COPPER AND ALUMINUM

SIC/NAICS Code: 3356

Description: SERVICE INDUSTRY MACHINERY, NOT ELSEWHERE CLASSIFIED

SIC/NAICS Code: 3589

135 3 of 9 WNW/142.3 243.3 / 8.43 CORRAUDIT (CANADA) LIMITED

10 MeEurop Dr. Unit 4

10 McEwan Dr Unit 4 Bolton ON L7E 1H1

Order No: 20200206257

 Established:
 1980

 Plant Size (ft²):
 10000

 Employment:
 2

--Details--

Description: Computer and Peripheral Equipment Manufacturing

SIC/NAICS Code: 334110

Description: Measuring, Medical and Controlling Devices Manufacturing

SIC/NAICS Code: 334512

135 4 of 9 WNW/142.3 243.3 / 8.43 EAZE OUT
10 McEwan Dr Unit 4C SCT

DB Number of Direction/ Elev/Diff Site Map Key Records Distance (m) (m) **Bolton ON L7E 1H1** Established: 0000 0 Plant Size (ft2): Employment: 6 --Details--Soap and Cleaning Compound Manufacturing Description: SIC/NAICS Code: 325610 135 5 of 9 WNW/142.3 243.3 / 8.43 Golden Loaf Bakery Inc. SCT 10 McEwan Dr Unit 5 **Bolton ON L7E 1H1** Established: 1985 Plant Size (ft2): Employment: 10 --Details--Description: Commercial Bakeries and Frozen Bakery Product Manufacturing SIC/NAICS Code: 311814 6 of 9 WNW/142.3 243.3 / 8.43 EXXOFF INC. 135 GEN 10 MCEWAN DRIVE, UNIT 4C **BOLTON ON LTE 1H1** ON2603600 Generator No: PO Box No: Status: Country: Approval Years: 00,01 Choice of Contact: Contam. Facility: Co Admin: MHSW Facility: Phone No Admin: 3299 SIC Code: SIC Description: OTHER TRANS. EQUIP. Detail(s) Waste Class: 213 Waste Class Desc: PETROLEUM DISTILLATES Waste Class: Waste Class Desc: WASTE OILS & LUBRICANTS WNW/142.3 135 7 of 9 243.3 / 8.43 Golden Loaf Bakery Inc. SCT 10 McEwan Dr W Unit 5 **Bolton ON L7E 1H1** Established: 01-JUL-85 Plant Size (ft2): Employment: --Details--Commercial Bakeries and Frozen Bakery Product Manufacturing Description: SIC/NAICS Code:

Commercial Bakeries and Frozen Bakery Product Manufacturing

Order No: 20200206257

311814

Description:

SIC/NAICS Code:

Мар Кеу	Numbe Record		Direction/ Distance (m)	Elev/Diff (m)	Site	DB
135	8 of 9		WNW/142.3	243.3 / 8.43	Comco Petroleum Management Inc. 10 McEwan Drive West Unit 4 Bolton ON LTE 1H1	GEN
Generator N	lo:	ON4265	870		PO Box No:	
Status: Approval Years:		07,08			Country: Choice of Contact:	
Contam. Fa	cility:	01,00			Co Admin:	
MHSW Facil SIC Code:	lity:	337126			Phone No Admin:	
SIC Descrip	tion:	0020	Household Furniture	e (except Wood a	and Upholstered) Manufacturing	
<u>Detail(s)</u>						
Waste Class Waste Class			252 WASTE OILS & LU	BRICANTS		
Waste Class: Waste Class Desc:			251 OIL SKIMMINGS &	SLUDGES		
135	9 of 9		WNW/142.3	243.3 / 8.43	Comco Petroleum Management Inc. 10 McEwan Drive West Unit 4 Bolton ON L7E 1H1	GEN
Generator N	lo:	ON4265	870		PO Box No:	
Status:	ears.	2009			Country: Choice of Contact:	
Contam. Fac	Approval Years: Contam. Facility: MHSW Facility: SIC Code: SIC Description:				Co Admin:	
SIC Code:			Household Furniture	e (except Wood a	Phone No Admin: and Upholstered) Manufacturing	
Detail(s)						
			0-1			
Waste Class Waste Class			251 OIL SKIMMINGS &	SLUDGES		
Waste Class: Waste Class Desc:			252 WASTE OILS & LU	BRICANTS		
136	1 of 3		SE/44.2	229.9 / -5.05	PETRO V PLUS LTD. 12182 REGIONAL RD 50 BOLTON ON L7E 1M1	FST
Instance No			64742584			
Cont Name: Instance Ty			FS Liquid Fuel Tanl			
Fuel Type:	he.		Gasoline	`		
Status:			Active			
Capacity: Tank Materi	al:		100000 Fiberglass (FRP)			
Corrosion F	Protection:		Fiberglass			
Tank Type: Install Year:	•		Double Wall UST 2016			
Parent Facility Type: Facility Type:			FS Gasoline Station FS Liquid Fuel Tank			
136	2 of 3		SE/44.2	229.9 / -5.05	PETRO V PLUS LTD. 12182 REGIONAL RD 50 BOLTON ON L7E 1M1	FST

Number of Elev/Diff Site DB Map Key Direction/ Records Distance (m) (m)

Instance No: 64742585

Cont Name:

Instance Type: FS Liquid Fuel Tank

Fuel Type: Gasoline Status: Active 50000 Capacity:

Fiberglass (FRP) Tank Material: **Corrosion Protection:** Fiberglass Double Wall UST Tank Type:

Install Year:

FS Gasoline Station - Self Serve Parent Facility Type:

FS Liquid Fuel Tank Facility Type:

E-mail

Natural Gas

2016/12/12

3 of 3 SE/44.2 229.9 / -5.05 12182 HWY 50, BOLTON 136 **PINC** ON

Enforce Policy:

Public Relation:

Pipe Material:

Depth:

PSIG:

Pipeline System:

Attribute Category:

Regulator Location:

Yes

FS-Perform P-line Inc Invest

Incident ID:

Health Impact: 1992770 Incident No: Environment Impact: FS-Pipeline Incident Type: Property Damage: No Pipeline Damage Reason Est Service Interupt: Status Code:

Fuel Occurrence Tp:

Fuel Type:

Tank Status: RC Established 6470813 Task No:

Spills Action Centre: Method Details:

Fuel Category:

Date of Occurrence:

Occurrence Start

Date: **Operation Type:**

Pipeline Type: Regulator Type:

12182 HWY 50, BOLTON - PIPELINE HIT 1/2" Summary: AMANDA SEXTON - ENBRIDGE

Reported By: Affiliation:

Occurrence Desc:

Damage Reason: Notes:

137

1 of 1

Order No: 20131210034

Status: С

Standard Report Report Type: 19-DEC-13 Report Date: Date Received: 10-DEC-13

Previous Site Name: Lot/Building Size: Additional Info Ordered: Nearest Intersection: Municipality:

245.5 / 10.63

Notification to one call center made but not sufficient

Client Prov/State: ON Search Radius (km): .25

12700 50 Hwy

Caledon ON L7E1L9

X: -79.714392 Y: 43.861677

138 1 of 1 SE/57.6 229.9 / -5.05

WNW/45.6

BOLTON ON

Data Entry Status: Data Src:

Date Received: 11/12/2014 Selected Flag: Yes

Abandonment Rec:

Primary Water Use: Monitoring and Test Hole 0

7231573

Sec. Water Use: Final Well Status:

Test Hole

erisinfo.com | Environmental Risk Information Services

433

Construction Date:

Well ID:

Order No: 20200206257

EHS

WWIS

Water Type: Casing Material:

Audit No: Z196687 **Tag:** A174746

Construction Method: Elevation (m): Elevation Reliability: Depth to Bedrock: Well Depth: Overburden/Bedrock:

Overburden/Bedroc Pump Rate: Static Water Level: Flowing (Y/N): Flow Rate: Clear/Cloudy: Contractor: 7241 Form Version: 7

Owner:

Street Name:HWY 50County:PEELMunicipality:CALEDON TOWN (ALBION)

Municipality: Site Info:

Lot: Concession: Concession Name: Easting NAD83: Northing NAD83:

Zone:

UTM Reliability:

Bore Hole Information

Bore Hole ID: 1005216967

DP2BR: Spatial Status: Code OB: Code OB Desc: Open Hole: Cluster Kind:

Date Completed: 10/16/2014

Remarks: Elevrc Desc:

Location Source Date:

Improvement Location Source: Improvement Location Method: Source Revision Comment: Supplier Comment:

Overburden and Bedrock

Materials Interval

Formation ID: 1005299742

Layer: 3 Color: General Color: **GREY** Mat1: 05 Most Common Material: CLAY 06 Mat2: Other Materials: SILT Mat3: 66 Other Materials: **DENSE** Formation Top Depth: 3.1 Formation End Depth: 6.1 Formation End Depth UOM: m

Overburden and Bedrock

Materials Interval

Formation ID: 1005299741

 Layer:
 2

 Color:
 6

 General Color:
 BROWN

 Mat1:
 05

 Most Common Material:
 CLAY

 Mat2:
 06

 Other Materials:
 SILT

Elevation: 230.343032

Elevrc:
Zone: 17
East83: 604427
North83: 4856215
Org CS: UTM83
UTMRC: 4

UTMRC Desc: margin of error: 30 m - 100 m

Order No: 20200206257

Location Method: ww

66

Mat3:

Other Materials:DENSEFormation Top Depth:0.3Formation End Depth:3.1Formation End Depth UOM:m

Overburden and Bedrock Materials Interval

Formation ID: 1005299740

 Layer:
 1

 Color:
 6

 General Color:
 BROWN

 Mat1:
 02

 Most Common Material:
 TOPSOIL

Mat2:

Other Materials:

 Mat3:
 85

 Other Materials:
 SOFT

 Formation Top Depth:
 0

 Formation End Depth:
 0.3

 Formation End Depth UOM:
 m

Annular Space/Abandonment

Sealing Record

Plug ID: 1005299750

 Layer:
 1

 Plug From:
 0

 Plug To:
 2.74

 Plug Depth UOM:
 m

Annular Space/Abandonment

Sealing Record

Plug ID: 1005299751

 Layer:
 2

 Plug From:
 2.74

 Plug To:
 6.1

 Plug Depth UOM:
 m

Method of Construction & Well

<u>Use</u>

Method Construction ID: Method Construction Code:D

Method Construction: Direct Push

Other Method Construction:

Pipe Information

Pipe ID: 1005299739

Casing No: 0

Comment: Alt Name:

Construction Record - Casing

Casing ID: 1005299745

Layer: 1 Material: 5

Open Hole or Material: PLASTIC

Map Key	Number Records		Elev/Diff (m)	Site		DB
Depth From: Depth To: Casing Diame Casing Diame Casing Depth	eter UOM:	0.91 3.1 3.8 cm m				
Construction	Record - S	<u>Screen</u>				
Screen ID: Layer: Slot: Screen Top I Screen End I Screen Mater Screen Depth Screen Diame	Depth: rial: n UOM: eter UOM:	1005299746 1 10 3.1 6.1 5 m cm 4.45				
Hole Diamete	<u>er</u>					
Hole ID: Diameter: Depth From: Depth To: Hole Depth U Hole Diamete		1005299743 8.89 0 6.1 m cm				
<u>139</u>	1 of 1	SE/17.3	229.9 / -5.05	BOLTON ON		wwis
Well ID: Construction Primary Wates Sec. Water U Final Well Sta Water Type: Casing Mater Audit No: Tag: Construction Elevation (m) Elevation Rel Depth to Bed Well Depth: Overburden/I Pump Rate: Static Water Flowing (Y/N, Flow Rate: Clear/Cloudy	er Use: se: se: atus: rial: Method: liability: lrock: Bedrock: Level:	7231572 Monitoring and Test Hole 0 Test Hole Z196686 A174745		Data Entry Status: Data Src: Date Received: Selected Flag: Abandonment Rec: Contractor: Form Version: Owner: Street Name: County: Municipality: Site Info: Lot: Concession: Concession Name: Easting NAD83: Northing NAD83: Zone: UTM Reliability:	11/12/2014 Yes 7241 7 HWY 50 PEEL CALEDON TOWN (ALBION)	
Bore Hole Int	formation					
Bore Hole ID: DP2BR: Spatial Statu: Code OB: Code OB Des Open Hole: Cluster Kind:	s: sc:	1005216964		Elevation: Elevrc: Zone: East83: North83: Org CS: UTMRC:	230.187393 17 604460 4856239 UTM83 4	
Date Comple Remarks:	ted:	10/16/2014		UTMRC Desc: Location Method:	margin of error : 30 m - 100 m wwr	

Elevrc Desc:

Location Source Date:

Improvement Location Source: Improvement Location Method: Source Revision Comment: Supplier Comment:

Overburden and Bedrock

Materials Interval

Formation ID: 1005299726

 Layer:
 1

 Color:
 6

 General Color:
 BROWN

 Mat1:
 02

 Most Common Material:
 TOPSOIL

Mat2:

Other Materials:

Mat3:85Other Materials:SOFTFormation Top Depth:0Formation End Depth:0.3Formation End Depth UOM:m

Overburden and Bedrock

Materials Interval

Formation ID: 1005299727

Layer: 2 Color: **BROWN** General Color: Mat1: 05 Most Common Material: CLAY Mat2: 06 Other Materials: SILT Mat3: 66 **DENSE** Other Materials: Formation Top Depth: 0.3 Formation End Depth: 3.1 Formation End Depth UOM: m

Overburden and Bedrock

Materials Interval

Formation ID: 1005299728

Layer: 3 Color: 2 General Color: **GREY** 05 Mat1: CLAY Most Common Material: Mat2: 06 Other Materials: SILT Mat3: 66 Other Materials: **DENSE** Formation Top Depth: 3.1 Formation End Depth: 5.18 Formation End Depth UOM:

Annular Space/Abandonment

Sealing Record

Plug ID: 1005299737

 Layer:
 2

 Plug From:
 1.83

 Plug To:
 5.18

 Plug Depth UOM:
 m

Annular Space/Abandonment

Sealing Record

Plug ID: 1005299738

Layer: 3

Plug From: Plug To:

Plug Depth UOM: m

Annular Space/Abandonment

Sealing Record

Plug ID: 1005299736

 Layer:
 1

 Plug From:
 0

 Plug To:
 1.83

 Plug Depth UOM:
 m

Method of Construction & Well

<u>Use</u>

Method Construction ID: Method Construction Code:

Method Construction: Direct Push

Other Method Construction:

Pipe Information

Pipe ID: 1005299725

Casing No:

Comment: Alt Name:

Construction Record - Casing

Casing ID: 1005299731

Layer: 1

Material:5Open Hole or Material:PLASTICDepth From:0.91Depth To:2.13Casing Diameter:3.8

Casing Diameter UOM: cm
Casing Depth UOM: m

Construction Record - Screen

Screen ID: 1005299732

 Layer:
 1

 Slot:
 10

 Screen Top Depth:
 2.13

 Screen End Depth:
 5.18

 Screen Material:
 5

 Screen Depth UOM:
 m

 Screen Diameter UOM:
 cm

 Screen Diameter:
 4.45

Number of Direction/ Elev/Diff Site DB Map Key Distance (m) (m)

Records

Hole Diameter

Hole ID: 1005299729 Diameter: 8.89 Depth From: 0 Depth To: 5.18 Hole Depth UOM: m Hole Diameter UOM: cm

140 1 of 4 SE/160.5 229.9 / -5.05 86 Pillsworth Road **EHS**

Nearest Intersection:

Municipality:

Bolton ON L7E 4G8

20101224018 Order No: Status: C

Standard Report Report Type:

Date Received: 12/24/2010 1:57:57 PM

Previous Site Name: Lot/Building Size:

Client Prov/State: ON Report Date: 1/11/2011 Search Radius (km): 0.25 X: -79.702099 43.850374 Y:

Additional Info Ordered:

2 of 4 SE/160.5 229.9 / -5.05 86 Pillsworth Road 140 **EHS** Caledon ON

20141007006 Order No:

Status: C

Report Type: **Custom Report** 10-OCT-14 Report Date: Date Received: 07-OCT-14

Previous Site Name: Lot/Building Size: Additional Info Ordered: Nearest Intersection: Municipality:

Client Prov/State: ON Search Radius (km): .25

X: -79.703411 43.848266 Y:

140 3 of 4 SE/160.5 229.9 / -5.05 86 Pillsworth Rd **EHS** Caledon ON L7E4G8

Order No: 20140206022 Status:

Report Type: Custom Report Report Date: 07-FEB-14 Date Received: 06-FEB-14

Previous Site Name: Lot/Building Size: Additional Info Ordered: Nearest Intersection: Municipality: ON Client Prov/State: Search Radius (km): .25

-79.702807 X: Y: 43.848474

Order No: 20200206257

140 4 of 4 SE/160.5 229.9 / -5.05 86 Pillsworth Road **EHS** Caledon ON L7E 1M6

Order No: 20180118230 Nearest Intersection: Municipality: Status:

Report Type: **Custom Report** Client Prov/State: MD Report Date: 24-JAN-18 Search Radius (km): 25

18-JAN-18 -79.702883 Date Received: X: Previous Site Name: 43.84842 Lot/Building Size:

Additional Info Ordered: Fire Insur. Maps and/or Site Plans; Topographic Maps; City Directory; Aerial Photos

141 1 of 1 ESE/33.2 228.9 / -6.04 lot 1 con 7 ON WWIS

Well ID: 4904567

Construction Date:
Primary Water Use: Domestic

Sec. Water Use: 0

Final Well Status: Water Supply

Water Type: Casing Material: Audit No: Tag:

Construction Method: Elevation (m):

Elevation Reliability: Depth to Bedrock: Well Depth:

Overburden/Bedrock: Pump Rate: Static Water Level: Flowing (Y/N): Flow Rate: Data Entry Status:

Data Src:

Date Received: 1/24/1975
Selected Flag: Yes
Abandonment Rec:
Contractor: 3561

Contractor: Form Version: Owner: Street Name:

County: PEE

Municipality: CALEDON TOWN (ALBION)

1

Site Info:

 Lot:
 001

 Concession:
 07

 Concession Name:
 CON

Easting NAD83: Northing NAD83: Zone: UTM Reliability:

Bore Hole Information

Bore Hole ID: 10319349

DP2BR: Spatial Status:

Clear/Cloudy:

Code OB:

Code OB Desc: Overburden

Open Hole: Cluster Kind:

Date Completed: 10/15/1974

Remarks: Elevrc Desc:

Location Source Date:

Improvement Location Source: Improvement Location Method: Source Revision Comment: Supplier Comment:

Overburden and Bedrock

Materials Interval

Formation ID: 932046252

Layer: 7

Color:

General Color:

Mat1: 08

Most Common Material: FINE SAND

Mat2:

Other Materials:

Mat3:

Other Materials:

Formation Top Depth: 156
Formation End Depth: 157
Formation End Depth UOM: ft

Overburden and Bedrock

Materials Interval

Elevrc:

Zone: 17

East83: 604517.6 **North83:** 4856281

Org CS:

Elevation:

UTMRC: 4

UTMRC Desc: margin of error : 30 m - 100 m

229.747985

Order No: 20200206257

Location Method:

Formation ID: 932046248

 Layer:
 3

 Color:
 3

 General Color:
 BLUE

 Mat1:
 05

 Most Common Material:
 CLAY

Mat2:

Other Materials:
Mat3:
Other Materials:

Formation Top Depth: 30
Formation End Depth: 100
Formation End Depth UOM: ft

Overburden and Bedrock

Materials Interval

Formation ID: 932046247

 Layer:
 2

 Color:
 6

 General Color:
 BROWN

Mat1: 05
Most Common Material: CLAY

Mat2:

Other Materials:

Mat3:

Other Materials:

Formation Top Depth: 2
Formation End Depth: 30
Formation End Depth UOM: ft

Overburden and Bedrock

Materials Interval

Formation ID: 932046250

 Layer:
 5

 Color:
 3

 General Color:
 BLUE

 Mat1:
 05

 Most Common Material:
 CLAY

 Mat2:
 28

 Other Materials:
 SAND

Mat3:

Other Materials:

Formation Top Depth: 150
Formation End Depth: 155
Formation End Depth UOM: ft

Overburden and Bedrock

Materials Interval

Formation ID: 932046249

 Layer:
 4

 Color:
 3

 General Color:
 BLUE

 Mat1:
 05

 Most Common Material:
 CLAY

 Mat2:
 12

 Other Materials:
 STONES

Mat3:

Other Materials:

Formation Top Depth: 100 Formation End Depth: 150

Formation End Depth UOM:

Overburden and Bedrock

Materials Interval

Formation ID: 932046246

ft

ft

CLAY

Layer:

Color: General Color:

Mat1: **TOPSOIL** Most Common Material:

Mat2:

Other Materials:

Mat3:

Other Materials: 0 Formation Top Depth: Formation End Depth: 2

Formation End Depth UOM:

Overburden and Bedrock

Materials Interval

Formation ID: 932046251

6 Layer: Color: General Color: WHITE Mat1: 28 SAND Most Common Material: Mat2: 05

Mat3:

Other Materials:

Other Materials:

155 Formation Top Depth: Formation End Depth: 156 Formation End Depth UOM: ft

Method of Construction & Well

<u>Use</u>

Method Construction ID: **Method Construction Code:**

Method Construction: Cable Tool

Other Method Construction:

Pipe Information

10867919 Pipe ID:

Casing No:

Comment: Alt Name:

Construction Record - Casing

Casing ID: 930527204

Layer: Material: STEEL Open Hole or Material:

Depth From:

157 Depth To: Casing Diameter: 7 Casing Diameter UOM: inch Casing Depth UOM: ft

Results of Well Yield Testing

Pump Test ID: 994904567

Pump Set At:

Static Level: 62
Final Level After Pumping: 100
Recommended Pump Depth: 156
Pumping Rate: 10
Flowing Rate: Recommended Pump Rate: 5

Levels UOM: ft
Rate UOM: GPM
Water State After Test Code: 1
Water State After Test: CLEAR
Pumping Test Method: 2
Pumping Duration HR: 12
Pumping Duration MIN: 0
Flowing: N

Draw Down & Recovery

 Pump Test Detail ID:
 935044012

 Test Type:
 Recovery

 Test Duration:
 60

 Test Level:
 62

 Test Level UOM:
 ft

Draw Down & Recovery

 Pump Test Detail ID:
 934259179

 Test Type:
 Recovery

 Test Duration:
 15

 Test Level:
 62

 Test Level UOM:
 ft

Draw Down & Recovery

 Pump Test Detail ID:
 934787837

 Test Type:
 Recovery

 Test Duration:
 45

 Test Level:
 62

 Test Level UOM:
 ft

Draw Down & Recovery

 Pump Test Detail ID:
 934533711

 Test Type:
 Recovery

 Test Duration:
 30

 Test Level:
 62

 Test Level UOM:
 ft

Water Details

Water ID: 933792602

 Layer:
 1

 Kind Code:
 1

 Kind:
 FRESH

 Water Found Depth:
 157

Water Found Depth UOM:

Order No: 20200206257

ft

1 of 1 ESE/201.4 229.9 / -5.05 142

BOLTON ON

WWIS

Order No: 20200206257

Well ID: Construction Date:

7212297

Primary Water Use:

Monitoring

Sec. Water Use:

Final Well Status: Water Type:

Observation Wells

Casing Material:

Z182789 Audit No: A158440 Tag:

Construction Method: Elevation (m): Elevation Reliability: Depth to Bedrock:

Well Depth: Overburden/Bedrock: Pump Rate: Static Water Level: Flowing (Y/N): Flow Rate: Clear/Cloudy:

Data Entry Status:

Data Src:

Date Received: 12/2/2013 Selected Flag: Yes Abandonment Rec:

7472 Contractor: Form Version:

Owner: Street Name: ALBION VAUGHAN RD.

County:

Municipality: VAUGHAN TOWN (VAUGHAN TWP)

Site Info: Lot:

Concession: Concession Name: Easting NAD83: Northing NAD83: Zone: UTM Reliability:

Bore Hole Information

Bore Hole ID: 1004659861

DP2BR: Spatial Status: Code OB: Code OB Desc: Open Hole: Cluster Kind:

Date Completed: 6/12/2013

Remarks: Elevrc Desc:

Location Source Date:

Improvement Location Source: Improvement Location Method: Source Revision Comment: Supplier Comment:

Overburden and Bedrock

Materials Interval

Formation ID: 1004996948

Layer: 2 Color: 6 General Color:

BROWN Mat1: 05 Most Common Material: CLAY Mat2: 11 Other Materials: **GRAVEL** Mat3: Other Materials: SILT Formation Top Depth: 1.5 Formation End Depth: 9 Formation End Depth UOM: m

Overburden and Bedrock

Materials Interval

229.752212 Elevation:

Elevrc:

Zone: 17 604616 East83: North83: 4856420 Org CS: UTM83 **UTMRC**:

UTMRC Desc: margin of error: 30 m - 100 m

Location Method:

Formation ID: 1004996947

 Layer:
 1

 Color:
 6

 General Color:
 BROWN

 Mat1:
 01

 Most Common Material:
 FILL

 Mat2:
 79

Other Materials: PACKED

Mat3:

Other Materials:

Formation Top Depth: 0 Formation End Depth: 1.5 Formation End Depth UOM: m

Annular Space/Abandonment

Sealing Record

Plug ID: 1004996956

 Layer:
 2

 Plug From:
 6

 Plug To:
 9

 Plug Depth UOM:
 m

Annular Space/Abandonment

Sealing Record

Plug ID: 1004996955

 Layer:
 1

 Plug From:
 0

 Plug To:
 6

 Plug Depth UOM:
 m

Method of Construction & Well

<u>Use</u>

Method Construction ID:
Method Construction Code:
Method Construction:

6
Boring

Other Method Construction:

Pipe Information

Pipe ID: 1004996946

Casing No: 0

Comment: Alt Name:

Construction Record - Casing

Casing ID: 1004996951

Layer: 1

Material: 5

Open Hole or Material: PLASTIC

Depth From: 0

Depth To: 6
Casing Diameter: 5.2
Casing Diameter UOM: cm
Casing Depth UOM: m

Construction Record - Screen

Map Key	Number Records		irection/ Distance (m)	Elev/Diff (m)	Site		DB
Screen ID: Layer: Slot: Screen Top I Screen End I Screen Matel Screen Deptl Screen Diam Screen Diam	Depth: rial: h UOM: eter UOM:	1004 1 10 6 9 5 m cm 6.4	1996952				
Hole Diamete	<u>er</u>						
Hole ID: Diameter: Depth From: Depth To: Hole Depth U	ЈОМ:	1004 15 0 9 m cm	1996949				
143	1 of 1	SE	:/25.5	229.9 / -5.05	lot 1 con 6 ON		WWIS
Well ID: Construction Primary Wate Sec. Water U Final Well St Water Type: Casing Mate Audit No: Tag: Construction Elevation (m, Elevation Re. Depth to Beo Well Depth: Overburden/ Pump Rate: Static Water Flowing (Y/N, Flow Rate: Clear/Cloudy	er Use: Ise: Ise: atus: rial: n Method:): Iliability: Irock: Bedrock: Level:	4903571 Livestock Domestic Water Supply			Data Entry Status: Data Src: Date Received: Selected Flag: Abandonment Rec: Contractor: Form Version: Owner: Street Name: County: Municipality: Site Info: Lot: Concession: Concession Name: Easting NAD83: Northing NAD83: Zone: UTM Reliability:	1 3/1/1971 Yes 1622 1 PEEL CALEDON TOWN (ALBION) 001 06 CON	
Bore Hole Int	formation						
Bore Hole ID DP2BR: Spatial Statu Code OB: Code OB Des Open Hole: Cluster Kind. Date Comple Remarks: Elevrc Desc: Location Sou Improvement Source Revis Supplier Con	sc: sc: eted: urce Date: t Location S t Location N sion Comme	flethod:			Elevation: Elevrc: Zone: East83: North83: Org CS: UTMRC: UTMRC Desc: Location Method:	230.244049 17 604464.6 4856223 4 margin of error : 30 m - 100 m p4	

Materials Interval

Formation ID: 932042192

 Layer:
 3

 Color:
 3

 General Color:
 BLUE

 Mat1:
 05

 Most Common Material:
 CLAY

Mat2:

Other Materials:

Mat3:

Other Materials:

Formation Top Depth: 33
Formation End Depth: 138
Formation End Depth UOM: ft

Overburden and Bedrock

Materials Interval

Formation ID: 932042190

Layer:

Color:

General Color:

Mat1: 02

Most Common Material: TOPSOIL

Mat2:

Other Materials:

Mat3:

Other Materials:

Formation Top Depth: 0
Formation End Depth: 1
Formation End Depth UOM: ft

Overburden and Bedrock

Materials Interval

Formation ID: 932042194

 Layer:
 5

 Color:
 3

 General Color:
 BLUE

 Mat1:
 17

 Most Common Material:
 SHALE

Mat2:

Other Materials:

Mat3:

Other Materials:

Formation Top Depth: 147
Formation End Depth: 156
Formation End Depth UOM: ft

Overburden and Bedrock

Materials Interval

Formation ID: 932042191

 Layer:
 2

 Color:
 6

 General Color:
 BROWN

Mat1: 05
Most Common Material: CLAY

Mat2:

Other Materials:

Mat3:

Other Materials:

Formation Top Depth: Formation End Depth: 33 Formation End Depth UOM: ft

Overburden and Bedrock

Materials Interval

932042193 Formation ID:

Layer:

Color:

General Color:

Mat1:

HARDPAN Most Common Material:

Mat2:

Other Materials: Mat3: Other Materials:

138 Formation Top Depth: Formation End Depth: 147 Formation End Depth UOM:

Method of Construction & Well

<u>Use</u>

Method Construction ID: Method Construction Code:

Method Construction: Cable Tool

Other Method Construction:

Pipe Information

10866975 Pipe ID:

Casing No: Comment: Alt Name:

Construction Record - Casing

930525919 Casing ID:

Layer: 2 Material:

OPEN HOLE Open Hole or Material:

Depth From:

156 Depth To: Casing Diameter: 5 Casing Diameter UOM: inch Casing Depth UOM: ft

Construction Record - Casing

Casing ID: 930525918

1

Layer: Material: Open Hole or Material: **STEEL** Depth From:

Depth To: 147 Casing Diameter: 5 Casing Diameter UOM: inch Casing Depth UOM: ft

Results of Well Yield Testing

Number of Direction/ Elev/Diff Site DB Map Key Records Distance (m) (m) 994903571 Pump Test ID: Pump Set At: Static Level: Final Level After Pumping: 150 150 Recommended Pump Depth: Pumping Rate: 2 Flowing Rate: Recommended Pump Rate: 2 Levels UOM: Rate UOM: **GPM** Water State After Test Code: **CLEAR** Water State After Test: Pumping Test Method: 1 **Pumping Duration HR:** 99 **Pumping Duration MIN:** 59 Ν Flowing: Water Details Water ID: 933791606 Layer: 1 Kind Code: **FRESH** Kind: Water Found Depth: 156 Water Found Depth UOM: ft NW/141.8 245.3 / 10.41 lot 4 con 7 144 1 of 1 **WWIS** ON Well ID: 4900369 Data Entry Status: **Construction Date:** Data Src: Primary Water Use: Livestock Date Received: 12/22/1964 Sec. Water Use: **Domestic** Selected Flag: Yes Final Well Status: Water Supply Abandonment Rec: 1714 Water Type: Contractor: Casing Material: Form Version: 1 Audit No: Owner: Tag: Street Name: **Construction Method:** County: **PEEL** Municipality: **CALEDON TOWN (ALBION)** Elevation (m): Elevation Reliability: Site Info: 004 Depth to Bedrock: Lot: Well Depth: Concession: 07 Overburden/Bedrock: Concession Name: CON Pump Rate: Easting NAD83: Static Water Level: Northing NAD83: Flowing (Y/N): Zone:

Bore Hole Information

Flow Rate: Clear/Cloudy:

Bore Hole ID: 10315217 Elevation: 245.285781

DP2BR: Elevrc:

Spatial Status: Zone: 17

Code OB: East83: 603449.6 Code OB Desc: Overburden North83: 4857482

Open Hole: Org CS: Cluster Kind: UTMRC:

Date Completed: 11/15/1964 UTMRC Desc: margin of error: 100 m - 300 m

UTM Reliability:

Order No: 20200206257

Remarks: р5

Location Method: Elevrc Desc:

Location Source Date:

Improvement Location Source: Improvement Location Method: Source Revision Comment: Supplier Comment:

Overburden and Bedrock **Materials Interval**

Formation ID: 932029781

Layer:

Color: General Color:

Mat1: 80

FINE SAND Most Common Material:

Mat2:

Other Materials: Mat3: Other Materials:

Formation Top Depth: 90 96 Formation End Depth: Formation End Depth UOM: ft

Overburden and Bedrock

Materials Interval

Formation ID: 932029785

Layer: 9

Color: General Color:

Mat1:

13

BOULDERS Most Common Material: Mat2:

Other Materials: **HARDPAN**

Mat3:

Other Materials:

150 Formation Top Depth: Formation End Depth: 158 Formation End Depth UOM: ft

Overburden and Bedrock

Materials Interval

Formation ID: 932029783

Layer:

Color:

General Color:

Mat1: 80

FINE SAND Most Common Material:

Mat2:

Other Materials:

Mat3:

Other Materials:

Formation Top Depth: 122 126 Formation End Depth: Formation End Depth UOM: ft

Overburden and Bedrock

Materials Interval

Formation ID: 932029778 Layer: 2

2 Color: General Color: **GREY**

Mat1: 05 Most Common Material: CLAY

Mat2:

Other Materials:

Mat3:

Other Materials:

Formation Top Depth: 10 Formation End Depth: 50 Formation End Depth UOM: ft

Overburden and Bedrock

Materials Interval

Formation ID: 932029779

Layer:

Color:

General Color:

Mat1:

FINE SAND Most Common Material:

Mat2:

Other Materials:

Mat3:

Other Materials: 50 Formation Top Depth: 53 Formation End Depth: Formation End Depth UOM: ft

Overburden and Bedrock

Materials Interval

932029782 Formation ID:

Layer: 6 Color: **GREY** General Color: 05 Mat1: CLAY

Most Common Material:

Mat2:

Other Materials:

Mat3:

Other Materials: Formation Top Depth: 96 122 Formation End Depth:

Formation End Depth UOM: ft

Overburden and Bedrock

Materials Interval

932029780 Formation ID:

Layer: 4 2 Color: General Color: **GREY** Mat1: 05 CLAY Most Common Material:

Mat2:

Other Materials:

Mat3:

Other Materials:

53 Formation Top Depth: 90 Formation End Depth: Formation End Depth UOM: ft

Overburden and Bedrock

Materials Interval

Formation ID: 932029786

Layer:

Color:

General Color:

Mat1: 11 Most Common Material: **GRAVEL**

Mat2:

Other Materials:

Mat3:

Other Materials:

Formation Top Depth: 158 Formation End Depth: 163 Formation End Depth UOM: ft

Overburden and Bedrock

Materials Interval

932029777 Formation ID:

Layer: Color: 6

BROWN General Color: Mat1: 05

Most Common Material: CLAY

Mat2:

Other Materials:

Mat3:

Other Materials: Formation Top Depth:

0 10 Formation End Depth: Formation End Depth UOM: ft

Overburden and Bedrock

Materials Interval

Formation ID: 932029784

8 Layer: 2 Color: General Color: **GREY** 05 Mat1: Most Common Material: CLAY

Mat2:

Other Materials:

Mat3:

Other Materials:

Formation Top Depth: 126 Formation End Depth: 150 Formation End Depth UOM: ft

Method of Construction & Well

<u>Use</u>

Method Construction ID:

Method Construction Code:

Cable Tool **Method Construction:**

Other Method Construction:

Pipe Information

10863787 Pipe ID:

Casing No: Comment:

Alt Name:

Construction Record - Casing

Casing ID: 930521307

Layer: Material: Open Hole or Material: **STEEL**

Depth From:

Depth To: 160 Casing Diameter: 2 Casing Diameter UOM: inch Casing Depth UOM:

Construction Record - Screen

Screen ID: 933358960

Layer: 006 Slot: Screen Top Depth: 160 Screen End Depth: 163 Screen Material:

Screen Depth UOM: ft Screen Diameter UOM: inch Screen Diameter: 2

Results of Well Yield Testing

Pump Test ID: 994900369

Pump Set At:

Static Level: 133

Final Level After Pumping: Recommended Pump Depth:

159 **Pumping Rate:** 1 Flowing Rate:

Recommended Pump Rate: Levels UOM: ft Rate UOM: **GPM** Water State After Test Code: Water State After Test: **CLEAR**

Pumping Test Method:

Pumping Duration HR: Pumping Duration MIN:

Ν Flowing:

Water Details

933788325 Water ID:

Layer: 1 Kind Code: 1 Kind: **FRESH** Water Found Depth: 158 Water Found Depth UOM: ft

145 1 of 9 NW/154.6 245.9 / 10.95 Radio Shack

40 McEwean Dr. East Unit 4

GEN

Order No: 20200206257

Bolton ON L7E 2Y3

Generator No: ON7607560 PO Box No: Status:

Country:

Number of Direction/ Elev/Diff Site DB Map Key Records Distance (m) (m) 04 Approval Years: Choice of Contact: Contam. Facility: Co Admin: MHSW Facility: Phone No Admin: 454110 SIC Code: SIC Description: Electronic Shopping and Mail-Order Houses 245.9 / 10.95 2 of 9 NW/154.6 The Source by Circuit City 145 **GEN** 40 McEwean Dr. East Unit 4 **Bolton ON L7E 2Y3** Generator No: ON7607560 PO Box No: Status: Country: 05,06,07,08 Choice of Contact: Approval Years: Contam. Facility: Co Admin: MHSW Facility: Phone No Admin: SIC Code: 454110 SIC Description: Electronic Shopping and Mail-Order Houses Detail(s) Waste Class: 146 Waste Class Desc: OTHER SPECIFIED INORGANICS Waste Class: Waste Class Desc: ALKALINE WASTES - HEAVY METALS Waste Class: Waste Class Desc: ACID WASTE - HEAVY METALS Waste Class: 122 Waste Class Desc: ALKALINE WASTES - OTHER METALS 145 3 of 9 NW/154.6 245.9 / 10.95 The Source by Circuit City **GEN** 40 McEwean Dr. East Unit 4 **Bolton ON** Generator No: ON7607560 PO Box No: Country: Status: Approval Years: 2009 Choice of Contact: Contam. Facility: Co Admin: MHSW Facility: Phone No Admin: SIC Code: 454110 SIC Description: Electronic Shopping and Mail-Order Houses Detail(s) Waste Class: 112 ACID WASTE - HEAVY METALS Waste Class Desc: Waste Class: 121 Waste Class Desc: ALKALINE WASTES - HEAVY METALS Waste Class: 122 Waste Class Desc: ALKALINE WASTES - OTHER METALS Waste Class: 146 Waste Class Desc: OTHER SPECIFIED INORGANICS 145 4 of 9 NW/154.6 245.9 / 10.95 The Source by Circuit City GEN

40 McEwean Dr. East Unit 4

Order No: 20200206257

Bolton ON

Number of Direction/ Elev/Diff Site DB Map Key

Distance (m) ON7607560 Generator No: PO Box No:

(m)

Status: Country: 2010 Approval Years: Choice of Contact: Contam. Facility: Co Admin: MHSW Facility: Phone No Admin:

454110 SIC Code:

Records

SIC Description: Electronic Shopping and Mail-Order Houses

Detail(s)

Waste Class: 146

OTHER SPECIFIED INORGANICS Waste Class Desc:

Waste Class: 122

Waste Class Desc: ALKALINE WASTES - OTHER METALS

Waste Class:

ACID WASTE - HEAVY METALS Waste Class Desc:

Waste Class:

Waste Class Desc: ALKALINE WASTES - HEAVY METALS

145 5 of 9 NW/154.6 245.9 / 10.95 The Source by Circuit City **GEN**

40 McEwean Dr. East Unit 4

Order No: 20200206257

Bolton ON

Generator No: ON7607560 PO Box No: Status: Country:

Choice of Contact: Approval Years: 2011 Contam. Facility: Co Admin: MHSW Facility: Phone No Admin:

454110 SIC Code:

Electronic Shopping and Mail-Order Houses SIC Description:

Detail(s)

Waste Class:

Waste Class Desc: OTHER SPECIFIED INORGANICS

Waste Class:

Waste Class Desc: ALKALINE WASTES - HEAVY METALS

Waste Class: 122

Waste Class Desc: ALKALINE WASTES - OTHER METALS

Waste Class:

Waste Class Desc: ACID WASTE - HEAVY METALS

145 6 of 9 NW/154.6 245.9 / 10.95 South Bolton Dental Centre **GEN** 40 McEwan Dr. #5

Bolton ON L7E 2Y3

Generator No: ON4247842 PO Box No:

Canada Status: Country: Approval Years: 2015 Choice of Contact: CO OFFICIAL Donna Taccone Contam. Facility: No Co Admin: MHSW Facility: No Phone No Admin: 905-857-2155 Ext. SIC Code: 621210

OFFICES OF DENTISTS SIC Description:

Detail(s)

Elev/Diff Site DB Map Key Number of Direction/ Records Distance (m) 264 Waste Class: Waste Class Desc: PHOTOPROCESSING WASTES Waste Class: Waste Class Desc: PATHOLOGICAL WASTES NW/154.6 South Bolton Dental Centre 145 7 of 9 245.9 / 10.95 **GEN** 40 McEwan Dr. #5 **Bolton ON L7E 2Y3** Generator No: ON4247842 PO Box No: Status: Country: Canada 2016 Choice of Contact: CO_OFFICIAL Approval Years: Contam. Facility: Co Admin: Donna Taccone No 905-857-2155 Ext. MHSW Facility: No Phone No Admin: SIC Code: 621210 SIC Description: OFFICES OF DENTISTS Detail(s) Waste Class: 264 Waste Class Desc: PHOTOPROCESSING WASTES Waste Class: INORGANIC LABORATORY CHEMICALS Waste Class Desc: Waste Class: Waste Class Desc: PATHOLOGICAL WASTES 8 of 9 NW/154.6 245.9 / 10.95 South Bolton Dental Centre 145 GEN 40 McEwan Dr. #5 **Bolton ON L7E 2Y3** Generator No: ON4247842 PO Box No: Registered Status: Country: Canada As of Dec 2018 Choice of Contact: Approval Years: Contam. Facility: Co Admin: MHSW Facility: Phone No Admin: SIC Code: SIC Description: Detail(s) Waste Class: 148 B Waste Class Desc: Misc. wastes and inorganic chemicals Waste Class: 148 C Waste Class Desc: Misc. wastes and inorganic chemicals Waste Class: 264 L Waste Class Desc: Photoprocessing wastes Waste Class: 264 T

Waste Class Desc: Photoprocessing wastes

Waste Class: 312 P

Waste Class Desc: Pathological wastes

145 9 of 9 NW/154.6 245.9 / 10.95 South Bolton Dental Centre 40 McEwan Dr. #5

Bolton ON L7E 2Y3

Elev/Diff Site DB Map Key Number of Direction/ Records Distance (m) (m)

PO Box No:

Co Admin:

Phone No Admin:

ON4247842 Generator No:

Registered Status: Country: Canada Approval Years: As of Oct 2019 Choice of Contact:

Contam. Facility: MHSW Facility: SIC Code: SIC Description:

Detail(s)

Waste Class: 312 P

Waste Class Desc: Pathological wastes

Waste Class: 148 R

Waste Class Desc: Misc. wastes and inorganic chemicals

Waste Class:

Waste Class Desc: Photoprocessing wastes

Waste Class:

Waste Class Desc: Misc. wastes and inorganic chemicals

Waste Class: 264 L

Waste Class Desc: Photoprocessing wastes

1 of 1 ESE/75.2 228.3 / -6.60 12148 Albion Vaughan Rd 146 **EHS** Vaughan ON L0J1C0

Order No: 20161003052

Status: С

Report Type: **Custom Report** Report Date: 07-OCT-16 03-OCT-16 Date Received:

Previous Site Name: Lot/Building Size: Additional Info Ordered: Nearest Intersection: Municipality:

Client Prov/State: ON Search Radius (km): .25

-79.698702 X: Y: 43.852101

Order No: 20200206257

12720 REGIONAL ROAD 50, BUILDING E 147 1 of 1 WNW/25.5 245.9 / 10.95 HINC **BOLTON ON**

FS INC 0807-03620 External File Num: Pipeline Strike Fuel Occurrence Type: Date of Occurrence: 7/14/2008 Natural Gas Fuel Type Involved:

Status Desc: Completed - Causal Analysis(End) Job Type Desc: Incident/Near-Miss Occurrence (FS) Construction Site (pipeline strike) Oper. Type Involved:

No Service Interruptions: Property Damage: No

Fuel Life Cycle Stage: Transmission, Distribution and Transportation

Root Cause: Root Cause: Equipment/Material/Component:No Procedures:No Maintenance:No Design:No Training:No

Management:Yes Human Factors:Yes

Reported Details: Home Depot at Hilltop Plaza

Fuel Category: Gaseous Fuel Occurrence Type: Incident

Affiliation: Safety Authorities (MOL, ESA, Insurers, etc.)

County Name: Peel

Approx. Quant. Rel: Nearby body of water: Enter Drainage Syst.: Approx. Quant. Unit: Environmental Impact:

148 1 of 5 WNW/94.7 244.5 / 9.55 THE FORZANI GROUP

12730 HIGHWAY 50 UNIT 1 BOLTON ON L7E4G1

 Generator No:
 ON3628456
 PO Box No:

 Status:
 Country:
 Canada

 Approval Years:
 2015
 Choice of Contact:
 CO_OFFICIAL

Contam. Facility:NoCo Admin:MHSW Facility:NoPhone No Admin:SIC Code:451110

SIC Description: SPORTING GOODS STORES

<u>Detail(s)</u>

Waste Class: 212

Waste Class Desc: ALIPHATIC SOLVENTS

148 2 of 5 WNW/94.7 244.5 / 9.55 FGL SPORTS LIMITED
12730 HIGHWAY 50 UNIT 1

BOLTON ON L7E4G1

Generator No:ON3628456PO Box No:Status:Country:CanadaApproval Years:2016Choice of Contact:CO_OFFICIAL

Contam. Facility: No Co Admin:

MHSW Facility: No Phone No Admin:

SIC Code: 451110

SIC Description: SPORTING GOODS STORES

Detail(s)

Waste Class: 212

Waste Class Desc: ALIPHATIC SOLVENTS

148 3 of 5 WNW/94.7 244.5 / 9.55 THE FORZANI GROUP

12730 HIGHWAY 50 UNIT 1 BOLTON ON L7E4G1

Generator No: ON3628456 PO Box No:
Status: Country: Canada

Approval Years:2014Choice of Contact:CO_OFFICIALContam. Facility:NoCo Admin:MHSW Facility:NoPhone No Admin:

SIC Code: 451110 SIC Description: SPORTING GOODS STORES

Detail(s)

Waste Class: 212

Waste Class Desc: ALIPHATIC SOLVENTS

148 4 of 5 WNW/94.7 244.5 / 9.55 FGL SPORTS LIMITED

Order No: 20200206257

12730 HIGHWAY 50 UNIT 1 BOLTON ON L7E4G1

Generator No: ON3628456 PO Box No:

Status: Registered Country: Canada

Approval Years: As of Dec 2018 Choice of Contact:

Number of Direction/ Elev/Diff Site DB Map Key Records Distance (m) (m) Contam. Facility: Co Admin: MHSW Facility: Phone No Admin: SIC Code: SIC Description: Detail(s) 212 L Waste Class: Waste Class Desc: Aliphatic solvents and residues 148 5 of 5 WNW/94.7 244.5 / 9.55 **FGL SPORTS LIMITED GEN** 12730 HIGHWAY 50 UNIT 1 **BOLTON ON L7E4G1** Generator No: ON3628456 PO Box No: Country: Status: Registered Canada Approval Years: As of Oct 2019 Choice of Contact: Contam. Facility: Co Admin: MHSW Facility: Phone No Admin: SIC Code: SIC Description: Detail(s) Waste Class: 212 L Aliphatic solvents and residues Waste Class Desc: 149 1 of 1 SE/86.2 230.1 / -4.83 Pillsworth Road **EHS** Caledon ON Order No: 20150608006 Nearest Intersection: Status: Municipality: Report Type: Standard Select Report ON Client Prov/State: Search Radius (km): Report Date: 12-JUN-15 .25 08-JUN-15 -79.700162 Date Received: X: Previous Site Name: Y: 43.850845 Lot/Building Size: Additional Info Ordered: SE/100.9 229.9 / -5.05 150 1 of 1 Agrocrop Exports Ltd. **GEN** 100 Agrocrop Rd. **Bolton ON L7E 4K4** Generator No: ON3212240 PO Box No: Registered Country: Canada Status: Choice of Contact: As of Oct 2019 Approval Years: Contam. Facility: Co Admin: MHSW Facility: Phone No Admin: SIC Code: SIC Description: Detail(s) Waste Class: Waste Class Desc:

NW/39.0

Waste oils/sludges (petroleum based)

246.9 / 11.94

ON

BORE

Order No: 20200206257

151

1 of 1

Number of Direction/ Elev/Diff Site DB Map Key Records Distance (m) (m)

43.863117

4857473

Order No: 20200206257

590032 Inclin FLG: Borehole ID: No OGF ID: 215500627 SP Status: Initial Entry Status: Unknown Surv Elev: No Type: Outcrop Piezometer: No

Use: Primary Name: OGS-OLW-62-692

Completion Date: Municipality: Static Water Level: Lot:

Primary Water Use: Township: Sec. Water Use: Latitude DD:

Total Depth m: 1.1 Longitude DD: -79.714361 **Ground Surface** UTM Zone: Depth Ref: 17 Depth Elev: Easting: 603312

Drill Method: Northing: Orig Ground Elev m: 245 Location Accuracy:

Elev Reliabil Note: Accuracy: Not Applicable

Concession: Location D: Survey D: Comments:

DEM Ground Elev m:

246

Borehole Geology Stratum

218340103 Geology Stratum ID: Mat Consistency: Top Depth: 0 Material Moisture: **Bottom Depth:** Material Texture: 1.1 Material Color: Non Geo Mat Type: Material 1: Till Geologic Formation:

Material 2: Silt Geologic Group: Material 3: Geologic Period: Material 4: Depositional Gen:

Gsc Material Description:

Stratum Description: Di si **Note: Many records provided by the department have a truncated [Stratum Description] field.

Source

Data Survey Source Appl: Spatial/Tabular Source Type:

Source Orig: Ontario Geological Survey Source Iden: Source Date: Varies to 2004 1:50,000 Scale or Res: Confidence: Horizontal: NAD83

Mean Average Sea Level Observatio: Verticalda:

Source Name: Ontario Geological Survey Fieldwork Mapping Source Details: YPDT Master Database A: -1083319881

Confiden 1: Location taken from OGS 1:50,000 maps by CAMC staff or consultants.

Source List

Source Identifier: Horizontal Datum: NAD83

Data Survey Mean Average Sea Level Source Type: Vertical Datum: Source Date: Varies to 2004 **Projection Name:** Universal Transvers Mercator

Scale or Resolution: 1:50,000

Ontario Geological Survey Fieldwork Mapping Source Name:

Source Originators: Ontario Geological Survey

ESE/67.0 228.0/-6.93 lot 1 con 7 152 1 of 1 **WWIS**

ON

Well ID: 4903208 Data Entry Status:

Construction Date: Data Src:

Primary Water Use: Date Received: 5/20/1969 Sec. Water Use: Selected Flag: Yes

Final Well Status: Abandoned-Supply Abandonment Rec:

Water Type:Contractor:1104Casing Material:Form Version:1

Audit No:Owner:Tag:Street Name:Construction Method:County:

Elevation (m):Municipality:CALEDON TOWN (ALBION)Elevation Reliability:Site Info:

 Depth to Bedrock:
 Lot:
 001

 Well Depth:
 Concession:
 07

 Overburden/Bedrock:
 Concession Name:
 CON

Overburden/Bedrock:Concession Name:CONPump Rate:Easting NAD83:Static Water Level:Northing NAD83:

Flowing (Y/N): Rortiling NAD8

Flow Rate: UTM Reliability: Clear/Cloudy:

Bore Hole Information

Bore Hole ID: 10318047 **Elevation:** 227.974166

 DP2BR:
 Elevrc:

 Spatial Status:
 Zone:
 17

 Code OB:
 0
 East83:
 604614.6

 Code OB:
 0
 East83:
 604614.6

 Code OB Desc:
 Overburden
 North83:
 4856233

 Open Hole:
 Org CS:

 Cluster Kind:
 UTMRC:
 4

Date Completed: 3/28/1969 UTMRC Desc: margin of error : 30 m - 100 m

Remarks: Location Method:

Elevrc Desc:

Location Source Date:

Overburden and Bedrock

Materials Interval

Improvement Location Source: Improvement Location Method: Source Revision Comment: Supplier Comment:

Formation ID: 932040758

Layer: 4

Color: General Color:

 Mat1:
 05

 Most Common Material:
 CLAY

 Mat2:
 12

Other Materials: STONES

Mat3:

Other Materials:
Formation Top Depth: 52
Formation End Depth: 109

Formation End Depth: 109
Formation End Depth UOM: ft

Overburden and Bedrock
Materials Interval

Formation ID: 932040757

 Layer:
 3

 Color:
 2

 General Color:
 GREY

 Mat1:
 09

Most Common Material: MEDIUM SAND

Mat2: 10

Other Materials: COARSE SAND

Mat3:

Other Materials:

Formation Top Depth: 30
Formation End Depth: 52
Formation End Depth UOM: ft

Overburden and Bedrock

Materials Interval

Formation ID: 932040760

Layer:

Color:

General Color:

Mat1: 08

Most Common Material: FINE SAND

Mat2:

Other Materials:

Mat3:

Other Materials:

Formation Top Depth: 168
Formation End Depth: 175
Formation End Depth UOM: ft

Overburden and Bedrock

Materials Interval

Formation ID: 932040759

Layer: 5

Color:

General Color:

Mat1: 09

Most Common Material: MEDIUM SAND

Mat2: 07

Other Materials: QUICKSAND

Mat3:05Other Materials:CLAYFormation Top Depth:109Formation End Depth:168Formation End Depth UOM:ft

Overburden and Bedrock

Materials Interval

Formation ID: 932040761

Layer: 7

Color:

General Color:

Mat1: 11

Most Common Material: GRAVEL

Mat2:

Other Materials:

Mat3:

Other Materials:

Formation Top Depth: 175
Formation End Depth: 180
Formation End Depth UOM: ft

Overburden and Bedrock

Materials Interval

Formation ID: 932040756

Layer: 2 **Color:** 6

BROWN General Color: Mat1: 05

CLAY Most Common Material:

Mat2:

Other Materials:

Mat3:

Other Materials:

Formation Top Depth: Formation End Depth: 30 Formation End Depth UOM: ft

Overburden and Bedrock

Materials Interval

Formation ID: 932040755

Layer:

Color:

General Color:

02 Mat1:

Most Common Material: **TOPSOIL**

Mat2:

Other Materials:

Mat3:

Other Materials: Formation Top Depth: 0 Formation End Depth: Formation End Depth UOM: ft

Method of Construction & Well

<u>Use</u>

Method Construction ID: Method Construction Code:

Method Construction: Diamond

Other Method Construction:

Pipe Information

10866617 Pipe ID:

Casing No:

Comment: Alt Name:

Construction Record - Casing

Casing ID: 930525438

Layer: Material: **STEEL** Open Hole or Material:

Depth From: 180 Depth To:

Casing Diameter: 5 Casing Diameter UOM: inch Casing Depth UOM: ft

1 of 1

Caledon ON L7E 5T3

227.9 / -7.05

2033666 Ontario Limited

Highway 50 and Albion- Vaughan Road

ECA

Order No: 20200206257

Approval No: 2592-63BRHK **MOE District:** Halton-Peel

Approval Date: 2004-07-29 City: Status: Longitude: -79.6984 Approved

erisinfo.com | Environmental Risk Information Services

ESE/53.4

153

 Record Type:
 ECA
 Latitude:
 43.8516000000000005

Link Source:IDSGeometry X:SWP Area Name:TorontoGeometry Y:

Approval Type:ECA-Municipal Drinking Water SystemsProject Type:Municipal Drinking Water SystemsAddress:Highway 50 and Albion- Vaughan RoadFull Address:

154 1 of 1 NW/0.6 246.0 / 11.09 Iot 8 con 4 MILTON ON WWIS

Well ID: 2810223 Data Entry Status:

 Construction Date:
 Data Src:

 Primary Water Use:
 Date Received:
 4/30/2005

 Sec. Water Use:
 Selected Flag:
 Yes

 Final Well Status:
 Test Hole
 Abandonment Rec:

Water Type: Contractor: 6607
Casing Material: Form Version: 3

 Audit No:
 Z19542
 Owner:

 Tag:
 A016896
 Street Name:
 3RD LINE (THOMPSON RD)

 Construction Method:
 County:
 HALTON

 Elevation (m):
 Municipality:
 MILTON TOWN (MILTON)

Elevation Reliability:

Depth to Bedrock:

Site Info:

Lot:

008

Well Depth: Concession: 04

Overburden/Bedrock: Concession Name:

Pump Rate:Easting NAD83:Static Water Level:Northing NAD83:Flowing (Y/N):Zone:Flow Rate:UTM Reliability:

Bore Hole Information

Clear/Cloudy:

Full PDF Link:

Bore Hole ID: 11319178 **Elevation:** 245.738647

 DP2BR:
 Elevrc:

 Spatial Status:
 Zone:
 17

 Code OB:
 0
 East83:
 603235

 Code OB Desc:
 Overburden
 North83:
 4857450

 Open Hole:
 Org CS:
 UTM83

Cluster Kind: 9
Date Completed: 10/15/2004 UTMRC Desc: unknown UTM

Order No: 20200206257

Remarks: Location Method: wwr
Elevrc Desc:

Location Source Date:
Improvement Location Source:

Overburden and Bedrock Materials Interval

Improvement Location Method: Source Revision Comment: Supplier Comment:

Formation ID: 933007308

 Layer:
 2

 Color:
 6

 General Color:
 BROWN

 Mat1:
 06

 Most Common Material:
 SILT

 Mat2:
 28

 Other Materials:
 SAND

Mat3:

Other Materials:
Formation Top Depth: 0.6
Formation End Depth: 3
Formation End Depth UOM: m

Overburden and Bedrock
Materials Interval

Formation ID: 933007307

Layer: Color: 6 **BROWN** General Color: Mat1: 06 Most Common Material: SILT Mat2: 28 Other Materials: SAND Mat3: 01 **FILL** Other Materials: Formation Top Depth: 0 0.6 Formation End Depth: Formation End Depth UOM: m

Overburden and Bedrock

Materials Interval

Formation ID: 933007309

Layer: 3 **Color:** 6

 General Color:
 BROWN

 Mat1:
 06

 Most Common Material:
 SILT

 Mat2:
 12

 Other Materials:
 STONES

 Mat3:
 05

 Other Materials:
 CLAY

Other Materials: CLAY
Formation Top Depth: 3
Formation End Depth: 7.2
Formation End Depth UOM: m

Annular Space/Abandonment

Sealing Record

Plug ID: 933268257

 Layer:
 1

 Plug From:
 0

 Plug To:
 4.8

 Plug Depth UOM:
 m

Annular Space/Abandonment

Sealing Record

 Plug ID:
 933268256

 Layer:
 2

 Plug From:
 4.8

Plug To: 6.2
Plug Depth UOM: m

Method of Construction & Well

<u>Use</u>

Method Construction ID:

Method Construction Code: 6 **Method Construction:**

Other Method Construction:

Boring

Pipe Information

Pipe ID: 11334033

Casing No: Comment: Alt Name:

Construction Record - Casing

930860175 Casing ID:

Layer:

Material:

Open Hole or Material:

0 Depth From: Depth To: 5 Casing Diameter: 1.9 Casing Diameter UOM: cm Casing Depth UOM: m

Construction Record - Screen

933412538 Screen ID:

Layer: 1

Slot:

5 Screen Top Depth: Screen End Depth: 7.2 Screen Material: 5 Screen Depth UOM: m Screen Diameter UOM: cm Screen Diameter: 2.7

Water Details

Water ID: 934059642

Layer:

Kind Code: Kind:

Water Found Depth: 0 Water Found Depth UOM: m

Hole Diameter

Hole ID: 11537748 Diameter: 15 0 Depth From: 7.2 Depth To: Hole Depth UOM: m Hole Diameter UOM: cm

155 1 of 1 SE/247.6 229.9 / -5.05 86 Pillsworth Drive, Bolton<UNOFFICIAL> SPL

Discharger Report:

Health/Env Conseq: Client Type:

Material Group:

Caledon ON

Ref No: 3711-8EUJPM Site No:

Incident Dt: 3/11/2011

Year:

Incident Cause: Container Leak (Fuel Tank Barrels) Transport Truck Sector Type:

erisinfo.com | Environmental Risk Information Services

 Incident Event:
 Agency Involved:

 Contaminant Code:
 13
 Nearest Watercourse:

 Contaminant Name:
 DIESEL FUEL
 Site Address:

Contaminant Name.

Contaminant Limit 1:

Contam Limit Freq 1:

Contaminant UN No 1:

Environment Impact:

Site Address.

Site District Office:

Site Postal Code:

Site Region:

Site Municipality:

Environment Impact:ConfirmedSite Municipality:CaledonNature of Impact:Soil ContaminationSite Lot:Receiving Medium:Sewage - Municipal/Private and CommercialSite Conc:

Receiving Median.

Receiving Env:

MOE Response:

Deferred Field Response

Easting:

Site Conc.

 Dt MOE Arvl on Scn:
 Site Geo Ref Accu:

 MOE Reported Dt:
 3/11/2011
 Site Map Datum:

 Dt Document Closed:
 12/2/2011
 SAC Action Class:

Dt Document Closed:12/2/2011SAC Action ClassIncident Reason:Unknown - Reason not determinedSource Type:

Site Name: 86 Pillsworth Drive, Bolton<UNOFFICIAL>

Site County/District: Site Geo Ref Meth:

Incident Summary: 115L diesel to ground, possible CB impact.

Contaminant Qty: 115 L

156 1 of 1 SE/31.2 227.9 / -7.05 lot 1 con 7 ON WWIS

Land Spills

Well ID: 4903257 Data Entry Status:

Construction Date: Data Src:

Primary Water Use:DomesticDate Received:7/14/1969Sec. Water Use:0Selected Flag:YesFinal Well Status:Water SupplyAbandonment Rec:Water Type:Contractor:1622

 Water Type:
 Contractor:
 1622

 Casing Material:
 Form Version:
 1

 Audit No:
 Owner:

 Tag:
 Street Name:

Construction Method: County: PEEL

 Elevation (m):
 Municipality:
 CALEDON TOWN (ALBION)

 Elevation Reliability:
 Site Info:

 Depth to Bedrock:
 Lot:
 001

 Well Depth:
 Concession:
 07

 Overhyarden/Bedrock:
 Concession Name:
 CON

Overburden/Bedrock:Concession Name:CONPump Rate:Easting NAD83:Static Water Level:Northing NAD83:

Flowing (Y/N):

Flow Rate:

Clear/Cloudy:

Zone:

UTM Reliability:

Bore Hole Information

Improvement Location Method: Source Revision Comment: Supplier Comment:

Bore Hole ID: 10318096 **Elevation:** 227.531539

DP2BR: Elevro:

 Spatial Status:
 Zone:
 17

 Code OB:
 o
 East83:
 604624.6

 Code OB Desc:
 Overburden
 North83:
 4856173

Open Hole: Overbuilden 4636173

 Cluster Kind:
 UTMRC:
 4

 Date Completed:
 6/13/1969
 UTMRC Desc:
 margin of error : 30 m - 100 m

Remarks: Location Method: p

Elevrc Desc:
Location Source Date:

Improvement Location Source:

Overburden and Bedrock

Materials Interval

Formation ID: 932040926

 Layer:
 2

 Color:
 3

 General Color:
 BLUE

 Mat1:
 05

 Most Common Material:
 CLAY

Mat2:

Other Materials:

Mat3:

Other Materials:

Formation Top Depth: 19
Formation End Depth: 152
Formation End Depth UOM: ft

Overburden and Bedrock

Materials Interval

Formation ID: 932040929

Layer: 5

Color:

General Color:

Mat1: 09

Most Common Material: MEDIUM SAND

Mat2: 11

Other Materials: GRAVEL

Mat3:

Other Materials:

Formation Top Depth: 190
Formation End Depth: 200
Formation End Depth UOM: ft

Overburden and Bedrock

Materials Interval

Formation ID: 932040928

Layer: 4

Color:

General Color:

Mat1: 09

Most Common Material: MEDIUM SAND

Mat2: 05
Other Materials: CLAY

Mat3:

Other Materials:

Formation Top Depth: 160
Formation End Depth: 190
Formation End Depth UOM: ft

Overburden and Bedrock

Materials Interval

Formation ID: 932040927

Layer: 3

Color:

General Color:

Mat1: 06
Most Common Material: SILT

Mat2:

Other Materials:

Mat3:

Other Materials:
Formation Top Depth: 152
Formation End Depth: 160
Formation End Depth UOM: ft

Overburden and Bedrock

Materials Interval

Formation ID: 932040925

 Layer:
 1

 Color:
 5

 General Color:
 YELLOW

 Mat1:
 05

 Most Common Material:
 CLAY

Mat2:

Other Materials: Mat3: Other Materials:

Formation Top Depth: 0
Formation End Depth: 19
Formation End Depth UOM: ft

Method of Construction & Well

<u>Use</u>

Method Construction ID: Method Construction Code:

Method Construction: Cable Tool

Other Method Construction:

Pipe Information

 Pipe ID:
 10866666

 Casing No:
 1

Comment:
Alt Name:

Construction Record - Casing

Casing ID: 930525502

Layer: 1
Material: 1

Open Hole or Material: STEEL

Depth From:

Depth To:192Casing Diameter:5Casing Diameter UOM:inchCasing Depth UOM:ft

Construction Record - Screen

Screen ID: 933359320

Layer:

 Slot:
 016

 Screen Top Depth:
 192

 Screen End Depth:
 200

Screen Material:

Screen Depth UOM: ft Screen Diameter UOM: inch

Screen Diameter:

Results of Well Yield Testing

Pump Test ID: 994903257

Pump Set At:

Static Level: 80
Final Level After Pumping: 140
Recommended Pump Depth: 150
Pumping Rate: 4
Flowing Rate:

Recommended Pump Rate: 4
Levels UOM: ft
Rate UOM: GPM
Water State After Test Code: 1
Water State After Test: CLEAR
Pumping Test Method: 1
Pumping Duration HR: 48

0

Ν

Water Details

Flowing:

Pumping Duration MIN:

 Water ID:
 933791273

 Layer:
 1

 Kind Code:
 1

 Kind:
 FRESH

Water Found Depth: 170
Water Found Depth UOM: ft

157 1 of 1 WNW/154.7 244.9 / 9.99 12720 Highway 50 Bolton ON

Order No: 20160511045

Status: C

Report Type: Custom Report Report Date: 16-MAY-16 Date Received: 11-MAY-16

Previous Site Name: Lot/Building Size: Additional Info Ordered: Municipality:
Client Prov/State: ON
Search Radius (km): .25

Nearest Intersection:

X: -79.716751 **Y:** 43.861991

Order No: 20200206257

158 1 of 1 NW/24.2 245.9 / 10.95 lot 4 con 6
BOLTON ON WWIS

Well ID: 4909587 Data Entry Status:
Construction Date: Data Src:

 Construction Date:
 Data Src:
 1

 Primary Water Use:
 Date Received:
 12/9/2004

 Sec. Water Use:
 Selected Flag:
 Yes

Final Well Status: Observation Wells

Abandonment Rec:

Water Type:

Contractor: 6607

Casing Material:Form Version:3Audit No:Z19539Owner:

Tag:A015804Street Name:HWY 50Construction Method:County:PEEL

Elevation (m):Municipality:CALEDON TOWN (ALBION)Elevation Reliability:Site Info:

 Depth to Bedrock:
 Lot:
 004

 Well Depth:
 Concession:
 06

 Overburden/Bedrock:
 Concession Name:
 CON

Pump Rate:Easting NAD83:Static Water Level:Northing NAD83:Flowing (Y/N):Zone:

Flow Rate: UTM Reliability:

Clear/Cloudy:

Bore Hole Information

Bore Hole ID: 11177215 Elevation: 245.558029

DP2BR: Elevrc:

Spatial Status: 17 Zone: 603200 Code OB: East83: Code OB Desc: Overburden North83: 4857451

Open Hole: Org CS: UTM83 Cluster Kind: 3

UTMRC: Date Completed: 10/14/2004 UTMRC Desc: margin of error: 10 - 30 m

Remarks: Location Method: wwr Elevrc Desc:

Overburden and Bedrock **Materials Interval**

Location Source Date: Improvement Location Source: Improvement Location Method: Source Revision Comment: Supplier Comment:

932982063 Formation ID:

Layer: 2 Color: General Color: **GREY** Mat1: 05 Most Common Material: CLAY Mat2: 06 SILT

Other Materials: Mat3:

Other Materials: Formation Top Depth:

5 Formation End Depth: 7.2 Formation End Depth UOM:

Overburden and Bedrock

Materials Interval

Formation ID: 932982061

Layer: Color: 6 **BROWN** General Color: 06 Mat1: Most Common Material: SILT Mat2: 28 Other Materials: SAND

Mat3:

Other Materials: Formation Top Depth: 0 0.2 Formation End Depth: Formation End Depth UOM:

Overburden and Bedrock

Materials Interval

Formation ID: 932982062 Layer: 2

Color: 6 **BROWN** General Color: 06 Mat1:

 Most Common Material:
 SILT

 Mat2:
 28

 Other Materials:
 SAND

 Mat3:
 12

 Other Materials:
 STONES

 Formation Top Depth:
 0.2

 Formation End Depth:
 5

 Formation End Depth UOM:
 m

Annular Space/Abandonment

Sealing Record

 Plug ID:
 933259317

 Layer:
 1

 Plug From:
 0

 Plug To:
 6

 Plug Depth UOM:
 m

Annular Space/Abandonment

Sealing Record

 Plug ID:
 933259318

 Layer:
 2

 Plug From:
 6

 Plug To:
 7.2

 Plug Depth UOM:
 m

Method of Construction & Well

<u>Use</u>

Method Construction ID:6Method Construction:6Method Construction:Boring

Other Method Construction:

Pipe Information

 Pipe ID:
 11185734

 Casing No:
 1

Comment: Alt Name:

Construction Record - Casing

Casing ID: 930849514

Layer: 1 Material: 5

Open Hole or Material:PLASTICDepth From:0Depth To:6.1Casing Diameter:1.9Casing Diameter UOM:cmCasing Depth UOM:m

Construction Record - Screen

Screen ID: 933410225

 Layer:
 1

 Slot:
 10

 Screen Top Depth:
 6.1

 Screen End Depth:
 7.2

Мар Кеу	Number Records		Elev/Diff (m)	Site		DB
Screen Mater Screen Deptl Screen Diame Screen Diame	h UOM: eter UOM:	5 m cm 2.7				
Water Details	<u>s</u>					
Water ID: Layer: Kind Code: Kind: Water Found Water Found		934054919 1 0 M : m				
	-					
Hole Diamete Hole ID: Diameter: Depth From: Depth To: Hole Depth U	JOM:	11311249 15 0 7.2 m cm				
<u>159</u>	1 of 1	WNW/150.9	244.9 / 9.98	12720 Highway 50 Bolton ON		EHS
Order No: Status: Report Type: Report Date: Date Receive Previous Site Lot/Building Additional In	ed: e Name: Size:	20131218015 C Custom Report 07-FEB-14 18-DEC-13		Nearest Intersection: Municipality: Client Prov/State: Search Radius (km): X: Y:	ON .25 -79.716783 43.862063	
160	1 of 1	ESE/43.3	227.9 / -7.05	lot 1 con 7 ON		wwis
Well ID: Construction Primary Wate Sec. Water U Final Well Sta Water Type: Casing Mater Audit No: Tag: Construction Elevation (m) Elevation Red Well Depth: Overburden/I Pump Rate: Static Water Flowing (Y/N) Flow Rate: Clear/Cloudy	er Use: lse: lse: lse: rial: n Method:): liability: drock: Bedrock: Level:	7310360 Abandoned-Other Z265276		Data Entry Status: Data Src: Date Received: Selected Flag: Abandonment Rec: Contractor: Form Version: Owner: Street Name: County: Municipality: Site Info: Lot: Concession: Concession Name: Easting NAD83: Northing NAD83: Zone: UTM Reliability:	4/17/2018 Yes Yes 3108 7 PEEL CALEDON TOWN (ALBION) 001 07 CON	

Elevation:

17

wwr

604647

4856168 UTM83

margin of error: 30 m - 100 m

Order No: 20200206257

Elevrc:

East83:

North83:

Org CS:

UTMRC:

UTMRC Desc:

Location Method:

Zone:

Bore Hole ID: 1007035000

DP2BR:
Spatial Status:
Code OB:
Code OB Desc:
Open Hole:
Cluster Kind:
Date Completed:
Remarks:

Elevrc Desc:

Location Source Date:

Improvement Location Source: Improvement Location Method: Source Revision Comment:

Supplier Comment:

Annular Space/Abandonment

Sealing Record

Plug ID: 1007261177

 Layer:
 1

 Plug From:
 0

 Plug To:
 157

 Plug Depth UOM:
 ft

Pipe Information

 Pipe ID:
 1007261170

 Casing No:
 0

Casing No: Comment: Alt Name:

Construction Record - Casing

Casing ID: 1007261174

Layer: Material:

Open Hole or Material:

Depth From: Depth To: Casing Diameter:

Casing Diameter UOM: inch Casing Depth UOM: ft

Construction Record - Screen

Screen ID: 1007261175

Layer: Slot:

Screen Top Depth: Screen End Depth: Screen Material: Screen Depth LION:

Screen Depth UOM: ft Screen Diameter UOM: inch

Screen Diameter:

Hole Diameter

Hole ID: 1007261172

Diameter: Depth From: Depth To:

Number of Direction/ Elev/Diff Site DB Map Key Records Distance (m) (m)

Hole Depth UOM: ft Hole Diameter UOM: inch

161 1 of 1 ESE/59.2 227.9 / -7.05 lot 1 con 7 **WWIS** ON

Well ID: 4903323

Construction Date: Primary Water Use: Domestic

Sec. Water Use:

Final Well Status: Water Supply

Water Type: Casing Material: Audit No: Tag:

Construction Method:

Elevation (m): Elevation Reliability: Depth to Bedrock: Well Depth: Overburden/Bedrock:

Pump Rate: Static Water Level: Flowing (Y/N): Flow Rate: Clear/Cloudy:

Data Entry Status: Data Src:

Date Received: 10/17/1969

Selected Flag: Yes

Abandonment Rec:

Contractor: 1622 Form Version: 1

Owner: Street Name:

PEEL County:

Municipality: CALEDON TOWN (ALBION)

Site Info: Lot:

001 Concession: 07 CON Concession Name:

Easting NAD83: Northing NAD83: Zone:

UTM Reliability:

Bore Hole Information

Bore Hole ID: 10318161 Elevation: DP2BR: Elevrc:

165

Spatial Status:

Code OB:

Code OB Desc: Bedrock

Open Hole:

Cluster Kind:

Date Completed: 9/3/1969

Remarks: Elevrc Desc:

Location Source Date:

Improvement Location Source: Improvement Location Method: Source Revision Comment:

Supplier Comment:

East83: 604664.6 4856173 North83:

Org CS:

Zone:

UTMRC:

UTMRC Desc: margin of error: 30 m - 100 m

227.516418

Order No: 20200206257

Location Method:

Overburden and Bedrock

Materials Interval

932041196 Formation ID:

Layer: Color: YELLOW General Color: Mat1: 05 Most Common Material: CLAY

Mat2:

Other Materials:

Mat3:

Other Materials:

Formation Top Depth: 2 Formation End Depth: 23 Formation End Depth UOM: ft

Overburden and Bedrock

Materials Interval

Formation ID: 932041199

 Layer:
 5

 Color:
 3

 General Color:
 BLUE

 Mat1:
 05

 Most Common Material:
 CLAY

Mat2:

Other Materials:

Mat3:

Other Materials:

Formation Top Depth: 98
Formation End Depth: 147
Formation End Depth UOM: ft

Overburden and Bedrock

Materials Interval

Formation ID: 932041198

Layer:

Color:

General Color:

Mat1: 11

Most Common Material: GRAVEL

Mat2:

Other Materials: Mat3: Other Materials:

Formation Top Depth: 97
Formation End Depth: 98

Formation End Depth UOM:

Overburden and Bedrock

Materials Interval

Formation ID: 932041202

 Layer:
 8

 Color:
 2

 General Color:
 GREY

 Mat1:
 17

 Most Common Material:
 SHALE

Mat2:

Other Materials:

Mat3:

Other Materials:

Formation Top Depth: 165
Formation End Depth: 170
Formation End Depth UOM: ft

Overburden and Bedrock

Materials Interval

Formation ID: 932041195

Layer: 1

Color:

General Color:

Mat1: 02

Most Common Material: TOPSOIL

Mat2:

Other Materials:

Mat3:

Other Materials:

Formation Top Depth: 0
Formation End Depth: 2
Formation End Depth UOM: ft

Overburden and Bedrock

Materials Interval

Formation ID: 932041197

 Layer:
 3

 Color:
 3

 General Color:
 BLUE

 Mat1:
 05

 Most Common Material:
 CLAY

 Mat2:
 12

 Other Materials:
 STONES

Mat3:

Other Materials:

Formation Top Depth: 23
Formation End Depth: 97
Formation End Depth UOM: ft

Overburden and Bedrock

Materials Interval

Formation ID: 932041201

 Layer:
 7

 Color:
 3

 General Color:
 BLUE

 Mat1:
 05

 Most Common Material:
 CLAY

Mat2:

Other Materials:

Mat3:

Other Materials:

Formation Top Depth: 159
Formation End Depth: 165
Formation End Depth UOM: ft

Overburden and Bedrock

Materials Interval

Formation ID: 932041200

Layer: 6

Color:

General Color:

Mat1: 14

Most Common Material: HARDPAN

Mat2:

Other Materials:

Mat3:

Other Materials:

Formation Top Depth: 147
Formation End Depth: 159
Formation End Depth UOM: ft

Method of Construction & Well

<u>Use</u>

Method Construction ID:

Method Construction Code:

Method Construction: Cable Tool

Other Method Construction:

Pipe Information

 Pipe ID:
 10866731

 Casing No:
 1

Comment: Alt Name:

Construction Record - Casing

Casing ID:930525593Layer:1Material:1Open Hole or Material:STEELDepth From:30525593

Depth To: 165
Casing Diameter: 5
Casing Diameter UOM: inch
Casing Depth UOM: ft

Construction Record - Casing

 Casing ID:
 930525594

 Layer:
 2

Material:

Open Hole or Material: OPEN HOLE

Depth From:

Depth To:170Casing Diameter:5Casing Diameter UOM:inchCasing Depth UOM:ft

Results of Well Yield Testing

Pump Test ID: 994903323

47

Pump Set At: Static Level:

Final Level After Pumping: 53
Recommended Pump Depth: 70
Pumping Rate: 6
Flowing Rate: 6
Levels UOM: ft
Rate UOM: GPM
Water State After Test: Code: 1
Water State After Test: CLEAR

Water State After Test: CL
Pumping Test Method: 1
Pumping Duration HR: 99
Pumping Duration MIN: 59
Flowing: N

Water Details

 Water ID:
 933791341

 Layer:
 1

 Kind Code:
 1

 Kind:
 FRESH

Water Found Depth: 165
Water Found Depth UOM: ft

WNW/158.2 244.9 / 9.95 162 1 of 1 lot 4 con 6 **WWIS CALEDON ON**

Well ID: 4909668 Data Entry Status:

Construction Date: Data Src: Primary Water Use:

Sec. Water Use:

Final Well Status: **Observation Wells**

Water Type: Casing Material:

Audit No: Z21570 A016949 Tag:

Construction Method: Elevation (m): Elevation Reliability:

Depth to Bedrock: Well Depth:

Overburden/Bedrock:

Pump Rate: Static Water Level: Flowing (Y/N): Flow Rate: Clear/Cloudy:

Date Received: 3/22/2005 Selected Flag: Yes Abandonment Rec:

6607 Contractor: Form Version: 3 Owner:

SW CORNER OF HEALY RD& HWY 50 Street Name:

County:

CALEDON TOWN (ALBION) Municipality:

PTS1&2 REP43R-2477 SAVE&ADD EPT PTS Site Info:

1&2 RO 947-247

004 Lot: Concession: 06 Concession Name: CON

Easting NAD83: Northing NAD83:

Zone:

UTM Reliability:

Bore Hole Information

Bore Hole ID: 11323401 Elevation: 245.433074

DP2BR: Spatial Status:

Code OB:

Code OB Desc: Overburden

Open Hole: Cluster Kind:

11/10/2004 Date Completed:

Remarks: Elevrc Desc:

Location Source Date:

Improvement Location Source: Improvement Location Method: **Source Revision Comment:** Supplier Comment:

Overburden and Bedrock

Materials Interval

933021085 Formation ID:

Layer: 2 2 Color: **GREY** General Color: 05 Most Common Material: **CLAY** Mat2: 06 SILT

Other Materials: Mat3:

Other Materials:

Formation Top Depth: 4 Formation End Depth: 7.5 Formation End Depth UOM: m

Overburden and Bedrock

Materials Interval

Elevrc: Zone:

17 East83: 603095 North83: 4857366 Org CS: UTM83 **UTMRC**:

UTMRC Desc: margin of error: 30 m - 100 m

Order No: 20200206257

Location Method:

Formation ID: 933021084

 Layer:
 1

 Color:
 6

 General Color:
 BROWN

 Mat1:
 06

 Most Common Material:
 SILT

Mat2: 05 Other Materials: CLAY

Mat3:

Other Materials:

Formation Top Depth: 0 Formation End Depth: 4 Formation End Depth UOM: m

Annular Space/Abandonment

Sealing Record

 Plug ID:
 933266246

 Layer:
 2

 Plug From:
 4.3

 Plug To:
 7.5

 Plug Depth UOM:
 m

Annular Space/Abandonment

Sealing Record

Plug ID: 933266245

 Layer:
 1

 Plug From:
 0

 Plug To:
 4.3

 Plug Depth UOM:
 m

Method of Construction & Well

<u>Use</u>

Method Construction ID:
Method Construction Code:
Method Construction:

6
Boring

Other Method Construction:

Pipe Information

 Pipe ID:
 11338256

 Casing No:
 1

Casing No.
Comment:
Alt Name:

Construction Record - Casing

 Casing ID:
 930866468

 Layer:
 1

 Material:
 5

 Open Hole or Material:
 PLASTIC

 Depth From:
 0

 Depth To:
 4.5

Depth To: 4.5
Casing Diameter: 5.1
Casing Diameter UOM: cm
Casing Depth UOM: m

Construction Record - Screen

Map Key	Number Records		Direction/ Distance (m)	Elev/Diff (m)	Site		DB
Screen ID: Layer: Slot: Screen Top I Screen End I Screen Mater Screen Depth Screen Diame	Depth: rial: n UOM: eter UOM:		933412054 1 10 4.5 7.5 5 m cm 6.4				
Water Details	i						
Water ID: Layer: Kind Code: Kind: Water Found Water Found		1 :	934058543 1 0 m				
Hole Diamete	<u>er</u>						
Hole ID: Diameter: Depth From: Depth To: Hole Depth U Hole Diamete			11543292 15 0 7.5 m cm				
<u>163</u>	1 of 1		ESE/105.7	227.9 / -7.05	12130 Albion-Vaugha Bolton ON	n Road	EHS
Status: C Report Type: Standa Report Date: 09-DE			l Express Report 15		Nearest Intersection: Municipality: Client Prov/State: Search Radius (km): X: Y:	Caledon ON .25 -79.69737 43.851515	
164	1 of 21		WNW/247.2	244.9 / 9.95	Home Depot Canada 12760 Highway 50 Bolton ON L7E 4G1		GEN
Generator No Status:):	ON9149	515		PO Box No: Country:		
Approval Yea Contam. Faci	ility:	07,08			Choice of Contact: Co Admin:		
MHSW Facilit SIC Code: SIC Description	•	452999	All Other Miscellane	Phone No Admin: rous General Merchandise Stores			
<u>Detail(s)</u>							
Waste Class: Waste Class			221 LIGHT FUELS				
Waste Class: Waste Class			242 HALOGENATED PE	ESTICIDES			
Waste Class:			251				

Site DB Map Key Number of Direction/ Elev/Diff Records Distance (m) (m) OIL SKIMMINGS & SLUDGES Waste Class Desc: Waste Class: 252 Waste Class Desc: WASTE OILS & LUBRICANTS Waste Class: 331 Waste Class Desc: WASTE COMPRESSED GASES Waste Class: Waste Class Desc: ACID WASTE - OTHER METALS Waste Class: ACID WASTE - HEAVY METALS Waste Class Desc: Waste Class: **ALKALINE WASTES - OTHER METALS** Waste Class Desc: Waste Class: PAINT/PIGMENT/COATING RESIDUES Waste Class Desc: Waste Class: 146 Waste Class Desc: OTHER SPECIFIED INORGANICS Waste Class: Waste Class Desc: CHEMICAL FERTILIZER WASTES WNW/247.2 Krown Rust Control Centre 164 2 of 21 244.9 / 9.95 SPL 12760 Hwy 50 and Heeley Rd, Bolton Caledon ON 6271-7U2RUB Ref No: Discharger Report: Site No: Material Group: Incident Dt: Health/Env Conseq: Year: Client Type: Incident Cause: Unknown Sector Type: Other Agency Involved: Incident Event: Contaminant Code: Nearest Watercourse: FUEL (N.O.S.) Contaminant Name: Site Address: Contaminant Limit 1: Site District Office: Contam Limit Freq 1: Site Postal Code: Site Region: Contaminant UN No 1: Site Municipality: Caledon **Environment Impact:** Possible Nature of Impact: Surface Water Pollution Site Lot: Receiving Medium: Site Conc: Receiving Env: Northing: MOE Response: Planned Field Response Easting: Dt MOE Arvl on Scn: Site Geo Ref Accu: 7/17/2009 MOE Reported Dt: Site Map Datum: **Dt Document Closed:** Watercourse Spills SAC Action Class: Incident Reason: Spill Source Type: Home Depot<UNOFFICIAL> Site Name: Site County/District: Site Geo Ref Meth: Incident Summary: Home Depot/ Rust King: Hydrocarbon to CB, unk amt. Contaminant Qty:

164 3 of 21 WNW/247.2 244.9 / 9.95 Home Depot of Canada Inc.

12760 Highway 50 Caledon, Regional Municipality of Peel L7E 4G1 TOWN OF **EBR**

Order No: 20200206257

CALEDON

EBR Registry No: 011-1846 Decision Posted:

Direction/ Elev/Diff Site DB Map Key Number of Records Distance (m) (m)

4561-8AWRBA Ministry Ref No: **Exception Posted:**

Notice Type: Instrument Decision Section: Notice Stage: 803704322 Act 1: April 16, 2012 Notice Date: Act 2:

Proposal Date: December 02, 2010 Site Location Map:

2010 Year:

Instrument Type: (EPA Part II.1-air) - Environmental Compliance Approval (project type: air)

Off Instrument Name:

Posted By: Company Name:

Home Depot of Canada Inc.

Site Address: Location Other: Proponent Name:

Proponent Address: 1 Concorde Gate, Suite 900, Toronto Ontario, Canada M3C 4H9

Comment Period:

URL:

Site Location Details:

12760 Highway 50 Caledon, Regional Municipality of Peel L7E 4G1 TOWN OF CALEDON

164 4 of 21 WNW/247.2 244.9 / 9.95 Home Depot of Canada Inc.

12760 Highway 50 Bolton Vaughan ON

CA

PES

Order No: 20200206257

0467-7U7PD7 Certificate #: Application Year: 2009 8/5/2009 Issue Date: Approval Type: Air Approved

Status: Application Type: Client Name: Client Address: Client City: Client Postal Code: Project Description: Contaminants:

Emission Control:

Detail Licence No:

164

WNW/247.2 244.9 / 9.95 HOME DEPOT OF CANADA INC

12760 HWY 50 **BOLTON ON L7E 4G1**

Licence No: Status: Approval Date: Report Source:

Licence Type: Vendor

5 of 21

Licence Type Code: Licence Class: Licence Control: Latitude: Longitude: Lot: Concession:

Region: District: County: Trade Name: PDF Link:

Operator Box: Operator Class: Operator No: Operator Type: Oper Area Code: Oper Phone No: Operator Ext: Operator Lot: Oper Concession: Operator Region: Operator District: **Operator County:** Op Municipality: Post Office Box: **MOE District:**

SWP Area Name:

Elev/Diff Site DB Map Key Number of Direction/ (m)

Records Distance (m)

6 of 21 WNW/247.2 244.9 / 9.95 HOME DEPOT OF CANADA INC 164 **EASR**

12760 HIGHWAY 50 **BOLTON ON L7E 4G1**

Approval No: R-003-7618222789 SWP Area Name: REGISTERED Status: MOE District:

Date: 2012-02-29 Municipality: **BOLTON**

Record Type: **EASR** Latitude: Link Source: **MOFA** Longitude: Project Type: Heating System Geometry X: Full Address: Geometry Y:

EASR-Heating System Approval Type:

http://www.accessenvironment.ene.gov.on.ca/AEWeb/ae/ViewDocument.action?documentRefID=782 Full PDF Link:

164 7 of 21 WNW/247.2 244.9 / 9.95 Home Depot of Canada Inc. **ECA**

12760 Highway 50 Bolton Caledon ON

Approval No: 0958-8N9QCS **MOE District:**

3/30/2012 Approval Date: City: Caledon

Status: Approved Longitude: Record Type: Latitude: Link Source: Geometry X: SWP Area Name: Geometry Y: Approval Type:

Project Type: Air/Noise Address:

164 8 of 21 WNW/247.2 244.9 / 9.95 Home Depot Canada **GEN** 12760 Highway 50 **Bolton ON**

Order No: 20200206257

ON9149515 Generator No: PO Box No: Country: Status:

Approval Years: 2009 Choice of Contact: Contam. Facility: Co Admin: Phone No Admin:

MHSW Facility: SIC Code: 452999

All Other Miscellaneous General Merchandise Stores SIC Description:

Detail(s)

Full Address: Full PDF Link:

Waste Class: 112

Waste Class Desc: ACID WASTE - HEAVY METALS

Waste Class: 113

Waste Class Desc: ACID WASTE - OTHER METALS

Waste Class: 122

Waste Class Desc: ALKALINE WASTES - OTHER METALS

Waste Class: 145

Waste Class Desc: PAINT/PIGMENT/COATING RESIDUES

Waste Class:

Waste Class Desc: OTHER SPECIFIED INORGANICS

Elev/Diff Site DB Map Key Number of Direction/ Records Distance (m) (m)

251 Waste Class:

Waste Class Desc: **OIL SKIMMINGS & SLUDGES**

Waste Class:

Waste Class Desc: CHEMICAL FERTILIZER WASTES

Waste Class:

LIGHT FUELS Waste Class Desc:

Waste Class: 242

Waste Class Desc: HALOGENATED PESTICIDES

Waste Class: 252

Waste Class Desc: WASTE OILS & LUBRICANTS

Waste Class: 331

Waste Class Desc: WASTE COMPRESSED GASES

164 9 of 21 WNW/247.2 244.9 / 9.95 Home Depot Canada

12760 Highway 50

GEN

Order No: 20200206257

Bolton ON

ON9149515 Generator No: PO Box No: Status: Country:

2010 Approval Years: Choice of Contact: Contam. Facility: Co Admin: Phone No Admin:

MHSW Facility:

452999 SIC Code:

SIC Description: All Other Miscellaneous General Merchandise Stores

Detail(s)

Waste Class: 251

Waste Class Desc: **OIL SKIMMINGS & SLUDGES**

Waste Class:

Waste Class Desc: ACID WASTE - HEAVY METALS

Waste Class: 331

Waste Class Desc: WASTE COMPRESSED GASES

Waste Class:

OTHER SPECIFIED INORGANICS Waste Class Desc:

Waste Class:

ALKALINE WASTES - OTHER METALS Waste Class Desc:

Waste Class: 113

ACID WASTE - OTHER METALS Waste Class Desc:

Waste Class: 221

LIGHT FUELS Waste Class Desc:

Waste Class:

Waste Class Desc: CHEMICAL FERTILIZER WASTES

Waste Class: 242

Waste Class Desc: HALOGENATED PESTICIDES

Waste Class:

Waste Class Desc: PAINT/PIGMENT/COATING RESIDUES

Waste Class:

WASTE OILS & LUBRICANTS Waste Class Desc:

164 10 of 21 WNW/247.2 244.9 / 9.95 Home Depot Canada GEN

12760 Highway 50 Bolton ON

Generator No:ON9149515PO Box No:Status:Country:

Approval Years:2011Choice of Contact:Contam. Facility:Co Admin:MHSW Facility:Phone No Admin:

SIC Code: 452999

SIC Description: All Other Miscellaneous General Merchandise Stores

Detail(s)

Waste Class: 221

Waste Class Desc: LIGHT FUELS

Waste Class: 113

Waste Class Desc: ACID WASTE - OTHER METALS

Waste Class: 147

Waste Class Desc: CHEMICAL FERTILIZER WASTES

Waste Class: 145

Waste Class Desc: PAINT/PIGMENT/COATING RESIDUES

Waste Class: 242

Waste Class Desc: HALOGENATED PESTICIDES

Waste Class: 146

Waste Class Desc: OTHER SPECIFIED INORGANICS

Waste Class: 251

Waste Class Desc: OIL SKIMMINGS & SLUDGES

Waste Class: 331

Waste Class Desc: WASTE COMPRESSED GASES

Waste Class: 252

Waste Class Desc: WASTE OILS & LUBRICANTS

Waste Class: 112

Waste Class Desc: ACID WASTE - HEAVY METALS

Waste Class: 122

Waste Class Desc: ALKALINE WASTES - OTHER METALS

164 11 of 21 WNW/247.2 244.9 / 9.95 HOME DEPOT OF CANADA INC

12760 HWY 50

BOLTON ON L7E4G1

Order No: 20200206257

Detail Licence No:Operator Box:Licence No:15049Operator Class:

Status: Operator No: Approval Date: Operator Type:

Report Source: Legacy Licenses (Excluding TS) Oper Area Code: 905

 Licence Type:
 Limited Vendor
 Oper Phone No:
 9514100

 Licence Type Code:
 23
 Operator Ext:

 Licence Class:
 01
 Operator Lot:

Licence Control: Oper Concession:
Latitude: Operator Region:
Longitude: Operator District:

Map Key Number of Direction/ Elev/Diff Site DB

Records Distance (m) (m)

Lot: Operator County:
Concession: Op Municipality:
Region: Post Office Box:
District: MOE District:

County: Trade Name: PDF Link:

164 12 of 21 WNW/247.2 244.9 / 9.95 Home Depot Canada # 7269

12760 Highway 50 Bolton ON L7E 4G1

SWP Area Name:

Generator No: ON9149515 PO Box No: Status: Country:

Approval Years: 2012 Choice of Contact:
Contam. Facility: Co Admin:
MHSW Facility: Phone No Admin:

SIC Code: 416390, 416320, 416330

SIC Description: Other Specialty-Line Building Supplies Wholesaler-Distributors, Lumber Plywood and Millwork Wholesaler-

Distributors, Hardware Wholesaler-Distributors

Detail(s)

Waste Class: 113

Waste Class Desc: ACID WASTE - OTHER METALS

Waste Class: 145

Waste Class Desc: PAINT/PIGMENT/COATING RESIDUES

Waste Class: 252

Waste Class Desc: WASTE OILS & LUBRICANTS

Waste Class: 331

Waste Class Desc: WASTE COMPRESSED GASES

Waste Class: 146

Waste Class Desc: OTHER SPECIFIED INORGANICS

Waste Class: 147

Waste Class Desc: CHEMICAL FERTILIZER WASTES

Waste Class: 251

Waste Class Desc: OIL SKIMMINGS & SLUDGES

Waste Class: 242

Waste Class Desc: HALOGENATED PESTICIDES

Waste Class: 112

Waste Class Desc: ACID WASTE - HEAVY METALS

Waste Class: 122

Waste Class Desc: ALKALINE WASTES - OTHER METALS

Waste Class: 221

Waste Class Desc: LIGHT FUELS

164 13 of 21 WNW/247.2 244.9 / 9.95 Home Depot Canada # 7269

12760 Highway 50

GEN

Order No: 20200206257

Bolton ON

 Generator No:
 ON9149515
 PO Box No:

 Status:
 Country:

Approval Years: 2013 Choice of Contact:
Contam. Facility: Co Admin:
MHSW Facility: Phone No Admin:

SIC Code: 416390, 416320, 416330

SIC Description: OTHER SPECIALTY-LINE BUILDING SUPPLIES WHOLESALER-DISTRIBUTORS, LUMBER, PLYWOOD AND

MILLWORK WHOLESALER-DISTRIBUTORS, HARDWARE WHOLESALER-DISTRIBUTORS

Detail(s)

Waste Class: 251

Waste Class Desc: OIL SKIMMINGS & SLUDGES

Waste Class: 147

Waste Class Desc: CHEMICAL FERTILIZER WASTES

Waste Class: 221

Waste Class Desc: LIGHT FUELS

Waste Class: 146

Waste Class Desc: OTHER SPECIFIED INORGANICS

Waste Class: 112

Waste Class Desc: ACID WASTE - HEAVY METALS

Waste Class: 122

Waste Class Desc: ALKALINE WASTES - OTHER METALS

Waste Class: 252

Waste Class Desc: WASTE OILS & LUBRICANTS

Waste Class: 242

Waste Class Desc: HALOGENATED PESTICIDES

Waste Class: 113

Waste Class Desc: ACID WASTE - OTHER METALS

Waste Class: 145

Waste Class Desc: PAINT/PIGMENT/COATING RESIDUES

Waste Class: 331

Waste Class Desc: WASTE COMPRESSED GASES

 164
 14 of 21
 WNW/247.2
 244.9 / 9.95
 Home Depot of Canada Inc.
 ECA

 12760 Highway 50 Bolton
 ECA

Caledon ON M3C 4H9

Geometry Y:

Approval No:0958-8N9QCSMOE District:Halton-PeelApproval Date:2012-03-30City:

 Approval Date:
 2012-03-30
 City:

 Status:
 Approved
 Longitude:
 -79.71534

 Record Type:
 ECA
 Latitude:
 43.86324

 Link Source:
 IDS
 Geometry X:

Approval Type:ECA-AIRProject Type:AIR

Address: 12760 Highway 50 Bolton

Toronto

Full Address:

Full PDF Link: https://www.accessenvironment.ene.gov.on.ca/instruments/4561-8AWRBA-14.pdf

164 15 of 21 WNW/247.2 244.9 / 9.95 Home Depot of Canada Inc.

12760 Highway 50 Bolton Vaughan ON M3C 4H9 **ECA**

SWP Area Name:

MOE District:

Geometry Y:

City:

 Records
 Distance (m)

 0467-7U7PD7

 Approval No:
 0467-7U7PD7

 Approval Date:
 2009-08-05

Status:Revoked and/or ReplacedLongitude:-79.71534Record Type:ECALatitude:43.86324Link Source:IDSGeometry X:

Link Source: IDS SWP Area Name: Toronto

Approval Type:ECA-AIRProject Type:AIR

Address: 12760 Highway 50 Bolton

Full Address:

Full PDF Link: https://www.accessenvironment.ene.gov.on.ca/instruments/8241-7TYP8W-14.pdf

164 16 of 21 WNW/247.2 244.9 / 9.95 Home Depot Canada # 7269

12760 Highway 50 Bolton ON L7E 4G1 Halton-Peel

GEN

Order No: 20200206257

Generator No: ON9149515 PO Box No:

Status:Country:CanadaApproval Years:2016Choice of Contact:CO_ADMINContam. Facility:NoCo Admin:Krista FinlayMHSW Facility:NoPhone No Admin:9056231367 Ext.

SIC Code: 416390, 416320, 416330

SIC Description: OTHER SPECIALTY-LINE BUILDING SUPPLIES WHOLESALER-DISTRIBUTORS, LUMBER, PLYWOOD AND

MILLWORK WHOLESALER-DISTRIBUTORS, HARDWARE WHOLESALER-DISTRIBUTORS

Detail(s)

Waste Class: 251

Waste Class Desc: OIL SKIMMINGS & SLUDGES

Waste Class: 221

Waste Class Desc: LIGHT FUELS

Waste Class: 145

Waste Class Desc: PAINT/PIGMENT/COATING RESIDUES

Waste Class: 122

Waste Class Desc: ALKALINE WASTES - OTHER METALS

Waste Class: 147

Waste Class Desc: CHEMICAL FERTILIZER WASTES

Waste Class: 331

Waste Class Desc: WASTE COMPRESSED GASES

Waste Class: 146

Waste Class Desc: OTHER SPECIFIED INORGANICS

Waste Class: 113

Waste Class Desc: ACID WASTE - OTHER METALS

Waste Class: 148

Waste Class Desc: INORGANIC LABORATORY CHEMICALS

Waste Class: 112

Waste Class Desc: ACID WASTE - HEAVY METALS

Waste Class: 252

Waste Class Desc: WASTE OILS & LUBRICANTS

Waste Class: 242

Waste Class Desc: HALOGENATED PESTICIDES

Map Key Number of Direction/ Elev/Diff Site DB

Records Distance (m) (m)

164 17 of 21 WNW/247.2 244.9 / 9.95 Home Depot Canada # 7269

12760 Highway 50 Bolton ON L7E 4G1

Canada

CO ADMIN

GEN

Order No: 20200206257

 Generator No:
 ON9149515
 PO Box No:

 Status:
 Country:

Status:
Approval Years: 2015
Contam. Facility: No
MHSW Facility: No

Co Admin: Krista Finlay
Phone No Admin: 9056231367 Ext.

SIC Code: 416390, 416320, 416330

SIC Description: OTHER SPECIALTY-LINE BUILDING SUPPLIES WHOLESALER-DISTRIBUTORS, LUMBER, PLYWOOD AND

MILLWORK WHOLESALER-DISTRIBUTORS, HARDWARE WHOLESALER-DISTRIBUTORS

Choice of Contact:

Detail(s)

Waste Class: 146

Waste Class Desc: OTHER SPECIFIED INORGANICS

Waste Class: 251

Waste Class Desc: OIL SKIMMINGS & SLUDGES

Waste Class: 221

Waste Class Desc: LIGHT FUELS

Waste Class: 242

Waste Class Desc: HALOGENATED PESTICIDES

Waste Class: 252

Waste Class Desc: WASTE OILS & LUBRICANTS

Waste Class: 148

Waste Class Desc: INORGANIC LABORATORY CHEMICALS

Waste Class: 112

Waste Class Desc: ACID WASTE - HEAVY METALS

Waste Class: 147

Waste Class Desc: CHEMICAL FERTILIZER WASTES

Waste Class: 113

Waste Class Desc: ACID WASTE - OTHER METALS

Waste Class: 331

Waste Class Desc: WASTE COMPRESSED GASES

Waste Class: 122

Waste Class Desc: ALKALINE WASTES - OTHER METALS

Waste Class: 145

Waste Class Desc: PAINT/PIGMENT/COATING RESIDUES

164 18 of 21 WNW/247.2 244.9 / 9.95 Home Depot Canada # 7269 GEN 12760 Highway 50

Bolton ON L7E 4G1

Generator No: ON9149515 PO Box No:

Status: Country: Canada
Approval Vers: 2014 Cheleo of Contact: CO. ADI

Approval Years:2014Choice of Contact:CO_ADMINContam. Facility:NoCo Admin:Krista FinlayMHSW Facility:NoPhone No Admin:9056231367 Ext.

SIC Code: 416390, 416320, 416330

SIC Description: OTHER SPECIALTY-LINE BUILDING SUPPLIES WHOLESALER-DISTRIBUTORS, LUMBER, PLYWOOD AND

MILLWORK WHOLESALER-DISTRIBUTORS, HARDWARE WHOLESALER-DISTRIBUTORS

Map Key Number of Direction/ Elev/Diff Site DB

Detail(s)

Waste Class: 146

Records

Waste Class Desc: OTHER SPECIFIED INORGANICS

Waste Class: 113

Waste Class Desc: ACID WASTE - OTHER METALS

Waste Class: 148

Waste Class Desc: INORGANIC LABORATORY CHEMICALS

Distance (m)

(m)

Waste Class: 145

Waste Class Desc: PAINT/PIGMENT/COATING RESIDUES

Waste Class: 252

Waste Class Desc: WASTE OILS & LUBRICANTS

Waste Class: 331

Waste Class Desc: WASTE COMPRESSED GASES

Waste Class: 147

Waste Class Desc: CHEMICAL FERTILIZER WASTES

Waste Class: 22°

Waste Class Desc: LIGHT FUELS

Waste Class: 122

Waste Class Desc: ALKALINE WASTES - OTHER METALS

Waste Class: 242

Waste Class Desc: HALOGENATED PESTICIDES

Waste Class: 251

Waste Class Desc: OIL SKIMMINGS & SLUDGES

Waste Class: 112

Waste Class Desc: ACID WASTE - HEAVY METALS

164 19 of 21 WNW/247.2 244.9 / 9.95 HOME DEPOT CANADA, THE # 7269

12760 Highway 50 Bolton ON L7E 4G1 GEN

Order No: 20200206257

Generator No: ON9149515 PO Box No:

Status: Registered Country: Canada

Approval Years:As of Dec 2018Choice of Contact:Contam. Facility:Co Admin:MHSW Facility:Phone No Admin:

SIC Code: SIC Description:

Detail(s)

Waste Class: 112 C

Waste Class Desc: Acid solutions - containing heavy metals

Waste Class: 113 C

Waste Class Desc: Acid solutions - containing other metals and non-metals

Waste Class: 122 C

Waste Class Desc: Alkaline slutions - containing other metals and non-metals (not cyanide)

Waste Class: 145 l

Map Key Number of Direction/ Elev/Diff Site DB
Records Distance (m) (m)

Waste Class Desc: Wastes from the use of pigments, coatings and paints

Waste Class: 145 L

Waste Class Desc: Wastes from the use of pigments, coatings and paints

Waste Class: 146 T

Waste Class Desc: Other specified inorganic sludges, slurries or solids

Waste Class: 147

Waste Class Desc: Chemical fertilizer wastes

Waste Class: 148

Waste Class Desc: Misc. wastes and inorganic chemicals

Waste Class: 221 I
Waste Class Desc: Light fuels

Waste Class: 242 A

Waste Class Desc: Halogenated pesticides and herbicides

Waste Class: 251 L

Waste Class Desc: Waste oils/sludges (petroleum based)

Waste Class: 251 T

Waste Class Desc: Waste oils/sludges (petroleum based)

Waste Class: 252 L

Waste Class Desc: Waste crankcase oils and lubricants

Waste Class: 331 A

Waste Class Desc: Waste compressed gases including cylinders

Waste Class: 331

Waste Class Desc: Waste compressed gases including cylinders

Waste Class: 331 L

Waste Class Desc: Waste compressed gases including cylinders

164 20 of 21 WNW/247.2 244.9 / 9.95 HOME DEPOT OF CANADA INC.

12760 HWY 50

BOLTON ON L7E4G1

Detail Licence No:Operator Box:Licence No:15059Operator Class:Status:Operator No:

Approval Date:

Report Source: Legacy Licenses (Excluding TS)

Licence Type: Limited Vendor

Licence Type Code: 23

Licence Class: 01
Licence Control:
Latitude:
Longitude:

Lot: Concession: Region: District: County:

Trade Name: PDF Link:

Licenses (Excluding TS) Oper Area Code: 905
Vendor Oper Phone No: 9514100

Operator Ext:
Operator Lot:
Oper Concession:
Operator Region:
Operator District:
Operator County:
Op Municipality:
Post Office Box:
MOE District:
SWP Area Name:

Operator Type:

164 21 of 21 WNW/247.2 244.9 / 9.95 HOME DEPOT CANADA, THE # 7269 12760 Highway 50

Map Key Number of Direction/ Elev/Diff Site DB

Records Distance (m) (m)

Bolton ON L7E 4G1

Generator No: ON9149515 PO Box No:

Status: Registered Country: Canada

Approval Years: As of Oct 2019 Choice of Contact:
Contam. Facility: Co Admin:
MHSW Facility: Phone No Admin:
SIC Code:

Detail(s)

SIC Description:

Waste Class: 251 T

Waste Class Desc: Waste oils/sludges (petroleum based)

Waste Class: 331

Waste Class Desc: Waste compressed gases including cylinders

Waste Class: 122 C

Waste Class Desc: Alkaline slutions - containing other metals and non-metals (not cyanide)

Waste Class: 252 L

Waste Class Desc: Waste crankcase oils and lubricants

Waste Class: 331

Waste Class Desc: Waste compressed gases including cylinders

Waste Class: 221 I
Waste Class Desc: Light fuels

Waste Class: 251 L

Waste Class Desc: Waste oils/sludges (petroleum based)

Waste Class: 145 L

Waste Class Desc: Wastes from the use of pigments, coatings and paints

Waste Class: 147 T

Waste Class Desc: Chemical fertilizer wastes

Waste Class: 331 A

Waste Class Desc: Waste compressed gases including cylinders

Waste Class: 148 I

Waste Class Desc: Misc. wastes and inorganic chemicals

Waste Class: 145

Waste Class Desc: Wastes from the use of pigments, coatings and paints

Waste Class: 113 C

Waste Class Desc: Acid solutions - containing other metals and non-metals

Waste Class: 146 T

Waste Class Desc: Other specified inorganic sludges, slurries or solids

Waste Class: 242 A

Waste Class Desc: Halogenated pesticides and herbicides

Waste Class: 112 C

Waste Class Desc: Acid solutions - containing heavy metals

165 1 of 1 SE/206.0 228.7 / -6.26 lot 1 con 6 Caledon ON WWIS

Order No: 20200206257

Map Key Number of Direction/ Elev/Diff Site DB
Records Distance (m) (m)

Well ID: 7245314

Construction Date:
Primary Water Use: Monitoring

Sec. Water Use:

Final Well Status: Observation Wells

Water Type: Casing Material:

Audit No: Z208147
Tag: A182032

Tag:
Construction Method:
Elevation (m):

Elevation (m):
Elevation Reliability:
Depth to Bedrock:
Well Depth:
Overburden/Bedrock:

Pump Rate: Static Water Level: Flowing (Y/N): Flow Rate: Clear/Cloudy: Data Entry Status:

Data Src:

Date Received: 7/24/2015 Selected Flag: Yes

Abandonment Rec:

Contractor: 7360 Form Version: 7

Owner: Street Name:

County: PEEL

Municipality: CALEDON TOWN (ALBION)

 Site Info:
 001

 Lot:
 06

 Concession:
 06

 Concession Name:
 CON

Easting NAD83: Northing NAD83:

Zone:

UTM Reliability:

Bore Hole Information

Bore Hole ID: 1005508188

DP2BR: Spatial Status: Code OB: Code OB Desc: Open Hole: Cluster Kind:

Date Completed: 7/16/2015

Remarks: Elevrc Desc:

Location Source Date:

Improvement Location Source: Improvement Location Method: Source Revision Comment:

Supplier Comment:

Elevrc:

Elevation: Elevrc:

Zone: 17
East83: 604487
North83: 4855947
Org CS: UTM83
UTMRC: 4

UTMRC Desc: margin of error : 30 m - 100 m

228.954513

Order No: 20200206257

Location Method: wwr

Overburden and Bedrock

Materials Interval

Formation ID: 1005672628

Layer: 2

Color:

General Color:

Mat1: 28

Most Common Material: SAND

Mat2:

Other Materials:

Mat3: 91

Other Materials: WATER-BEARING

Formation Top Depth: 5
Formation End Depth: 10
Formation End Depth UOM: ft

Overburden and Bedrock

Materials Interval

Formation ID: 1005672629

Layer:

Color:

General Color:

Map Key Number of Direction/ Elev/Diff Site DB Records Distance (m) (m)

 Mat1:
 05

 Most Common Material:
 CLAY

 Mat2:
 06

 Other Materials:
 SILT

Mat3:

Other Materials:
Formation Top Depth: 10
Formation End Depth: 15

Formation End Depth UOM:

Overburden and Bedrock Materials Interval

matorialo mtorvar

Formation ID: 1005672627

ft

Layer:

Color:

General Color:

Mat1: 05
Most Common Material: CLAY

Mat2: 06 Other Materials: SILT

Mat3:

Other Materials:
Formation Top Depth: 0
Formation End Depth: 5
Formation End Depth UOM: ft

Annular Space/Abandonment

Sealing Record

Plug ID: 1005672636

 Layer:
 1

 Plug From:
 3

 Plug To:
 0

 Plug Depth UOM:
 ft

Method of Construction & Well

<u>Use</u>

Method Construction ID:
Method Construction Code:
Method Construction:
Boring

Other Method Construction:

Pipe Information

Pipe ID: 1005672626

Casing No:

Comment: Alt Name:

Construction Record - Casing

Casing ID: 1005672632

Layer: 1 Material: 5

Open Hole or Material: PLASTIC

Depth From:0Depth To:5Casing Diameter:2Casing Diameter UOM:inchCasing Depth UOM:ft

Number of Direction/ Elev/Diff Site DB Map Key

Records

Distance (m)

(m)

Construction Record - Screen

Screen ID: 1005672633

Layer: Slot: .1 Screen Top Depth: 5 15 Screen End Depth: Screen Material: 5 Screen Depth UOM: ft Screen Diameter UOM: inch Screen Diameter: 2.5

Water Details

Water ID: 1005672631

Layer: Kind Code: 8 Untested Kind: Water Found Depth: Water Found Depth UOM: ft

Hole Diameter

Hole ID: 1005672630

6 Diameter: Depth From: 0 Depth To: 15 Hole Depth UOM: ft Hole Diameter UOM: inch

> 1 of 1 NW/14.1 246.8 / 11.90 South of Healey Rd/Hwy 50 intersection 166 **EHS Bolton ON**

> > Nearest Intersection:

Order No: 20200206257

Client Prov/State:

Municipality:

Order No: 20070430012

Status:

Report Type: CAN - Basic Report

5/3/2007 0.25 Report Date: Search Radius (km): Date Received: 4/30/2007 -79.716531 X: Previous Site Name: Y: 43.863619

Lot/Building Size: none

Additional Info Ordered: Fire Insur. Maps And /or Site Plans; City Directory

1 of 1 WNW/75.1 246.1 / 11.16 12788 REGIONAL ROAD 50 167 HINC **CALEDON ON**

FS INC 0808-04398 External File Num: Fuel Occurrence Type: Pipeline Strike 7/29/2008 Date of Occurrence: Fuel Type Involved: Natural Gas

Status Desc: Completed - Causal Analysis(End) Incident/Near-Miss Occurrence (FS) Job Type Desc: Construction Site (pipeline strike) Oper. Type Involved:

Service Interruptions: Yes No Property Damage:

Fuel Life Cycle Stage: Transmission, Distribution and Transportation

Root Cause: Equipment/Material/Component:No Procedures:No Root Cause: Maintenance:No Design:No Training:No

Management:No Human Factors:Yes

Reported Details:

Gaseous Fuel Fuel Category: Occurrence Type: Incident

Number of Direction/ Elev/Diff Site DB Map Key Records Distance (m) (m)

Industry Stakeholder (Licensee/Registration/Certificate Holder, Facility Owner, etc.) Affiliation:

246.2 / 11.33

County Name: Approx. Quant. Rel: Nearby body of water: Enter Drainage Syst.: Approx. Quant. Unit: Environmental Impact:

170 1 of 8

WNW/129.1 246.2 / 11.33 PHELAN BROS. ELECTRIC DIST. LTD.

PHELAN BROS. ELECTRIC DIST. LTD. 31-272

GEN

GEN

GEN

Order No: 20200206257

55 HEALY RD. **BOLTON ON LOP 1A6**

PO Box No:

Choice of Contact:

Phone No Admin:

55 HEALY RD. **BOLTON ON LOP 1A6**

Choice of Contact:

Phone No Admin:

55 HEALEY ROAD, UNIT 7 **BOLTON ON L7E 5A2**

Choice of Contact:

Phone No Admin:

Co Admin:

PO Box No:

Country:

Co Admin:

Country:

Co Admin:

Generator No: ON0692700

Status:

Approval Years: 86,87,88,89,90 Contam. Facility:

MHSW Facility: SIC Code:

3311

SIC Description: SMALL ELECT. APPL.

Detail(s)

170

Waste Class: 213

PETROLEUM DISTILLATES Waste Class Desc:

WNW/129.1

Generator No: ON0692700

2 of 8

Status:

Approval Years: 92,93,94,95,96,97,98 Contam. Facility:

MHSW Facility:

SIC Code:

3311

SMALL ELECT. APPL. SIC Description:

Detail(s)

Waste Class:

Waste Class Desc: PETROLEUM DISTILLATES

3 of 8 WNW/129.1 246.2 / 11.33 EXPLORANIUM G.S. LTD. 49-096 170

Generator No: ON1591600 PO Box No: Country:

Status: Approval Years: 92,93,94,95,96,97,98

Contam. Facility: MHSW Facility:

SIC Code: 3911

SIC Description: INDICAT., ETC. INST.

Detail(s)

Waste Class:

Waste Class Desc: ALIPHATIC SOLVENTS

Waste Class: 241

Number of Elev/Diff Site DB Map Key Direction/ Records Distance (m) (m) HALOGENATED SOLVENTS Waste Class Desc: 170 4 of 8 WNW/129.1 246.2 / 11.33 GEORBON (OUT OF BUS) 17-741 **GEN** 55 HEALEY ROAD C/O 290 HEALEY ROAD **BOLTON ON L7E 5A2** Generator No: ON1673500 PO Box No: Country: Status: Approval Years: 92,93,94,95,96,97,98 Choice of Contact: Contam. Facility: Co Admin: MHSW Facility: Phone No Admin: SIC Code: 4561 SIC Description: GEN. FREIGHT TRUCK. Detail(s) Waste Class: 212 ALIPHATIC SOLVENTS Waste Class Desc: Waste Class: 252 Waste Class Desc: WASTE OILS & LUBRICANTS 170 5 of 8 WNW/129.1 246.2 / 11.33 Induclose Caps and Plugs Ltd. SCT 55 Healey Rd Unit 4 **Bolton ON L7E 5A2** 01-AUG-87 Established: Plant Size (ft2): 4500 Employment: --Details--Description: Industrial Machinery, Equipment and Supplies Wholesaler-Distributors SIC/NAICS Code: 417230 Description: All Other Plastic Product Manufacturing SIC/NAICS Code: 326198 Description: Hardware Wholesaler-Distributors SIC/NAICS Code: Industrial Machinery, Equipment and Supplies Wholesaler-Distributors Description: SIC/NAICS Code: 417230 170 6 of 8 WNW/129.1 246.2 / 11.33 Charles Printing Company Ltd. SCT 55 Healey Rd Unit 7 **Bolton ON L7E 5A2** Established: 01-AUG-43 Plant Size (ft2): Employment: --Details--Description: **Quick Printing** SIC/NAICS Code: 323114

Order No: 20200206257

Description: Other Printing **SIC/NAICS Code:** 323119

Description: Digital Printing **SIC/NAICS Code:** 323115

Elev/Diff Site DB Map Key Number of Direction/ Records Distance (m) (m)

7 of 8 WNW/129.1 246.2 / 11.33 55 Healy Rd, Bolton 170

Caledon ON

SPL

SCT

Order No: 20200206257

5080-7ELR4H Ref No: Discharger Report:

Site No: Material Group: Incident Dt: Health/Env Conseq: Year: Client Type: Incident Cause: Sector Type:

Incident Event: Agency Involved: Contaminant Code: Nearest Watercourse: Contaminant Name: Site Address:

Contaminant Limit 1: Site District Office: Halton-Peel Contam Limit Freq 1: Site Postal Code:

Site Region: Contaminant UN No 1: **Environment Impact:** Possible Site Municipality:

Nature of Impact: Site Lot: Receiving Medium: Site Conc: Receiving Env: Northing:

MOE Response: No Field Response Easting: Dt MOE Arvl on Scn: Site Geo Ref Accu:

MOE Reported Dt: 5/13/2008 Site Map Datum: Dt Document Closed: 7/22/2008 SAC Action Class:

Incident Reason: Car fire<UNOFFICIAL> Site Name:

Site County/District:

Site Geo Ref Meth: Car Fire - fire water discharge to storm ditch Incident Summary:

170 8 of 8 WNW/129.1 246.2 / 11.33 Phelan Brothers Elect Dist

55 Healey Rd Unit 1 **Bolton ON L7E 5A2**

Source Type:

Caledon

Land Spills

Established: 01-JAN-76 8000 Plant Size (ft2):

Employment:

--Details--

Contaminant Qty:

Description: Industrial Machinery, Equipment and Supplies Wholesaler-Distributors

SIC/NAICS Code: 417230

Electrical Wiring and Construction Supplies Wholesaler-Distributors Description:

SIC/NAICS Code: 416110

Other New Motor Vehicle Parts and Accessories Wholesaler-Distributors Description:

SIC/NAICS Code: 415290

Description: Electrical Wiring and Construction Supplies Wholesaler-Distributors

SIC/NAICS Code: 416110

1 of 1 SE/208.5 229.2 / -5.66 lot 1 con 6 171 **WWIS** Caledon ON

Well ID: 7245316 Data Entry Status:

Construction Date: Data Src:

7/24/2015 Monitoring Primary Water Use: Date Received:

Sec. Water Use: Selected Flag: Yes **Observation Wells** Final Well Status: Abandonment Rec:

7360 Water Type: Contractor:

DB Number of Direction/ Elev/Diff Site Map Key Records Distance (m) (m)

Casing Material: Form Version:

7 Audit No: Z208149 Owner: A182090 Tag: Street Name:

Construction Method: County: PEEL Elevation (m): Municipality: CALEDON TOWN (ALBION)

Elevation Reliability: Site Info: Depth to Bedrock: Lot: 001

Well Depth: 06 Concession: . Overburden/Bedrock: Concession Name: CON

Pump Rate: Easting NAD83: Static Water Level: Northing NAD83:

Flowing (Y/N): Zone: UTM Reliability: Flow Rate:

Bore Hole Information

Clear/Cloudy:

1005508205 229.887496 Bore Hole ID: Elevation:

DP2BR: Elevrc: Spatial Status: Zone: 17 604535 Code OB: East83: Code OB Desc: North83: 4855896 Open Hole: Org CS: UTM83 Cluster Kind:

UTMRC: Date Completed: 7/16/2015 **UTMRC Desc:** margin of error: 30 m - 100 m

Order No: 20200206257

Location Method: Remarks: Elevrc Desc:

Overburden and Bedrock

Materials Interval

Location Source Date: Improvement Location Source: Improvement Location Method: Source Revision Comment: Supplier Comment:

1005672649 Formation ID:

Layer: 2

Color:

General Color: 05 Mat1:

Most Common Material: CLAY Mat2: 06 Other Materials: SILT

Mat3:

Other Materials:

Formation Top Depth: 5 Formation End Depth: 20 Formation End Depth UOM: ft

Overburden and Bedrock

Materials Interval

Formation ID: 1005672648

Layer:

Color: General Color:

Mat1: 05 Most Common Material: CLAY Mat2: 06

Other Materials: SILT

Mat3:

Other Materials:

DB Map Key Number of Direction/ Elev/Diff Site Records Distance (m) (m)

Formation Top Depth: 0 Formation End Depth: 5 ft Formation End Depth UOM:

Annular Space/Abandonment

Sealing Record

1005672656 Plug ID:

Layer: 1 Plug From: 8 0 Plug To: Plug Depth UOM: ft

Method of Construction & Well

<u>Use</u>

Method Construction ID: 6 **Method Construction Code: Method Construction:** Boring

Other Method Construction:

Pipe Information

1005672647 Pipe ID:

Casing No:

Comment: Alt Name:

Construction Record - Casing

1005672652 Casing ID:

Layer: 1

Material: 5 Open Hole or Material:

PLASTIC

Depth From: 10 Depth To: Casing Diameter: 2 Casing Diameter UOM: inch Casing Depth UOM: ft

Construction Record - Screen

Screen ID: 1005672653

Layer: 1 Slot: .1 Screen Top Depth: 10 20 Screen End Depth: Screen Material: 5 Screen Depth UOM: ft Screen Diameter UOM: inch Screen Diameter: 2.5

Hole Diameter

Hole ID: 1005672650

Diameter: 6 0 Depth From: 20 Depth To: Hole Depth UOM: ft Hole Diameter UOM: inch Map Key Number of Direction/ Elev/Diff Site DB
Records Distance (m) (m)

172 1 of 1 NW/30.9 248.3 / 13.38 Challenger Valve Manufacturing

60-1 Healey RD unit #4 Bolton ON L7E 5S5 **GEN**

EBR

SCT

Order No: 20200206257

Generator No: ON8661768 PO Box No:

Status: Country: Canada

 Approval Years:
 2014
 Choice of Contact:
 CO_OFFICIAL

 Contam. Facility:
 No
 Co Admin:
 Ron Shatowski

 MHSW Facility:
 No
 Phone No Admin:
 905-857-7125 Ext.

 SIC Code:
 332910

SIC Code: 332910
SIC Description: METAL VALVE MANUFACTURING

Detail(s)

Waste Class: 145

Waste Class Desc: PAINT/PIGMENT/COATING RESIDUES

Waste Class: 211

Waste Class Desc: AROMATIC SOLVENTS

Waste Class: 213

Waste Class Desc: PETROLEUM DISTILLATES

173 1 of 1 WNW/235.7 245.8 / 10.91 CVM Valve Manufacturing Inc.

60 Healey Road Suite 4 Caledon Ontario L7E 5A6

Caledon ON

EBR Registry No:IA04E0243Decision Posted:Ministry Ref No:2134-5W8NP6Exception Posted:

Notice Type:Instrument DecisionSection:Notice Stage:803003176Act 1:Notice Date:September 09, 2004Act 2:

Proposal Date: February 18, 2004 Site Location Map:

Year: 2004

Instrument Type: (EPA s. 9) - Approval for discharge into the natural environment other than water (i.e. Air)

Off Instrument Name:

Posted By:
Company Name: CVM Valve Manufacturing Inc.

Site Address: Location Other: Proponent Name:

Proponent Address: 60 Healey Road , 4, Caledon Ontario, L7E 5A6

Comment Period:

URL:

Site Location Details:

60 Healey Road Suite 4 Caledon Ontario L7E 5A6 Caledon

174 1 of 21 WNW/241.6 245.8 / 10.88 TANCO CHEMICALS LTD.

60 HEALEY RD UNIT 13 BOLTON ON L7E 5T4

 Established:
 1972

 Plant Size (ft²):
 7800

 Employment:
 8

--Details--

Description: Synthetic Dye and Pigment Manufacturing

Мар Кеу	Number Records		Direction/ Distance (m)	Elev/Diff (m)	Site	DB
SIC/NAICS C	Code:		325130			
Description: SIC/NAICS C			Other Basic Organi 325190	ic Chemical Manuf	acturing	
174	2 of 21		WNW/241.6	245.8 / 10.88	TANCO CHEMICALS LTD 60 HEALEY RD UNIT 13 BOLTON ON L7E 5T4	SCT
Established: Plant Size (fi Employment	t²):		1972 7800 8			
Details Description: SIC/NAICS C			GUM AND WOOD 2861	CHEMICALS		
Description: SIC/NAICS C			CYCLIC ORGANIC 2865	CRUDES AND IN	ITERMEDIATES, AND ORGANIC DYES AND PIGMENTS	
174	3 of 21		WNW/241.6	245.8 / 10.88	ALBION RENTAL FRANK DORNEY MGMT. 60 HEALEY ROAD, UNIT 1 & 2 BOLTON ON L7E 5A5	GEN
Generator No Status: Approval Ye		ON1360	0800		PO Box No: Country: Choice of Contact:	
Contam. Fac MHSW Facili SIC Code: SIC Descript	cility: lity:	9911	IND. MACH. RENT	'AL	Co Admin: Phone No Admin:	
<u>Detail(s)</u>						
Waste Class Waste Class			252 WASTE OILS & LU	JBRICANTS		
<u>174</u>	4 of 21		WNW/241.6	245.8 / 10.88	ALBION RENTAL 02-417 FRANK DORNEY MGMT. 60 HEALEY ROAD, UNIT 1 & 2 BOLTON ON L7E 5A5	GEN
Generator N	lo:	ON1360	0800		PO Box No:	
Status: Approval Ye Contam. Fac MHSW Facili	cility:	92,93,94	4,95,96,97,98		Country: Choice of Contact: Co Admin: Phone No Admin:	
SIC Code: SIC Descript		9911	IND. MACH. RENT	AL		
Detail(s)						
Waste Class Waste Class			252 WASTE OILS & LU	JBRICANTS		
174	5 of 21		WNW/241.6	245.8 / 10.88	Challenger Valve Manufacturing 60-1 Healey RD unit #4	GEN

Order No: 20200206257

Map Key Number of Direction/ Elev/Diff Site DB
Records Distance (m) (m)

Bolton ON LTE 5S5

Generator No: ON8661768

Status: Approval Years: Contam. Facility: MHSW Facility: SIC Code:

02,03,04,05,06,07,08

Choice of Contact: Co Admin: Phone No Admin:

PO Box No:

Country:

SIC Description:

Detail(s)

Waste Class: 145

Waste Class Desc: PAINT/PIGMENT/COATING RESIDUES

Waste Class: 211

Waste Class Desc: AROMATIC SOLVENTS

Waste Class: 213

Waste Class Desc: PETROLEUM DISTILLATES

174 6 of 21 WNW/241.6 245.8 / 10.88 Accurate Acrylics

60 Healey Rd Unit 10 Bolton ON L7E 5A6 SCT

SCT

Order No: 20200206257

Established: 01-JUL-89
Plant Size (ft²): 3000

Employment:

--Details--

Description: All Other Plastic Product Manufacturing

SIC/NAICS Code: 326198

Description: Showcase, Partition, Shelving and Locker Manufacturing

SIC/NAICS Code: 337215

Description: All Other Plastic Product Manufacturing

SIC/NAICS Code: 326198

Description: Other Ornamental and Architectural Metal Product Manufacturing

SIC/NAICS Code: 332329

174 7 of 21 WNW/241.6 245.8 / 10.88 Challenger Valve Manufacturing

60 Healey Rd Unit 4 Bolton ON L7E 5A5

Established: 01-JUN-96 Plant Size (ft²): 3000

Employment:

--Details--

Description: All Other General-Purpose Machinery Manufacturing

SIC/NAICS Code: 333990

Description: Measuring, Medical and Controlling Devices Manufacturing

SIC/NAICS Code: 334512

Description: Metal Valve Manufacturing

SIC/NAICS Code: 332910

Number of Direction/ Elev/Diff Site DB Map Key Records Distance (m) (m)

Metal Valve Manufacturing Description:

SIC/NAICS Code: 332910

Semiconductor and Other Electronic Component Manufacturing Description:

SIC/NAICS Code: 334410

174 8 of 21 WNW/241.6 245.8 / 10.88 Hammersteel Rustorations Inc.

60 Healey Road, Suite 5 Caledon Ontario L7E

EBR

CA

Order No: 20200206257

5A6 Caledon

ON

IA04E0293 Decision Posted: EBR Registry No: Ministry Ref No: 1778-5W8LEQ Exception Posted:

Notice Type: Instrument Decision Section: Act 1: Notice Stage: 803004674 Notice Date: July 07, 2004 Act 2: February 27, 2004 Proposal Date: Site Location Map:

2004 Year:

Instrument Type: (EPA s. 9) - Approval for discharge into the natural environment other than water (i.e. Air)

Off Instrument Name:

Posted By:

Hammersteel Rustorations Inc. Company Name:

Site Address: Location Other: Proponent Name:

Proponent Address: 60 Healey Road, , 5, Caledon Ontario, L7E 5A6

Comment Period:

URL:

Site Location Details:

60 Healey Road, Suite 5 Caledon Ontario L7E 5A6 Caledon

174 9 of 21 WNW/241.6 245.8 / 10.88 Hammersteel Rustorations Inc.

> 60 Healey Road, Caledon ON

Certificate #: 4563-62DSAY 2004 Application Year:

Issue Date: 6/29/2004 Approval Type: Air Approved Status: Application Type:

Client Name: Client Address: Client City: Client Postal Code: **Project Description:**

Contaminants: **Emission Control:**

WNW/241.6 245.8 / 10.88 CVM Valve Manufacturing Inc. 174 10 of 21 CA 60 Healey Road

Caledon ON

Certificate #: 8434-642Q5E Application Year: 2004 8/24/2004 Issue Date: Approval Type: Air

Number of Direction/ Elev/Diff Site DB Map Key Records Distance (m) (m)

Status:

Application Type: Client Name: Client Address: Client City: Client Postal Code: Project Description: Contaminants:

Emission Control:

174

Approved

Revoked and/or Replaced

WNW/241.6 245.8 / 10.88

Maratek Environmental Inc.

60 Healey Rd Caledon ON L7E 5A5

Total Area (ha):

Landfill Cap (m3):

Transfer Area (ha):

Transfer Cap (m³):

Transfer Cert No:

Inciner. Area (ha):

Process Area (m3):

Process Vol (m3):

Site Concession:

MOE District:

Latitude:

Longitude:

Geometry X:

Geometry Y:

District Office:

Process Feed (m3):

Site Region/County: SWP Area Name:

Toronto

Halton-Peel

43.862891999999995

-79.71853999999999 -79.71853999999999

43.862891999999995

Process Cap (m3/d):

Inciner. Cap (t):

A210527 Approval No:

11 of 21

Mob Unit Cert No:

EBR Registry No:

Status: Facility Type:

Record Type: **ECA** Link Source: IDS

WASTE DISPOSAL SITES Project Type:

Application Status:

2008-10-16 Issue Date:

Input Date: Date Received: Est Closure Date: Mobile Capacity: Mobile Units: Mobile Description: **Prop City:**

Prop Postal: Prop Phone: Serial Link:

ECA-WASTE DISPOSAL SITES Approval Type:

Proponent: Prop Address:

Proponent County/District:

Full Address:

Site Lot:

Waste Class Code: Waste Class: Waste Type: Waste Type Other: Waste Description: Landfill Monitoring: Landfill Ctrl Type: Site Closing Description: Project Description:

Municipalities Served: Approval Description: Other Approvals/Permits:

PDF URL:

https://www.accessenvironment.ene.gov.on.ca/instruments/1802-7J5PZU-14.pdf

12 of 21 174

WNW/241.6

60 Healey Rd

245.8 / 10.88

Maratek Environmental Inc. 60 Healey Rd Unit 8-9 **Bolton ON L7E 5A5**

Established: 01-JAN-87

Plant Size (ft2): Employment:

Order No: 20200206257

SCT

WDS

erisinfo.com | Environmental Risk Information Services

Elev/Diff DB Map Key Number of Direction/ Site (m)

Records

Distance (m)

All Other Miscellaneous Chemical Product Manufacturing Description:

SIC/NAICS Code: 325999

Description: All Other General-Purpose Machinery Manufacturing

333990 SIC/NAICS Code:

Waste Treatment and Disposal Description:

SIC/NAICS Code: 562210

Non-Ferrous Metal (except Copper and Aluminum) Rolling, Drawing, Extruding and Alloying Description:

SIC/NAICS Code:

Description: Remediation Services

SIC/NAICS Code: 562910

WNW/241.6 245.8 / 10.88 Challenger Valve Manufacturing 174 13 of 21

60-1 Healey RD unit #4

GEN

Order No: 20200206257

Bolton ON

Generator No: ON8661768 PO Box No: Status: Country:

2009 Choice of Contact: Approval Years: Contam. Facility: Co Admin: MHSW Facility: Phone No Admin:

SIC Code: 332910

SIC Description: Metal Valve Manufacturing

Detail(s)

--Details--

Waste Class: 145

Waste Class Desc: PAINT/PIGMENT/COATING RESIDUES

Waste Class:

AROMATIC SOLVENTS Waste Class Desc:

Waste Class:

Waste Class Desc: PETROLEUM DISTILLATES

174 14 of 21 WNW/241.6 245.8 / 10.88 Challenger Valve Manufacturing **GEN**

60-1 Healey RD unit #4

Bolton ON

ON8661768 PO Box No: Generator No: Country: Status:

Approval Years: 2010 Choice of Contact: Contam. Facility: Co Admin:

MHSW Facility: Phone No Admin:

SIC Code: 332910

SIC Description: Metal Valve Manufacturing

Detail(s)

Waste Class: 145

PAINT/PIGMENT/COATING RESIDUES Waste Class Desc:

Waste Class: 213

PETROLEUM DISTILLATES Waste Class Desc:

Waste Class: 211

Waste Class Desc: AROMATIC SOLVENTS Map Key Number of Direction/ Elev/Diff Site DB Records Distance (m) (m)

GEN

Order No: 20200206257

174 15 of 21 WNW/241.6 245.8 / 10.88 Challenger Valve Manufacturing 60-1 Healey RD unit #4

Bolton ON

Generator No: ON8661768 PO Box No: Status: Country:

Approval Years: 2011 Choice of Contact:
Contam. Facility: Co Admin:
MHSW Facility: Phone No Admin:

SIC Code: 332910

SIC Description: Metal Valve Manufacturing

Waste Class: 213

Detail(s)

Detail(s)

Waste Class Desc: PETROLEUM DISTILLATES

Waste Class: 145

Waste Class Desc: PAINT/PIGMENT/COATING RESIDUES

Waste Class: 211

Waste Class Desc: AROMATIC SOLVENTS

174 16 of 21 WNW/241.6 245.8 / 10.88 Challenger Valve Manufacturing 60-1 Healey RD unit #4

Bolton ON LTE 5S5

Generator No: ON8661768 PO Box No:

Status: Country: Approval Years: 2012 Choice of Contact:

Contam. Facility:

MHSW Facility:

SIC Code:

332910

Choice of Contact
Contac

SIC Description: Metal Valve Manufacturing

inetal valve manufacturing

Waste Class: 213

Waste Class Desc: PETROLEUM DISTILLATES

Waste Class: 145

Waste Class Desc: PAINT/PIGMENT/COATING RESIDUES

Waste Class: 211

Waste Class Desc: AROMATIC SOLVENTS

174 17 of 21 WNW/241.6 245.8 / 10.88 Challenger Valve Manufacturing GEN

60-1 Healey RD unit #4

Bolton ON

 Generator No:
 ON8661768
 PO Box No:

 Status:
 Country:

Approval Years: 2013 Choice of Contact:
Contam. Facility: Co Admin:
MHSW Facility: Phone No Admin:

SIC Code: 332910

SIC Description: METAL VALVE MANUFACTURING

Detail(s)

Elev/Diff Site DB Map Key Number of Direction/ Records Distance (m) (m) 211 Waste Class: Waste Class Desc: AROMATIC SOLVENTS Waste Class: Waste Class Desc: PAINT/PIGMENT/COATING RESIDUES Waste Class: PETROLEUM DISTILLATES Waste Class Desc: 174 18 of 21 WNW/241.6 245.8 / 10.88 CVM Valve Manufacturing Inc. **ECA** 60 Healey Road Caledon ON Approval No: 8434-642Q5E **MOE District:** Halton-Peel 2004-08-24 Approval Date: City: Approved Longitude: -79.71850599999999 Status: Record Type: **ECA** Latitude: 43.86278 IDS Link Source: Geometry X: SWP Area Name: Toronto Geometry Y: Approval Type: **ECA-AIR** Project Type: AIR Address: 60 Healey Road Full Address: Full PDF Link: https://www.accessenvironment.ene.gov.on.ca/instruments/2134-5W8NP6-14.pdf WNW/241.6 174 19 of 21 245.8 / 10.88 Hammersteel Rustorations Inc. **ECA** 60 Healey Road, Caledon ON L7E 5A6 Approval No: 4563-62DSAY **MOE District:** Halton-Peel 2004-06-29 Approval Date: City: Approved Longitude: Status: -79.71853999999999 Record Type: **ECA** Latitude: 43.862891999999995 Link Source: IDS Geometry X: Toronto SWP Area Name: Geometry Y: Approval Type: **ECA-AIR** Project Type: AIR Address: 60 Healey Road, Full Address: Full PDF Link: https://www.accessenvironment.ene.gov.on.ca/instruments/1778-5W8LEQ-14.pdf 20 of 21 WNW/241.6 245.8 / 10.88 174 Challenger Valve Manufacturing **GEN** 60-1 Healey RD Unit #4 **Bolton ON L7E 5S5** ON8661768 Generator No: PO Box No: Status: Registered Country: Canada Approval Years: As of Dec 2018 Choice of Contact: Contam. Facility: Co Admin:

Order No: 20200206257

Phone No Admin: MHSW Facility: SIC Code:

SIC Description:

Detail(s)

Waste Class: 145 L

Waste Class Desc: Wastes from the use of pigments, coatings and paints

Waste Class:

Waste Class Desc: Aromatic solvents and residues

Map Key	Number Records		Elev/Diff (m)	Site	DB
Waste Class: Waste Class D	esc:	213 I Petroleum distillates	3		
<u>174</u>	21 of 21	WNW/241.6	245.8 / 10.88	Challenger Valve Manufacturing 60-1 Healey RD Unit #4 Bolton ON L7E 5S5	GEN
Generator No: Status: Approval Year Contam. Facili MHSW Facility SIC Code: SIC Descriptio	rs: ity: r:	ON8661768 Registered As of Oct 2019		PO Box No: Country: Canada Choice of Contact: Co Admin: Phone No Admin:	
Detail(s)					
Waste Class: Waste Class D	esc:	145 L Wastes from the use	e of pigments, coa	atings and paints	
Waste Class: Waste Class D	esc:	211 H Aromatic solvents a	nd residues		
Waste Class: Waste Class D	esc:	213 I Petroleum distillates	3		
<u>175</u>	1 of 20	NW/94.3	248.9 / 13.98	MONTERRA LUMBER MILLS LIMITED 12833 HWY 50 BOLTON ON L7E 1M5	SCT
Established: Plant Size (ft²): Employment:	:	1991 10000 30			
Details Description: SIC/NAICS Cod	de:	MILLWORK 2431			
<u>175</u>	2 of 20	NW/94.3	248.9 / 13.98	MONTERRA LUMBER MILLS LIMITED 12833 HIGHWAY 50 BOLTON ON L7E 1M5	SCT
Established: Plant Size (ft²): Employment:	:	1991 10000 30			
Details Description: SIC/NAICS Cod	de:	MILLWORK 2431			
<u>175</u>	3 of 20	NW/94.3	248.9 / 13.98	Monterra Lumber Mills Ltd. 12833 Hwy 50 Bolton ON L7E 1M5	SCT
Established: Plant Size (ft²): Employment:	:	8/1/1991 10000			

Order No: 20200206257

Elev/Diff Site DB Map Key Number of Direction/ (m)

Records Distance (m)

--Details--Other Millwork Description:

SIC/NAICS Code: 321919

Description: Wood Window and Door Manufacturing

SIC/NAICS Code: 321911

175 4 of 20 NW/94.3 248.9 / 13.98 Monterra Lumber Mills Limited

12833 Highway 50 South, Bolton Caledon

Ontario Caledon

ON

IA01E0691 EBR Registry No: **Decision Posted:** Ministry Ref No: 1754-4WUPNP **Exception Posted:**

Instrument Decision Notice Type: Section: Notice Stage: 800479029 Act 1: Notice Date: March 31, 2008 Act 2:

May 18, 2001 Site Location Map: Proposal Date:

2001 Year:

(EPA s. 9) - Approval for discharge into the natural environment other than water (i.e. Air) Instrument Type:

Off Instrument Name:

Posted By:

Monterra Lumber Mills Limited Company Name:

Site Address: Location Other: Proponent Name:

12833 Highway 50 South, Bolton Ontario, L7E 1M5 Proponent Address:

Comment Period:

URL:

Site Location Details:

12833 Highway 50 South, Bolton Caledon Ontario Caledon

175 5 of 20 NW/94.3 248.9 / 13.98 UNITED LUMBER HOME HARDWARE **PES**

12833 HWY 50 S. **BOLTON ON L7E1M5**

416

Detail Licence No: 23-01-06433-0 Operator Box: 06433 Licence No: Operator Class: Status: Operator No:

Approval Date: Operator Type: Report Source: Legacy Licenses (Excluding TS) Oper Area Code:

Limited Vendor 8573050 Licence Type: Oper Phone No: Licence Type Code: 23 Operator Ext: Licence Class: 01 Operator Lot: Licence Control: 0 Oper Concession:

Operator Region: 3 Latitude: Longitude: Operator District: Lot: Operator County: 49 Concession: Op Municipality:

Region: 3 Post Office Box: **MOE District:** District: 1 County: 49 SWP Area Name:

Trade Name: PDF Link:

> 175 6 of 20 NW/94.3 248.9 / 13.98 MONTERRA LUMBER MILLS LIMITED

GEN

Order No: 20200206257

EBR

Map Key Number of Direction/ Elev/Diff Site DB

Records Distance (m) (m)

12833 HWY. #50 SOUTH BOLTON ON L7E 5R9

Generator No: ON1764100 PO Box No: Status: Country:

Approval Years: 93,97,98 Choice of Contact:
Contam. Facility: Co Admin:
MHSW Facility: Phone No Admin:

SIC Code: 2512

SIC Description: SAWMILL & PLANING

Detail(s)

Waste Class: 145

Waste Class Desc: PAINT/PIGMENT/COATING RESIDUES

Waste Class: 148

Waste Class Desc: INORGANIC LABORATORY CHEMICALS

Waste Class: 212

Waste Class Desc: ALIPHATIC SOLVENTS

Waste Class: 252

Waste Class Desc: WASTE OILS & LUBRICANTS

Waste Class: 263

Waste Class Desc: ORGANIC LABORATORY CHEMICALS

175 7 of 20 NW/94.3 248.9 / 13.98 MONTERRA LUMBER MILLS LIMITED

12833 HWY. #50 BOLTON ON L7E 1M5 **GEN**

Order No: 20200206257

Generator No: ON1764100 PO Box No: Status: Country:

Approval Years: 94,95,96 Choice of Contact:
Contam. Facility: Co Admin:
MHSW Facility: Phone No Admin:

SIC Code: 2512

SIC Description: SAWMILL & PLANING

Detail(s)

Waste Class: 145

Waste Class Desc: PAINT/PIGMENT/COATING RESIDUES

175 8 of 20 NW/94.3 248.9 / 13.98 MONTERRA LUMBER MILLS LTD. 12833 HIGHWAY 50 SOUTH GEN

BOLTON ON L7E 5R9

Generator No: ON1764100 PO Box No:

Status: Country:

Approval Years: 99,00,01,02,03,04,05,06,07,08 Choice of Contact:
Contam. Facility: Co Admin:
MHSW Facility: Phone No Admin:

SIC Code: 2512

SIC Description: SAWMILL & PLANING

Detail(s)

Waste Class: 148

Waste Class Desc: INORGANIC LABORATORY CHEMICALS

Мар Кеу	Number Records		Elev/Diff) (m)	Site	DB
Waste Class: Waste Class		145 PAINT/PIGMENT	COATING RESIDU	ES	
Waste Class: Waste Class		212 ALIPHATIC SOLV	VENTS		
Waste Class: Waste Class		252 WASTE OILS & L	UBRICANTS		
Waste Class: Waste Class		263 ORGANIC LABO	RATORY CHEMICA	LS	
<u>175</u>	9 of 20	NW/94.3	248.9 / 13.98	Monterra Lumber Mills Ltd. 12833 Hwy 50 Bolton ON L7E 1M5	SCT
Established: Plant Size (ft ² Employment:		01-AUG-91 10000			
Details Description: SIC/NAICS Co	ode:	Other Millwork 321919			
Description: SIC/NAICS Co	ode:	Wood Window an 321911	nd Door Manufacturin	ng	
175	10 of 20	NW/94.3	248.9 / 13.98	UNITED LUMBER HOME HARDWARE 12833 HWY 50 ST BOLTON ON L7E 1M5	PES
Detail Licence Licence No: Status: Approval Date Report Source Licence Type Licence Class Licence Conte Latitude: Longitude: Lot: Concession: Region: District: County: Trade Name: PDF Link:	e: e: e: e: c: c: s:	Limited Vendor 23		Operator Box: Operator Class: Operator No: Operator Type: Oper Area Code: Oper Phone No: Operator Ext: Operator Lot: Oper Concession: Operator Region: Operator District: Operator County: Op Municipality: Post Office Box: MOE District: SWP Area Name:	
175	11 of 20	NW/94.3	248.9 / 13.98	UNITED LUMBER AND BUILDING SUPPLIES COMPANY LTD 12833 HWY 50 SOUTH BOLTON ON	GEN
Generator No Status: Approval Yea Contam. Faci MHSW Facilit SIC Code:	nrs: ility:	ON5134408 06 444130		PO Box No: Country: Choice of Contact: Co Admin: Phone No Admin:	

Order No: 20200206257

Number of Direction/ Elev/Diff Site DB Map Key Records Distance (m) (m)

SIC Description: Hardware Stores

Detail(s)

Waste Class: 145

Waste Class Desc: PAINT/PIGMENT/COATING RESIDUES

175 12 of 20 NW/94.3 248.9 / 13.98 UNITED LUMBER HOME HARDWARE PES

12833 HWY 50 ST **BOLTON ON L7E1M5**

Operator Box:

Operator Class: Operator No:

Operator Type:

Oper Area Code:

Oper Phone No:

Operator Ext:

Detail Licence No: Licence No: Status:

Approval Date: Report Source:

Licence Type:

Licence Type Code: Licence Class: Licence Control: Latitude: Longitude: Lot: Concession: Region: District:

County:

Trade Name: PDF Link:

Vendor

Operator Lot: Oper Concession: Operator Region: **Operator District: Operator County:** Op Municipality: Post Office Box: **MOE District:** SWP Area Name:

175 13 of 20 NW/94.3 248.9 / 13.98

Monterra Lumber Mills Limited 12833 Highway 50 South, Bolton

CA

Order No: 20200206257

Caledon ON

2978-58NL5Q Certificate #: Application Year: 2008 3/28/2008 Issue Date: Air Approval Type: Status:

Client Name: Client Address: Client City: Client Postal Code: Project Description: Contaminants: **Emission Control:**

Application Type:

Approved

MONTERRA LUMBER MILLS LTD. 175 14 of 20 NW/94.3 248.9 / 13.98 GEN 12833 HIGHWAY 50 SOUTH

BOLTON ON

ON1764100 PO Box No:

Status: Country: 2009 Choice of Contact: Approval Years: Contam. Facility: Co Admin: MHSW Facility: Phone No Admin:

416320, 321999 SIC Code:

SIC Description: Lumber Plywood and Millwork Wholesaler-Distributors, All Other Miscellaneous Wood Product Manufacturing

Generator No:

Elev/Diff Site DB Map Key Number of Direction/

Records Distance (m) (m)

Detail(s)

Waste Class:

Waste Class Desc: PAINT/PIGMENT/COATING RESIDUES

Waste Class: 252

Waste Class Desc: WASTE OILS & LUBRICANTS

MONTERRA LUMBER MILLS LTD. 175 15 of 20 NW/94.3 248.9 / 13.98

12833 HIGHWAY 50 SOUTH

GEN

BOLTON ON

ON1764100 Generator No: PO Box No: Status: Country:

2010 Approval Years:

Choice of Contact: Co Admin: Contam. Facility: MHSW Facility: Phone No Admin:

416320, 321999 SIC Code:

SIC Description: Lumber Plywood and Millwork Wholesaler-Distributors, All Other Miscellaneous Wood Product Manufacturing

Detail(s)

Waste Class: 145

Waste Class Desc: PAINT/PIGMENT/COATING RESIDUES

Waste Class: 252

Waste Class Desc: WASTE OILS & LUBRICANTS

175 16 of 20 NW/94.3 248.9 / 13.98 MONTERRA LUMBER MILLS LTD. **GEN**

12833 HIGHWAY 50 SOUTH

BOLTON ON

Generator No: ON1764100 PO Box No:

Status: Country:

2011 Choice of Contact: Approval Years: Contam. Facility: Co Admin: MHSW Facility: Phone No Admin:

SIC Code: 416320, 321999

SIC Description: Lumber Plywood and Millwork Wholesaler-Distributors, All Other Miscellaneous Wood Product Manufacturing

Detail(s)

Waste Class: 252

Waste Class Desc: WASTE OILS & LUBRICANTS

Waste Class: 145

Waste Class Desc: PAINT/PIGMENT/COATING RESIDUES

17 of 20 NW/94.3 248.9 / 13.98 175 UNITED LUMBER HOME HARDWARE PES 12833 HWY 50 ST

905

8576970

Order No: 20200206257

BOLTON ON L7E1M5

Detail Licence No: Operator Box: Licence No: 13825 Operator Class: Operator No: Status: Approval Date: Operator Type:

Legacy Licenses (Excluding TS) Report Source:

Oper Area Code: Oper Phone No: Limited Vendor Licence Type:

Licence Type Code: 23 Operator Ext: Licence Class: 01 Operator Lot: Licence Control: Oper Concession: Latitude: Operator Region:

Мар Кеу	Numbe Record		Elev/Diff m) (m)	Site		DB
Longitude: Lot: Concession Region: District: County: Trade Name PDF Link:				Operator District: Operator County: Op Municipality: Post Office Box: MOE District: SWP Area Name:		
<u>175</u>	18 of 20	NW/94.3	248.9 / 13.98	Monterra Lumber M 12833 Highway 50 S Caledon ON L7E 1N	South, Bolton	ECA
Approval No Approval Da Status: Record Type Link Source SWP Area N Approval Ty Project Type Address: Full Addres. Full PDF Lin	ate: e: e: lame: vpe: e:		v 50 South, Bolton	MOE District: City: Longitude: Latitude: Geometry X: Geometry Y:	Halton-Peel -79.7166 43.86414	
175	19 of 20	NW/94.3	248.9 / 13.98	MONTERRA LUMBI 12833 Highway 50 S Caledon ON L7E 1N	ER MILLS LIMITED	EASR
Approval No Status: Date: Record Typ Link Source Project Type Full Addres: Approval Ty Full PDF Lin	e: :: e: s: vpe:	R-010-3110425099 REGISTERED 2018-04-26 EASR MOFA Air Emissions EASR-Air Emis http://www.acce		SWP Area Name: MOE District: Municipality: Latitude: Longitude: Geometry X: Geometry Y:	Toronto Halton-Peel Caledon 43.86527778 -79.71666667 Document.action?documentRef	FID=2059608
<u>175</u>	20 of 20	NW/94.3	248.9 / 13.98	UNITED LUMBER H 12833 HWY 50 S. BOLTON ON L7E1N		PES
Detail Licence No: Licence No: Status: Approval Date: Report Source: Licence Type: Licence Class: Licence Control: Latitude: Longitude: Lot: Concession: Region: District: County:		06433 Legacy Licenses (Excluding Retail Vendor Class 03 21 03	ing TS)	Operator Box: Operator Class: Operator No: Operator Type: Oper Area Code: Oper Phone No: Operator Ext: Operator Lot: Oper Concession: Operator Region: Operator County: Operator County: Op Municipality: Post Office Box: MOE District: SWP Area Name:	416 8573050	

Order No: 20200206257

County: Trade Name:

Elev/Diff Site DB Map Key Number of Direction/ Records Distance (m) (m)

PDF Link:

Order No:

176 1 of 1 SE/113.8 226.9 / -8.05 Plan of Survey of Part of the East Half of Lot 1,

Concession 6 Caledon ON

20151007130

Status: С

Report Type: **Custom Report** Report Date: 15-OCT-15 Date Received: 07-OCT-15

Previous Site Name: Lot/Building Size: Additional Info Ordered: Nearest Intersection: Municipality:

Client Prov/State: ON Search Radius (km): .25

-79.698152 X: Y: 43.849007

EHS

SPL

177 1 of 1 NW/39.9 248.9 / 13.98 12841 HIGHWAY 50 **HINC BOLTON ON**

FS INC 0612-04531 External File Num: Fuel Occurrence Type: Pipeline Strike Date of Occurrence: 11/10/2006 Fuel Type Involved: Natural Gas

Completed - Causal Analysis(End) Status Desc: Incident/Near-Miss Occurrence (FS) Job Type Desc:

Oper. Type Involved: Commercial (e.g. restaurant, business unit, etc)

Yes Service Interruptions: Property Damage: No Utilization Fuel Life Cycle Stage:

Root Cause: Equipment/Material/Component:No Root Cause: Procedures:Yes Maintenance:No Design:No Training:

Yes Management:Yes Human Factors:Yes

Reported Details:

Gaseous Fuel Fuel Category: Occurrence Type: Incident

Affiliation: Industry Stakeholder (Licensee/Registration/Certificate Holder, Facility Owner, etc.)

County Name: Peel

Approx. Quant. Rel: Nearby body of water: Enter Drainage Syst.: Approx. Quant. Unit: Environmental Impact:

> 178 1 of 1 NW/51.1 249.9 / 15.03 HWY 50 and Healy Rd, Bolton BELL CANADA

MANHOLE<UNOFFICIAL>

Oils

Other

Halton-Peel

HWY 50 AND HEALY RD, BOLTON

Order No: 20200206257

Caledon ON

Discharger Report:

Health/Env Conseq:

Nearest Watercourse:

Material Group:

Client Type:

Sector Type: Agency Involved:

Site Address:

4171-6WPQZG Ref No:

Site No:

Incident Dt: 12/20/2006

Year:

Incident Cause:

Incident Event: Contaminant Code:

Contaminant Name: **GASOLINE**

Contaminant Limit 1: Contam Limit Freq 1: Contaminant UN No 1:

Environment Impact: Confirmed Nature of Impact: Other Impact(s)

Water Receiving Medium: Receiving Env:

Site District Office: Site Postal Code: Site Region:

Site Municipality: Site Lot:

Caledon

Site Conc: Northing:

Elev/Diff Site DB Map Key Number of Direction/ Records Distance (m) (m)

Easting:

Site Geo Ref Accu:

SAC Action Class:

Site Map Datum:

Source Type:

MOE Response:

Dt MOE Arvl on Scn: 12/21/2006 **MOE** Reported Dt:

Dt Document Closed: Incident Reason:

Site Name:

HWY 50 AND HEALY RD, BOLTON

Site County/District: Site Geo Ref Meth:

Bell: evidence of pet.product in manhole Incident Summary:

Contaminant Qty: unknown L

1 of 67 WNW/249.1 246.9 / 11.96 MARATEK ENVIRONMENTAL INC. 179

64 HEALEY ROAD, BOLTON

CA

CA

SCT

Order No: 20200206257

CALEDON TOWN ON

Certificate #: 8-3045-94-Application Year: 94 2/9/1994 Issue Date: Approval Type: Industrial air Approved Status:

Application Type: Client Name: Client Address: Client City: Client Postal Code:

Project Description: VENT. HOOD FOR SMELTING CRUCIBLE Suspended Particulate Matter, Nitrogen Oxides Contaminants:

Emission Control: No Controls

MARATEK ENVIRONMENTAL INC. 2 of 67 WNW/249.1 246.9 / 11.96 179

64 HEALEY RD., UNIT 10, BOLTON

CALEDON TOWN ON

8-3449-94-Certificate #: Application Year: 94 10/5/1994 Issue Date: Industrial air Approval Type: Approved Status:

Application Type: Client Name: Client Address: Client City: Client Postal Code:

WATER BLAZE EVAPORATOR WB-50 **Project Description:**

Contaminants: Nitrogen Oxides, Methane (Incl. Hydrocarbons Expr. As Ch4

Emission Control: No Controls

R J S METAL PRECISION INC. 3 of 67 WNW/249.1 246.9 / 11.96 179

64 HEALEY RD

BOLTON ON L7E 5A4

1992 Established: Plant Size (ft2): 0 Employment: 4

--Details--

All Other Miscellaneous Fabricated Metal Product Manufacturing Description:

SIC/NAICS Code: 332999

Elev/Diff DB Map Key Number of Direction/ Site Records Distance (m) (m) 4 of 67 WNW/249.1 246.9 / 11.96 179 MARATEK ENVIRONMENTAL SPL 64 HEALY RD BOLTON, ONT **CALEDON TOWN ON** 148403 Ref No: Discharger Report: Site No: Material Group: Incident Dt: 10/24/1997 Health/Env Conseq: Year: Client Type: Incident Cause: OTHER TRANSPORTATION ACCIDENT Sector Type: Incident Event: Agency Involved: Contaminant Code: Nearest Watercourse: Contaminant Name: Site Address: Contaminant Limit 1: Site District Office: Contam Limit Freq 1: Site Postal Code: Site Region: Contaminant UN No 1: Environment Impact: NOT ANTICIPATED Site Municipality: 21401 Nature of Impact: Site Lot: Receiving Medium: LAND Site Conc: Receiving Env: Northing: MOE Response: Easting: Dt MOE Arvl on Scn: Site Geo Ref Accu: 10/24/1997 MOE Reported Dt: Site Map Datum: Dt Document Closed: SAC Action Class: Incident Reason: **ERROR** Source Type: Site Name: Site County/District: Site Geo Ref Meth: MARATEK ENV: 4L POTASSIUM HYDROXIDE SPILLED TO ROAD. CLEANED UP. Incident Summary: Contaminant Qty: 5 of 67 WNW/249.1 246.9 / 11.96 MARATEK ENVIRONMENTAL 179 SPL 64 HEALY RD BOLTON, ONT **CALEDON TOWN ON** Ref No: 158374 Discharger Report: Site No: Material Group: Incident Dt:

7/26/1998 Health/Env Conseq: Client Type: Year: Incident Cause: PIPE/HOSE LEAK Sector Type: Incident Event: Agency Involved: Contaminant Code: Nearest Watercourse: Contaminant Name: Site Address: Site District Office: Contaminant Limit 1: Contam Limit Freq 1: Site Postal Code:

Contaminant UN No 1:

Environment Impact: NOT ANTICIPATED Site Municipality: 21401

Nature of Impact: Site Lot:

Receiving Medium: LAND Site Conc:
Receiving Env: Northing:
MOE Response: Easting:
DEMOG And on Son:

 Dt MOE Arvl on Scn:
 Site Geo Ref Accu:

 MOE Reported Dt:
 7/26/1998
 Site Map Datum:

 Dt Document Closed:
 SAC Action Class:

 Incident Reason:
 EQUIPMENT FAILURE
 Source Type:

Site Name: Site County/District:

Site Geo Ref Meth:
Incident Summary:

Contaminant Qty:

MARATEK ENVIRONMENTAL: 100 L PHOTO FIXER TO GROUND

Order No: 20200206257

Map Key Number Records			Elev/Diff (m) 246.9 / 11.96	Site	DB
		WNW/249.1		MARATEK ENVIRONMENTAL 64 HEALEY RD, UNITS 8-10 64 HEALY RD BOLTON, ONT CALEDON TOWN ON	SPL
Ref No:		159819		Discharger Report:	
Site No:		0/0// 000		Material Group:	
Incident Dt: Year:		9/6/1998		Health/Env Conseq: Client Type:	
Incident Ca	use:	PIPE/HOSE LEAK		Sector Type:	
Incident Eve				Agency Involved:	
Contaminar Contaminar				Nearest Watercourse: Site Address:	
Contaminar				Site District Office:	
Contam Lin	-			Site Postal Code:	
Contaminar Environmer		NOT ANTICIPATED		Site Region: Site Municipality: 21401	
Nature of In	•			Site Lot:	
Receiving Medium:		LAND		Site Conc: Northing:	
MOE Respo				Rorumg. Easting:	
Dt MOE Arvl on Scn:				Site Geo Ref Accu:	
MOE Repor		9/6/1998		Site Map Datum: SAC Action Class:	
Dt Document Closed: Incident Reason: Site Name: Site County/District: Site Geo Ref Meth:		OVERSTRESS/OVERPRESS	SURE	Source Type:	
Incident Sur Contaminar	mmary:	MARATEK ENV-50	L PHOTOGR. FIX	(ER(DE-SILVERED)TO PVMT-NO DRAINS. CLEANED.	
179	7 of 67	WNW/249.1	246.9 / 11.96	MARATEK ENVIRONMENTAL 64 HEALEY RD, BOLTON 64 HEALY RD BOLTON, ONT CALEDON TOWN ON	SPL
Ref No:		175113		Discharger Report:	
Site No:		44/00/4000		Material Group:	
Incident Dt: Year:		11/22/1999		Health/Env Conseq: Client Type:	
Incident Ca Incident Eve Contaminar Contaminar Contaminar	ent: nt Code: nt Name:	OTHER CONTAINER LEAK		Sector Type: Agency Involved: Nearest Watercourse: Site Address: Site District Office:	

21401

Order No: 20200206257

Contam Limit Freq 1: Site Postal Code: Contaminant UN No 1: Site Region: Environment Impact: NOT ANTICIPATED Site Municipality:

Nature of Impact: Site Lot: LAND Receiving Medium: Site Conc: Receiving Env: Northing:

MOE Response: Easting: Dt MOE Arvl on Scn: Site Geo Ref Accu: 11/23/1999 MOE Reported Dt:

Site Map Datum: Dt Document Closed: SAC Action Class: **EQUIPMENT FAILURE** Incident Reason: Source Type: Site Name:

Site County/District: Site Geo Ref Meth:

Incident Summary: MARATEK ENV-50L PHOTO DE-VELOPPER TO PVMT ONLY, CLEANED.

Contaminant Qty:

Map Key	Number Records		Direction/ Distance (m)	Elev/Diff (m)	Site		DB
<u>179</u>	8 of 67		WNW/249.1	246.9 / 11.96	MARATEK ENVIRON 64 HEALY ROAD UN BOLTON ON L7E5A:	IIT 8-10	NPRI
NPRI ID:		4759			Org ID:	56777	
Other ID:		Y			Submit Date:	9/26/2001	
No Other ID:		3			Last Modified:	5/29/2015 3:28:24 PM	
Track ID:		14002			Contact ID:	75976	
Report ID:					Cont Type:	MED	
Report Type:		NPRI			Contact Title:		
Rpt Type ID:		1			Cont First Name:	ALEXANDRA	
Report Year:		1995			Cont Last Name:	CHERNYSH	
Not-Current F	Rpt?:	No			Contact Position:	NOT AVAILABLE	
Yr of Last File	ed Rpt:	2009			Contact Fax:	9058572764	
Fac ID:		50341			Contact Ph.:	9058572738	
Fac Name:		NOT AVAIL	ABLE		Cont Area Code:	905	
Fac Address1	l:	64 HEALY	ROAD		Contact Tel.:	58572738	
Fac Address2	? <i>:</i>	UNIT 8-10			Contact Ext.:	233	
Fac Postal Zij	o:	L7E5A5			Cont Fax Area Cde:	905	
Facility Lat:		43.8624			Contact Fax:	58572764	
Facility Long:		-79.7195			Contact Email:	NOT AVAILABLE	
DLS (Last File	ed Rpt):				Latitude:	43.8624	
Facility DLS:					Longitude:	-79.7195	
Datum:		1983			UTM Zone:	17	
Facility Cmnt	s:	FALSE			UTM Northing:	4857300	
URL:		07			UTM Easting:	503050	
No of Empl.:		27 *			Waste Streams:	FALSE	
Parent Co.:					No Streams:	0	
No Parent Co.		0			Waste Off Sites:	TRUE	
Pollut Prev Ci	mnts:	FALSE			No Off Sites:	4	
Stacks: No of Stacks:					Shutdown: No of Shutdown:		
Canadian SIC Canadian SIC SIC Code Des American SIC	Code (2 de Code: C	•	_		No or ondidown.		
NAICS Code (2				
NAICS 2 Desc	•		lanufacturing				
NAICS Code (259 Yhar ahamiaal ara	duat manufacturi	~		
NAICS 4 Desc			other chemical prod	auct manutacturing	y		
NAICS Code (NAICS 6 Desc			25999 Il other miscellane	ous chemical prod	duct manufacturing		
Substance Re	elease Rep	<u>ort</u>					
Category Typ		1					
Category Typ			tack / Point				
Category Typ	e Desc (fr).		Rejets de cheminée	ou ponctuels			
Grouping:			otal Air				
Trans Code:			Sta				
Chem:			mmonia (total)				
Chem (fr):			mmoniac (total)				
Quantity:)7				
Unit:			onnes				
Basis of Estin		E					
Basis of Estin				 In use from 1994 	1 4- 0000		

179 9 of 67 WNW/249.1 246.9 / 11.96 MARATEK ENVIRONMENTAL INC.
64 HEALY ROAD UNIT 8-10
BOLTON ON L7E5A5

Org ID: 56777

Submit Date: 56777 7/16/1997

Last Modified: 5/29/2015 3:28:24 PM

Order No: 20200206257

4759

Y 3

NPRI ID:

Other ID:

No Other ID:

Elev/Diff DB Map Key Number of Direction/ Site Records Distance (m) (m)

Cont First Name:

Cont Last Name:

Contact Position:

Cont Area Code:

Cont Fax Area Cde:

Contact Fax:

Contact Ph.:

Contact Tel.:

Contact Ext.:

Contact Fax:

Latitude:

Longitude:

UTM Zone:

Contact Email:

UTM Northing:

Waste Streams:

Waste Off Sites:

No of Shutdown:

UTM Easting:

No Streams:

No Off Sites:

Shutdown:

EUGENE

DELOS REYES

NOT AVAILABLE

9058572764

9058572738

58572738

43.8624

-79.7195

4857300

503050

FALSE

TRUE

905

278

905 58572764

17

0

4

R&D TECHNOLOGIST

14008 Track ID: Contact ID: 86053 MED Report ID: Cont Type: **NPRI** Contact Title:

Report Type: Rpt Type ID: 1 Report Year: 1996 Not-Current Rpt?: No Yr of Last Filed Rpt: 2009

50347 Fac Name: MARATEK ENVIRONMENTAL INC

Fac Address1: 64 HEALY ROAD Fac Address2: **UNIT 8-10** Fac Postal Zip: L7E5A5 Facility Lat: 43.8624 Facility Long: -79.7195

DLS (Last Filed Rpt): Facility DLS:

1983 Datum: Facility Cmnts: **FALSE**

URL:

Fac ID:

No of Empl.: 32 Parent Co.: No Parent Co.: 0 Pollut Prev Cmnts: **FALSE**

Stacks: No of Stacks:

Canadian SIC Code (2 digit): Canadian SIC Code: SIC Code Description: American SIC Code:

NAICS Code (2 digit): 32

NAICS 2 Description: Manufacturing

NAICS Code (4 digit): 3259

NAICS 4 Description: Other chemical product manufacturing

325999 NAICS Code (6 digit):

All other miscellaneous chemical product manufacturing NAICS 6 Description:

Substance Release Report

Category Type ID:

Category Type Desc: Stack / Point

Rejets de cheminée ou ponctuels Category Type Desc (fr):

Grouping: Total Air Trans Code: **ASta**

Ammonia (total) Chem: Chem (fr): Ammoniac (total)

Quantity: .07 Unittonnes Basis of Estimate Cd:

E- Emission Factor - In use from 1994 to 2002 Basis of Estimate Desc:

10 of 67 WNW/249.1 MARATEK ENVIRONMENTAL INC. 179 246.9 / 11.96 64 HEALY ROAD UNIT 6-10

BOLTON ON L7E5A5

Contact ID:

Cont Type:

NPRI ID: 4759 Org ID: 56777 Other ID: Υ Submit Date: 6/12/1998 No Other ID: 3 Last Modified: 5/29/2015 3:28:24 PM

Track ID: 14003 Report ID:

Report Type: **NPRI** Rpt Type ID: Report Year: 1997

Not-Current Rpt?: No 2009 Yr of Last Filed Rpt:

Contact Title: **GREG** Cont First Name: **BOLGER** Cont Last Name:

TECHNICAL SUPERVISOR Contact Position:

88667

MED

Contact Fax: 9058572764

erisinfo.com | Environmental Risk Information Services

Order No: 20200206257

NPRI

Elev/Diff Site DB Map Key Number of Direction/ Records Distance (m) (m)

Contact Ph.:

Contact Tel.:

Contact Ext.:

Contact Fax:

Latitude:

Longitude:

UTM Zone:

Contact Email:

UTM Northing:

Waste Streams:

Waste Off Sites:

No of Shutdown:

UTM Easting:

No Streams:

No Off Sites:

Shutdown:

Cont Area Code:

Cont Fax Area Cde:

Fac ID: 119371

Fac Name: MARATEK ENVIRONMENTAL

Fac Address1: 64 HEALY ROAD Fac Address2: **UNIT 6-10** Fac Postal Zip: L7E5A5 43.8624 Facility Lat: Facility Long: -79.7195

DLS (Last Filed Rpt):

Facility DLS:

Datum: 1983 Facility Cmnts: **FALSE**

URL:

No of Empl.: 35 Parent Co.: No Parent Co.: **FALSE** Pollut Prev Cmnts:

Stacks:

No of Stacks:

Canadian SIC Code (2 digit): Canadian SIC Code: SIC Code Description:

American SIC Code: NAICS Code (2 digit):

Manufacturing NAICS 2 Description:

NAICS Code (4 digit): 3259

Other chemical product manufacturing NAICS 4 Description:

NAICS Code (6 digit): 325999

NAICS 6 Description: All other miscellaneous chemical product manufacturing

Substance Release Report

Category Type ID:

Category Type Desc: Stack / Point

Rejets de cheminée ou ponctuels Category Type Desc (fr):

Total Air Grouping: Trans Code: **ASta**

Ammonia (total) Chem: Chem (fr): Ammoniac (total)

.07 Quantity: Unit: tonnes Ε

Basis of Estimate Cd:

Basis of Estimate Desc: E- Emission Factor - In use from 1994 to 2002

179 11 of 67 WNW/249.1 246.9 / 11.96 MARATEK ENVIRONMENTAL INC. **NPRI** 64 HEALY ROAD UNIT 6-10 **BOLTON ON L7E5A5** NPRI ID: 4759 Org ID: 56777 Other ID: Υ Submit Date: 5/28/1999

No Other ID: 3 Last Modified: 5/29/2015 3:28:24 PM 14004 Track ID: Contact ID: 88666

Report ID: Report Type: **NPRI** Rpt Type ID: 1 Report Year: 1998

Not-Current Rpt?: Nο Yr of Last Filed Rpt: 2009

Fac ID: 119371

Fac Name: MARATEK ENVIRONMENTAL

Fac Address1: 64 HEALY ROAD Fac Address2: **UNIT 6-10** L7E5A5 Fac Postal Zip: Facility Lat: 43.8624

-79.7195 Facility Long:

Cont Type: MED Contact Title: **GREG** Cont First Name: Cont Last Name: **BOLGER**

REGULATORY/QUALITY MANAGER **Contact Position:**

Order No: 20200206257

9058572738

NOT AVAILABLE 43.8624

905 58572738

223

905 58572764

17

0

4

-79.7195

4857300

503050

FALSE

TRUE

Contact Fax: 9058572764 Contact Ph.: 9058572738 Cont Area Code: 905 Contact Tel.: 58572738 223 Contact Ext.: Cont Fax Area Cde: 905 Contact Fax: 58572764

Contact Email: GBOLGER@BIGFOOT.COM Map Key Number of Direction/ Elev/Diff Site DB
Records Distance (m) (m)

Latitude:

Longitude:

UTM Zone:

UTM Northing:

Waste Streams:

Waste Off Sites:

No of Shutdown:

UTM Easting:

No Streams:

No Off Sites:

Shutdown:

43.8624

-79.7195

4857300

503050

False

Fals

17

DLS (Last Filed Rpt): Facility DLS:

Datum: 1983
Facility Cmnts: False

URL: www.maratek.net

 No of Empl.:
 35

 Parent Co.:
 Y

 No Parent Co.:
 1

 Pollut Prev Cmnts:
 False

Stacks:

No of Stacks:

Canadian SIC Code (2 digit): Canadian SIC Code: SIC Code Description: American SIC Code:

NAICS Code (2 digit): 32

NAICS 2 Description: Manufacturing

NAICS Code (4 digit): 3259

NAICS 4 Description: Other chemical product manufacturing

NAICS Code (6 digit): 325999

NAICS 6 Description: All other miscellaneous chemical product manufacturing

Substance Release Report

Category Type ID:

Category Type Desc: Stack / Point

Category Type Desc (fr): Rejets de cheminée ou ponctuels

Grouping: Total Air Trans Code: ASta

Chem: Ammonia (total)
Chem (fr): Ammoniac (total)

Quantity:.07Unit:tonnesBasis of Estimate Cd:E

Basis of Estimate Desc: E- Emission Factor - In use from 1994 to 2002

179 12 of 67 WNW/249.1 246.9 / 11.96 MARATEK ENVIRONMENTAL INC. 64 HEALY ROAD UNIT 6-10

BOLTON ON L7E5A5

Order No: 20200206257

 NPRI ID:
 4759
 Org ID:
 56777

 Other ID:
 Y
 Submit Date:
 8/16/2000

 No Other ID:
 5
 Submit Date:
 8/16/2000

 Last Modified:
 5/29/2015 3:28:24 PM

 Track ID:
 14005
 Contact ID:
 88666

 Report ID:
 Cont Type:
 MED

Report Type: NPRI Contact Title:

Rpt Type ID:1Cont First Name:GREGReport Year:1999Cont Last Name:BOLGER

Not-Current Rpt?: No Contact Position: REGULATORY/QUALITY MANAGER

 Yr of Last Filed Rpt:
 2009
 Contact Fax:
 9058572764

 Fac ID:
 119371
 Contact Ph.:
 9058572738

 Fac Name:
 MARATEK ENVIRONMENTAL
 Cont Area Code:
 905

Fac Address1: 64 HEALY ROAD Contact Tel.: 58572738 **UNIT 6-10** 223 Fac Address2: Contact Ext.: Fac Postal Zip: L7E5A5 Cont Fax Area Cde: 905 43.8624 58572764 Facility Lat: Contact Fax:

Facility Long: -79.7195 Contact Email: GBOLGER@BIGFOOT.COM

 DLS (Last Filed Rpt):
 Latitude:
 43.8624

 Facility DLS:
 Longitude:
 -79.7195

 Datum:
 1983
 UTM Zone:
 17

 Facility Cmnts:
 False
 UTM Northing:
 4857300

 URL:
 www.maratek.net
 UTM Easting:
 503050

 No of Empl.:
 21
 Waste Streams:
 Yes

 Parent Co.:
 *
 No Streams:
 0

Map Key Number of Direction/ Elev/Diff Site DB

Shutdown:

No of Shutdown:

Records Distance (m) (m)

No Parent Co.:1Waste Off Sites:YesPollut Prev Cmnts:FalseNo Off Sites:0

Stacks: No of Stacks:

Canadian SIC Code (2 digit): Canadian SIC Code: SIC Code Description: American SIC Code:

NAICS Code (2 digit): 32

NAICS 2 Description: Manufacturing

NAICS Code (4 digit): 3259

NAICS 4 Description: Other chemical product manufacturing

NAICS Code (6 digit): 325999

NAICS 6 Description: All other miscellaneous chemical product manufacturing

Substance Release Report

Category Type ID:

Category Type Desc: Stack / Point

Category Type Desc (fr): Rejets de cheminée ou ponctuels

Grouping: Total Air Trans Code: ASta

Chem: Ammonia (total)
Chem (fr): Ammoniac (total)

Quantity:.053Unit:tonnesBasis of Estimate Cd:E

Basis of Estimate Desc: E- Emission Factor - In use from 1994 to 2002

179 13 of 67 WNW/249.1 246.9 / 11.96 MARATEK ENVIRONMENTAL INC. NPRI 64 HEALY ROAD UNIT 6-10

 NPRI ID:
 4759

 Other ID:
 Y

 No Other ID:
 5.00

Track ID: 14006
Report ID: NPRI

Report Type: Rpt Type ID: Report Year:

Report Year: 2000

Not-Current Rpt?: No

Yr of Last Filed Rpt: 2009

Fac ID: 119371

Fac Name: MARATEK ENVIRONMENTAL

 Fac Address1:
 64 HEALY ROAD

 Fac Address2:
 UNIT 6-10

 Fac Postal Zip:
 L7E5A5

 Facility Lat:
 43.8624

 Facility Long:
 -79.7195

DLS (Last Filed Rpt):

Facility DLS:

Datum: 1983 Facility Cmnts: False

URL: www.maratek.com

 No of Empl.:
 21

 Parent Co.:
 *

 No Parent Co.:
 1.00

 Pollut Prev Cmnts:
 False

Stacks: No of Stacks:

Canadian SIC Code (2 digit): Canadian SIC Code: SIC Code Description:
 Org ID:
 56777

 Submit Date:
 5/28/2001

BOLTON ON L7E5A5

Last Modified: 5/29/2015 3:28:24 PM

Contact ID: 88663
Cont Type: MED
Contact Title:
Cont First Name: GREG
Cont Last Name: BOLGER

Contact Position: QUALITY CONTROL MANAGER

 Contact Fax:
 9058572764

 Contact Ph.:
 9058572738

 Cont Area Code:
 905

 Contact Tel.:
 58572738

 Contact Ext.:
 223

 Cont Fax Area Cde:
 905

 Contact Fax:
 58572764

Contact Email: GBOLGER@MARATEK.COM

Order No: 20200206257

Latitude: 43.8624 **Longitude:** -79.7195

UTM Zone: UTM Northing: UTM Easting: Waste Streams:

Waste Streams: No
No Streams: 0
Waste Off Sites: Yes
No Off Sites: 2.00

Shutdown: No of Shutdown:

Elev/Diff Site DB Map Key Number of Direction/ (m)

Records Distance (m)

NAICS Code (2 digit): 32

NAICS 2 Description: Manufacturing

NAICS Code (4 digit): 3259

NAICS 4 Description: Other chemical product manufacturing

325999 NAICS Code (6 digit):

NAICS 6 Description: All other miscellaneous chemical product manufacturing

Substance Release Report

American SIC Code:

Category Type ID:

Stack / Point Category Type Desc:

Category Type Desc (fr): Rejets de cheminée ou ponctuels

Grouping: Total Air Trans Code: **ASta**

Ammonia (total) Chem: Chem (fr): Ammoniac (total)

Quantity: .053 Unit: tonnes Basis of Estimate Cd: Ε

E- Emission Factor - In use from 1994 to 2002 Basis of Estimate Desc:

179 14 of 67 WNW/249.1 246.9 / 11.96 RJS Metal Precision Inc.

> 64 Healey Rd Unit 2-3 **Bolton ON L7E 5A4**

SCT

EBR

Order No: 20200206257

Established: 01-AUG-92 4000 Plant Size (ft2):

Employment:

--Details--

Description: Hardware Manufacturing

SIC/NAICS Code: 332510

Description: All Other Miscellaneous Wood Product Manufacturing

SIC/NAICS Code: 321999

Description: All Other Miscellaneous Fabricated Metal Product Manufacturing

SIC/NAICS Code: 332999

Description: Coating, Engraving, Heat Treating and Allied Activities

SIC/NAICS Code:

All Other Miscellaneous Fabricated Metal Product Manufacturing Description:

SIC/NAICS Code: 332999

Wood Kitchen Cabinet and Counter Top Manufacturing Description:

337110 SIC/NAICS Code:

15 of 67 WNW/249.1 246.9 / 11.96 Maratek Environmental Incorporated 179

64 HEALEY RD,UNITS 8-10,BOLTON, CALEDON

TOWN ON

IA7E1193 Decision Posted: EBR Registry No: Ministry Ref No: 8304594 19970807 **Exception Posted:**

Instrument Decision Section: Notice Type: Notice Stage: 800470785 Act 1: October 07, 1997 Notice Date: Act 2:

Proposal Date: August 14, 1997 Site Location Map:

1997 Year:

Instrument Type: (EPA s. 9) - Approval for discharge into the natural environment other than water (i.e. Air)

DB Map Key Number of Direction/ Elev/Diff Site

Records Distance (m) (m)

Off Instrument Name:

Posted By: Company Name: Maratek Environmental Incorporated

Site Address: Location Other: Proponent Name:

Proponent Address: P.O. Box 391, 64 Healy Road, Units 8-19, Bolton Ontario, L7E 5A5

Comment Period:

URL:

Site Location Details:

64 HEALEY RD, UNITS 8-10, BOLTON, CALEDON TOWN

16 of 67 WNW/249.1 246.9 / 11.96 179 Maratek Environmental Incorporated

64 Healey Road, Units 4-10 Caledon Ontario

EBR

Order No: 20200206257

Bolton

ON

Act 1:

Act 2:

EBR Registry No: IA02E1405 Decision Posted: Ministry Ref No: 0186-585RHP **Exception Posted:** Section:

Notice Type: Instrument Decision 800486408 Notice Stage: Notice Date: October 16, 2006 November 13, 2002

Proposal Date: Site Location Map:

Year: 2002

(EPA s. 27) - Approval for a waste disposal site. Instrument Type:

Off Instrument Name:

Posted By: Company Name: Maratek Environmental Incorporated

Site Address: **Location Other:** Proponent Name:

Proponent Address: P.O. Box 391, 64 Healy Road, Units 4-10, Bolton Ontario, L7E 5A5

Comment Period:

URL:

Site Location Details:

64 Healey Road, Units 4-10 Caledon Ontario Bolton

17 of 67 WNW/249.1 246.9 / 11.96 MARATEK ENVIRONMENTAL INC. 179 **NPRI** 64 HEALY ROAD UNIT 6-10

BOLTON ON L7E5A5

NPRI ID: 4759 Org ID: 56777 Other ID: Submit Date: 5/31/2002

4.00 No Other ID: 5/29/2015 3:28:24 PM Last Modified:

Track ID: 14007 Contact ID: 81061 Report ID: Cont Type: MED

NPRI Contact Title: Report Type:

Rpt Type ID: Cont First Name: COLIN 2001 Cont Last Name: DARCEL Report Year: Not-Current Rpt?: No **Contact Position: PRESIDENT** Yr of Last Filed Rpt: 2009 Contact Fax: 9058572764 9058572738 119371 Contact Ph.: Fac ID: Fac Name: MARATEK ENVIRONMENTAL Cont Area Code: 905

64 HEALY ROAD Fac Address1: Contact Tel.: 58572738 Fac Address2: **UNIT 6-10** Contact Ext.: 236 905 Fac Postal Zip: L7E5A5 Cont Fax Area Cde:

Longitude:

UTM Zone: UTM Northing:

UTM Easting:

No Streams:

No Off Sites:

Shutdown:

Waste Streams:

Waste Off Sites:

No of Shutdown:

-79.7195

No

0.00

Yes

2.00

 Facility Lat:
 43.8624
 Contact Fax:
 58572764

Facility Long:-79.7195Contact Email:CDARCEL@MARATEK.COMDLS (Last Filed Rpt):Latitude:43.8624

DLS (Last Filed Rpt): Facility DLS:

Datum: 1983 Facility Cmnts: No

URL: www.maratek.com

 No of Empl.:
 20

 Parent Co.:
 *

 No Parent Co.:
 1.00

 Pollut Prev Cmnts:
 No

Stacks: No of Stacks:

Canadian SIC Code (2 digit): Canadian SIC Code: SIC Code Description:

American SIC Code: NAICS Code (2 digit): 32

NAICS 2 Description: Manufacturing

NAICS Code (4 digit): 3259

NAICS 4 Description: Other chemical product manufacturing

NAICS Code (6 digit): 325999

NAICS 6 Description: All other miscellaneous chemical product manufacturing

Substance Release Report

Category Type ID:

Category Type Desc: Stack / Point

Category Type Desc (fr): Rejets de cheminée ou ponctuels

Grouping: Total Air Trans Code: ASta

Chem:Ammonia (total)Chem (fr):Ammoniac (total)

Quantity:.035Unit:tonnesBasis of Estimate Cd:E

Basis of Estimate Desc: E- Emission Factor - In use from 1994 to 2002

179 18 of 67 WNW/249.1 246.9 / 11.96 MARANATHA ENVIRONMENTAL SERV. LTD.

64 HEALEY ROAD, UNIT 10 BOX 391

REC

Order No: 20200206257

BOLTON ON LOP 1A0

Rec Op Div: Co Admin: Phone No Admin: Rec Div:

Rec Op Name: Choice of Contact: Site Bldg:

Site Bldg: Site PO Box: Receiver #:

Receiver #: A210527
Facility Type: RECLAIM
Approval Yrs: 92

--Details--

Waste Code: 264

Waste Description: PHOTOPROCESSING WASTES

Waste Code: 265

Waste Description: GRAPHIC ART WASTES

19 of 67 WNW/249.1 246.9 / 11.96 M

MARATEK ENVIRONMENTAL INC. 64 HEALEY ROAD, UNITS 8-10

REC

Order No: 20200206257

BOLTON ON LTE 5A5

BOLTON ON L7E 5A5

Rec Op Div: Co Admin:

179

Phone No Admin: Rec Div: Rec Op Name: Choice of Contact:

Site Bldg: Site PO Box: Receiver #:

Receiver #: A210527
Facility Type: RECLAIM
Approval Yrs: 94

--Details--

Waste Code: 264

Waste Description: PHOTOPROCESSING WASTES

179 20 of 67 WNW/249.1 246.9 / 11.96 MARATEK ENVIRONMENTAL INC. 64 HEALEY ROAD UNITS 4-10 REC

Rec Op Div: Co Admin: Phone No Admin: Rec Div: Rec Op Name:

Choice of Contact: Site Bldg: Site PO Box:

Receiver #: A210527
Facility Type: RECLAIM

Approval Yrs: 95,96,97,98,99,00,01,02,03,04,05,06,07,08

--Details--

Waste Code: 211

Waste Description: AROMATIC SOLVENTS

Waste Code: 212

Waste Description: ALIPHATIC SOLVENTS

Waste Code: 213

Waste Description: PETROLEUM DISTILLATES

Waste Code: 241

Waste Description: HALOGENATED SOLVENTS

Waste Code: 252

Waste Description: WASTE OILS & LUBRICANTS

Waste Code: 254

Waste Description: TRANSFER STATION OILS WASTES

Waste Code: 264

Waste Description: PHOTOPROCESSING WASTES

Waste Code: 265

Waste Description: GRAPHIC ART WASTES

Waste Code: 145

Waste Description: PAINT/PIGMENT/COATING RESIDUES

179 21 of 67 WNW/249.1 246.9 / 11.96 MARATEK ENVIRONMENTAL INC. 26-800 GEN

64 HEALEY ROAD, UNITS 8, 9 & 10

BOLTON ON L7S 5A5

Generator No: ON1550700 PO Box No: Status: Country:

Approval Years: 92,93,96 Choice of Contact:
Contam. Facility: Co Admin:

MHSW Facility: Phone No Admin: SIC Code: 4569

SIC Description: OTHER TRUCK./TRANS.

Detail(s)

Waste Class: 121

Waste Class Desc: ALKALINE WASTES - HEAVY METALS

Waste Class: 135

Waste Class Desc: REACTIVE ANION WASTES

Waste Class: 145

Waste Class Desc: PAINT/PIGMENT/COATING RESIDUES

Waste Class: 211

Waste Class Desc: AROMATIC SOLVENTS

Waste Class: 212

Waste Class Desc: ALIPHATIC SOLVENTS

Waste Class: 213

Waste Class Desc: PETROLEUM DISTILLATES

Waste Class: 252

Waste Class Desc: WASTE OILS & LUBRICANTS

Waste Class: 253

Waste Class Desc: EMULSIFIED OILS

Waste Class: 264

Waste Class Desc: PHOTOPROCESSING WASTES

Waste Class: 265

Waste Class Desc: GRAPHIC ART WASTES

179 22 of 67 WNW/249.1 246.9 / 11.96 MARATEK ENVIRONMENTAL INC. 26-800 GEN

Order No: 20200206257

BOLTON ON LTS 5A5

Generator No: ON1550700 PO Box No: Status: Country:

94,95 Choice of Contact:

Contam. Facility:

MHSW Facility:

SIC Code:

4999

Co Admin:
Phone No Admin:

SIC Description: OTHER UTILITY IND.

Approval Years:

Waste Class: 121

Waste Class Desc: ALKALINE WASTES - HEAVY METALS

Detail(s)

Map Key Number of Direction/ Elev/Diff Site DB

Waste Class: 135

Records

Waste Class Desc: REACTIVE ANION WASTES

Waste Class: 145

Waste Class Desc: PAINT/PIGMENT/COATING RESIDUES

Distance (m)

(m)

Waste Class: 211

Waste Class Desc: AROMATIC SOLVENTS

Waste Class: 212

Waste Class Desc: ALIPHATIC SOLVENTS

Waste Class: 213

Waste Class Desc: PETROLEUM DISTILLATES

Waste Class: 252

Waste Class Desc: WASTE OILS & LUBRICANTS

Waste Class: 253

Waste Class Desc: EMULSIFIED OILS

Waste Class: 264

Waste Class Desc: PHOTOPROCESSING WASTES

179 23 of 67 WNW/249.1 246.9 / 11.96 MARATEK ENVIRONMENTAL INC 64 HEALEY ROAD, UNITS 8, 9 & 10

BOLTON ON L7S 5A5

Order No: 20200206257

 Generator No:
 ON1550700
 PO Box No:

 Status:
 Country:

Approval Years: 97,98 Choice of Contact:
Contam. Facility: Co Admin:
MHSW Facility: Phone No Admin:

SIC Code: 4569

SIC Description: OTHER TRUCK./TRANS.

Detail(s)

Waste Class: 121

Waste Class Desc: ALKALINE WASTES - HEAVY METALS

Waste Class: 135

Waste Class Desc: REACTIVE ANION WASTES

Waste Class: 145

Waste Class Desc: PAINT/PIGMENT/COATING RESIDUES

Waste Class: 211

Waste Class Desc: AROMATIC SOLVENTS

Waste Class: 212

Waste Class Desc: ALIPHATIC SOLVENTS

Waste Class: 213

Waste Class Desc: PETROLEUM DISTILLATES

Waste Class: 252

Waste Class Desc: WASTE OILS & LUBRICANTS

Waste Class: 253

Waste Class Desc: EMULSIFIED OILS

Waste Class: 264

Elev/Diff Site DB Map Key Number of Direction/

PHOTOPROCESSING WASTES Waste Class Desc:

Waste Class: 265

Records

GRAPHIC ART WASTES Waste Class Desc:

179 24 of 67 WNW/249.1 246.9 / 11.96 MARATEK ENVIRONMENTAL INC. **GEN** 64 HEALEY ROAD, UNITS 8, 9 & 10

PO Box No:

Choice of Contact:

Phone No Admin:

Country:

Co Admin:

BOLTON ON L7S 5A5

(m)

Generator No: ON1550700

Status: Approval Years:

99,00,01,02,03,04,05,06,07,08

Distance (m)

Contam. Facility: MHSW Facility:

4569 SIC Code:

SIC Description: OTHER TRUCK./TRANS.

Detail(s)

Waste Class: 312

Waste Class Desc: PATHOLOGICAL WASTES

Waste Class:

ALKALINE WASTES - OTHER METALS Waste Class Desc:

Waste Class: 267

Waste Class Desc: **ORGANIC ACIDS**

Waste Class:

Waste Class Desc: ALKALINE WASTES - HEAVY METALS

Waste Class:

Waste Class Desc: REACTIVE ANION WASTES

Waste Class: 213

PETROLEUM DISTILLATES Waste Class Desc:

Waste Class:

Waste Class Desc: PAINT/PIGMENT/COATING RESIDUES

Waste Class:

Waste Class Desc: AROMATIC SOLVENTS

Waste Class: 212

Waste Class Desc: ALIPHATIC SOLVENTS

Waste Class:

Waste Class Desc: WASTE OILS & LUBRICANTS

Waste Class: 253

EMULSIFIED OILS Waste Class Desc:

Waste Class: 264

Waste Class Desc: PHOTOPROCESSING WASTES

Waste Class:

Waste Class Desc: **GRAPHIC ART WASTES**

25 of 67 WNW/249.1 MARATEK ENVIRONMENTAL INC. 179 246.9 / 11.96 **NPRI** 64 HEALY ROAD UNIT 6-10

BOLTON ON L7E5A5

Order No: 20200206257

NPRI ID: 4759 Org ID: 56777

Number of Direction/ Elev/Diff Site DB Map Key Records Distance (m) (m)

Submit Date:

Contact ID:

Cont Type:

Contact Title:

Contact Fax:

Contact Ph.:

Contact Tel.:

Contact Ext.:

Contact Fax:

Latitude:

Longitude:

UTM Zone:

Contact Email:

UTM Northing:

Waste Streams:

Waste Off Sites:

No of Shutdown:

UTM Easting:

No Streams:

No Off Sites:

Shutdown:

Cont First Name:

Cont Last Name:

Contact Position:

Cont Area Code:

Cont Fax Area Cde:

Last Modified:

6/30/2003

132219

COLIN

905

236

905

DARCEL **PRESIDENT**

9058572764

9058572738

58572738

58572764

43.8624

-79.7195

False

Fals

False

0

2

0

CDARCEL@MARATEK.COM

MED

5/29/2015 3:28:24 PM

Other ID: No Other ID: 76824 Track ID: 161378 Report ID: Report Type: **NPRI** Rpt Type ID: 1 Report Year: 2002 Not-Current Rpt?: No Yr of Last Filed Rpt: 2009 Fac ID: 119371

MARATEK ENVIRONMENTAL Fac Name:

Fac Address1: 64 HEALY ROAD **UNIT 6-10** Fac Address2: Fac Postal Zip: L7E5A5 Facility Lat: 43.8624 -79 7195

Facility Long:

DLS (Last Filed Rpt):

Facility DLS: 1983 Datum: Facility Cmnts: False

www.maratek.com URL:

No of Empl.: 20 Parent Co.: No Parent Co.: 1 Pollut Prev Cmnts: False False Stacks:

No of Stacks:

Canadian SIC Code (2 digit):

Canadian SIC Code: SIC Code Description: American SIC Code:

NAICS Code (2 digit): 32

NAICS 2 Description: Manufacturing

NAICS Code (4 digit): 3259

NAICS 4 Description: Other chemical product manufacturing

325999 NAICS Code (6 digit):

NAICS 6 Description: All other miscellaneous chemical product manufacturing

Substance Release Report

13 Category Type ID: Category Type Desc: All Media

Category Type Desc (fr): Rejets à tous les médias Total All Media<1t Grouping:

Trans Code:

Ammonia (total) Chem: Chem (fr): Ammoniac (total)

Quantity: .023 Unit: tonnes

Basis of Estimate Cd: Basis of Estimate Desc:

> 26 of 67 WNW/249.1 246.9 / 11.96 MARATEK ENVIRONMENTAL INC. 179 64 HEALY ROAD UNIT 6-10

> > **BOLTON ON L7E5A5**

NPRI ID: 4759 Ora ID: 56777 Other ID: Υ Submit Date: No Other ID: 4

Track ID: 73377 152911 Report ID: Report Type: **NPRI** Rpt Type ID: 2003 Report Year:

6/2/2004 Last Modified:

5/29/2015 3:28:24 PM

NPRI

Order No: 20200206257

Contact ID: 132219 Cont Type: MED Contact Title: Cont First Name: COLIN

Cont Last Name: DARCEL

Not-Current Rpt?: No Yr of Last Filed Rpt: 2009 Fac ID: 119371

MARATEK ENVIRONMENTAL Fac Name:

Fac Address1: 64 HEALY ROAD Fac Address2: **UNIT 6-10** Fac Postal Zip: L7E5A5 Facility Lat: 43.8624 Facility Long: -79.7195

DLS (Last Filed Rpt):

Facility DLS:

Datum: 1983 Facility Cmnts: False

www.maratek.com URL: No of Empl.: 20

Parent Co.: 1 No Parent Co.: Pollut Prev Cmnts: False Stacks True No of Stacks:

Canadian SIC Code (2 digit):

Canadian SIC Code: SIC Code Description: American SIC Code:

NAICS Code (2 digit): 32

Manufacturing NAICS 2 Description:

NAICS Code (4 digit): 3259

NAICS 4 Description: Other chemical product manufacturing

NAICS Code (6 digit): 325999

NAICS 6 Description: All other miscellaneous chemical product manufacturing

Substance Release Report

13 Category Type ID: Category Type Desc: All Media

Category Type Desc (fr): Rejets à tous les médias Total All Media<1t Grouping:

Trans Code:

Ammonia (total) Chem: Chem (fr): Ammoniac (total)

Quantity: .023 Unit: tonnes

Basis of Estimate Cd: Basis of Estimate Desc:

> WNW/249.1 179 27 of 67 246.9 / 11.96

MARATEK ENVIRONMENTAL INC. 64 HEALY ROAD UNIT 8-10

BOLTON ON L7E5A5

NPRI ID: 4759 Org ID: 56777 Submit Date: 5/24/2005 Other ID: Υ No Other ID: 4 Last Modified: 5/29/2015 3:28:24 PM

Track ID: 26079 86357 Report ID: Report Type: **NPRI** Rpt Type ID: 1 Report Year: 2004 Not-Current Rpt?: No Yr of Last Filed Rpt: 2009 Fac ID:

MARATEK ENVIRONMENTAL (BOLTON) Fac Name:

64 HEALY ROAD Fac Address1: Fac Address2: **UNIT 8-10** L7E5A5 Fac Postal Zip:

Contact Position: Contact Fax: Contact Ph.: Cont Area Code: Contact Tel.:

Cont Last Name:

Contact ID:

Cont Type:

Contact Title: Cont First Name:

Contact Ext.: Cont Fax Area Cde: **PRESIDENT** 9058572764 9058572738 905 58572738 236

905 Contact Fax: 58572764 Contact Email: CDARCEL@MARATEK.COM

Latitude: 43.8624 Longitude: -79.7195

UTM Zone: **UTM Northing:** UTM Easting:

Contact Position:

Cont Area Code:

Cont Fax Area Cde:

Contact Fax:

Contact Ph.:

Contact Tel.:

Contact Ext.:

Waste Streams: True;

No Streams:

Waste Off Sites: Fals No Off Sites: True Shutdown:

No of Shutdown:

erisinfo.com | Environmental Risk Information Services

534

Order No: 20200206257

NPRI

Contact Fax:

Latitude:

Longitude:

UTM Zone:

Contact Email:

UTM Northing:

Waste Streams:

Waste Off Sites:

No of Shutdown:

UTM Easting:

No Streams:

No Off Sites:

Shutdown:

43.8624

-79.7195

False

False

Facility Lat: 43.8624 -79.7195 Facility Long:

DLS (Last Filed Rpt): Facility DLS:

Datum: 1983 Facility Cmnts: True

URL: http://www.maratek.com

No of Empl.: Parent Co.: Ν No Parent Co.:

Pollut Prev Cmnts: True Stacks: No of Stacks:

Canadian SIC Code (2 digit): Canadian SIC Code: SIC Code Description:

American SIC Code: NAICS Code (2 digit): 32

Manufacturing NAICS 2 Description:

NAICS Code (4 digit): 3259

Other chemical product manufacturing NAICS 4 Description:

NAICS Code (6 digit): 325999

NAICS 6 Description: All other miscellaneous chemical product manufacturing

Substance Release Report

Category Type ID: 13 Category Type Desc: All Media

Category Type Desc (fr): Rejets à tous les médias Total All Media<1t Grouping: Trans Code: Chem: Ammonia (total)

Chem (fr): Ammoniac (total) .024 Quantity:

Unit: Basis of Estimate Cd: Basis of Estimate Desc:

> 179 28 of 67 WNW/249.1 246.9 / 11.96

tonnes

MARATEK ENVIRONMENTAL INC. 64 HEALY ROAD UNIT 8-10 **BOLTON ON L7E5A5**

4759 NPRI ID: 56777 Org ID: Other ID: Υ Submit Date:

No Other ID: 4 Last Modified: 40749 Contact ID: Track ID: 101125 Report ID: Cont Type: Contact Title:

NPRI Report Type: Rpt Type ID: 1 Report Year: 2005 No Not-Current Rpt?: Yr of Last Filed Rpt: 2009 Fac ID: 119377

Fac Name: MARATEK ENVIRONMENTAL (BOLTON)

Fac Address1: 64 HEALY ROAD **UNIT 8-10** Fac Address2: Fac Postal Zip: L7E5A5 Facility Lat: 43.8624 Facility Long: -79.7195

DLS (Last Filed Rpt):

Facility DLS:

1983 Datum: Facility Cmnts: False

URL: http://www.maratek.com 6/1/2006

5/29/2015 3:28:24 PM

Cont First Name: Cont Last Name: **Contact Position:** Contact Fax: Contact Ph.: Cont Area Code: Contact Tel.: Contact Ext.: Cont Fax Area Cde: Contact Fax: Contact Email:

Latitude: 43.8624 -79.7195 Longitude:

UTM Zone: **UTM Northing: UTM Easting:**

NPRI

Elev/Diff DB Map Key Number of Direction/ Site

No of Empl.: 22 Waste Streams: False

(m)

Parent Co.: No Streams: Ν

No Parent Co.: Waste Off Sites: Fals Pollut Prev Cmnts: False No Off Sites: 1.00 Stacks: False Shutdown:

No of Shutdown: No of Stacks: Canadian SIC Code (2 digit):

Distance (m)

SIC Code Description: American SIC Code: NAICS Code (2 digit): 32

Records

NAICS 2 Description: Manufacturing

3259 NAICS Code (4 digit):

NAICS 4 Description: Other chemical product manufacturing

NAICS Code (6 digit): 325999

All other miscellaneous chemical product manufacturing NAICS 6 Description:

Substance Release Report

Canadian SIC Code:

13 Category Type ID: All Media Category Type Desc:

Category Type Desc (fr): Reiets à tous les médias Grouping: Total All Media<1t

Trans Code:

Chem: Ammonia (total) Chem (fr): Ammoniac (total)

Quantity: .029 **Unit:** tonnes

Basis of Estimate Cd: Basis of Estimate Desc:

> 29 of 67 WNW/249.1 MARATEK ENVIRONMENTAL INC. 179 246.9 / 11.96 **NPRI** 64 HEALY ROAD UNIT 8-10 **BOLTON ON L7E5A5**

NPRI ID: 4759 56777 Org ID: Other ID: Υ Submit Date: 5/31/2007

No Other ID: 4 Last Modified: 5/29/2015 3:28:24 PM Track ID: 49295 Contact ID:

Report ID: 110446 Cont Type: **NPRI** Report Type: Rpt Type ID: 2006 Report Year: Not-Current Rpt?: Nο Yr of Last Filed Rpt: 2009 Fac ID: 119377

Fac Name: MARATEK ENVIRONMENTAL (BOLTON) 64 HEALY ROAD Fac Address1: Contact Tel.: Fac Address2: **UNIT 8-10** Contact Ext.: Fac Postal Zip: L7E5A5 Facility Lat: 43.8624 Contact Fax: Facility Long: -79.7195 Contact Email:

DLS (Last Filed Rpt):

Facility DLS: Datum: 1983

Facility Cmnts: False

URL: http://www.maratek.com

No of Empl.: 22 Parent Co. Ν No Parent Co.:

False Pollut Prev Cmnts:

True Stacks: No of Stacks:

Canadian SIC Code (2 digit):

Contact Title: Cont First Name: Cont Last Name: Contact Position: Contact Fax: Contact Ph.: Cont Area Code: Cont Fax Area Cde:

Latitude: 43.8624 -79.7195

Longitude: UTM Zone:

UTM Northing: UTM Easting: Waste Streams:

True; No Streams:

Waste Off Sites: Fals No Off Sites: 1.00

Order No: 20200206257

Shutdown: No of Shutdown:

Elev/Diff Site Map Key Number of Direction/

Records

Distance (m) (m)

DB

EBR

Order No: 20200206257

Canadian SIC Code: SIC Code Description: American SIC Code:

NAICS Code (2 digit): 32

NAICS 2 Description: Manufacturing

3259 NAICS Code (4 digit):

NAICS 4 Description: Other chemical product manufacturing

NAICS Code (6 digit): 325999

All other miscellaneous chemical product manufacturing NAICS 6 Description:

Substance Release Report

Category Type ID: 13 Category Type Desc: All Media

Category Type Desc (fr): Rejets à tous les médias Grouping: Total All Media<1t

Trans Code:

Chem: Ammonia (total) Chem (fr): Ammoniac (total)

Quantity: .029 tonnes Unit:

Basis of Estimate Cd: Basis of Estimate Desc:

> 30 of 67 WNW/249.1 246.9 / 11.96 179 Maratek Environmental Inc.

64 Healey Road Caledon Regional Municipality

of Peel L7E 5A5 TOWN OF CALEDON

ON

EBR Registry No: 010-5127 Decision Posted: 5669-7KPLMU Ministry Ref No: **Exception Posted:**

Notice Type: Instrument Decision Section: 803191494 Notice Stage: Act 1: Notice Date: May 10, 2010 Act 2:

Proposal Date: November 07, 2008 Site Location Map:

2008 Year:

(EPA s. 27) - Approval for a waste disposal site. Instrument Type:

Off Instrument Name:

Posted By:

Company Name: Maratek Environmental Inc.

Site Address: Location Other: Proponent Name:

Proponent Address: 60 Healey Road, Unit 7-10, Bolton Ontario, Canada L7E 5A5

Comment Period:

URL:

Site Location Details:

64 Healey Road Caledon Regional Municipality of Peel L7E 5A5 TOWN OF CALEDON

179 31 of 67 WNW/249.1 246.9 / 11.96 MARATEK ENVIRONMENTAL INC. **NPRI**

64 HEALY ROAD UNIT 8-10 **BOLTON ON L7E5A5**

NPRI ID: 4759 Org ID: 56777 Other ID: Ν Submit Date: 5/30/2008

No Other ID: 5/29/2015 3:28:24 PM Last Modified:

Track ID: 58532 Contact ID: Report ID: 120078 Cont Type: **NPRI** Report Type: Contact Title:

Cont First Name:

Cont Last Name:

Contact Position:

Cont Area Code:

Cont Fax Area Cde:

43.8624

-79.7195

True;

True

1.00

Contact Fax:

Contact Ph.:

Contact Tel.:

Contact Ext.:

Contact Fax:

Latitude:

Longitude:

UTM Zone:

Contact Email:

UTM Northing:

Waste Streams:

UTM Easting:

No Streams: Waste Off Sites:

No Off Sites:

No of Shutdown:

Shutdown:

Rpt Type ID: 2007 Report Year: Not-Current Rpt?: No Yr of Last Filed Rpt: 2009 Fac ID: 119377

MARATEK ENVIRONMENTAL (BOLTON) Fac Name:

Fac Address1: 64 HEALY ROAD Fac Address2: **UNIT 8-10** Fac Postal Zip: L7E5A5 Facility Lat: 43.8624 -79.7195 Facility Long:

DLS (Last Filed Rpt):

Facility DLS:

1983 Datum: Facility Cmnts: False

URL: http://www.maratek.com No of Empl.: 15

Parent Co.: Ν

No Parent Co.:

Pollut Prev Cmnts: False Stacks: True

No of Stacks: Canadian SIC Code (2 digit): Canadian SIC Code:

SIC Code Description: American SIC Code:

NAICS Code (2 digit): 32

NAICS 2 Description: Manufacturing

NAICS Code (4 digit): 3259

NAICS 4 Description: Other chemical product manufacturing

NAICS Code (6 digit): 325999

NAICS 6 Description: All other miscellaneous chemical product manufacturing

Substance Release Report

13 Category Type ID: All Media Category Type Desc:

Category Type Desc (fr): Rejets à tous les médias Total All Media<1t Grouping:

Trans Code:

Ammonia (total) Chem: Chem (fr): Ammoniac (total)

Quantity: .03 Unit: tonnes

Basis of Estimate Cd: Basis of Estimate Desc:

> 32 of 67 WNW/249.1 246.9 / 11.96 Maratek Environmental Inc. 179

64 Healey Road Unit Unit 8-10 Caledon, Regional

EBR

Order No: 20200206257

Municipality of Peel L7E 5A5 TOWN OF

CALEDON ON

010-6978 Decision Posted: EBR Registry No: Ministry Ref No: 4798-7T3J6H Exception Posted:

Instrument Decision Section: Notice Type: Notice Stage: 803336366 Act 1: Notice Date: June 14, 2012 Act 2: June 23, 2009 Site Location Map:

Proposal Date: 2009 Year:

(EPA Part II.1-air) - Environmental Compliance Approval (project type: air) Instrument Type:

Off Instrument Name:

Posted By:

Company Name: Maratek Environmental Inc.

Site Address: Location Other: Proponent Name:

Proponent Address: 64 Healey Road, Unit 8, Bolton Ontario, Canada L7E 5A5 Comment Period:

URL:

Site Location Details:

64 Healey Road Unit Unit 8-10 Caledon, Regional Municipality of Peel L7E 5A5 TOWN OF CALEDON

WNW/249.1

179 **NPRI** 64 HEALY ROAD UNIT 8-10 **BOLTON ON L7E5A5**

Org ID:

Submit Date:

Contact ID:

Cont Type:

Contact Title:

Contact Fax:

Contact Ph.:

Contact Tel.:

Contact Ext.:

Contact Fax:

Latitude:

Longitude:

UTM Zone:

Contact Email:

UTM Northing:

Waste Streams:

Waste Off Sites:

No of Shutdown:

UTM Easting:

No Streams:

No Off Sites:

Shutdown:

Cont First Name:

Cont Last Name:

Contact Position:

Cont Area Code:

Cont Fax Area Cde:

Last Modified:

MARATEK ENVIRONMENTAL INC.

56777

5/5/2009

43.8624

-79.7195

No

Yes

2

No

Order No: 20200206257

5/29/2015 3:28:24 PM

246.9 / 11.96

NPRI ID: 4759 Other ID: Ν

33 of 67

No Other ID:

62331 Track ID: Report ID: 124378 **NPRI** Report Type: Rpt Type ID: 2008 Report Year: Not-Current Rpt?: No Yr of Last Filed Rpt: 2009 Fac ID: 119377

Fac Name: MARATEK ENVIRONMENTAL (BOLTON)

Fac Address1: 64 HEALY ROAD Fac Address2: **UNIT 8-10** Fac Postal Zip: L7E5A5 Facility Lat: 43.8624 -79.7195 Facility Long:

DLS (Last Filed Rpt):

Facility DLS:

1983 Datum: Facility Cmnts: Nο

URL:

http://www.maratek.com No of Empl.: 15 Parent Co.: Ν No Parent Co.: Pollut Prev Cmnts: No Stacks: No No of Stacks:

Canadian SIC Code (2 digit):

Canadian SIC Code: SIC Code Description: American SIC Code:

NAICS Code (2 digit): 32

NAICS 2 Description: Manufacturing

NAICS Code (4 digit): 3259

Other chemical product manufacturing NAICS 4 Description:

NAICS Code (6 digit): 325999

All other miscellaneous chemical product manufacturing NAICS 6 Description:

Substance Release Report

Category Type ID: 13 Category Type Desc: All Media

Rejets à tous les médias Category Type Desc (fr): Total All Media<1t Grouping:

Trans Code:

Chem: Ammonia (total)

Chem (fr): Ammoniac (total)

Quantity: 023
Unit: tonnes

Basis of Estimate Cd: Basis of Estimate Desc:

179 34 of 67 WNW/249.1 246.9 / 11.96 Maratek Environmental Inc. WDS

Caledon ON L7E 5A5

Total Area (ha):

Landfill Cap (m³): Transfer Area (ha):

Transfer Cap (m3):

Transfer Cert No:

Inciner. Area (ha):

Process Area (m³): Process Cap (m³/d):

Process Vol (m3):

Site Concession:

SWP Area Name:

MOE District:

District Office:

Latitude:

Longitude:

Geometry X:

Geometry Y:

Process Feed (m3):

Site Region/County:

Toronto

Halton-Peel

Inciner. Cap (t):

Approval No: A210527

Mob Unit Cert No: EBR Registry No:

Status: Revoked and/or Replaced

Facility Type:

Input Date:

Record Type: ECA Link Source: IDS

Project Type: WASTE DISPOSAL SITES

Application Status:

Issue Date: 2007-10-26

Date Received: Est Closure Date: Mobile Capacity: Mobile Units: Mobile Description:

Mobile Descript Prop City: Prop Postal: Prop Phone: Serial Link:

Approval Type: ECA-WASTE DISPOSAL SITES

Proponent: Prop Address:

Proponent County/District:

Full Address: 64 Healey Rd

Site Lot:

Waste Class Code: Waste Class: Waste Type: Waste Type Other: Waste Description: Landfill Monitoring: Landfill Ctrl Type:

Landfill Ctrl Type: Site Closing Description: Project Description: Municipalities Served: Approval Description: Other Approvals/Permits:

PDF URL: https://www.accessenvironment.ene.gov.on.ca/instruments/3710-77LJDG-14.pdf

179 35 of 67 WNW/249.1 246.9 / 11.96 Maratek Environmental Inc. WDS 64 Healey Rd

Total Area (ha):

Landfill Cap (m³): Transfer Area (ha):

Transfer Cap (m3):

Transfer Cert No: Inciner. Area (ha):

Inciner. Cap (t):

Caledon ON LTE 5A5

Approval No: A210527 Mob Unit Cert No:

EBR Registry No: Status: Revoked and/or Replaced

Facility Type:
Record Type: ECA

Record Type: ECA
Link Source: IDS

Project Type: WASTE DISPOSAL SITES

Application Status:

Process Area (m³/d): Process Cap (m³/d):

Order No: 20200206257

Process Vol (m3):

Site Concession:

SWP Area Name:

MOE District:

Latitude:

Longitude:

Geometry X:

Geometry Y:

District Office:

Process Feed (m3):

Site Region/County:

Toronto Halton-Peel

Issue Date: 2008-01-17

Input Date:
Date Received:
Est Closure Date:
Mobile Capacity:
Mobile Units:
Mobile Description:
Prop City:
Prop Postal:

Serial Link:
Approval Type: ECA-WASTE DISPOSAL SITES

Proponent: Prop Address:

Prop Phone:

Proponent County/District:

Full Address: 64 Healey Rd

Site Lot:

Waste Class Code: Waste Class: Waste Type: Waste Type Other: Waste Description: Landfill Monitoring: Landfill Ctrl Type: Site Closing Description

Landfill Ctrl Type: Site Closing Description: Project Description: Municipalities Served: Approval Description: Other Approvals/Permits:

PDF URL:

179

https://www.accessenvironment.ene.gov.on.ca/instruments/7871-78RQQN-14.pdf

246.9 / 11.96

WNW/249.1

Maratek Environmental Inc.

WDS

Order No: 20200206257

64 Healey Rd Caledon ON L7E 5A5

Approval No: A210527

Mob Unit Cert No: EBR Registry No:

Status: Amended Facility Type:

36 of 67

Record Type: ECA
Link Source: IDS

Project Type: WASTE DISPOSAL SITES

Application Status:

Issue Date: 2010-05-04

Input Date:
Date Received:
Est Closure Date:
Mobile Capacity:
Mobile Units:
Mobile Description:
Prop City:

Prop Postal: Prop Phone: Serial Link:

Approval Type: ECA-WASTE DISPOSAL SITES

Proponent:

Prop Address:

Proponent County/District:

Full Address: 64 Healey Rd

Site Lot:

Waste Class Code: Waste Class: Waste Type: Landfill Cap (m³): Transfer Area (ha): Transfer Cap (m³): Transfer Cert No: Inciner. Area (ha): Inciner. Cap (t): Process Area (m³): Process Cap (m³/d): Process Vol (m³): Process Feed (m³): Site Concession: Site Region/County:

Total Area (ha):

SWP Area Name: Toronto
MOE District: Halton-Peel
District Office:

Latitude: 43.86278

 Longitude:
 -79.71850599999999

 Geometry X:
 -79.718505999999999

Geometry Y: 43.86278

Waste Type Other: Waste Description: Landfill Monitoring: Landfill Ctrl Type: Site Closing Description: Project Description: Municipalities Served: Approval Description: Other Approvals/Permits:

PDF URL:

https://www.accessenvironment.ene.gov.on.ca/instruments/5669-7KPLMU-14.pdf

37 of 67 WNW/249.1 MARATEK ENVIRONMENTAL INC. 179 246.9 / 11.96 **NPRI** 64 HEALY ROAD UNIT 8-10 **BOLTON ON L7E5A5**

Contact Tel.:

Contact Ext.:

Contact Fax:

Latitude:

Longitude:

UTM Zone:

Contact Email:

UTM Northing:

Waste Streams:

Waste Off Sites:

No of Shutdown:

UTM Easting:

No Streams:

No Off Sites:

Shutdown:

Cont Fax Area Cde:

43.8624

-79.7195

No

Yes

No

Order No: 20200206257

NPRI ID: 4759 Org ID: 5/17/2010 Other ID: Ν Submit Date:

No Other ID: Last Modified: 5/29/2015 3:28:24 PM Track ID: 84709 Contact ID: 138578 Report ID: Cont Type: Contact Title:

Report Type: **NPRI** Cont First Name: Rpt Type ID: Report Year: 2009 Cont Last Name: Not-Current Rpt?: No **Contact Position:** 2009 Yr of Last Filed Rpt: Contact Fax: Fac ID: 119377 Contact Ph.: Cont Area Code:

MARATEK ENVIRONMENTAL (BOLTON) Fac Name:

Fac Address1: 64 HEALY ROAD Fac Address2: **UNIT 8-10** L7E5A5 Fac Postal Zip: Facility Lat: 43.8624 Facility Long: -79.7195

DLS (Last Filed Rpt):

Facility DLS:

Datum: 1983 Facility Cmnts:

http://www.maratek.com URL:

No of Empl.: 9 Parent Co.: Ν No Parent Co.: Pollut Prev Cmnts: No Stacks: No

No of Stacks:

Canadian SIC Code (2 digit): Canadian SIC Code: SIC Code Description:

American SIC Code:

NAICS Code (2 digit): 32

NAICS 2 Description: Manufacturing

NAICS Code (4 digit): 3259

NAICS 4 Description: Other chemical product manufacturing

NAICS Code (6 digit): 325999

All other miscellaneous chemical product manufacturing NAICS 6 Description:

Substance Release Report

Category Type ID: 13 All Media Category Type Desc:

Category Type Desc (fr): Rejets à tous les médias Total All Media<1t Grouping: Trans Code:

Chem: Ammonia (total) Chem (fr): Ammoniac (total) Map Key Number of Direction/ Elev/Diff Site DB

Quantity: .01
Unit: tonnes

Records

Basis of Estimate Cd: Basis of Estimate Desc:

179 38 of 67 WNW/249.1 246.9 / 11.96 MARATEK ENVIRONMENTAL INC.

(m)

64 HEALEY ROAD, UNITS 8, 9 & 10

GEN

Order No: 20200206257

BOLTON ON

 Generator No:
 ON1550700
 PO Box No:

 Status:
 Country:

Approval Years: 2009 Choice of Contact:
Contam. Facility: Co Admin:
MHSW Facility: Phone No Admin:

Distance (m)

SIC Code: 418190

SIC Description: Other Recyclable Material Wholesaler-Distributors

Detail(s)

Waste Class: 121

Waste Class Desc: ALKALINE WASTES - HEAVY METALS

Waste Class: 122

Waste Class Desc: ALKALINE WASTES - OTHER METALS

Waste Class: 135

Waste Class Desc: REACTIVE ANION WASTES

Waste Class: 145

Waste Class Desc: PAINT/PIGMENT/COATING RESIDUES

Waste Class: 211

Waste Class Desc: AROMATIC SOLVENTS

Waste Class: 212

Waste Class Desc: ALIPHATIC SOLVENTS

Waste Class: 213

Waste Class Desc: PETROLEUM DISTILLATES

Waste Class: 252

Waste Class Desc: WASTE OILS & LUBRICANTS

Waste Class: 253

Waste Class Desc: EMULSIFIED OILS

Waste Class: 264

Waste Class Desc: PHOTOPROCESSING WASTES

Waste Class: 265

Waste Class Desc: GRAPHIC ART WASTES

Waste Class: 312

Waste Class Desc: PATHOLOGICAL WASTES

179 39 of 67 WNW/249.1 246.9 / 11.96 MARATEK ENVIRONMENTAL INC.

64 HEALEY ROAD UNITS 7-10

BOLTON ON L7E 5A5

Co Admin: Phone No Admin:

Rec Div:

Rec Op Div:

Number of Elev/Diff Site DB Map Key Direction/ Records Distance (m) (m)

Rec Op Name: Choice of Contact: Site Bldg:

Site PO Box: Receiver #:

A210527

TRANSFER STN - PROCESSING Facility Type:

Approval Yrs: 2009

--Details--

Waste Code: 211

AROMATIC SOLVENTS Waste Description:

Waste Code: 212

Waste Description: ALIPHATIC SOLVENTS

Waste Code: 213

Waste Description: PETROLEUM DISTILLATES

Waste Code: 264

Waste Description: PHOTOPROCESSING WASTES

Waste Code: 265

Waste Description: **GRAPHIC ART WASTES**

Waste Code:

40 of 67

PAINT/PIGMENT/COATING RESIDUES Waste Description:

64 Healey Rd Bolton

Maratek Environmental Inc.

ECA

GEN

Order No: 20200206257

Caledon ON

Approval No: 1158-8SBKDF **MOE District:**

WNW/249.1

6/8/12 Approval Date: City: Caledon

246.9 / 11.96

Status: Approved Longitude: Record Type: Latitude: Link Source: Geometry X: SWP Area Name: Geometry Y:

Approval Type: Project Type: Air/Noise

41 of 67

Address: Full Address: Full PDF Link:

179

179

WNW/249.1 246.9 / 11.96

MARATEK ENVIRONMENTAL INC. 64 HEALEY ROAD, UNITS 8, 9 & 10

BOLTON ON

Generator No: ON1550700 PO Box No: Status:

Country:

Approval Years: 2010 Choice of Contact: Contam. Facility: Co Admin: MHSW Facility: Phone No Admin:

418190 SIC Code:

SIC Description: Other Recyclable Material Wholesaler-Distributors

Detail(s)

135 Waste Class:

REACTIVE ANION WASTES Waste Class Desc:

Waste Class: 145

(m)

PAINT/PIGMENT/COATING RESIDUES Waste Class Desc:

Waste Class:

Waste Class Desc: ALKALINE WASTES - OTHER METALS

Waste Class: 312

Waste Class Desc: PATHOLOGICAL WASTES

Waste Class:

Waste Class Desc: **EMULSIFIED OILS**

Waste Class:

ALIPHATIC SOLVENTS Waste Class Desc:

Waste Class:

PETROLEUM DISTILLATES Waste Class Desc:

Waste Class:

GRAPHIC ART WASTES Waste Class Desc:

Waste Class: 121

Waste Class Desc: ALKALINE WASTES - HEAVY METALS

Waste Class:

Waste Class Desc: AROMATIC SOLVENTS

Waste Class:

Waste Class Desc: WASTE OILS & LUBRICANTS

Waste Class: 264

Waste Class Desc: PHOTOPROCESSING WASTES

179 42 of 67 WNW/249.1 246.9 / 11.96 MARATEK ENVIRONMENTAL INC. **GEN** 64 HEALEY ROAD, UNITS 8, 9 & 10

BOLTON ON

Order No: 20200206257

Generator No: ON1550700 PO Box No: Status: Country:

Approval Years: 2011 Choice of Contact: Contam. Facility: Co Admin:

MHSW Facility: Phone No Admin:

SIC Code: 418190

Other Recyclable Material Wholesaler-Distributors SIC Description:

Detail(s)

Waste Class:

EMULSIFIED OILS Waste Class Desc:

Waste Class:

ALKALINE WASTES - HEAVY METALS Waste Class Desc:

Waste Class:

Waste Class Desc: PAINT/PIGMENT/COATING RESIDUES

Waste Class:

Waste Class Desc: ALKALINE WASTES - OTHER METALS

Waste Class: 213

Waste Class Desc: PETROLEUM DISTILLATES

Waste Class:

Waste Class Desc: **GRAPHIC ART WASTES**

Waste Class: 252

Waste Class Desc: WASTE OILS & LUBRICANTS

Waste Class: 212

Waste Class Desc: ALIPHATIC SOLVENTS

Waste Class: 264

Waste Class Desc: PHOTOPROCESSING WASTES

Waste Class: 312

Waste Class Desc: PATHOLOGICAL WASTES

Waste Class: 135

Waste Class Desc: REACTIVE ANION WASTES

Waste Class: 211

Waste Class Desc: AROMATIC SOLVENTS

179 43 of 67 WNW/249.1 246.9 / 11.96 MARATEK ENVIRONMENTAL INC.
64 HEALEY ROAD UNITS 7-10 REC

BOLTON ON L7E 5A5

Order No: 20200206257

Rec Op Div: Co Admin: Phone No Admin: Rec Div: Rec Op Name:

Rec Op Name: Choice of Contact: Site Bldg:

Site PO Box:

Receiver #: A210527

Facility Type: TRANSFER STN - PROCESSING

Approval Yrs: 2010

--Details--

Waste Code: 231

Waste Description: LATEX WASTES

Waste Code: 232

Waste Description: POLYMERIC RESINS

Waste Code: 233

Waste Description: OTHER POLYMERIC WASTES

Waste Code: 251

Waste Description: OIL SKIMMINGS & SLUDGES

Waste Code: 252

Waste Description: WASTE OILS & LUBRICANTS

Waste Code: 253

Waste Description: EMULSIFIED OILS

Waste Code: 264

Waste Description: PHOTOPROCESSING WASTES

Waste Code: 265

Waste Description: GRAPHIC ART WASTES

Waste Code: 145

Waste Description: PAINT/PIGMENT/COATING RESIDUES

Waste Code: 211

Waste Description: AROMATIC SOLVENTS

Map Key Number of Direction/ Elev/Diff Site DB

Waste Code: 212

Records

Waste Description: ALIPHATIC SOLVENTS

Waste Code: 213

Waste Description: PETROLEUM DISTILLATES

Distance (m)

(m)

179 44 of 67 WNW/249.1 246.9 / 11.96 MARATEK ENVIRONMENTAL INC. 64 HEALEY ROAD UNITS 7-10 REC

BOLTON ON L7E 5A5

Rec Op Div: Co Admin: Phone No Admin:

Rec Div: Rec Op Name: Choice of Contact:

Site Bldg: Site PO Box: Receiver #:

Receiver #: A210527

Facility Type: TRANSFER STN - PROCESSING

Approval Yrs: 2011

--Details--

Waste Code: 213

Waste Description: PETROLEUM DISTILLATES

Waste Code: 251

Waste Description: OIL SKIMMINGS & SLUDGES

Waste Code: 145

Waste Description: PAINT/PIGMENT/COATING RESIDUES

Waste Code: 231

Waste Description: LATEX WASTES

Waste Code: 264

Waste Description: PHOTOPROCESSING WASTES

Waste Code: 232

Waste Description: POLYMERIC RESINS

Waste Code: 233

Waste Description: OTHER POLYMERIC WASTES

Waste Code: 252

Waste Description: WASTE OILS & LUBRICANTS

Waste Code: 265

Waste Description: GRAPHIC ART WASTES

Waste Code: 253

Waste Description: EMULSIFIED OILS

Waste Code: 211

Waste Description: AROMATIC SOLVENTS

Waste Code: 212

Waste Description: ALIPHATIC SOLVENTS

Number of Elev/Diff Site DB Map Key Direction/ Records Distance (m) (m) WNW/249.1 179 45 of 67 246.9 / 11.96 Maratek Environmental Inc. SPL Unit 8 - 64 Healey Rd Bolton Caledon ON Ref No: 1080-97GNQF Discharger Report: Site No: Material Group: Incident Dt: 07-MAY-13 Health/Env Conseq: Year: Client Type: Incident Cause: Fire/Explosion Waste Disposal Site Sector Type: Incident Event: Agency Involved: Contaminant Code: Nearest Watercourse: **SMOKE** Unit 8 - 64 Healey Rd Bolton Contaminant Name: Site Address: Contaminant Limit 1: Site District Office: Contam Limit Freq 1: Site Postal Code: Contaminant UN No 1: Site Region: Environment Impact: Confirmed Site Municipality: Caledon Air Pollution Nature of Impact: Site Lot: Receiving Medium: Site Conc: Receiving Env: Northing: 4857392 MOE Response: 603095 Priority Field Response Easting: Dt MOE Arvl on Scn: Site Geo Ref Accu: Мар MOE Reported Dt: 07-MAY-13 Site Map Datum: NAD83 Dt Document Closed: SAC Action Class: Air Spills - Fires Incident Reason: Unknown / N/A Source Type:

Site Name: Maratek Environmental Inc. Site County/District:

Site Geo Ref Meth: 10 -100 metres eg. Topographic Map

Incident Summary: Maratek Environmental: FD fighting fire, requesting MOE

Contaminant Qty: 0 other - see incident description

179 46 of 67 WNW/249.1 246.9 / 11.96 MARATEK ENVIRONMENTAL INC.
64 HEALEY ROAD UNITS 7-10
BOLTON ON L7E 5A5

Order No: 20200206257

Rec Op Div: Co Admin:

Phone No Admin: Rec Div:

Rec Op Name: Choice of Contact:

Site Bldg: Site PO Box:

Receiver #: A210527

Facility Type: TRANSFER STN - PROCESSING

Approval Yrs: 2012

--Details--

Waste Code: 231

Waste Description: LATEX WASTES

Waste Code: 232

Waste Description: POLYMERIC RESINS

Waste Code: 233

Waste Description: OTHER POLYMERIC WASTES

Waste Code: 251

Waste Description: OIL SKIMMINGS & SLUDGES

Waste Code: 252

Waste Description: WASTE OILS & LUBRICANTS

Waste Code: 253

Map Key Number of Direction/ Elev/Diff Site DB

Waste Description: EMULSIFIED OILS

Waste Code: 145

Records

Waste Description: PAINT/PIGMENT/COATING RESIDUES

Distance (m)

(m)

Waste Code: 264

Waste Description: PHOTOPROCESSING WASTES

Waste Code: 265

Waste Description: GRAPHIC ART WASTES

Waste Code: 211

Waste Description: AROMATIC SOLVENTS

Waste Code: 212

Waste Description: ALIPHATIC SOLVENTS

Waste Code: 213

Waste Description: PETROLEUM DISTILLATES

179 47 of 67 WNW/249.1 246.9 / 11.96 MARATEK ENVIRONMENTAL INC. 64 HEALEY ROAD, UNITS 8, 9 & 10

BOLTON ON L7S 5A5

Order No: 20200206257

Generator No: ON1550700 PO Box No: Status: Country:

Approval Years: 2012 Choice of Contact:
Contam. Facility: Co Admin:
MHSW Facility: Phone No Admin:

SIC Code: 418190

SIC Description: Other Recyclable Material Wholesaler-Distributors

Detail(s)

Waste Class: 213

Waste Class Desc: PETROLEUM DISTILLATES

Waste Class: 145

Waste Class Desc: PAINT/PIGMENT/COATING RESIDUES

Waste Class: 211

Waste Class Desc: AROMATIC SOLVENTS

Waste Class: 265

Waste Class Desc: GRAPHIC ART WASTES

Waste Class: 121

Waste Class Desc: ALKALINE WASTES - HEAVY METALS

Waste Class: 122

Waste Class Desc: ALKALINE WASTES - OTHER METALS

Waste Class: 253

Waste Class Desc: EMULSIFIED OILS

Waste Class: 252

Waste Class Desc: WASTE OILS & LUBRICANTS

Waste Class: 264

Waste Class Desc: PHOTOPROCESSING WASTES

Waste Class: 135

Waste Class Desc: REACTIVE ANION WASTES

Map Key Number of Direction/ Elev/Diff Site DB

Waste Class: 212

Records

Waste Class Desc: ALIPHATIC SOLVENTS

Distance (m)

(m)

Waste Class: 312

Waste Class Desc: PATHOLOGICAL WASTES

179 48 of 67 WNW/249.1 246.9 / 11.96 MARATEK ENVIRONMENTAL INC. 64 HEALEY ROAD UNITS 7-10 REC

BOLTON ON

Rec Op Div: Co Admin: Phone No Admin: Rec Div: Rec Op Name:

Choice of Contact:

Site Bldg: Site PO Box:

Receiver #: A210527

Facility Type: TRANSFER STN - PROCESSING

Approval Yrs: 2013

--Details--

Waste Code: 211

Waste Description: AROMATIC SOLVENTS

Waste Code: 212

Waste Description: ALIPHATIC SOLVENTS

Waste Code: 213

Waste Description: PETROLEUM DISTILLATES

Waste Code: 231

Waste Description: LATEX WASTES

Waste Code: 232

Waste Description: POLYMERIC RESINS

Waste Code: 233

Waste Description: OTHER POLYMERIC WASTES

Waste Code: 251

Waste Description: OIL SKIMMINGS & SLUDGES

Waste Code: 252

Waste Description: WASTE OILS & LUBRICANTS

Waste Code: 253

Waste Description: EMULSIFIED OILS

Waste Code: 145

Waste Description: PAINT/PIGMENT/COATING RESIDUES

Waste Code: 264

Waste Description: PHOTOPROCESSING WASTES

Waste Code: 265

Waste Description: GRAPHIC ART WASTES

179 49 of 67 WNW/249.1 246.9 / 11.96 MARATEK ENVIRONMENTAL INC. 64 HEALEY ROAD, UNITS 8, 9 & 10

Order No: 20200206257

Elev/Diff Site DB Map Key Number of Direction/

Records Distance (m) (m)

BOLTON ON

ON1550700 PO Box No: Generator No: Status: Country:

Approval Years: 2013 Choice of Contact: Contam. Facility: Co Admin: MHSW Facility: Phone No Admin:

418190 SIC Code:

OTHER RECYCLABLE MATERIAL WHOLESALER-DISTRIBUTORS SIC Description:

Detail(s)

Waste Class: 252

WASTE OILS & LUBRICANTS Waste Class Desc:

Waste Class:

Waste Class Desc: PHOTOPROCESSING WASTES

Waste Class: 122

ALKALINE WASTES - OTHER METALS Waste Class Desc:

Waste Class: 253

EMULSIFIED OILS Waste Class Desc:

Waste Class: 135

Waste Class Desc: REACTIVE ANION WASTES

Waste Class:

Waste Class Desc: PAINT/PIGMENT/COATING RESIDUES

Waste Class:

AROMATIC SOLVENTS Waste Class Desc:

Waste Class: 212

ALIPHATIC SOLVENTS Waste Class Desc:

Waste Class: 213

Waste Class Desc: PETROLEUM DISTILLATES

Waste Class: 265

Waste Class Desc: **GRAPHIC ART WASTES**

Waste Class:

Waste Class Desc: ALKALINE WASTES - HEAVY METALS

Waste Class: 312

PATHOLOGICAL WASTES Waste Class Desc:

179 50 of 67 WNW/249.1 246.9 / 11.96 Maratek Environmental Inc. 64 Healey Rd

Bolton ON L7E 5A5

Total Area (ha):

Landfill Cap (m3):

Transfer Area (ha):

Transfer Cap (m3):

Transfer Cert No:

Inciner. Area (ha):

Inciner. Cap (t): Process Area (m3): **WDS**

Order No: 20200206257

Approval No: A210527 Mob Unit Cert No:

EBR Registry No:

Approved Status:

Facility Type: Record Type:

Link Source: Project Type:

Application Status: Process Cap (m3/d): 3/6/15 Issue Date: Process Vol (m³):

Input Date: Process Feed (m3):

Date Received: Site Concession: Est Closure Date: Site Region/County: **Bolton**

Mobile Capacity: SWP Area Name: **MOE District:** Mobile Units: Mobile Description: District Office:

43.86277777777777941992098931223154067 Latitude: Prop City:

9931640625

Prop Postal: Longitude: -79.7186111111111159743813914246857166 290283203125

Prop Phone: Geometry X: Serial Link: Geometry Y: Approval Type: Proponent:

Prop Address: Proponent County/District:

Full Address:

Site Lot:

Waste Class Code: Waste Class: Waste Type: Waste Type Other: Waste Description:

Landfill Monitoring: Landfill Ctrl Type: Site Closing Description: Project Description: Municipalities Served: Approval Description: Other Approvals/Permits:

PDF URL:

Maratek Environmental Inc. 64 Healey Rd Bolton Caledon Town, Regional Municipality of Peel L7E 5A5

EHS

Order No: 20200206257

179 51 of 67 WNW/249.1 246.9 / 11.96 64 Healey Road #8-10 **Bolton ON L7E 5A5**

Order No: 20151207116 Nearest Intersection: Status: C Municipality:

Report Type: Site Report Client Prov/State: CA Report Date: 08-DEC-15 Search Radius (km): .001 07-DEC-15 -79.7195 Date Received: X: Y: 43.8624

Previous Site Name: Lot/Building Size: Additional Info Ordered:

> 179 52 of 67 WNW/249.1 246.9 / 11.96 Maratek Environmental Inc. **WDS** 64 Healey Rd

> > Total Area (ha):

Landfill Cap (m3): Transfer Area (ha):

Transfer Cap (m3):

Transfer Cert No:

Inciner. Area (ha):

Process Area (m3):

Process Vol (m³):

Site Concession:

Process Cap (m3/d):

Process Feed (m3):

Inciner. Cap (t):

Caledon ON L7E 5A5

Approval No: A210527 Mob Unit Cert No:

EBR Registry No: Revoked and/or Replaced Status:

Facility Type:

ECA Record Type: Link Source: IDS

WASTE DISPOSAL SITES Project Type:

Application Status:

2008-10-01 Issue Date: Input Date:

Est Closure Date: Site Region/County: Mobile Capacity: SWP Area Name: Toronto Mobile Units:

Halton-Peel MOE District:

Date Received:

> District Office: Latitude:

Longitude:

Geometry X:

Geometry Y:

Mobile Description:

Prop City: Prop Postal: Prop Phone: Serial Link: Approval Type:

ECA-WASTE DISPOSAL SITES

Proponent: Prop Address:

Proponent County/District:

Full Address:

64 Healey Rd Site Lot:

Waste Class Code: Waste Class: Waste Type: Waste Type Other: Waste Description: Landfill Monitoring: Landfill Ctrl Type: Site Closing Description: Project Description: Municipalities Served: Approval Description:

179 53 of 67

Other Approvals/Permits:

PDF URL:

WNW/249.1

246.9 / 11.96

Maratek Environmental Inc.

A210527

Mob Unit Cert No: EBR Registry No:

Status: Approved

Facility Type:

Approval No:

ECA Record Type: Link Source:

WASTE DISPOSAL SITES Project Type:

Application Status:

Issue Date: 2015-03-06

Input Date: Date Received: Est Closure Date: Mobile Capacity: Mobile Units: Mobile Description: **Prop City:**

Prop Postal: Prop Phone: Serial Link:

ECA-WASTE DISPOSAL SITES Approval Type:

Proponent: Prop Address:

Proponent County/District:

Full Address: 64 Healey Rd Bolton

Site Lot:

Waste Class Code: Waste Class: Waste Type: Waste Type Other: Waste Description: Landfill Monitoring: Landfill Ctrl Type: Site Closing Description: Project Description:

64 Healey Rd Bolton Caledon ON L7E 5A5

Total Area (ha): Landfill Cap (m3): Transfer Area (ha): Transfer Cap (m³): Transfer Cert No: Inciner. Area (ha): Inciner. Cap (t): Process Area (m3): Process Cap (m³/d): Process Vol (m3): Process Feed (m3): Site Concession: Site Region/County:

SWP Area Name: Toronto **MOE District:** Halton-Peel

District Office:

43.86278 Latitude:

-79.7185059999999 Longitude: -79.71850599999999 Geometry X:

Geometry Y: 43.86278 **WDS**

Order No: 20200206257

Municipalities Served: Approval Description: Other Approvals/Permits:

PDF URL: https://www.accessenvironment.ene.gov.on.ca/instruments/7557-9AUQQ5-14.pdf

179 54 of 67 WNW/249.1 246.9 / 11.96 Maratek Environmental Inc. WDS

Approval No: A210527

Mob Unit Cert No:

EBR Registry No: Status: Revoked and/or Replaced

Facility Type:

Record Type: ECA Link Source: IDS

Project Type: WASTE DISPOSAL SITES

Application Status: Issue Date: 2009-07-16

Input Date:
Date Received:
Est Closure Date:
Mobile Capacity:
Mobile Units:

Mobile Units:
Mobile Description:
Prop City:

Prop Postal: Prop Phone: Serial Link:

Approval Type: ECA-WASTE DISPOSAL SITES

Proponent: Prop Address:

Proponent County/District:

Full Address: 64 Healey Rd Bolton

Site Lot: Waste Class Code:

Waste Class: Waste Type: Waste Type Other: Waste Description: Landfill Monitoring:

Landfill Ctrl Type: Site Closing Description: Project Description: Municipalities Served: Approval Description: Other Approvals/Permits:

PDF URL:

Total Area (ha): Landfill Cap (m³): Transfer Area (ha): Transfer Cap (m³): Transfer Cert No: Inciner. Area (ha):

64 Healey Rd Bolton Caledon ON L7E 5A5

Inciner. Cap (t):
Process Area (m³):
Process Cap (m³/d):
Process Vol (m³):
Process Feed (m³):
Site Concession:
Site Region/County:

SWP Area Name: Toronto
MOE District: Halton-Peel

District Office:

Latitude: 43.86278

Longitude: -79.7185059999999

Geometry X: Geometry Y:

179 55 of 67 WNW/249.1

246.9 / 11.96

Maratek Environmental Inc. 64 Healy Road, Unit 4-10 Caledon ON L7E 5T3

Approval No: A210527 Mob Unit Cert No:

EBR Registry No:

Status: Revoked and/or Replaced

Facility Type:

Record Type: ECA Link Source: IDS

Project Type: WASTE DISPOSAL SITES

Application Status:

Total Area (ha): Landfill Cap (m³): Transfer Area (ha): Transfer Cap (m³): Transfer Cert No: Inciner. Area (ha): Inciner. Cap (t): Process Area (m³): Process Cap (m³/d):

nformation Services Order No: 20200206257

WDS

Direction/ Elev/Diff Site DB Map Key Number of Records Distance (m) (m)

Issue Date: 2003-01-29

Input Date: Date Received: Est Closure Date: Mobile Capacity: Mobile Units: Mobile Description: **Prop City:** Prop Postal:

Serial Link: Approval Type: **ECA-WASTE DISPOSAL SITES**

Proponent: Prop Address:

Prop Phone:

Proponent County/District:

Full Address: 64 Healy Road, Unit 4-10

Site Lot:

Waste Class Code: Waste Class: Waste Type: Waste Type Other: Waste Description: Landfill Monitoring: Landfill Ctrl Type: Site Closing Description: Project Description:

Municipalities Served: Approval Description:

Other Approvals/Permits: PDF URL:

Process Vol (m3): Process Feed (m3): Site Concession: Site Region/County:

SWP Area Name: Toronto Halton-Peel **MOE District:**

District Office:

43.8628919999999 Latitude: Longitude: -79.7185399999999

Geometry X: Geometry Y:

56 of 67 179

WNW/249.1

246.9 / 11.96

Maratek Environmental Inc. 64 Healey Rd Bolton

Caledon ON L7E 5A5

Total Area (ha): Landfill Cap (m³): Transfer Area (ha):

Transfer Cap (m3): Transfer Cert No: Inciner. Area (ha): Inciner. Cap (t): Process Area (m3):

Process Cap (m3/d): Process Vol (m3): Process Feed (m3): Site Concession: Site Region/County:

SWP Area Name: Toronto MOE District: Halton-Peel

District Office: Latitude: 43.86278

Longitude: -79.7185059999999

Geometry X: Geometry Y:

Approval No: Mob Unit Cert No:

EBR Registry No: Status:

Revoked and/or Replaced Facility Type:

Record Type: **ECA**

IDS Link Source:

WASTE DISPOSAL SITES Project Type:

A210527

Application Status:

Issue Date: 2010-04-09 Input Date:

Date Received: Est Closure Date: Mobile Capacity: Mobile Units: Mobile Description: Prop City:

Prop Postal: Prop Phone: Serial Link:

ECA-WASTE DISPOSAL SITES Approval Type:

Proponent: Prop Address:

Proponent County/District:

Full Address:

Site Lot:

Waste Class Code: Waste Class: Waste Type:

64 Healey Rd Bolton

erisinfo.com | Environmental Risk Information Services

Order No: 20200206257

WDS

555

Direction/ Elev/Diff Site DB Map Key Number of

Waste Type Other: Waste Description: Landfill Monitoring: Landfill Ctrl Type: Site Closing Description: Project Description: Municipalities Served: Approval Description: Other Approvals/Permits:

PDF URL:

Records

57 of 67 WNW/249.1 246.9 / 11.96 Maratek Environmental Inc. 179 **ECA** 64 Healey Rd Bolton

Caledon ON L7E 5A5

64 HEALEY ROAD UNITS 7-10

REC

Order No: 20200206257

Approval No: 1158-8SBKDF **MOE District:** Halton-Peel

2012-06-08 Approval Date: City: Approved Longitude: -79.71850599999999 Status: Record Type: ECA Latitude: 43.86278

(m)

IDS Link Source: Geometry X: SWP Area Name: Toronto Geometry Y: **ECA-AIR**

Distance (m)

Project Type: **AIR**

Address: 64 Healey Rd Bolton Full Address:

Full PDF Link: https://www.accessenvironment.ene.gov.on.ca/instruments/4798-7T3J6H-14.pdf

WNW/249.1 MARATEK ENVIRONMENTAL INC. 179 58 of 67 246.9 / 11.96

BOLTON ON L7E 5A5

Rec Op Div:

Approval Type:

Co Admin: Colin Darcel

905-857-2738 Ext.236 Phone No Admin:

Rec Div:

Rec Op Name: MARATEK ENVIRONMENTAL

Choice of Contact: CO OFFICIAL

Site Bldg: Site PO Box:

Receiver #: A210527

TRANSFER STN - PROCESSING Facility Type:

Approval Yrs: 2016

--Details--

Waste Code: 253

EMULSIFIED OILS Waste Description:

Waste Code: 252

WASTE OILS & LUBRICANTS Waste Description:

264 Waste Code:

Waste Description: PHOTOPROCESSING WASTES

Waste Code: 231

Waste Description: LATEX WASTES

Waste Code:

PETROLEUM DISTILLATES Waste Description:

Waste Code:

PAINT/PIGMENT/COATING RESIDUES Waste Description:

Waste Code: 251

Waste Description: OIL SKIMMINGS & SLUDGES

Waste Code: 265

Waste Description: GRAPHIC ART WASTES

Waste Code: 212

Waste Description: ALIPHATIC SOLVENTS

Waste Code: 211

Waste Description: AROMATIC SOLVENTS

Waste Code: 232

Waste Description: POLYMERIC RESINS

Waste Code: 233

Waste Description: OTHER POLYMERIC WASTES

179 59 of 67 WNW/249.1 246.9 / 11.96 MARATEK ENVIRONMENTAL INC. 64 HEALEY ROAD UNITS 7-10 REC

BOLTON ON L7E 5A5

Order No: 20200206257

Rec Op Div:

Co Admin: Colin Darcel

Phone No Admin: 905-857-2738 Ext.236

Rec Div:

Rec Op Name: MARATEK ENVIRONMENTAL

Choice of Contact: CO_OFFICIAL

Site Bldg: Site PO Box:

Receiver #: A210527

Facility Type: TRANSFER STN - PROCESSING

Approval Yrs: 2014

--Details--

Waste Code: 212

Waste Description: ALIPHATIC SOLVENTS

Waste Code: 252

Waste Description: WASTE OILS & LUBRICANTS

Waste Code: 231

Waste Description: LATEX WASTES

Waste Code: 233

Waste Description: OTHER POLYMERIC WASTES

Waste Code: 211

Waste Description: AROMATIC SOLVENTS

Waste Code: 213

Waste Description: PETROLEUM DISTILLATES

Waste Code: 264

Waste Description: PHOTOPROCESSING WASTES

Waste Code: 253

Waste Description: EMULSIFIED OILS

Waste Code: 265

Waste Description: GRAPHIC ART WASTES

Waste Code: 145

Waste Description: PAINT/PIGMENT/COATING RESIDUES

Waste Code: 232

Waste Description: POLYMERIC RESINS

Waste Code: 251

Waste Description: OIL SKIMMINGS & SLUDGES

179 60 of 67 WNW/249.1 246.9 / 11.96 MARATEK ENVIRONMENTAL INC. 64 HEALEY ROAD UNITS 7-10 REC

BOLTON ON L7E 5A5

Order No: 20200206257

Rec Op Div:

Co Admin: Colin Darcel

Phone No Admin: 905-857-2738 Ext.236

Rec Div:

Rec Op Name: MARATEK ENVIRONMENTAL

Choice of Contact: CO_OFFICIAL

Site Bldg: Site PO Box:

Receiver #: A210527

Facility Type: TRANSFER STN - PROCESSING

Approval Yrs: 2015

--Details--

Waste Code: 213

Waste Description: PETROLEUM DISTILLATES

Waste Code: 212

Waste Description: ALIPHATIC SOLVENTS

Waste Code: 251

Waste Description: OIL SKIMMINGS & SLUDGES

Waste Code: 145

Waste Description: PAINT/PIGMENT/COATING RESIDUES

Waste Code: 232

Waste Description: POLYMERIC RESINS

Waste Code: 264

Waste Description: PHOTOPROCESSING WASTES

Waste Code: 233

Waste Description: OTHER POLYMERIC WASTES

Waste Code: 211

Waste Description: AROMATIC SOLVENTS

Waste Code: 265

Waste Description: GRAPHIC ART WASTES

Waste Code: 231

Waste Description: LATEX WASTES

Waste Code: 252

Waste Description: WASTE OILS & LUBRICANTS

Waste Code: 253

Waste Description: EMULSIFIED OILS

Map Key Number of Direction/ Elev/Diff Site DB

Records Distance (m) (m)

179 61 of 67 WNW/249.1 246.9 / 11.96 MARATEK ENVIRONMENTAL INC.
64 HEALEY ROAD, UNITS 8, 9 & 10

BOLTON ON L7E 5A5

Order No: 20200206257

Generator No: ON1550700 PO Box No:

Status: Registered Country: Canada

Approval Years:As of Dec 2018Choice of Contact:Contam. Facility:Co Admin:MHSW Facility:Phone No Admin:

SIC Code: SIC Description:

Detail(s)

Waste Class: 112 C

Waste Class Desc: Acid solutions - containing heavy metals

Waste Class: 114 0

Waste Class Desc: Other inorganic acid wastes

Waste Class: 114 L

Waste Class Desc: Other inorganic acid wastes

Waste Class: 122 C

Waste Class Desc: Alkaline slutions - containing other metals and non-metals (not cyanide)

Waste Class: 122

Waste Class Desc: Alkaline slutions - containing other metals and non-metals (not cyanide)

Waste Class: 145 I

Waste Class Desc: Wastes from the use of pigments, coatings and paints

Waste Class: 145 L

Waste Class Desc: Wastes from the use of pigments, coatings and paints

Waste Class: 145 T

Waste Class Desc: Wastes from the use of pigments, coatings and paints

Waste Class: 146 T

Waste Class Desc: Other specified inorganic sludges, slurries or solids

Waste Class: 148 C

Waste Class Desc: Misc. wastes and inorganic chemicals

Waste Class: 212 L

Waste Class Desc: Aliphatic solvents and residues

Waste Class: 213 I

Waste Class Desc: Petroleum distillates

Waste Class: 233 L

Waste Class Desc: Other polymeric wastes

Waste Class: 241 H

Waste Class Desc: Halogenated solvents and residues

Waste Class: 252 L

Waste Class Desc: Waste crankcase oils and lubricants

Waste Class: 263 |

Waste Class Desc: Misc. waste organic chemicals

Waste Class: 267 C
Waste Class Desc: Organic acids

Waste Class: 312 P

Waste Class Desc: Pathological wastes

Waste Class:

Waste Class Desc: Waste compressed gases including cylinders

179 62 of 67 WNW/249.1 246.9 / 11.96 Maratek Environmental Inc. **WDS** 64 Healey Rd

Caledon ON L7E 5A5

Total Area (ha): Landfill Cap (m3):

Transfer Area (ha): Transfer Cap (m3):

Transfer Cert No:

Inciner. Area (ha): Inciner. Cap (t):

Process Area (m3):

Process Vol (m3):

Site Concession:

SWP Area Name:

MOE District:

Latitude:

Longitude:

Geometry X:

Geometry Y:

District Office:

Process Cap (m3/d):

Process Feed (m3):

Site Region/County:

Toronto

Halton-Peel

43.862375

43.862375

-79.71956999999999

-79.71956999999999

Order No: 20200206257

Approval No: A210527

Mob Unit Cert No: EBR Registry No:

Approved Status:

Facility Type:

Input Date:

Record Type: **ECA** IDS Link Source:

WASTE DISPOSAL SITES Project Type:

Application Status:

2017-07-18 Issue Date:

Date Received: Est Closure Date: Mobile Capacity: Mobile Units: Mobile Description:

Prop City: Prop Postal: Prop Phone: Serial Link:

Approval Type: **ECA-WASTE DISPOSAL SITES**

Proponent: Prop Address:

Proponent County/District:

Full Address: 64 Healey Rd

Site Lot: Waste Class Code:

Waste Class: Waste Type: Waste Type Other: Waste Description: Landfill Monitoring: Landfill Ctrl Type: Site Closing Description: Project Description: Municipalities Served: Approval Description: Other Approvals/Permits:

PDF URL: https://www.accessenvironment.ene.gov.on.ca/instruments/0970-AM8GZN-14.pdf

WNW/249.1 MARATEK ENVIRONMENTAL INC. 179 63 of 67 246.9 / 11.96 **GEN** 64 HEALEY ROAD, UNITS 8, 9 & 10 **BOLTON ON L7E 5A5**

Generator No: ON1550700 PO Box No: Country: Registered Status:

Approval Years: As of Oct 2019 Contam. Facility: MHSW Facility:

SIC Code: SIC Description:

Canada Choice of Contact:

Co Admin: Phone No Admin: Map Key Number of Direction/ Elev/Diff Site DB

Records Distance (m) (m)

Detail(s)

Waste Class: 122 C

Waste Class Desc: Alkaline slutions - containing other metals and non-metals (not cyanide)

Waste Class: 212 L

Waste Class Desc: Aliphatic solvents and residues

Waste Class: 252 L

Waste Class Desc: Waste crankcase oils and lubricants

Waste Class: 145 7

Waste Class Desc: Wastes from the use of pigments, coatings and paints

Waste Class: 146 T

Waste Class Desc: Other specified inorganic sludges, slurries or solids

Waste Class: 312 P

Waste Class Desc: Pathological wastes

Waste Class: 114 C

Waste Class Desc: Other inorganic acid wastes

Waste Class: 331 I

Waste Class Desc: Waste compressed gases including cylinders

Waste Class: 148 C

Waste Class Desc: Misc. wastes and inorganic chemicals

Waste Class: 241 H

Waste Class Desc: Halogenated solvents and residues

Waste Class: 114 L

Waste Class Desc: Other inorganic acid wastes

Waste Class: 233 L

Waste Class Desc: Other polymeric wastes

Waste Class: 263 l

Waste Class Desc: Misc. waste organic chemicals

Waste Class: 112 C

Waste Class Desc: Acid solutions - containing heavy metals

Waste Class: 267 C
Waste Class Desc: Organic acids

Waste Class: 213 I

Waste Class Desc: Petroleum distillates

Waste Class: 145 I

Waste Class Desc: Wastes from the use of pigments, coatings and paints

Waste Class: 122

Waste Class Desc: Alkaline slutions - containing other metals and non-metals (not cyanide)

Waste Class: 145 L

Waste Class Desc: Wastes from the use of pigments, coatings and paints

179 64 of 67 WNW/249.1 246.9 / 11.96 Maratek Environmental Inc. WDS

64 Healey Rd Bolton Caledon ON L7E 5A5

Approval No: A210527 Total Area (ha):

Mob Unit Cert No: EBR Registry No:

Status: Revoked and/or Replaced

Facility Type:

Record Type: **ECA** IDS Link Source:

Project Type: WASTE DISPOSAL SITES

Application Status:

Issue Date: 2010-04-09

Input Date: Date Received: Est Closure Date: Mobile Capacity: Mobile Units: Mobile Description:

Prop City: Prop Postal: Prop Phone: Serial Link:

Approval Type: **ECA-WASTE DISPOSAL SITES**

Proponent: Prop Address:

Proponent County/District:

Full Address: 64 Healey Rd Bolton

Site Lot:

Waste Class Code: Waste Class: Waste Type: Waste Type Other: Waste Description: Landfill Monitoring: Landfill Ctrl Type: Site Closing Description: Project Description: Municipalities Served:

Approval Description:

Other Approvals/Permits: PDF URL:

Transfer Area (ha): Transfer Cap (m3): Transfer Cert No: Inciner. Area (ha): Inciner. Cap (t): Process Area (m3):

Landfill Cap (m³):

Process Cap (m3/d): Process Vol (m3): Process Feed (m3): Site Concession: Site Region/County:

SWP Area Name: Toronto **MOE District:** Halton-Peel

District Office:

Latitude: 43.86278

-79.71850599999999 Lonaitude: Geometry X: -79.71850599999999

43.86278 Geometry Y:

179 65 of 67 WNW/249.1

246.9 / 11.96

Maratek Environmental Inc. 64 Healy Road, Unit 4-10 Caledon ON L7E 5T3

Order No: 20200206257

WDS

Approval No: A210527

Mob Unit Cert No:

EBR Registry No:

Revoked and/or Replaced Status:

Facility Type:

Record Type: IDS Link Source:

WASTE DISPOSAL SITES Project Type:

Application Status:

Issue Date: 2003-01-29

Input Date: Date Received: Est Closure Date: Mobile Capacity: Mobile Units: Mobile Description:

Prop City: Prop Postal: Prop Phone: Serial Link:

Approval Type:

ECA-WASTE DISPOSAL SITES

Total Area (ha): Landfill Cap (m³): Transfer Area (ha): Transfer Cap (m3): Transfer Cert No: Inciner. Area (ha): Inciner. Cap (t): Process Area (m3): Process Cap (m³/d): Process Vol (m3): Process Feed (m3): Site Concession:

Site Region/County:

SWP Area Name: Toronto **MOE District:** Halton-Peel

District Office:

Latitude: 43.862891999999995 -79.71853999999999 Lonaitude: Geometry X: -79.71853999999999 43.862891999999995 Geometry Y:

Direction/ Elev/Diff Site DB Map Key Number of Records Distance (m) (m)

Proponent: Prop Address:

Proponent County/District:

Full Address: 64 Healy Road, Unit 4-10

Site Lot:

Waste Class Code: Waste Class:

Waste Type:

Waste Type Other: Waste Description: Landfill Monitoring:

Landfill Ctrl Type: Site Closing Description: Project Description: Municipalities Served: Approval Description: Other Approvals/Permits:

PDF URL:

179 66 of 67 WNW/249.1

246.9 / 11.96

Maratek Environmental Inc.

WDS

Order No: 20200206257

64 Healey Rd

Caledon ON L7E 5A5

A210527 Approval No:

Mob Unit Cert No: EBR Registry No:

Revoked and/or Replaced Status:

Facility Type: Record Type: **ECA**

IDS Link Source: Project Type: WASTE DISPOSAL SITES

Application Status:

2008-10-01 Issue Date:

Input Date: Date Received: Est Closure Date: Mobile Capacity: Mobile Units: Mobile Description:

Prop City: Prop Postal: Prop Phone: Serial Link:

Approval Type: ECA-WASTE DISPOSAL SITES

Proponent: Prop Address:

Proponent County/District:

Full Address: 64 Healey Rd

Site Lot:

Waste Class Code: Waste Class: Waste Type: Waste Type Other: Waste Description: Landfill Monitoring: Landfill Ctrl Type: Site Closing Description: Project Description: Municipalities Served:

Approval Description:

Other Approvals/Permits: PDF URL:

Total Area (ha): Landfill Cap (m³): Transfer Area (ha): Transfer Cap (m3): Transfer Cert No: Inciner. Area (ha): Inciner. Cap (t): Process Area (m3): Process Cap (m³/d): Process Vol (m3): Process Feed (m3): Site Concession:

Site Region/County:

SWP Area Name: Toronto **MOE District:** Halton-Peel

District Office: Latitude: Longitude: Geometry X: Geometry Y:

Number of Direction/ Elev/Diff Site DB Map Key

Records Distance (m) (m)

246.9 / 11.96

Approval No: A210527

67 of 67

Mob Unit Cert No: EBR Registry No:

179

Status: Revoked and/or Replaced

WNW/249.1

Facility Type: Record Type: **ECA** Link Source: IDS

WASTE DISPOSAL SITES Project Type:

Application Status:

2009-07-16 Issue Date:

Input Date: Date Received: Est Closure Date: Mobile Capacity: Mobile Units: Mobile Description: **Prop City:**

Prop Postal: Prop Phone: Serial Link:

Approval Type: **ECA-WASTE DISPOSAL SITES**

Proponent: Prop Address:

Proponent County/District:

64 Healey Rd Bolton Full Address:

Site Lot:

PDF URL:

Waste Class Code: Waste Class: Waste Type: Waste Type Other: Waste Description: Landfill Monitoring: Landfill Ctrl Type: Site Closing Description: **Project Description:** Municipalities Served: Approval Description: Other Approvals/Permits: Maratek Environmental Inc. 64 Healey Rd Bolton Caledon ON L7E 5A5

> Total Area (ha): Landfill Cap (m3): Transfer Area (ha): Transfer Cap (m3): Transfer Cert No: Inciner. Area (ha): Inciner. Cap (t): Process Area (m3): Process Cap (m³/d): Process Vol (m³): Process Feed (m3):

Site Concession:

Site Region/County: SWP Area Name: Toronto MOE District: Halton-Peel District Office:

Latitude: 43.86278

Longitude: -79.71850599999999 Geometry X: -79.71850599999999 **WDS**

EHS

GEN

Order No: 20200206257

Geometry Y: 43.86278

180 1 of 1 NW/60.0 248.9 / 14.00 12833 50 Hwy Caledon ON L7E1M5

Order No: 20141215070

Status:

Report Type: Standard Express Report

15-DEC-14 Report Date: Date Received: 15-DEC-14

Previous Site Name: Lot/Building Size: Additional Info Ordered: Nearest Intersection:

Municipality: Client Prov/State: ON Search Radius (km): .25

-79.71695 X: Y: 43.864744

WNW/230.1 MARATEK ENVIRONMENTAL INC. 181 1 of 3 246.8 / 11.94

64 HEALEY ROAD, UNITS 8, 9 & 10

BOLTON ON L7E 5A5

Generator No: ON1550700 PO Box No:

erisinfo.com | Environmental Risk Information Services

Map Key Number of Direction/ Elev/Diff Site DB
Records Distance (m) (m)

Status:Country:CanadaApproval Years:2016Choice of Contact:CO_ADMINContam. Facility:NoCo Admin:Lina Savio

MHSW Facility: No Phone No Admin: 905-857-2738 Ext.225

SIC Code: 418190

SIC Description: OTHER RECYCLABLE MATERIAL WHOLESALER-DISTRIBUTORS

Detail(s)

Waste Class: 145

Waste Class Desc: PAINT/PIGMENT/COATING RESIDUES

Waste Class: 265

Waste Class Desc: GRAPHIC ART WASTES

Waste Class: 213

Waste Class Desc: PETROLEUM DISTILLATES

Waste Class: 122

Waste Class Desc: ALKALINE WASTES - OTHER METALS

Waste Class: 114

Waste Class Desc: OTHER INORGANIC ACID WASTES

Waste Class: 253

Waste Class Desc: EMULSIFIED OILS

Waste Class: 148

Waste Class Desc: INORGANIC LABORATORY CHEMICALS

Waste Class: 252

Waste Class Desc: WASTE OILS & LUBRICANTS

Waste Class: 211

Waste Class Desc: AROMATIC SOLVENTS

Waste Class: 233

Waste Class Desc: OTHER POLYMERIC WASTES

Waste Class: 121

Waste Class Desc: ALKALINE WASTES - HEAVY METALS

Waste Class: 241

Waste Class Desc: HALOGENATED SOLVENTS

Waste Class: 212

Waste Class Desc: ALIPHATIC SOLVENTS

Waste Class: 135

Waste Class Desc: REACTIVE ANION WASTES

Waste Class: 331

Waste Class Desc: WASTE COMPRESSED GASES

Waste Class: 264

Waste Class Desc: PHOTOPROCESSING WASTES

Waste Class: 312

Waste Class Desc: PATHOLOGICAL WASTES

181 2 of 3 WNW/230.1 246.8 / 11.94

MARATEK ENVIRONMENTAL INC. 64 HEALEY ROAD, UNITS 8, 9 & 10

BOLTON ON L7S 5A5

Order No: 20200206257

GEN

Map Key Number of Direction/ Elev/Diff Site DB

Records Distance (m) (m)

Generator No: ON1550700 PO Box No:

 Status:
 Country:
 Canada

 Approval Years:
 2015
 Choice of Contact:
 CO_ADMIN

 Contam. Facility:
 No
 Co Admin:
 Lina Savio

 MHSW Facility:
 No
 Phone No Admin:
 905-857-2738 Ext.225

SIC Code: 418190

SIC Description: OTHER RECYCLABLE MATERIAL WHOLESALER-DISTRIBUTORS

Detail(s)

Waste Class: 265

Waste Class Desc: GRAPHIC ART WASTES

Waste Class: 212

Waste Class Desc: ALIPHATIC SOLVENTS

Waste Class: 122

Waste Class Desc: ALKALINE WASTES - OTHER METALS

Waste Class: 312

Waste Class Desc: PATHOLOGICAL WASTES

Waste Class: 213

Waste Class Desc: PETROLEUM DISTILLATES

Waste Class: 331

Waste Class Desc: WASTE COMPRESSED GASES

Waste Class: 264

Waste Class Desc: PHOTOPROCESSING WASTES

Waste Class: 233

Waste Class Desc: OTHER POLYMERIC WASTES

Waste Class: 114

Waste Class Desc: OTHER INORGANIC ACID WASTES

Waste Class: 121

Waste Class Desc: ALKALINE WASTES - HEAVY METALS

Waste Class: 148

Waste Class Desc: INORGANIC LABORATORY CHEMICALS

Waste Class: 253

Waste Class Desc: EMULSIFIED OILS

Waste Class: 211

Waste Class Desc: AROMATIC SOLVENTS

Waste Class: 135

Waste Class Desc: REACTIVE ANION WASTES

Waste Class: 252

Waste Class Desc: WASTE OILS & LUBRICANTS

Waste Class: 145

Waste Class Desc: PAINT/PIGMENT/COATING RESIDUES

181 3 of 3 WNW/230.1 246.8 / 11.94 MARATEK ENVIRONMENTAL INC.

64 HEALEY ROAD, UNITS 8, 9 & 10

BOLTON ON L7S 5A5

Generator No: ON1550700 PO Box No:

Status: Country: Canada

Direction/ Elev/Diff DB Map Key Number of Site Records

Distance (m) (m) 2014 Choice of Contact: Approval Years:

Contam. Facility: No Lina Savio Co Admin: 905-857-2738 Ext.225 MHSW Facility: No Phone No Admin:

418190 SIC Code:

OTHER RECYCLABLE MATERIAL WHOLESALER-DISTRIBUTORS SIC Description:

Detail(s)

Waste Class: 213

Waste Class Desc: PETROLEUM DISTILLATES

Waste Class:

EMULSIFIED OILS Waste Class Desc:

Waste Class:

Waste Class Desc: **GRAPHIC ART WASTES**

Waste Class: 121

Waste Class Desc: ALKALINE WASTES - HEAVY METALS

Waste Class: 252

Waste Class Desc: WASTE OILS & LUBRICANTS

Waste Class:

Waste Class Desc: ALIPHATIC SOLVENTS

Waste Class:

REACTIVE ANION WASTES Waste Class Desc:

Waste Class:

Waste Class Desc: PHOTOPROCESSING WASTES

Waste Class:

ALKALINE WASTES - OTHER METALS Waste Class Desc:

Waste Class:

PAINT/PIGMENT/COATING RESIDUES Waste Class Desc:

Waste Class:

Waste Class Desc: AROMATIC SOLVENTS

Waste Class: 312

Waste Class Desc: PATHOLOGICAL WASTES

182 1 of 2 WNW/91.7 249.1 / 14.16 TRANSPORT TRUCK SPL

780 HARDWICK ROAD BOLTON MOTOR

Order No: 20200206257

CO_ADMIN

VEHICLE (OPERATING FLUID)

CALEDON TOWN ON

Ref No: 168679 Discharger Report: Site No: Material Group: Health/Env Conseq: Incident Dt: 6/9/1999

Year: Client Type: Incident Cause: OTHER TRANSPORTATION ACCIDENT Sector Type:

Incident Event: Agency Involved: Contaminant Code: Nearest Watercourse: Contaminant Name: Site Address: Contaminant Limit 1: Site District Office: Contam Limit Freq 1: Site Postal Code: Contaminant UN No 1: Site Region:

CONFIRMED Site Municipality: 21401 Environment Impact:

Nature of Impact: Multi Media Pollution Site Lot: Receiving Medium: LAND Site Conc:

Receiving Env: Northing:

Direction/ Elev/Diff Site DB Map Key Number of

Records

ERROR

Easting:

Site Geo Ref Accu:

CALEDON F/D, W/D; REGION OF PEEL

MOE Response: Dt MOE Arvl on Scn:

Dt Document Closed:

MOE Reported Dt:

2 of 2

6/9/1999

Distance (m)

Site Map Datum: SAC Action Class: Source Type:

(m)

Incident Reason: Site Name:

182

Site County/District: Site Geo Ref Meth: Incident Summary:

CANADA BEST CARRIERS-30L MV OIL TO CURB, DITCH. CONTAINED.F/D, REGION.

Contaminant Qty:

WNW/91.7 249.1 / 14.16

Tanmach Ltd. 780 Hardwick Rd **Bolton ON L7E 5R4**

SCT

Established: 01-SEP-72 Plant Size (ft2): 7800 Employment:

--Details--Description:

Industrial Machinery, Equipment and Supplies Wholesaler-Distributors

SIC/NAICS Code: 417230

Chemical (except Agricultural) and Allied Product Wholesaler-Distributors Description:

SIC/NAICS Code: 418410

Description: Industrial Machinery, Equipment and Supplies Wholesaler-Distributors

SIC/NAICS Code: 417230

183 1 of 1 WNW/116.8 248.8 / 13.93 Potatoland Co. SPL

780 Hardwick Rd Caledon ON L7E 5R4

2 - Minor Environment

Corporation

Halton-Peel L7E 5R4

Central

Caledon

NA

NA

NA

NA

NA

Unknown / N/A

780 Hardwick Rd

Watercourse Spills

Order No: 20200206257

Unknown / N/A

Discharger Report:

Health/Env Conseq:

Agency Involved:

Site District Office:

Site Postal Code:

Site Municipality:

Site Geo Ref Accu:

Site Map Datum: SAC Action Class:

Source Type:

Site Region:

Site Lot:

Site Conc:

Northing:

Easting:

Nearest Watercourse: Site Address:

Material Group:

Client Type:

Sector Type:

3853-B3QPVP Ref No: Site No: 4545-ADAFBN

Incident Dt: 2018/08/15

Year:

Incident Cause: Process Upset/Malfunction

Incident Event: Contaminant Code:

Contaminant Name: WASHWATER (N.O.S.) Contaminant Limit 1:

Contam Limit Freq 1: Contaminant UN No 1: n/a **Environment Impact:** Nature of Impact:

Receiving Medium: Receiving Env:

Land; Surface Water MOE Response:

Dt MOE Arvl on Scn: MOE Reported Dt:

2018/08/17

Dt Document Closed: Incident Reason: Unknown / N/A

Site Name: Potatoland Co.

Site County/District: Regional Municipality of Peel

Site Geo Ref Meth:

Incident Summary: Potatoland: sanitary drain backup and 40 L potato starch slurry to grass

Contaminant Qty: 0 other - see incident description Map Key Number of Direction/ Elev/Diff Site DB Records Distance (m) (m)

225.9 / -9.05 184 1 of 1 ESE/211.1 **WWIS** KLEINBURG ON

Well ID: 7132481 Data Entry Status:

Construction Date: Data Src: Primary Water Use: Monitoring Date Received: 10/23/2009

Sec. Water Use: Selected Flag: Yes Final Well Status: Test Hole Abandonment Rec: 6607

Water Type: Contractor: Casing Material: Form Version: 5

Audit No: M05662 Owner: A088176 11339 ALBION VAUGHN RD Street Name: Tag:

Construction Method: County: VAUGHAN TOWN (VAUGHAN TWP) Elevation (m): Municipality:

Elevation Reliability: Site Info: Depth to Bedrock: Lot:

Well Depth: Concession: Overburden/Bedrock: Concession Name: Pump Rate: Easting NAD83: Static Water Level: Northing NAD83: Flowing (Y/N): Zone: Flow Rate: UTM Reliability:

Bore Hole Information

Location Source Date: Improvement Location Source: Improvement Location Method: Source Revision Comment:

Overburden and Bedrock Materials Interval

Clear/Cloudy:

Bore Hole ID: 1002759434 Elevation: 226.809936

DP2BR: Elevrc: Spatial Status: Zone: 17 Code OB: East83: 604917 Code OB Desc: North83: 4856138 UTM83 Ν Org CS: Open Hole:

Cluster Kind: UTMRC: Date Completed: 9/14/2009 UTMRC Desc: margin of error: 30 m - 100 m

Order No: 20200206257

Location Method: Remarks: wwr Elevrc Desc:

Supplier Comment:

1003245925 Formation ID: Layer: 2 Color: 6 **BROWN** General Color: 05 Mat1:

CLAY Most Common Material:

Mat2: Other Materials:

Mat3: 68 Other Materials: DRY Formation Top Depth: 0.6 Formation End Depth: 4.2 Formation End Depth UOM:

Overburden and Bedrock Materials Interval

Formation ID: 1003245926

m

Map Key Number of Direction/ Elev/Diff Site DB Records Distance (m) (m)

 Layer:
 3

 Color:
 2

 General Color:
 GREY

 Mat1:
 05

 Most Common Material:
 CLAY

Mat2:

Other Materials: Mat3: Other Materials:

Formation Top Depth: 4.2
Formation End Depth: 7.5
Formation End Depth UOM: m

Overburden and Bedrock

Materials Interval

Formation ID: 1003245924

Layer:

Color: 6

General Color: BROWN Mat1: 01
Most Common Material: FILL

Mat2:

Other Materials:

Mat3:

Other Materials:
Formation Top Depth:

Formation End Depth:

0.6
Formation End Depth UOM:

Annular Space/Abandonment

Sealing Record

Plug ID: 1003245929

 Layer:
 2

 Plug From:
 0.3

 Plug To:
 3.9

 Plug Depth UOM:
 m

Annular Space/Abandonment

Sealing Record

Plug ID: 1003245928

 Layer:
 1

 Plug From:
 0

 Plug To:
 0.3

 Plug Depth UOM:
 m

Method of Construction & Well

<u>Use</u>

Method Construction ID: Method Construction Code:

Method Construction: Boring

Other Method Construction:

Pipe Information

Pipe ID: 1003245923

Casing No: 0

Comment: Alt Name:

Map Key Number of Direction/ Elev/Diff Site DB
Records Distance (m) (m)

Construction Record - Casing

Casing ID: 1003245931

Layer: 1
Material: 5
Open Hole or Material: Pl

Open Hole or Material:PLASTICDepth From:0Depth To:4.5Casing Diameter:5.1Casing Diameter UOM:cmCasing Depth UOM:m

Construction Record - Screen

Screen ID: 1003245932

Layer: 1
Slot: .1
Screen Top Depth:

Screen End Depth:
Screen Material: 5
Screen Depth UOM: m
Screen Diameter UOM: cm
Screen Diameter: 6.4

Water Details

Water ID: 1003245930

Layer: 1

Kind Code: Kind:

Water Found Depth: 4.5
Water Found Depth UOM: m

Hole Diameter

Hole ID: 1003245927

 Diameter:
 21

 Depth From:
 0

 Depth To:
 7.5

 Hole Depth UOM:
 m

 Hole Diameter UOM:
 cm

Bore Hole Information

Bore Hole ID: 1003245914 **Elevation:** 226.021698

DP2BR: Elevrc:
Spatial Status: Zone: 17

 Code OB:
 East83:
 605031

 Code OB Desc:
 North83:
 4856053

 Open Hole:
 Org CS:
 UTM83

 Cluster Kind:
 This is a record from cluster log sheet
 UTMRC:
 3

Date Completed: 9/15/2009 UTMRC Desc: margin of error: 10 - 30 m

Remarks: Location Method: wwr Elevro Desc:

Location Source Date:

Improvement Location Source: Improvement Location Method: Source Revision Comment:

Supplier Comment:

Map Key Number of Direction/ Elev/Diff Site DB
Records Distance (m) (m)

Annular Space/Abandonment

Sealing Record

Plug ID: 1003245918

Layer: Plug From: Plug To:

Plug Depth UOM:

Method of Construction & Well

<u>Use</u>

Method Construction ID: Method Construction Code: Method Construction:

Other Method Construction: BORING

Pipe Information

Pipe ID: 1003245919

Casing No:

Comment: Alt Name:

Construction Record - Casing

Casing ID: 1003245921

Layer:

Material:

Open Hole or Material: PLASTIC

Depth From: Depth To: 6

Casing Diameter:
Casing Diameter UOM:

Casing Depth UOM: m

Construction Record - Screen

Screen ID: 1003245920

Layer:

Slot:

Screen Top Depth: 6

Screen End Depth: 9.1

Screen Material:

Screen Depth UOM: m

Screen Diameter UOM:

Screen Diameter:

Results of Well Yield Testing

Pump Test ID: 1003245922

Pump Set At: Static Level:

Final Level After Pumping:

Recommended Pump Depth:

Pumping Rate: Flowing Rate:

Recommended Pump Rate:

Levels UOM: Rate UOM:

Water State After Test Code: Water State After Test:

DB Map Key Number of Direction/ Elev/Diff Site Records Distance (m) (m)

Zone:

East83:

North83:

Org CS:

UTMRC:

UTMRC Desc:

Location Method:

17

604868 4856295

UTM83

wwr

margin of error: 10 - 30 m

Order No: 20200206257

Pumping Test Method: **Pumping Duration HR: Pumping Duration MIN:**

Flowing:

Hole Diameter

1003245916 Hole ID:

Diameter: 21

Depth From:

9.1 Depth To: Hole Depth UOM: m Hole Diameter UOM: cm

Bore Hole Information

1003245896 227.854568 Bore Hole ID: Elevation:

DP2BR: Elevrc:

Spatial Status: Code OB: Code OB Desc: Open Hole: Cluster Kind: This is a record from cluster log sheet

9/14/2009 Date Completed:

Remarks: Elevrc Desc:

Location Source Date:

Improvement Location Source: Improvement Location Method: Source Revision Comment:

Supplier Comment:

Annular Space/Abandonment

Sealing Record

Plug ID: 1003245900

Layer: Plug From: Plug To:

Plug Depth UOM:

Method of Construction & Well

Use

Method Construction ID: **Method Construction Code: Method Construction:**

Other Method Construction: **BORING**

Pipe Information

Pipe ID: 1003245901

Casing No:

Comment: Alt Name:

Construction Record - Casing

1003245903 Casing ID:

Layer:

Material: 5 Map Key Number of Direction/ Elev/Diff Site DB Records Distance (m) (m)

Open Hole or Material:

Depth From:

Depth To: 1.5

Casing Diameter:
Casing Diameter UOM:
Casing Depth UOM:

m

PLASTIC

Construction Record - Screen

Screen ID: 1003245902

Layer: Slot:

Screen Top Depth: 1.5 Screen End Depth: 4.5

Screen Material: Screen Depth UOM:

Screen Diameter UOM: Screen Diameter:

Results of Well Yield Testing

Pump Test ID: 1003245904

Pump Set At: Static Level:

Final Level After Pumping: Recommended Pump Depth:

Pumping Rate: Flowing Rate:

Recommended Pump Rate:

Levels UOM: Rate UOM:

Water State After Test Code: Water State After Test: Pumping Test Method: Pumping Duration HR: Pumping Duration MIN:

Flowing:

Hole Diameter

Hole ID: 1003245898

Diameter: 21

Depth From:

Depth To: 4.5
Hole Depth UOM: m
Hole Diameter UOM: cm

Bore Hole Information

 Bore Hole ID:
 1003245905
 Elevation:

 DP2BR:
 Elevrc:

 Spatial Status:
 Zone:
 17

 Code OB:
 East83:
 60498

 Code OB Desc:
 North83:
 4855992

 Open Hole:
 Org CS:
 UTM83

Cluster Kind: This is a record from cluster log sheet UTMRC:

Date Completed: 9/15/2009 UTMRC Desc: unknown UTM

Location Method:

wwr

Order No: 20200206257

Remarks: Elevrc Desc:

Location Source Date:

Improvement Location Source: Improvement Location Method:

Map Key Number of Direction/ Elev/Diff Site DB Records Distance (m) (m)

Source Revision Comment:

Supplier Comment:

Annular Space/Abandonment

Sealing Record

Plug ID: 1003245909

Layer: Plug From: Plug To:

Plug Depth UOM:

Method of Construction & Well

<u>Use</u>

Method Construction ID: Method Construction Code: Method Construction:

Other Method Construction: BORING

Pipe Information

Pipe ID: 1003245910

Casing No: Comment:

Construction Record - Casing

Casing ID: 1003245912

Layer:

Alt Name:

Material:

Open Hole or Material: PLASTIC

Depth From:
Depth To: 4.5

Casing Diameter:
Casing Diameter UOM:

Casing Depth UOM: m

Construction Record - Screen

Screen ID: 1003245911

Layer: Slot:

Screen Fnd Depth: 4.5

Screen End Depth: 7.5 Screen Material: Screen Depth UOM: m

Screen Diameter UOM: Screen Diameter:

Results of Well Yield Testing

Pump Test ID: 1003245913

Pump Set At: Static Level:

Final Level After Pumping: Recommended Pump Depth:

Pumping Rate: Flowing Rate:

Recommended Pump Rate:

DB Number of Direction/ Elev/Diff Site Map Key Records Distance (m) (m)

Levels UOM:

Rate UOM: Water State After Test Code: Water State After Test: Pumping Test Method: **Pumping Duration HR: Pumping Duration MIN:**

Flowing:

Hole Diameter

1003245907 Hole ID:

Diameter: 21

Depth From:

7.5 Depth To: Hole Depth UOM: m Hole Diameter UOM: cm

2 of 10

185 1 of 10 WNW/201.4 247.9 / 13.00 John Bianchi grading Ltd.

69 healey rd **Bolton ON L7E 5A6**

Phone No Admin:

GEN

GEN

Order No: 20200206257

ON7182407 Generator No: PO Box No:

Status: Country: 04 Choice of Contact: Approval Years: Contam. Facility: Co Admin:

MHSW Facility: 532410 SIC Code:

SIC Description: Construction Transportation Mining and Forestry Machinery and Equipment Rental and Leasing

247.9 / 13.00

69 Healey Road

Bolton ON L7E 5A6

Pentad Construction Limited

ON6136699 Generator No: PO Box No: Country: Status:

WNW/201.4

Approval Years: 2009 Choice of Contact: Contam. Facility: Co Admin: MHSW Facility: Phone No Admin:

237210 SIC Code:

SIC Description: Land Subdivision

Detail(s)

185

Waste Class: 252

Waste Class Desc: WASTE OILS & LUBRICANTS

185 3 of 10 WNW/201.4 247.9 / 13.00 **Pentad Construction Limited GEN** 69 Healey Road

Bolton ON L7E 5A6

Phone No Admin:

Country:

Generator No: ON6136699 PO Box No:

Approval Years: 2010 Choice of Contact: Contam. Facility: Co Admin:

MHSW Facility: 237210 SIC Code:

SIC Description: Land Subdivision

Detail(s)

Status:

Map Key	Numbe Record		Direction/ Distance (m)	Elev/Diff (m)	Site	DB
Waste Class: Waste Class Desc:			252 WASTE OILS & LUBRICANTS			
185	4 of 10		WNW/201.4	247.9 / 13.00	Pentad Construction Limited 69 Healey Road Bolton ON L7E 5A6	GEN
Generator N	lo:	ON6136	ON6136699		PO Box No:	
Status: Approval Ye Contam. Fac		2011			Country: Choice of Contact: Co Admin:	
MHSW Facil SIC Code: SIC Descrip	•	237210	Land Subdivision		Phone No Admin:	
<u>Detail(s)</u>						
Waste Class Waste Class			252 WASTE OILS & LU	BRICANTS		
185	5 of 10		WNW/201.4	247.9 / 13.00	Pentad Construction Limited 69 Healey Road Bolton ON L7E 5A6	GEN
Generator N	lo:	ON6136699			PO Box No:	
Status: Approval Years:		2012			Country: Choice of Contact:	
Contam. Facil					Co Admin: Phone No Admin:	
SIC Code: SIC Descrip	tion:	237210	Land Subdivision			
<u>Detail(s)</u>						
Waste Class Waste Class			252 WASTE OILS & LU	BRICANTS		
185	6 of 10		WNW/201.4	247.9 / 13.00	Pentad Construction Limited 69 Healey Road Bolton ON	GEN
Generator N	lo:	ON6136699			PO Box No:	
Status: Approval Ye		2013			Country: Choice of Contact:	
Contam. Fac MHSW Facil					Co Admin: Phone No Admin:	
SIC Code: SIC Description:		237210 LAND SUBDIVISION				
<u>Detail(s)</u>						
Waste Class: Waste Class Desc:		252 WASTE OILS & LUBRICANTS		BRICANTS		
<u>185</u>	7 of 10		WNW/201.4	247.9 / 13.00	Pentad Construction Limited 69 Healey Road Bolton ON L7E 5A6	GEN
Generator N Status:	lo:	ON6136	699		PO Box No: Country: Canada	

Number of Direction/ Elev/Diff Site DB Map Key Records Distance (m) (m) 2015 CO_ADMIN Approval Years: Choice of Contact: Contam. Facility: No Co Admin: Kamaljit Bhui 905-951-1952 Ext. MHSW Facility: No Phone No Admin: 237210 SIC Code: SIC Description: LAND SUBDIVISION Detail(s) Waste Class: 252 Waste Class Desc: WASTE OILS & LUBRICANTS 8 of 10 **Pentad Construction Limited** 185 WNW/201.4 247.9 / 13.00 **GEN** 69 Healey Road **Bolton ON L7E 5A6** Generator No: ON6136699 PO Box No: Status: Country: Canada 2014 Choice of Contact: CO_OFFICIAL Approval Years: Co Admin: Contam. Facility: No MHSW Facility: No Phone No Admin: 237210 SIC Code: SIC Description: LAND SUBDIVISION Detail(s) 252 Waste Class: Waste Class Desc: WASTE OILS & LUBRICANTS **Pentad Construction Limited** WNW/201.4 185 9 of 10 247.9 / 13.00 **GEN** 69 Healey Road **Bolton ON L7E 5A6** ON6136699 Generator No: PO Box No: Registered Country: Canada Status: As of Dec 2018 Choice of Contact: Approval Years: Contam. Facility: Co Admin: MHSW Facility: Phone No Admin: SIC Code: SIC Description: Detail(s) Waste Class: 252 I Waste Class Desc: Waste crankcase oils and lubricants WNW/201.4 247.9 / 13.00 185 10 of 10 **Pentad Construction Limited** GEN 69 Healey Road **Bolton ON L7E 5A6** ON6136699 PO Box No: Generator No: Status: Country: Canada 2016 CO ADMIN Approval Years: Choice of Contact: Kamaljit Bhui Co Admin:

Phone No Admin:

905-951-1952 Ext.

Order No: 20200206257

Contam. Facility: No MHSW Facility: No SIC Code: 237210

SIC Description: LAND SUBDIVISION

Detail(s)

252 Waste Class:

Мар Кеу	Number Records		Direction/ Distance (m)	Elev/Diff (m)	Site	DB
Waste Class Desc:		WASTE OILS & L	UBRICANTS			
186	1 of 4		WNW/246.7	247.9 / 13.01	Syntec Process Equipment Ltd. 68 Healey Rd Unit 1 Bolton ON L7E 5A4	SCT
Established: Plant Size (fi Employment	t²):		01-SEP-93 6000			
Details Description: SIC/NAICS C			Industrial Machine 417230	ry, Equipment and	Supplies Wholesaler-Distributors	
Description: SIC/NAICS C			Wholesale Trade A	Agents and Brokers		
Description: SIC/NAICS C			Wholesale Trade / 419120	Agents and Brokers		
<u>186</u>	2 of 4		WNW/246.7	247.9 / 13.01	LEMM ENTERPRISES LTD. 68 Healey St Unit 8 Bolton ON L7E 5A4	SCT
Established: Plant Size (fi Employment	t²):		0000 0 0			
Details Description: SIC/NAICS C			Curtain and Linen 314120	Mills		
186	3 of 4		WNW/246.7	247.9 / 13.01	JASNIL MFG. LIMITED 22-535 68 HEALEY ROAD #6 & 7 BOLTON ON L7E 5A4	GEN
Generator No: ON1645		5700		PO Box No:		
Status: Approval Ye Contam. Fac	ility:	92,93,94	4,95,96,97,98		Country: Choice of Contact: Co Admin:	
MHSW Facill SIC Code: SIC Descript	-	3199	OTHER MACHINE	ERY	Phone No Admin:	
Detail(s)						
Waste Class Waste Class			213 PETROLEUM DIS	TILLATES		
186	4 of 4		WNW/246.7	247.9 / 13.01	JASNIL MFG. LIMITED 68 HEALEY ROAD UNIT 6,7 BOLTON ON L7E 5A4	GEN
Generator N Status: Approval Ye Contam. Fac MHSW Facil	ars: :ility:	ON1645			PO Box No: Country: Choice of Contact: Co Admin: Phone No Admin:	

Number of Direction/ Elev/Diff Site DB Map Key Records Distance (m) (m)

3199 SIC Code:

SIC Description: OTHER MACHINERY

Detail(s)

Waste Class: 213

Waste Class Desc: PETROLEUM DISTILLATES

187 1 of 1 ESE/58.9 225.9 / -9.05 12050 Albion Vaughan Road **EHS**

Kleinberg ON

Order No: 20141204036

Status:

Custom Report Report Type: 09-DEC-14 Report Date: Date Received: 04-DEC-14

Previous Site Name: Lot/Building Size: Additional Info Ordered: Municipality: Client Prov/State: ON

Nearest Intersection:

Search Radius (km): .25 X: -79.695736 Y: 43.849716

188 1 of 1 ESE/142.3 225.9 / -9.05

BOLTON ON

Well ID: 7212298 Construction Date:

Primary Water Use: Monitoring

Sec. Water Use:

Final Well Status: **Observation Wells**

Water Type: Casing Material:

Z182788 Audit No:

A158439 Tag:

Construction Method: Elevation (m): Elevation Reliability: Depth to Bedrock: Well Depth:

Overburden/Bedrock:

Pump Rate: Static Water Level: Flowing (Y/N):

Flow Rate: Clear/Cloudy: Data Entry Status:

Data Src:

12/2/2013 Date Received: Selected Flag: Yes

Abandonment Rec:

7472 Contractor: Form Version:

Owner:

Street Name: ALBION VAUGHAN RD.

County:

VAUGHAN TOWN (VAUGHAN TWP) Municipality: Site Info:

WWIS

Order No: 20200206257

Lot: Concession: Concession Name: Easting NAD83: Northing NAD83:

Zone:

UTM Reliability:

Bore Hole Information

Bore Hole ID: 1004659864 Elevation:

DP2BR:

Spatial Status: Code OB: Code OB Desc: Open Hole: Cluster Kind:

Date Completed: 6/12/2013

Remarks: Elevrc Desc:

Location Source Date:

Improvement Location Source: Improvement Location Method: Source Revision Comment:

Supplier Comment:

226.339599

Elevrc:

Zone: 17 East83: 604898 North83: 4856060 Org CS: UTM83

UTMRC:

UTMRC Desc: margin of error: 30 m - 100 m

Location Method:

DB Map Key Number of Direction/ Elev/Diff Site Records Distance (m) (m)

Overburden and Bedrock

Materials Interval

1004997009 Formation ID:

Layer: Color: 6

General Color:

BROWN 01 Mat1: Most Common Material: FILL

Mat2:

Other Materials:

79 Mat3: **PACKED** Other Materials: Formation Top Depth: 0 Formation End Depth: 1.5 Formation End Depth UOM: m

Overburden and Bedrock

Materials Interval

1004997010 Formation ID:

Layer: Color: 6

BROWN General Color: Mat1: 06 Most Common Material: SILT Mat2: 05 CLAY Other Materials: Mat3: 11 Other Materials: **GRAVEL**

Formation Top Depth: 1.5 Formation End Depth: 6 Formation End Depth UOM: m

Annular Space/Abandonment

Sealing Record

Plug ID: 1004997017

Layer: Plug From: 0 Plug To: 3 Plug Depth UOM: m

Annular Space/Abandonment

Sealing Record

1004997018 Plug ID:

Layer: Plug From: 3 6 Plug To: Plug Depth UOM:

Method of Construction & Well

<u>Use</u>

Method Construction ID: Method Construction Code: 6 Method Construction: Boring

Other Method Construction:

Pipe Information

Мар Кеу	Number of Records	Direction/ Distance (m)	Elev/Diff (m)	Site	DB
Pipe ID: Casing No: Comment: Alt Name:		1004997008 0			
Construction	Record - Casing				
Casing ID: Layer: Material: Open Hole o Depth From: Depth To: Casing Diam Casing Dept	eter: eter UOM:	1004997013 1 5 PLASTIC 0 3 5.2 cm			
Construction	Record - Screen				
Screen ID: Layer: Slot: Screen Top I Screen Mate Screen Dept Screen Diam Screen Diam	Depth: rial: h UOM: eter UOM:	1004997014 1 10 3 6 5 m cm 6.4			
Hole Diamete	<u>er</u>				
Hole ID: Diameter: Depth From: Depth To: Hole Depth U		1004997011 15 0 6 m cm			
<u>189</u>	1 of 9	WNW/155.6	249.9 / 14.95	LEWIS NOVELTIES & WOODWORKERS 760 HARDWICK RD BOLTON ON L7E 5R4	SCT
Established: Plant Size (fi Employment	²) <i>:</i>	1967 6000 2			
Details Description: SIC/NAICS C	ode:	WOOD HOUSEHO	LD FURNITURE, E	EXCEPT UPHOLSTERED	
189	2 of 9	WNW/155.6	249.9 / 14.95	Viper Precision Inc.	SCT

Established: Plant Size (ft²): Employment: 01-JUL-91 5000

760 Hardwick Rd

Bolton ON L7E 5R4

SCT

Мар Кеу	Numbe Record		Direction/ Distance (m)	Elev/Diff (m)	Site		DB
Details Description: SIC/NAICS Co	ode:		Machine Shops 332710				
Description: SIC/NAICS Co	ode:		Machine Shops 332710				
189	3 of 9		WNW/155.6	249.9 / 14.95	Viper Precision Inc. 760 Hardwick Road Bolton ON		GEN
Generator No Status: Approval Yea Contam. Faci MHSW Facilit SIC Code: SIC Descripti	nrs: ility: ty:	ON2816 2012 332710	280 Machine Shops		PO Box No: Country: Choice of Contact: Co Admin: Phone No Admin:		
189	4 of 9		WNW/155.6	249.9 / 14.95	Viper Precision Inc. 760 Hardwick Road Bolton ON		GEN
Generator No Status: Approval Yea Contam. Faci MHSW Facilit SIC Code: SIC Descripti	nrs: ility: ty:	ON2816 2013 332710	280 MACHINE SHOPS		PO Box No: Country: Choice of Contact: Co Admin: Phone No Admin:		
Detail(s) Waste Class: Waste Class			251 OIL SKIMMINGS &	SLUDGES			
189	5 of 9		WNW/155.6	249.9 / 14.95	Viper Precision Inc. 760 Hardwick Road Bolton ON L7E 5R4		GEN
Generator No Status: Approval Yea Contam. Faci MHSW Facilit SIC Code: SIC Descripti	nrs: ility: ty:	ON2816 2015 No No 332710	280 MACHINE SHOPS		PO Box No: Country: Choice of Contact: Co Admin: Phone No Admin:	Canada CO_OFFICIAL	
<u>Detail(s)</u> Waste Class:			251				
Waste Class	Desc: 6 of 9		OIL SKIMMINGS & WNW/155.6	249.9 / 14.95	Viner Precision Inc.		
<u>189</u>	0 UI 9		VVIVVV/ 133.0	249.9 / 14.9 5	Viper Precision Inc. 760 Hardwick Road Bolton ON L7E 5R4		GEN
Generator No Status: Approval Yea		ON2816	280		PO Box No: Country: Choice of Contact:	Canada CO_OFFICIAL	

Number of Direction/ Elev/Diff Site DB Map Key Records Distance (m) (m) Contam. Facility: No Co Admin: MHSW Facility: No Phone No Admin: 332710 SIC Code: SIC Description: MACHINE SHOPS Detail(s) 251 Waste Class: Waste Class Desc: **OIL SKIMMINGS & SLUDGES** 189 7 of 9 WNW/155.6 249.9 / 14.95 Viper Precision Inc. GEN 760 Hardwick Road **Bolton ON L7E 5R4** Generator No: ON2816280 PO Box No: Status: Registered Country: Canada Approval Years: As of Dec 2018 Choice of Contact: Co Admin: Contam. Facility: MHSW Facility: Phone No Admin: SIC Code: SIC Description: Detail(s) Waste Class: 251 L Waste Class Desc: Waste oils/sludges (petroleum based) 189 8 of 9 WNW/155.6 249.9 / 14.95 Viper Precision Inc. **GEN** 760 Hardwick Road **Bolton ON L7E 5R4** ON2816280 Generator No: PO Box No: Country: Status: Canada Approval Years: 2016 Choice of Contact: CO OFFICIAL Contam. Facility: No Co Admin: MHSW Facility: No Phone No Admin: SIC Code: 332710 MACHINE SHOPS SIC Description: Detail(s) Waste Class: **OIL SKIMMINGS & SLUDGES** Waste Class Desc: WNW/155.6 249.9 / 14.95 Viper Precision Inc. 189 9 of 9 **GEN** 760 Hardwick Road **Bolton ON L7E 5R4** ON2816280 Generator No: PO Box No: Registered Canada Status: Country: Approval Years: As of Oct 2019 Choice of Contact: Contam. Facility: Co Admin: MHSW Facility: Phone No Admin: SIC Code:

Order No: 20200206257

Detail(s)

SIC Description:

Waste Class: 251 L

Waste Class Desc: Waste oils/sludges (petroleum based)

Number of Direction/ Elev/Diff Site DB Map Key Records Distance (m) (m)

SE/14.0 225.9 / -9.05 Hwy 50 and Mayfield Rd, north west corner 190 1 of 1 SPL Caledon ON

2504-AR6LQV Ref No: Discharger Report: Site No: NA Material Group:

Incident Dt: 9/13/2017 Health/Env Conseq: 2 - Minor Environment Year: Client Type:

Incident Cause: Sector Type: Miscellaneous Industrial Incident Event: Collision/Accident Agency Involved:

Contaminant Code: Nearest Watercourse:

DIESEL FUEL Contaminant Name: Site Address: Hwy 50 and Mayfield Rd, north west corner Site District Office: Halton-Peel Contaminant Limit 1:

Contam Limit Freg 1: Site Postal Code: 1202 Central Contaminant UN No 1: Site Region: **Environment Impact:** Site Municipality: Caledon

Nature of Impact: Site Lot: Receiving Medium: Site Conc: Receiving Env: 4855903 Land Northing: 604789

MOE Response: No Easting: Dt MOE Arvl on Scn: Site Geo Ref Accu:

MOE Reported Dt: 9/13/2017 Site Map Datum: **Dt Document Closed:** SAC Action Class:

Highway Spills (usually highway accidents) Incident Reason: Unknown / N/A Truck - Transport/Hauling

Source Type: TT<UNOFFICIAL> Site Name:

Site County/District: Regional Municipality of Peel

Site Geo Ref Meth:

S&M Trucking: TT flipped, dsl to rd, ctnd 10L Incident Summary:

Contaminant Qty: 10 L

WNW/222.9 248.8 / 13.87 191 1 of 5 Green Valley Woodworking Ltd.

73 Healey Rd **Bolton ON L7E 5A8**

01-JAN-89 Established: Plant Size (ft2): 14000 Employment:

--Details--Description: Other Millwork SIC/NAICS Code: 321919

Description: Institutional Furniture Manufacturing

SIC/NAICS Code: 337127

Description: Other Millwork 321919 SIC/NAICS Code:

Description: Showcase, Partition, Shelving and Locker Manufacturing

SIC/NAICS Code: 337215

Description: Wood Kitchen Cabinet and Counter Top Manufacturing

SIC/NAICS Code: 337110

WNW/222.9 248.8 / 13.87 Green Valley Woodworking Ltd 191 2 of 5 GEN

73 Healy Road **Bolton ON L7E 5A8** SCT

Order No: 20200206257

Generator No: ON5426259 PO Box No: Status: Country:

Approval Years: 05 Choice of Contact: Map Key Number of Direction/ Elev/Diff Site DB
Records Distance (m) (m)

Contam. Facility: MHSW Facility:

Co Admin: Phone No Admin:

SIC Code: 321919

SIC Description: Other Millwork

Detail(s)

Waste Class: 213

Waste Class Desc: PETROLEUM DISTILLATES

191 3 of 5 WNW/222.9 248.8 / 13.87 Green Valley Woodworking Ltd.

73 Healey Road Caledon Ontario L7E 5A8

EBR

CA

ECA

Order No: 20200206257

Caledon ON

EBR Registry No:IA04E0251Decision Posted:Ministry Ref No:1744-5WAMA9Exception Posted:

Notice Type:Instrument DecisionSection:Notice Stage:803004561Act 1:Notice Date:September 16, 2004Act 2:

Proposal Date: February 19, 2004 Site Location Map:

Year: 2004

Instrument Type: (EPA s. 9) - Approval for discharge into the natural environment other than water (i.e. Air)

Off Instrument Name:

Posted By:

Company Name: Green Valley Woodworking Ltd.

Site Address: Location Other: Proponent Name:

Proponent Address: 73 Healey Road, Caledon Ontario, L7E 5A8

WNW/222.9

Comment Period:

URL:

191

Site Location Details:

73 Healey Road Caledon Ontario L7E 5A8 Caledon

4 of 5

5 of 5

248.8 / 13.87

73 Healey Road Caledon ON

Green Valley Woodworking Ltd.

 Certificate #:
 9708-64DQ83

 Application Year:
 2004

 Issue Date:
 9/9/2004

 Approval Type:
 Air

 Status:
 Approved

Application Type: Client Name: Client Address: Client City: Client Postal Code: Project Description: Contaminants: Emission Control:

WNW/222.9 248.8 / 13.87 Green Valley Woodworking Ltd.

73 Healey Road Caledon ON L7E 5A8

Approval No: 9708-64DQ83 MOE District: Halton-Peel

191

Map Key Number of Direction/ Elev/Diff Site DB
Records Distance (m) (m)

City:

Geometry Y:

7

Order No: 20200206257

Approval Date: 2004-09-09

 Status:
 Approved
 Longitude:
 -79.71958

 Record Type:
 ECA
 Latitude:
 43.863823

 Link Source:
 IDS
 Geometry X:

SWP Area Name: Toronto
Approval Type: ECA-AIR
Project Type: AIR

Address: 73 Healey Road

Full Address:

Full PDF Link: https://www.accessenvironment.ene.gov.on.ca/instruments/1744-5WAMA9-14.pdf

192 1 of 1 SE/27.7 225.9 / -9.05
BOLTON ON

Well ID: 7212293 Data Entry Status:

Construction Date: Data Src:

Primary Water Use:MonitoringDate Received:12/2/2013Sec. Water Use:Selected Flag:Yes

Final Well Status:Observation WellsAbandonment Rec:Water Type:Contractor:7472

Casing Material: Form Version:
Audit No: Z182793 Owner:

 Audit No:
 Z182793
 Owner:

 Tag:
 A158444
 Street Name:
 ALBION VAUGHAN ROAD & HWY 50

 Construction Method:
 County:
 PEEL

 Elevation (m):
 Municipality:
 CALEDON TOWN (ALBION)

Elevation Reliability:

Depth to Bedrock:

Well Depth:

Overburden/Bedrock:

Site Info:

Lot:

Concession:

Concession Name:

 Overburden/Bedrock:
 Concession Nam

 Pump Rate:
 Easting NAD83:

 Static Water Level:
 Northing NAD83:

Flowing (Y/N):
Flow Rate:
Clear/Cloudy:

Zone:
UTM Reliability:

Bore Hole Information

Bore Hole ID: 1004659849 **Elevation:** 226.153579

DP2BR: Elevrc: Spatial Status: Zone: 17 Code OB: East83: 604788 Code OB Desc: 4855880 North83: Open Hole: Org CS: UTM83 Cluster Kind: **UTMRC**:

Date Completed: 6/12/2013 UTMRC Desc: margin of error : 30 m - 100 m

Remarks: Location Method: W

Improvement Location Source: Improvement Location Method: Source Revision Comment:

Supplier Comment:

Location Source Date:

Overburden and Bedrock Materials Interval

Formation ID: 1004996685

Layer: 2 **Color:** 6

General Color: BROWN
Mat1: 06
Most Common Material: SILT

Map Key Number of Direction/ Elev/Diff Site DB Records Distance (m) (m)

 Mat2:
 11

 Other Materials:
 GRAVEL

 Mat3:
 05

Other Materials: CLAY
Formation Top Depth: 1.5
Formation End Depth: 7.6
Formation End Depth UOM: m

Overburden and Bedrock Materials Interval

Formation ID: 1004996684

 Layer:
 1

 Color:
 6

 General Color:
 BROWN

 Mat1:
 01

 Most Common Material:
 FILL

Mat2:

Other Materials:

Mat3:79Other Materials:PACKEDFormation Top Depth:0Formation End Depth:1.5Formation End Depth UOM:m

Annular Space/Abandonment

Sealing Record

Plug ID: 1004996692

 Layer:
 1

 Plug From:
 0

 Plug To:
 4.6

 Plug Depth UOM:
 m

Annular Space/Abandonment

Sealing Record

Plug ID: 1004996693

 Layer:
 2

 Plug From:
 4.6

 Plug To:
 7.6

 Plug Depth UOM:
 m

Method of Construction & Well

<u>Use</u>

Method Construction ID:
Method Construction Code:
Method Construction:

6
Boring

Other Method Construction:

Pipe Information

Pipe ID: 1004996683

Casing No:

Comment: Alt Name:

Construction Record - Casing

Casing ID: 1004996688

Мар Кеу	Number Records		Elev/Diff (m)	Site		DB
Layer: Material: Open Hole of Depth From: Depth To: Casing Diam Casing Depth	neter: neter UOM:	1 5 PLASTIC 0 4.6 5.2 cm m				
Construction	1 Record - S	creen				
Screen ID: Layer: Slot: Screen Top I Screen Mate Screen Depti Screen Diam Screen Diam	Depth: rial: h UOM: neter UOM: neter:	1004996689 1 10 4.6 7.6 5 m cm 6.4				
Hole ID: Diameter: Depth From: Depth To: Hole Depth U	ЈОМ:	1004996686 21 0 7.6 m cm				
<u>193</u>	1 of 1	ESE/119.0	225.9 / -9.05	lot 2 con 7 BOLTON ON		wwis
Well ID: Construction Primary Wate Sec. Water U Final Well St. Water Type: Casing Mate Audit No: Tag: Construction Elevation (m, Elevation Re Depth to Bed Well Depth: Overburden/ Pump Rate: Static Water Flowing (Y/N, Flow Rate: Clear/Cloudy	er Use: Use: Use: Use: Use: Use: Use: Use:	7288339 0 Z200941 A176376		Data Entry Status: Data Src: Date Received: Selected Flag: Abandonment Rec: Contractor: Form Version: Owner: Street Name: County: Municipality: Site Info: Lot: Concession: Concession Name: Easting NAD83: Northing NAD83: Zone: UTM Reliability:	6/15/2017 Yes 7219 7 ALBION VAUGHAN LINE PEEL CALEDON TOWN (ALBION) 002 07 CON	
Bore Hole In	<u>formation</u>					
Bore Hole ID DP2BR: Spatial Statu Code OB: Code OB Des Open Hole:	ıs:	1006545946		Elevation: Elevrc: Zone: East83: North83: Org CS:	226.079559 17 604909 4856010 UTM83	

Site DB Map Key Number of Direction/ Elev/Diff Records Distance (m) (m)

UTMRC:

UTMRC Desc:

Location Method:

margin of error: 30 m - 100 m

Order No: 20200206257

wwr

Cluster Kind:

Date Completed: 12/9/2014

Remarks: Elevrc Desc:

Location Source Date:

Improvement Location Source: Improvement Location Method: Source Revision Comment:

Supplier Comment:

Annular Space/Abandonment

Sealing Record

Plug ID: 1006770827

Layer: Plug From: 0 18 Plug To: Plug Depth UOM: ft

Annular Space/Abandonment

Sealing Record

Plug ID: 1006770828

Layer:

Plug From: Plug To:

Plug Depth UOM: ft

Pipe Information

Pipe ID: 1006770819

Casing No:

Comment: Alt Name:

Construction Record - Casing

Casing ID: 1006770824

Layer: Material: 5 **PLASTIC**

Open Hole or Material:

Depth From:

Depth To: 18 Casing Diameter: 2 Casing Diameter UOM: inch Casing Depth UOM: ft

Construction Record - Screen

Screen ID: 1006770825

Layer: Slot:

Screen Top Depth: Screen End Depth: Screen Material: Screen Depth UOM:

ft Screen Diameter UOM: inch

Screen Diameter:

Results of Well Yield Testing

Number of Direction/ Elev/Diff Site DB Map Key Records Distance (m) (m) 1006770820 Pump Test ID: Pump Set At: Static Level: 11 Final Level After Pumping: Recommended Pump Depth: Pumping Rate: Flowing Rate: Recommended Pump Rate: Levels UOM: ft Rate UOM: **GPM** Water State After Test Code: 0 Water State After Test: 0 Pumping Test Method: **Pumping Duration HR: Pumping Duration MIN:** Flowing: Ν **Hole Diameter** Hole ID: 1006770822 Diameter: Depth From: Depth To: Hole Depth UOM: ft Hole Diameter UOM: inch 1 of 1 WNW/181.0 249.9 / 14.95 194 750 Hardwick Rd **EHS** Caledon ON L7E5R4 Order No: 20141111010 Nearest Intersection: Municipality: Caledon Status: C Standard Report Client Prov/State: ON Report Type: 17-NOV-14 .25 Report Date: Search Radius (km): 11-NOV-14 -79.718976 Date Received: X: Previous Site Name: Y: 43.864662 Lot/Building Size: Fire Insur. Maps and/or Site Plans; City Directory Additional Info Ordered: WNW/181.0 750 HARDWICK RD 195 1 of 1 249.9 / 14.95 **HINC BOLTON ON L7E 5R4** FS INC 0706-03299 External File Num: Fuel Occurrence Type: Pipeline Strike 6/18/2007 Date of Occurrence:

Fuel Type Involved: Natural Gas

Completed - Causal Analysis(End) Status Desc: Incident/Near-Miss Occurrence (FS) Job Type Desc: Construction Site (pipeline strike) Oper. Type Involved:

Service Interruptions: Yes Property Damage: No

Fuel Life Cycle Stage: Transmission, Distribution and Transportation

Root Cause: Equipment/Material/Component:No Procedures:No Root Cause: Maintenance:No Design:No Training:No

Order No: 20200206257

Management:Yes Human Factors:Yes

Reported Details:

Gaseous Fuel Fuel Category: Occurrence Type: Incident

Industry Stakeholder (Licensee/Registration/Certificate Holder, Facility Owner, etc.) Affiliation:

County Name:

Approx. Quant. Rel: Nearby body of water: Enter Drainage Syst.: Approx. Quant. Unit:

Map Key Number of Direction/ Elev/Diff Site DB
Records Distance (m) (m)

Environmental Impact:

196 1 of 4 WNW/187.2 249.9 / 14.95 G. Cooper Equipment Rentals

750 Hardwick Road

GEN

GEN

Order No: 20200206257

Bolton ON L7E 5R4

Generator No: ON5440182 PO Box No:

Status:Country:CanadaApproval Years:2015Choice of Contact:CO_OFFICIALContam. Facility:NoCo Admin:Henry MichaelMHSW Facility:NoPhone No Admin:905-857-1508 Ext.

SIC Code: 417210

SIC Description: CONSTRUCTION AND FORESTRY MACHINERY, EQUIPMENT AND SUPPLIES WHOLESALER-

DISTRIBUTORS

Detail(s)

Waste Class: 213

Waste Class Desc: PETROLEUM DISTILLATES

Waste Class: 252

Waste Class Desc: WASTE OILS & LUBRICANTS

Waste Class: 212

Waste Class Desc: ALIPHATIC SOLVENTS

Waste Class: 251

Waste Class Desc: OIL SKIMMINGS & SLUDGES

196 2 of 4 WNW/187.2 249.9 / 14.95 G. Cooper Equipment Rentals GEN

750 Hardwick Road Bolton ON L7E 5R4

Generator No: ON5440182 PO Box No:

Status:Country:CanadaApproval Years:2016Choice of Contact:CO_OFFICIALContam. Facility:NoCo Admin:Henry MichaelMHSW Facility:NoPhone No Admin:905-857-1508 Ext.

SIC Code: 417210

SIC Description: CONSTRUCTION AND FORESTRY MACHINERY, EQUIPMENT AND SUPPLIES WHOLESALER-

DISTRIBUTORS

Detail(s)

Waste Class: 213

Waste Class Desc: PETROLEUM DISTILLATES

Waste Class: 252

Waste Class Desc: WASTE OILS & LUBRICANTS

Waste Class: 212

Waste Class Desc: ALIPHATIC SOLVENTS

Waste Class: 251

Waste Class Desc: OIL SKIMMINGS & SLUDGES

196 3 of 4 WNW/187.2 249.9 / 14.95 Cooper Equipment Rentals Limited Head Office

750 Hardwick Road

Bolton ON L7E 5R4

Generator No: ON5440182 PO Box No:

Map Key Number of Direction/ Elev/Diff Site DB
Records Distance (m) (m)

Status: Registered Country: Canada

Approval Years: As of Dec 2018 Choice
Contam. Facility: Co Admits Approval
MHSW Facility: Phone
SIC Code:

Choice of Contact: Co Admin: Phone No Admin:

Detail(s)

SIC Description:

Waste Class: 212 L

Waste Class Desc: Aliphatic solvents and residues

Waste Class: 213 l

Waste Class Desc: Petroleum distillates

Waste Class: 251 L

Waste Class Desc: Waste oils/sludges (petroleum based)

Waste Class: 252 L

Waste Class Desc: Waste crankcase oils and lubricants

196 4 of 4 WNW/187.2 249.9 / 14.95 Cooper Equipment Rentals Limited Head Office 750 Hardwick Road GEN

Bolton ON L7E 5R4

Generator No: ON5440182 PO Box No:

Status:RegisteredCountry:CanadaApproval Years:As of Oct 2019Choice of Contact:

Contam. Facility: MHSW Facility: SIC Code: SIC Description: Co Admin: Phone No Admin:

Detail(s)

Waste Class: 212 L

Waste Class Desc: Aliphatic solvents and residues

Waste Class: 251 L

Waste Class Desc: Waste oils/sludges (petroleum based)

Waste Class: 252 L

Waste Class Desc: Waste crankcase oils and lubricants

Waste Class: 213 I

Waste Class Desc: Petroleum distillates

197 1 of 1 WNW/243.2 248.9 / 13.95 75 Healey Road Bolton ON EHS

Order No: 20140602007

Status: C

Report Type:Standard ReportReport Date:03-JUN-14Date Received:02-JUN-14

Previous Site Name: Lot/Building Size: Additional Info Ordered: Municipality:
Client Prov/State:
Search Radius (km): .25

Nearest Intersection:

X: -79.719908 **Y:** 43.863928

Order No: 20200206257

198 1 of 2 SE/246.0 228.9 / -6.02 Sardo Foods Inc.
99 Pillsworth Rd

Elev/Diff Site DB Map Key Number of Direction/ Records Distance (m) (m)

Bolton ON L7E 4E4

Established: 01-JUL-74 Plant Size (ft2):

Employment:

160000

--Details--

Description: All Other Food Manufacturing

SIC/NAICS Code: 311990

Description: Other Specialty-Line Food Wholesaler-Distributors

SIC/NAICS Code: 413190

Description: All Other Food Manufacturing

SIC/NAICS Code: 311990

99 Pillsworth Road 2 of 2 SE/246.0 228.9 / -6.02 198 SPL Caledon ON

Ref No: 4571-A4TKUC Discharger Report: Site No: NA Material Group: Incident Dt: 12/2/2015 Health/Env Conseq:

Client Type: Year:

Unknown / N/A Incident Cause: Sector Type:

Incident Event: Agency Involved: Contaminant Code: Nearest Watercourse:

Contaminant Name: WASTEWATER N.O.S. Site Address: 99 Pillsworth Road

Site District Office: Contaminant Limit 1: Contam Limit Freq 1: Site Postal Code: Contaminant UN No 1: Site Region:

Environment Impact: Caledon Site Municipality: Nature of Impact: Site Lot:

Receiving Medium: Site Conc: Receiving Env: Northing: MOE Response: No Easting:

Dt MOE Arvl on Scn: Site Geo Ref Accu: **MOE** Reported Dt: 12/2/2015 Site Map Datum:

Dt Document Closed: SAC Action Class: Land Spills

Incident Reason: **Equipment Failure** Source Type: Spill<UNOFFICIAL>

Site Name: Site County/District: Site Geo Ref Meth:

Sardo Foods: 10 cubic metres process water foam to grass; clng Incident Summary:

0 other - see incident description Contaminant Qty:

1 of 4 SE/8.6 225.9 / -9.05 ONTARIO HYDRO 199 SPL

EAST OF LOT 5 CONC 3 OF ALBION NORTH OF

Order No: 20200206257

MAYFIELD RD. TRANSFORMER

CALEDON TOWN ON

Ref No: 80367 Discharger Report: Site No: Material Group: Incident Dt: 12/30/1992 Health/Env Conseq:

Year: Client Type: Incident Cause: COOLING SYSTEM LEAK Sector Type: Incident Event: Agency Involved: Contaminant Code: Nearest Watercourse: Contaminant Name: Site Address:

Contaminant Limit 1: Site District Office: Contam Limit Freq 1: Site Postal Code: Contaminant UN No 1: Site Region:

Elev/Diff DB Map Key Number of Direction/ Site Records (m)

Distance (m)

NOT ANTICIPATED 21401 **Environment Impact:** Site Municipality: Nature of Impact: Site Lot:

Receiving Medium: LAND Site Conc: Receiving Env: Northing: MOE Response: Easting:

Dt MOE Arvl on Scn: Site Geo Ref Accu: **MOE** Reported Dt: 12/30/1992 Site Map Datum:

Dt Document Closed: SAC Action Class: Incident Reason: DAMAGE BY MOVING EQUIPMENT

Source Type: Site Name: Site County/District:

Site Geo Ref Meth: ONT. HYDRO - TRANFORMER OIL TO SNOW AFTER CAR HIT POLE. Incident Summary:

Contaminant Qty:

SE/8.6 199 2 of 4 225.9 / -9.05 Mayfield & Fifty Developments Inc.

Regional Road 50 & Mayfield Road Part of the

CA

Order No: 20200206257

East Half of Lot 1, Concession 6

Caledon ON

Certificate #: 4248-7E5J67 Application Year: 2008 Issue Date: 4/29/2008

Approval Type: Municipal and Private Sewage Works

Approved Status:

Application Type: Client Name: Client Address: Client City:

Client Postal Code: Project Description: Contaminants: **Emission Control:**

3 of 4 SE/8.6 225.9 / -9.05 The Regional Municipality of Peel 199 SPL

Mayfield Rd and Hwy 50, SEcorner

Caledon ON

Ref No: 3634-97S5BR Discharger Report:

Site No: Material Group: 16-MAY-13 Incident Dt: Health/Env Conseq:

Client Type: Year:

Incident Cause: Vandalism Unknown / N/A Sector Type:

Incident Event: Agency Involved:

Contaminant Code: Nearest Watercourse:

Contaminant Name: MINERAL SPIRITS (NAPHTHA) Site Address: Mayfield Rd and Hwy 50, SEcorner

Contaminant Limit 1: Site District Office: Contam Limit Freq 1: Site Postal Code: Contaminant UN No 1: Site Region:

Environment Impact: Site Municipality: Caledon Human Health/Safety; Other Impact(s) Site Lot:

Nature of Impact: Receiving Medium: Site Conc: Receiving Env: Northing: MOE Response: Easting:

Dt MOE Arvl on Scn: Site Geo Ref Accu: 16-MAY-13 MOE Reported Dt: Site Map Datum:

Dt Document Closed: SAC Action Class: Illegal Dumping Occurrences

Incident Reason: Intentional Discharge Source Type: drum<UNOFFICIAL> Site Name:

Site County/District: Site Geo Ref Meth:

Incident Summary: Mayfield Rd and Hwy 50: drum dumped on side of road

Number of Direction/ Elev/Diff Site DB Map Key Records Distance (m) Contaminant Qty: 0 other - see incident description 200 1 of 10 WNW/248.5 248.9 / 13.95 4-WAY METAL FABRICATORS LTD SCT 81 HEALEY RD **BOLTON ON LTE 5A8** 1975 Established: Plant Size (ft2): 12000 Employment: 15 --Details--Description: SHEET METAL WORK SIC/NAICS Code: 3444 200 2 of 10 WNW/248.5 248.9 / 13.95 4-Way Metal Fabricators Ltd. SCT 81 Healey Rd **Bolton ON L7E 5A8** Established: 01-JAN-75 12000 Plant Size (ft2): Employment: --Details--Other Ornamental and Architectural Metal Product Manufacturing Description: SIC/NAICS Code: 332329 Description: Showcase, Partition, Shelving and Locker Manufacturing SIC/NAICS Code: 337215 Description: All Other General-Purpose Machinery Manufacturing SIC/NAICS Code: 333990 Description: Other Ornamental and Architectural Metal Product Manufacturing SIC/NAICS Code: 332329 Description: All Other Industrial Machinery Manufacturing SIC/NAICS Code: 333299 200 3 of 10 WNW/248.5 248.9 / 13.95 4-WAY METAL FABRICATORS LTD. **GEN** 81 HEALEY ROAD **BOLTON ON L7E 5A8** Generator No: ON2464400 PO Box No: Status: Country: Approval Years: 99,00,01,02,03,04,07,08 Choice of Contact: Contam. Facility: Co Admin: MHSW Facility: Phone No Admin: 3099 SIC Code: SIC Description: OTHER METAL FAB. IND. Detail(s) Waste Class: WASTE OILS & LUBRICANTS Waste Class Desc:

ALKALINE WASTES - OTHER METALS

Order No: 20200206257

Waste Class:

Waste Class Desc:

Number of Direction/ Elev/Diff Site DB Map Key Distance (m) (m)

Records

145 Waste Class: Waste Class Desc: PAINT/PIGMENT/COATING RESIDUES

Waste Class:

Waste Class Desc: AROMATIC SOLVENTS

200 4 of 10 WNW/248.5 248.9 / 13.95 4-Way Metal Fabricators Limited

81 Healey Road, Bolton Caledon Ontario L7E

EBR

CA

GEN

Order No: 20200206257

5A8 Caledon

ON

EBR Registry No: IA04E0341 Decision Posted: 1942-5WBHY9 Ministry Ref No: Exception Posted:

Notice Type: Instrument Decision Section: Notice Stage: 803001620 Act 1: Notice Date: June 22, 2005 Act 2:

Proposal Date: March 10, 2004 Site Location Map:

2004 Year:

Instrument Type: (EPA s. 9) - Approval for discharge into the natural environment other than water (i.e. Air)

Off Instrument Name:

Posted By: Company Name: 4-Way Metal Fabricators Limited

Site Address: Location Other: Proponent Name:

81 Healey Road, Bolton Ontario, L7E 5A8 Proponent Address:

Comment Period:

URL:

Site Location Details:

81 Healey Road, Bolton Caledon Ontario L7E 5A8 Caledon

200 5 of 10 WNW/248.5 248.9 / 13.95 4-Way Metal Fabricators Limited

81 Healey Road, Bolton

Caledon ON

Certificate #: 3916-68ULDQ Application Year: 2005

6/18/2005 Issue Date: Approval Type: Air Status: Approved Application Type:

Client Name: Client Address: Client City: Client Postal Code: Project Description: Contaminants: **Emission Control:**

> WNW/248.5 248.9 / 13.95 4-WAY METAL FABRICATORS LTD.

> > 81 Healey Rd

Bolton ON L7E 5A8

ON2464400 Generator No:

Status:

6 of 10

Approval Years: 2009

Contam. Facility: MHSW Facility:

Country: Choice of Contact: Co Admin: Phone No Admin:

PO Box No:

erisinfo.com | Environmental Risk Information Services

200

Number of Direction/ Elev/Diff Site DB Map Key (m)

Records Distance (m) 331110

SIC Description: Iron and Steel Mills and Ferro-Alloy Manufacturing

Detail(s)

SIC Code:

Waste Class: 122

Waste Class Desc: ALKALINE WASTES - OTHER METALS

Waste Class: 211

Waste Class Desc: AROMATIC SOLVENTS

Waste Class:

WASTE OILS & LUBRICANTS Waste Class Desc:

Waste Class:

Waste Class Desc: PAINT/PIGMENT/COATING RESIDUES

200 7 of 10 WNW/248.5 248.9 / 13.95 4-WAY METAL FABRICATORS LTD. GEN

81 Healey Rd **Bolton ON L7E 5A8**

Generator No: ON2464400 PO Box No: Status:

Country: Choice of Contact:

2010 Approval Years: Contam. Facility: Co Admin:

MHSW Facility: Phone No Admin:

SIC Code: 331110

SIC Description: Iron and Steel Mills and Ferro-Alloy Manufacturing

Detail(s)

Waste Class: 145

Waste Class Desc: PAINT/PIGMENT/COATING RESIDUES

Waste Class:

AROMATIC SOLVENTS Waste Class Desc:

Waste Class: 252

Waste Class Desc: WASTE OILS & LUBRICANTS

Waste Class: 122

Waste Class Desc: ALKALINE WASTES - OTHER METALS

4-WAY METAL FABRICATORS LTD. 200 8 of 10 WNW/248.5 248.9 / 13.95 **GEN** 81 Healey Rd

Bolton ON L7E 5A8

Order No: 20200206257

ON2464400 Generator No: PO Box No:

Country:

Status: Choice of Contact: Approval Years: 2011 Contam. Facility: Co Admin: MHSW Facility: Phone No Admin:

SIC Code: 331110

Iron and Steel Mills and Ferro-Alloy Manufacturing SIC Description:

Detail(s)

Waste Class: 211

Waste Class Desc: AROMATIC SOLVENTS

Waste Class: 122

Waste Class Desc: ALKALINE WASTES - OTHER METALS

Elev/Diff Site DB Map Key Number of Direction/

Waste Class: 252

Records

WASTE OILS & LUBRICANTS Waste Class Desc:

Waste Class:

PAINT/PIGMENT/COATING RESIDUES Waste Class Desc:

200 9 of 10 WNW/248.5 248.9 / 13.95 4-WAY METAL FABRICATORS LTD.

(m)

81 Healey Rd **Bolton ON L7E 5A8** **GEN**

ECA

Order No: 20200206257

Generator No: ON2464400 PO Box No:

Country: Status:

Choice of Contact: Approval Years: 2012 Contam. Facility: Co Admin: MHSW Facility: Phone No Admin:

Distance (m)

SIC Code: 331110

Iron and Steel Mills and Ferro-Alloy Manufacturing SIC Description:

Detail(s)

Waste Class: 211

AROMATIC SOLVENTS Waste Class Desc:

Waste Class: 122

Waste Class Desc: ALKALINE WASTES - OTHER METALS

Waste Class: 252

Waste Class Desc: WASTE OILS & LUBRICANTS

Waste Class: 145

Waste Class Desc: PAINT/PIGMENT/COATING RESIDUES

200 10 of 10 WNW/248.5 248.9 / 13.95 4-Way Metal Fabricators Limited

81 Healey Road, Bolton Caledon ON L7E 5A8

Geometry Y:

3916-68ULDQ **MOE District:** Approval No: Halton-Peel

Approval Date: 2005-06-18

City: -79.72014 Status: Approved Longitude: Record Type: **ECA** Latitude: 43.86419 Link Source: IDS Geometry X:

SWP Area Name: **Toronto** Approval Type: **ECA-AIR**

Project Type: AIR

Address: 81 Healey Road, Bolton

Full Address: https://www.accessenvironment.ene.gov.on.ca/instruments/1942-5WBHY9-14.pdf Full PDF Link:

SE/52.4 201 1 of 1 225.1 / -9.85 lot 29 con 11 WWIS ON

Well ID: 6907219 Data Entry Status:

Construction Date: Data Src:

Primary Water Use: 10/5/1964 Domestic Date Received:

Sec. Water Use: Selected Flag: Yes Final Well Status:

Water Supply Abandonment Rec: Water Type: Contractor: 4813 Form Version: Casing Material: 1 Audit No: Owner:

Tag: Street Name:

Construction Method: YORK County:

Number of Direction/ Elev/Diff Site DB Map Key Records Distance (m) (m)

Elevation (m):

Elevation Reliability: Depth to Bedrock:

Well Depth: Overburden/Bedrock:

Pump Rate: Static Water Level: Flowing (Y/N):

Flow Rate: Clear/Cloudy: Municipality:

VAUGHAN TOWN (VAUGHAN TWP)

Order No: 20200206257

Site Info:

029 Lot: Concession: 11 Concession Name: CON

Easting NAD83: Northing NAD83: Zone:

UTM Reliability:

Bore Hole Information

Bore Hole ID: 10497915 DP2BR: 123

Spatial Status:

Code OB:

Bedrock Code OB Desc: Open Hole:

Cluster Kind:

8/31/1964 Date Completed:

Remarks: Elevrc Desc:

Location Source Date:

Improvement Location Source: Improvement Location Method: **Source Revision Comment:**

Supplier Comment:

Elevation: 225.250839

Elevrc:

Zone: 17

604868.6 East83: 4855867 North83: Org CS:

UTMRC:

UTMRC Desc: margin of error: 100 m - 300 m

Location Method: р5

Overburden and Bedrock

Materials Interval

932737806 Formation ID:

Layer: 3

Color:

General Color:

09 Mat1:

Most Common Material: MEDIUM SAND

Mat2: 05

Other Materials: CLAY

Mat3:

Other Materials:

Formation Top Depth: 65 123 Formation End Depth: Formation End Depth UOM: ft

Overburden and Bedrock

Materials Interval

Formation ID: 932737805

Layer: 2 Color: 3 General Color: **BLUE** Mat1: 05 CLAY Most Common Material:

Mat2:

Other Materials:

Mat3:

Other Materials:

Formation Top Depth: 16 Formation End Depth: 65 Formation End Depth UOM: ft

Map Key Number of Direction/ Elev/Diff Site DB
Records Distance (m) (m)

Overburden and Bedrock

Materials Interval

Formation ID: 932737807

 Layer:
 4

 Color:
 2

 General Color:
 GREY

 Mat1:
 17

 Most Common Material:
 SHALE

Mat2:

Other Materials:

Mat3:

Other Materials:

Formation Top Depth: 123
Formation End Depth: 138
Formation End Depth UOM: ft

Overburden and Bedrock

Materials Interval

Formation ID: 932737804

 Layer:
 1

 Color:
 6

 General Color:
 BROWN

 Mat1:
 05

 Most Common Material:
 CLAY

Mat2:

Other Materials:

Mat3:

Other Materials:
Formation Top Depth: 0
Formation End Depth: 16
Formation End Depth UOM: ft

Method of Construction & Well

<u>Use</u>

Method Construction ID: Method Construction Code:

Method Construction: Cable Tool

Other Method Construction:

Pipe Information

Pipe ID: 11046485

Casing No:

Comment: Alt Name:

Construction Record - Casing

Casing ID: 930810378

Layer: 1
Material: 1

Open Hole or Material:STEELDepth From:124Casing Diameter:5Casing Diameter UOM:inch

Order No: 20200206257

ft

Casing Depth UOM:

Number of Direction/ Elev/Diff Site DB Map Key Records Distance (m) (m)

Construction Record - Casing

930810379 Casing ID:

Layer: 2 Material:

OPEN HOLE Open Hole or Material:

Depth From:

138 Depth To: Casing Diameter: 5 Casing Diameter UOM: inch ft Casing Depth UOM:

Results of Well Yield Testing

Pump Test ID: 996907219

Pump Set At:

Static Level: 90 110 Final Level After Pumping: Recommended Pump Depth: 110 Pumping Rate: 10 Flowing Rate:

Recommended Pump Rate: 5 Levels UOM: ft Rate UOM: **GPM** Water State After Test Code: CLOUDY Water State After Test: Pumping Test Method: **Pumping Duration HR:** 3 **Pumping Duration MIN:** 0 Flowing:

Water Details

933990553 Water ID:

Layer: 1 Kind Code: **FRESH** Kind: Water Found Depth: 137 Water Found Depth UOM:

ft

202 1 of 11 WNW/247.8 250.5 / 15.62 DI PARDO PACKING LTD 730 HARDWICK RD

BOLTON ON L7E 5R4

1965 Established: Plant Size (ft2): 0 48 Employment:

--Details--

Description: CANNED FRUITS, VEGETABLES, PRESERVES, JAMS AND JELLIES

SIC/NAICS Code: 2033

Description: PICKLED FRUITS AND VEGETABLES, VEGETABLE SAUCES AND SEASONINGS, AND SALAD DRESSINGS

2035 SIC/NAICS Code:

CANE SUGAR REFINING Description:

SIC/NAICS Code: 2062

FLAVOURING EXTRACTS AND FLAVOURING SYRUPS, NOT ELSEWHERE CLASSIFIED Description:

SIC/NAICS Code:

Description: FOOD PREPARATIONS, NOT ELSEWHERE CLASSIFIED SCT

Map Key	ap Key Number of Records		Direction/ Distance (m)	Elev/Diff (m)	Site		DB
SIC/NAICS (Code:		2099				
202	2 of 11		WNW/247.8	250.5 / 15.62	Di Pardo Packing Ltd. 730 Hardwick Rd Bolton ON L7E 5R4		SCT
Established Plant Size (f Employmen	t²):		1965 80000 60				
Details Description: SIC/NAICS Code:			Fruit and Vegetable Canning, Pickling and Drying 311420				
Description: SIC/NAICS Code:			Flavouring Syrup and Concentrate Manufacturing 311930				
Description: SIC/NAICS Code:		All Other Food Manufacturing 311990					
202	3 of 11		WNW/247.8	250.5 / 15.62	DIPARDO PACKING L 730 HARDWICK ROA BOLTON ON L7E 5R4	D	GEN
Generator No:		ON0587800			PO Box No:		
Status: Approval Years: Contam. Facility: MHSW Facility:		86,87,88,89,90			Country: Choice of Contact: Co Admin: Phone No Admin:		
SIC Code: SIC Description:		0000 *** NOT DEFINED ***					
202	4 of 11		WNW/247.8	250.5 / 15.62	DIPARDO PACKING L 730 HARDWICK ROA BOLTON ON L7E 5R4	D	GEN
Generator No:		ON0587800		PO Box No:			
Status: Approval Years: Contam. Facility:		92,93,94			Country: Choice of Contact: Co Admin: Phone No Admin:		
MHSW Facility: SIC Code: SIC Description:		0000	*** NOT DEFINED	***	Phone No Admin.		
SIC Descrip	uon.		NOT DEFINED				
<u>202</u>	5 of 11		WNW/247.8	250.5 / 15.62	730 Hardwick Road Bolton ON L7E 5R4		EHS
Order No: Status: Report Type	.	2006012 C Complete			Nearest Intersection: Municipality: Client Prov/State:	ON	
Report Pate: Date Received: Previous Site Name: Lot/Building Size: Additional Info Ordered:		1/31/200 1/20/200	6		Search Radius (km): X: Y:	0.25 -79.719286 43.865358	
202	6 of 11		WNW/247.8	250.5 / 15.62	Premium Fine Foods 730 Hardwick Rd	Inc.	SCT

Order No: 20200206257

Number of Direction/ Elev/Diff Site DB Map Key

Records Distance (m) (m)

Bolton ON L7E 5R4

Established: 1965 80000 Plant Size (ft2):

Employment:

--Details--

Fruit and Vegetable Canning, Pickling and Drying Description:

SIC/NAICS Code: 311420

Description: Flavouring Syrup and Concentrate Manufacturing

SIC/NAICS Code: 311930

Description: All Other Food Manufacturing

SIC/NAICS Code: 311990

WNW/247.8 250.5 / 15.62 202 7 of 11 Premium Fine Foods Inc.

730 Hardwick Road, Bolton Caledon Ontario L7E

EBR

Order No: 20200206257

5R4 Caledon

ON

EBR Registry No: IA06E0551 Decision Posted: Ministry Ref No: 3509-6PDM39 **Exception Posted:**

Section: Notice Type: Instrument Decision Notice Stage: 803006934 Act 1: October 27, 2006 Notice Date: Act 2:

Proposal Date: May 02, 2006 Site Location Map:

2006 Year:

Instrument Type: (EPA s. 9) - Approval for discharge into the natural environment other than water (i.e. Air)

Off Instrument Name:

Posted By:

Company Name: Premium Fine Foods Inc.

Site Address: **Location Other:** Proponent Name:

Proponent Address: 730 Hardwick Road, Bolton Ontario, L7E 5R4

Comment Period:

URL:

Site Location Details:

730 Hardwick Road, Bolton Caledon Ontario L7E 5R4 Caledon

WNW/247.8 250.5 / 15.62 Litho-Web Inc. 202 8 of 11 SCT

730 Hardwick Rd

Bolton ON L7E 5R4

01-AUG-70 Established: Plant Size (ft2): 67000

Employment:

--Details--

Other Printing Description: SIC/NAICS Code: 323119

Description: Other Publishers

SIC/NAICS Code: 511190

Description: Manifold Business Forms Printing

Number of Direction/ Elev/Diff Site DB Map Key Records Distance (m) (m)

SIC/NAICS Code: 323116

Other Printing Description: SIC/NAICS Code: 323119

Support Activities for Printing Description:

SIC/NAICS Code: 323120

202 9 of 11 WNW/247.8 250.5 / 15.62 Premium Fine Foods **GEN**

730 Hardwick Rd. **Bolton ON L7E 5R4**

PO Box No:

Generator No: ON8516867

Status:

Country: Approval Years: 07,08 Choice of Contact: Contam. Facility: Co Admin: MHSW Facility: Phone No Admin:

311990 SIC Code:

SIC Description: All Other Food Manufacturing

Detail(s)

Waste Class: 145

PAINT/PIGMENT/COATING RESIDUES Waste Class Desc:

Waste Class:

Waste Class Desc: ACID WASTE - OTHER METALS

Waste Class: 123

Waste Class Desc: ALKALINE PHOSPHATES

Waste Class: 148

Waste Class Desc: INORGANIC LABORATORY CHEMICALS

Waste Class:

Waste Class Desc: ALIPHATIC SOLVENTS

Waste Class: 213

PETROLEUM DISTILLATES Waste Class Desc:

Waste Class:

WASTE OILS & LUBRICANTS Waste Class Desc:

Waste Class:

Waste Class Desc: ORGANIC LABORATORY CHEMICALS

Waste Class: 268 **AMINES** Waste Class Desc:

202 10 of 11 WNW/247.8 250.5 / 15.62 Premium Fine Foods Inc.

CA

Order No: 20200206257

730 Hardwick Road, Bolton Caledon ON

0140-6U2SGF Certificate #: Application Year: 2006 Issue Date: 10/4/2006 Air Approval Type: Status:

Application Type: Client Name: Client Address: Client City:

Direction/ Elev/Diff Site DB Map Key Number of Records Distance (m) (m)

Client Postal Code: **Project Description:** Contaminants: **Emission Control:**

> WNW/247.8 202 11 of 11 250.5 / 15.62 Premium Fine Foods Inc. **ECA**

730 Hardwick Road, Bolton Caledon ON L7E 5R4

Approval No: 0140-6U2SGF **MOE District:** Halton-Peel Approval Date: 2006-10-04 City:

Approved Status: Longitude: -79.72147 Record Type: **ECA** Latitude: 43.866603999999995

IDS Link Source: SWP Area Name: Toronto

Approval Type: **ECA-AIR** Project Type: AIR

730 Hardwick Road, Bolton Address:

Full Address: Full PDF Link: https://www.accessenvironment.ene.gov.on.ca/instruments/3509-6PDM39-14.pdf

MUSCILLO TRANSPORT LIMITED 203 1 of 63 ESE/207.3 225.1 / -9.84

11339 ALBION-VAUGHAN ROAD

Geometry X:

Geometry Y:

VAUGHAN CITY ON

CA

Order No: 20200206257

Certificate #: 8-3312-95-Application Year: 7/11/1995 Issue Date: Industrial air Approval Type: Status: Approved

Application Type: Client Name: Client Address: Client City: Client Postal Code:

Project Description: WASTE OIL FURNACE MODEL CB-2800

Contaminants: Suspended Particulate Matter, Nitrogen Oxides, Sulphur Dioxide, Zinc

No Controls **Emission Control:**

203 2 of 63 ESE/207.3 225.1 / -9.84 MUSCILLO TRANSPORT LTD ATTN FRED **PRT**

FRANCESCHINIS

11339 ALBION VAUGHAN RD RR 1

KLEINBURG ON LOJ 1CO

7410 Location ID: Type: private

Expiry Date:

Capacity (L): 70000.00 0001030131 Licence #:

203 3 of 63 ESE/207.3 225.1 / -9.84 TANK TRUCK TRANSPORT INC. **GEN** 11339 ALBION VAUGHAN LINE

VAUGHAN ON LOJ 1CO

Generator No: ON0169705 PO Box No:

Country: Status: Approval Years: 96,97,98,99,00,01,04,05,06,07,08 Choice of Contact: Co Admin:

Contam. Facility: MHSW Facility: Phone No Admin:

Elev/Diff Number of Site DB Map Key Direction/ Records Distance (m) (m)

4563 SIC Code:

SIC Description: **BULK LIQ. TRUCKING**

Detail(s)

Waste Class: 213

Waste Class Desc: PETROLEUM DISTILLATES

Waste Class: 263

Waste Class Desc: ORGANIC LABORATORY CHEMICALS

Waste Class:

ALKALINE WASTES - OTHER METALS Waste Class Desc:

Waste Class:

Waste Class Desc: ALIPHATIC SOLVENTS

Waste Class: 241

Waste Class Desc: HALOGENATED SOLVENTS

Waste Class: 251

Waste Class Desc: **OIL SKIMMINGS & SLUDGES**

Waste Class: 252

Waste Class Desc: WASTE OILS & LUBRICANTS

ESE/207.3 225.1 / -9.84 **BOLTON TRUCK & TRAILER** 203 4 of 63

11339 ALBION VAUGHAN LINE

GEN

Order No: 20200206257

VAUGHAN ON

Choice of Contact: Co Admin:

Phone No Admin:

Generator No: ON2145100 PO Box No: Country:

Status:

Approval Years: 96,97,98,99,00,01

Contam. Facility:

MHSW Facility:

3231 SIC Code:

SIC Description: MOTOR VEHICLE IND.

Detail(s)

Waste Class: 212

Waste Class Desc: ALIPHATIC SOLVENTS

Waste Class: 252

WASTE OILS & LUBRICANTS Waste Class Desc:

Waste Class:

PETROLEUM DISTILLATES Waste Class Desc:

Waste Class:

Waste Class Desc: OIL SKIMMINGS & SLUDGES

203 225.1 / -9.84 TransCanada Pipelines LTD 5 of 63 ESE/207.3 **GEN**

11339 Albion Vaughan Road Kleinburg, Ontario ON L0J 1C0

Generator No: ON9514807 PO Box No:

Country: Status:

03,04,05,06,07,08 Choice of Contact: Approval Years: Contam. Facility: Co Admin: MHSW Facility: Phone No Admin:

SIC Code: 231330

SIC Description: Oil & Gas Pipelines & Related Construction

Detail(s)

Waste Class: 145

Records

Waste Class Desc: PAINT/PIGMENT/COATING RESIDUES

Distance (m)

(m)

Waste Class: 146

Waste Class Desc: OTHER SPECIFIED INORGANICS

Waste Class: 148

Waste Class Desc: INORGANIC LABORATORY CHEMICALS

Waste Class: 211

Waste Class Desc: AROMATIC SOLVENTS

Waste Class: 212

Waste Class Desc: ALIPHATIC SOLVENTS

Waste Class: 213

Waste Class Desc: PETROLEUM DISTILLATES

Waste Class: 221

Waste Class Desc: LIGHT FUELS

Waste Class: 222

Waste Class Desc: HEAVY FUELS

Waste Class: 232

Waste Class Desc: POLYMERIC RESINS

Waste Class: 241

Waste Class Desc: HALOGENATED SOLVENTS

Waste Class: 242

Waste Class Desc: HALOGENATED PESTICIDES

Waste Class: 243
Waste Class Desc: PCB'S

Waste Class: 251

Waste Class Desc: OIL SKIMMINGS & SLUDGES

Waste Class: 252

Waste Class Desc: WASTE OILS & LUBRICANTS

Waste Class: 262

Waste Class Desc: DETERGENTS/SOAPS

Waste Class: 263

Waste Class Desc: ORGANIC LABORATORY CHEMICALS

Waste Class: 267

Waste Class Desc: ORGANIC ACIDS

Waste Class: 268
Waste Class Desc: AMINES

Waste Class: 269

Waste Class Desc: NON-HALOGENATED PESTICIDES

Waste Class: 331

Waste Class Desc: WASTE COMPRESSED GASES

Waste Class: 114

Waste Class Desc: OTHER INORGANIC ACID WASTES

Order No: 20200206257

Number of Direction/ Elev/Diff Site DB Map Key Records Distance (m) (m)

Waste Class: 112

ACID WASTE - HEAVY METALS Waste Class Desc:

Waste Class:

ALKALINE WASTES - HEAVY METALS Waste Class Desc:

Waste Class: 123

Waste Class Desc: ALKALINE PHOSPHATES

Waste Class: 134

Waste Class Desc: SULPHIDE-CONTAINING WASTES

203 6 of 63 ESE/207.3 MUSCILLO TRANSPORT LTD ATTN FRED 225.1 / -9.84

FRANCESCHINIS

11339 ALBION VAUGHAN RD RR 1

FSTH

Order No: 20200206257

KLEINBURG ON LOJ 1C0

License Issue Date: 2/16/1994 Tank Status: Licensed August 2007 Tank Status As Of: Operation Type: Private Fuel Outlet

Gasoline Station - Self Serve Facility Type:

--Details--

Status: Active Year of Installation: 1990 **Corrosion Protection:**

22700 Capacity:

Tank Fuel Type: Liquid Fuel Single Wall UST - Gasoline

Active Status: Year of Installation: 1990

Corrosion Protection:

45400 Capacity:

Liquid Fuel Single Wall UST - Diesel Tank Fuel Type:

Status: Active Year of Installation: 1990 **Corrosion Protection:**

Capacity: 22700

Tank Fuel Type: Liquid Fuel Single Wall UST - Diesel

203 7 of 63 ESE/207.3 225.1 / -9.84 **Bulk Transfer Systems Inc** GEN

11339 Albion Vaughan Line Kleinburg ON L0J 1C0

ON4242686 Generator No: PO Box No: Status: Country:

Choice of Contact: Approval Years: 06,07,08 Contam. Facility: Co Admin: MHSW Facility: Phone No Admin:

SIC Code: 484232

SIC Description: Dry Bulk Materials Trucking Long Distance

Detail(s)

Waste Class:

WASTE OILS & LUBRICANTS Waste Class Desc:

Map Key Number of Direction/ Elev/Diff Site DB
Records Distance (m) (m)

8 of 63 ESE/207.3 225.1 / -9.84 MUSCILLO 7

MUSCILLO TRANSPORT LTD ATTN FRED FRANCESCHINIS

FSTH

Order No: 20200206257

11339 ALBION VAUGHAN RD RR 1 KLEINBURG ON LOJ 1C0

License Issue Date:2/16/1994Tank Status:LicensedTank Status As Of:December 2008Operation Type:Private Fuel Outlet

Facility Type: Gasoline Station - Self Serve

--Details--

203

Status: Active Year of Installation: 1990

Corrosion Protection:

Capacity: 22700

Tank Fuel Type: Liquid Fuel Single Wall UST - Gasoline

Status: Active Year of Installation: 1990

Corrosion Protection:

Capacity: 45400

Tank Fuel Type: Liquid Fuel Single Wall UST - Diesel

Status: Active Year of Installation: 1990

Corrosion Protection:

Capacity: 22700

Tank Fuel Type: Liquid Fuel Single Wall UST - Diesel

203 9 of 63 ESE/207.3 225.1/-9.84 11339 Albion Vaughan Rd. Kleinburg ON L0J 1C0

Order No:20090821021Nearest Intersection:Albion Vaughan Rd. and Hwy. 50Status:CMunicipality:York Regional Municipality

 Report Type:
 Custom Report
 Client Prov/State:
 ON

 Report Date:
 9/1/2009
 Search Radius (km):
 0.25

 Date Received:
 8/21/2009
 X:
 -79.694428

 Previous Site Name:
 Y:
 43.849305

Lot/Building Size: ~40 Acres

Additional Info Ordered: Fire Insur. Maps and/or Sire Plans; Aerial Photos

203 10 of 63 ESE/207.3 225.1/-9.84 Best Choice Express & Delivery, Ltd

PO Box No:

Choice of Contact:

Phone No Admin:

Country:

Co Admin:

11339 Albion Vaughan Road Kleinburg ON L0J 1C0

Generator No: ON5280772

Status:

Approval Years: 07,08

Contam. Facility: MHSW Facility:

SIC Code: 484110

SIC Description: General Freight Trucking Local

Detail(s)

Waste Class: 252

Waste Class Desc: WASTE OILS & LUBRICANTS

Number of Direction/ Elev/Diff Site DB Map Key

National Helicopters Inc. 203 11 of 63 ESE/207.3 225.1 / -9.84

(m)

11339 Albion Vaughan Road

GEN

EXP

GEN

GEN

Order No: 20200206257

Kleinburg ON L0J 1C0

Generator No: ON5662739 PO Box No: Status: Country:

Choice of Contact: Approval Years: 07,08 Contam. Facility: Co Admin: MHSW Facility: Phone No Admin:

Distance (m)

SIC Code: 481214 481215

Records

SIC Description: Non-Scheduled Chartered Air Transportation, Non-Scheduled Specialty Flying Services

Detail(s)

Waste Class: 252

Waste Class Desc: WASTE OILS & LUBRICANTS

203 12 of 63 ESE/207.3 225.1 / -9.84 **TOLL LEASING LTD**

11339 ALBION VAUGHAN LINE

KLEINBURG ON

10473314 Instance No: Instance ID: 22446

FS Highway Tank - Gas/Diesel Instance Type:

Description: FS HIGHWAY TANK - GASOLINE/DIESEL

Status: **EXPIRED**

TSSA Program Area: Maximum Hazard Rank:

Facility Type: **Expired Date:**

> 203 13 of 63 ESE/207.3 225.1 / -9.84 TANK TRUCK TRANSPORT INC. 11339 ALBION VAUGHAN LINE

VAUGHAN ON

Generator No: ON0169705 PO Box No: Status:

Country:

2009 Approval Years: Choice of Contact: Contam. Facility: Co Admin: MHSW Facility: Phone No Admin:

SIC Code: 484221, 484222, 484231

SIC Description: Bulk Liquids Trucking Local, Dry Bulk Materials Trucking Local, Bulk Liquids Trucking Long Distance

Detail(s)

Waste Class: 252

Waste Class Desc: WASTE OILS & LUBRICANTS

Waste Class:

ORGANIC LABORATORY CHEMICALS Waste Class Desc:

203 14 of 63 ESE/207.3 225.1 / -9.84 **Bulk Transfer Systems Inc**

11339 Albion Vaughan Line Kleiburg ON L0J 1C0

Generator No: ON4242686 PO Box No: Status: Country:

Approval Years: 2009 Choice of Contact: Contam. Facility: Co Admin: MHSW Facility: Phone No Admin:

SIC Code: 484232

Records Distance (m) (m)

SIC Description: Dry Bulk Materials Trucking Long Distance

Detail(s)

Waste Class: 252

Waste Class Desc: WASTE OILS & LUBRICANTS

203 15 of 63 ESE/207.3 225.1 / -9.84 Best Choice Express & Delivery, Ltd GEN

11339 Albion Vaughan Road

Kleinburg ON L0J 1C0

 Generator No:
 ON5280772
 PO Box No:

 Status:
 Country:

Approval Years: 2009 Choice of Contact:
Contam. Facility: Co Admin:
MHSW Facility: Phone No Admin:

SIC Code: 484110

SIC Description: General Freight Trucking Local

Detail(s)

Waste Class: 252

Waste Class Desc: WASTE OILS & LUBRICANTS

203 16 of 63 ESE/207.3 225.1 / -9.84 National Helicopters Inc.
11339 Albion Vaughan Road GEN

Kleinburg ON L0J 1C0

Order No: 20200206257

Generator No: ON5662739 PO Box No:

Status: Country:
Approval Years: 2009 Choice of Contact:
Contam. Facility: Co Admin:
MHSW Facility: Phone No Admin:

SIC Code: 481214, 481215

SIC Description: Non-Scheduled Chartered Air Transportation, Non-Scheduled Specialty Flying Services

Detail(s)

Waste Class: 252

Waste Class Desc: WASTE OILS & LUBRICANTS

203 17 of 63 ESE/207.3 225.1 / -9.84 TransCanada Pipelines LTD 11339 Albion Vaughan Road GEN

Kleinburg, Ontario ON L0J 1C0

Generator No: ON9514807 PO Box No: Status: Country:

Approval Years: 2009 Choice of Contact:
Contam. Facility: Co Admin:
MHSW Facility: Phone No Admin:

SIC Code: 486210

SIC Description: Pipeline Transportation of Natural Gas

Detail(s)

Waste Class: 221

Waste Class Desc: LIGHT FUELS

Waste Class: 211

Waste Class Desc: AROMATIC SOLVENTS

Map Key Number of Direction/ Elev/Diff Site DB Records Distance (m) (m)

Waste Class: 212

Waste Class Desc: ALIPHATIC SOLVENTS

Waste Class: 213

Waste Class Desc: PETROLEUM DISTILLATES

Waste Class: 222

Waste Class Desc: HEAVY FUELS

Waste Class: 232

Waste Class Desc: POLYMERIC RESINS

Waste Class: 241

Waste Class Desc: HALOGENATED SOLVENTS

Waste Class: 242

Waste Class Desc: HALOGENATED PESTICIDES

Waste Class: 243
Waste Class Desc: PCBS

Waste Class: 251

Waste Class Desc: OIL SKIMMINGS & SLUDGES

Waste Class: 252

Waste Class Desc: WASTE OILS & LUBRICANTS

Waste Class: 262

Waste Class Desc: DETERGENTS/SOAPS

Waste Class: 263

Waste Class Desc: ORGANIC LABORATORY CHEMICALS

Waste Class: 267

Waste Class Desc: ORGANIC ACIDS

Waste Class: 268
Waste Class Desc: AMINES

Waste Class: 112

Waste Class Desc: ACID WASTE - HEAVY METALS

Waste Class: 114

Waste Class Desc: OTHER INORGANIC ACID WASTES

Waste Class: 121

Waste Class Desc: ALKALINE WASTES - HEAVY METALS

Waste Class: 146

Waste Class Desc: OTHER SPECIFIED INORGANICS

Waste Class: 123

Waste Class Desc: ALKALINE PHOSPHATES

Waste Class: 134

Waste Class Desc: SULPHIDE-CONTAINING WASTES

Waste Class: 145

Waste Class Desc: PAINT/PIGMENT/COATING RESIDUES

Waste Class: 148

Waste Class Desc: INORGANIC LABORATORY CHEMICALS

Waste Class: 269

Waste Class Desc: NON-HALOGENATED PESTICIDES

Order No: 20200206257

Waste Class: 331

Records

Waste Class Desc: WASTE COMPRESSED GASES

203 18 of 63 ESE/207.3 225.1/-9.84 TransCanada Pipelines LTD
44220 Albian Voyanton Board

11339 Albion Vaughan Road Kleinburg, Ontario ON L0J 1C0

Order No: 20200206257

 Generator No:
 ON9514807
 PO Box No:

 Status:
 Country:

Approval Years: 2010 Choice of Contact:
Contam. Facility: Co Admin:
MHSW Facility: Phone No Admin:

Distance (m)

(m)

SIC Code: 486210

SIC Description: Pipeline Transportation of Natural Gas

Detail(s)

Waste Class: 243
Waste Class Desc: PCBS

Waste Class: 134

Waste Class Desc: SULPHIDE-CONTAINING WASTES

Waste Class: 123

Waste Class Desc: ALKALINE PHOSPHATES

Waste Class: 222

Waste Class Desc: HEAVY FUELS

Waste Class: 112

Waste Class Desc: ACID WASTE - HEAVY METALS

Waste Class: 241

Waste Class Desc: HALOGENATED SOLVENTS

Waste Class: 114

Waste Class Desc: OTHER INORGANIC ACID WASTES

Waste Class: 269

Waste Class Desc: NON-HALOGENATED PESTICIDES

Waste Class: 148

Waste Class Desc: INORGANIC LABORATORY CHEMICALS

Waste Class: 268
Waste Class Desc: AMINES

Waste Class: 213

Waste Class Desc: PETROLEUM DISTILLATES

Waste Class: 251

Waste Class Desc: OIL SKIMMINGS & SLUDGES

Waste Class: 331

Waste Class Desc: WASTE COMPRESSED GASES

Waste Class: 263

Waste Class Desc: ORGANIC LABORATORY CHEMICALS

Waste Class: 212

Waste Class Desc: ALIPHATIC SOLVENTS

Waste Class: 267

Elev/Diff Site DB Map Key Number of Direction/

Waste Class Desc: ORGANIC ACIDS

Waste Class: 146

Records

Waste Class Desc: OTHER SPECIFIED INORGANICS

Distance (m)

(m)

Waste Class: 252

Waste Class Desc: WASTE OILS & LUBRICANTS

Waste Class:

Waste Class Desc: ALKALINE WASTES - HEAVY METALS

Waste Class:

AROMATIC SOLVENTS Waste Class Desc:

Waste Class:

PAINT/PIGMENT/COATING RESIDUES Waste Class Desc:

Waste Class:

LIGHT FUELS Waste Class Desc:

Waste Class: 232

Waste Class Desc: POLYMERIC RESINS

Waste Class: 262

Waste Class Desc: **DETERGENTS/SOAPS**

Waste Class:

Waste Class Desc: HALOGENATED PESTICIDES

225.1/-9.84 TANK TRUCK TRANSPORT INC. 203 19 of 63 ESE/207.3

11339 ALBION VAUGHAN LINE

GEN

GEN

Order No: 20200206257

VAUGHAN ON

ON0169705 Generator No: PO Box No: Status:

Country:

Approval Years: 2010 Choice of Contact: Contam. Facility: Co Admin: Phone No Admin: MHSW Facility:

SIC Code: 484221, 484222, 484231

SIC Description: Bulk Liquids Trucking Local, Dry Bulk Materials Trucking Local, Bulk Liquids Trucking Long Distance

Detail(s)

Waste Class: 263

Waste Class Desc: ORGANIC LABORATORY CHEMICALS

Waste Class:

Waste Class Desc: WASTE OILS & LUBRICANTS

203 20 of 63 ESE/207.3 225.1 / -9.84 **Bulk Transfer Systems Inc**

11339 Albion Vaughan Line

Kleiburg ON L0J 1C0

Generator No: ON4242686 PO Box No: Status: Country:

Approval Years: 2010 Choice of Contact: Contam. Facility: Co Admin: MHSW Facility: Phone No Admin:

SIC Code: 484232

Dry Bulk Materials Trucking Long Distance SIC Description:

Detail(s)

Number of Direction/ Elev/Diff Site DB Map Key Records Distance (m) 252 Waste Class: Waste Class Desc: WASTE OILS & LUBRICANTS 203 21 of 63 ESE/207.3 225.1 / -9.84 Best Choice Express & Delivery, Ltd **GEN** 11339 Albion Vaughan Road Kleinburg ON L0J 1C0 ON5280772 Generator No: PO Box No: Status: Country: Approval Years: 2010 Choice of Contact: Contam. Facility: Co Admin: MHSW Facility: Phone No Admin: 484110 SIC Code: SIC Description: General Freight Trucking Local Detail(s) Waste Class: 252 Waste Class Desc: WASTE OILS & LUBRICANTS 203 22 of 63 ESE/207.3 225.1 / -9.84 National Helicopters Inc. **GEN** 11339 Albion Vaughan Road Kleinburg ON L0J 1C0 Generator No: ON5662739 PO Box No: Status: Country: Approval Years: 2010 Choice of Contact: Contam. Facility: Co Admin: MHSW Facility: Phone No Admin: 481214, 481215 SIC Code: SIC Description: Non-Scheduled Chartered Air Transportation, Non-Scheduled Specialty Flying Services Detail(s) Waste Class: 252 Waste Class Desc: WASTE OILS & LUBRICANTS 225.1 / -9.84 203 23 of 63 ESE/207.3 **Bulk Transfer Systems Inc GEN** 11339 Albion Vaughan Line Kleiburg ON L0J 1C0 ON4242686 PO Box No: Generator No: Country: Status: Approval Years: 2011 Choice of Contact: Contam. Facility: Co Admin: MHSW Facility: Phone No Admin: 484232 SIC Code: SIC Description: Dry Bulk Materials Trucking Long Distance Detail(s) 252 Waste Class: Waste Class Desc: WASTE OILS & LUBRICANTS 203 24 of 63 ESE/207.3 225.1 / -9.84 TransCanada Pipelines LTD **GEN** 11339 Albion Vaughan Road Kleinburg, Ontario ON L0J 1C0 ON9514807 PO Box No:

Country:

Order No: 20200206257

Status:

Generator No:

Map Key Number of Direction/ Elev/Diff Site DB
Records Distance (m) (m)

Approval Years: 2011 Choice of Contact:

Contam. Facility: Co Admin: MHSW Facility: Phone No Admin:

SIC Code: 486210

SIC Description: Pipeline Transportation of Natural Gas

Detail(s)

Waste Class: 148

Waste Class Desc: INORGANIC LABORATORY CHEMICALS

Waste Class: 267

Waste Class Desc: ORGANIC ACIDS

Waste Class: 262

Waste Class Desc: DETERGENTS/SOAPS

Waste Class: 222

Waste Class Desc: HEAVY FUELS

Waste Class: 146

Waste Class Desc: OTHER SPECIFIED INORGANICS

Waste Class: 211

Waste Class Desc: AROMATIC SOLVENTS

Waste Class: 263

Waste Class Desc: ORGANIC LABORATORY CHEMICALS

Waste Class: 212

Waste Class Desc: ALIPHATIC SOLVENTS

Waste Class: 114

Waste Class Desc: OTHER INORGANIC ACID WASTES

Waste Class: 252

Waste Class Desc: WASTE OILS & LUBRICANTS

Waste Class: 134

Waste Class Desc: SULPHIDE-CONTAINING WASTES

Waste Class: 242

Waste Class Desc: HALOGENATED PESTICIDES

Waste Class: 221

Waste Class Desc: LIGHT FUELS

Waste Class: 251

Waste Class Desc: OIL SKIMMINGS & SLUDGES

Waste Class: 331

Waste Class Desc: WASTE COMPRESSED GASES

Waste Class: 241

Waste Class Desc: HALOGENATED SOLVENTS

Waste Class: 145

Waste Class Desc: PAINT/PIGMENT/COATING RESIDUES

Waste Class: 213

Waste Class Desc: PETROLEUM DISTILLATES

Waste Class: 112

Waste Class Desc: ACID WASTE - HEAVY METALS

Order No: 20200206257

Elev/Diff Site DB Map Key Number of Direction/ Records Distance (m) 269 Waste Class: Waste Class Desc: NON-HALOGENATED PESTICIDES Waste Class: Waste Class Desc: ALKALINE WASTES - HEAVY METALS Waste Class: Waste Class Desc: **AMINES** Waste Class: 232 Waste Class Desc: POLYMERIC RESINS Waste Class: 123 Waste Class Desc: ALKALINE PHOSPHATES Waste Class: 243 Waste Class Desc: **PCBS** 203 25 of 63 ESE/207.3 225.1 / -9.84 National Helicopters Inc. **GEN** 11339 Albion Vaughan Road Kleinburg ON L0J 1C0 ON5662739 Generator No: PO Box No: Status: Country: Approval Years: 2011 Choice of Contact: Contam. Facility: Co Admin: MHSW Facility: Phone No Admin: 481214, 481215 SIC Code: Non-Scheduled Chartered Air Transportation, Non-Scheduled Specialty Flying Services SIC Description: Detail(s) Waste Class: 252 Waste Class Desc: WASTE OILS & LUBRICANTS 203 26 of 63 ESE/207.3 225.1 / -9.84 TANK TRUCK TRANSPORT INC. **GEN** 11339 ALBION VAUGHAN LINE **VAUGHAN ON** ON0169705 Generator No: PO Box No: Country: Status: Approval Years: 2011 Choice of Contact: Co Admin: Contam. Facility: MHSW Facility: Phone No Admin: 484221, 484222, 484231 SIC Code: SIC Description: Bulk Liquids Trucking Local, Dry Bulk Materials Trucking Local, Bulk Liquids Trucking Long Distance Detail(s) Waste Class: Waste Class Desc: ORGANIC LABORATORY CHEMICALS Waste Class: 252 WASTE OILS & LUBRICANTS Waste Class Desc: 203 27 of 63 ESE/207.3 225.1 / -9.84 Best Choice Express & Delivery, Ltd **GEN** 11339 Albion Vaughan Road Kleinburg ON L0J 1C0

PO Box No:

Choice of Contact:

Order No: 20200206257

Country:

ON5280772

2011

Status:

Generator No:

Approval Years:

Number of Direction/ Elev/Diff Site DB Map Key

Co Admin:

Phone No Admin:

Contam. Facility:

Distance (m)

MHSW Facility: 484110 SIC Code:

SIC Description: General Freight Trucking Local

Detail(s)

252 Waste Class:

Records

Waste Class Desc: WASTE OILS & LUBRICANTS

203 28 of 63 ESE/207.3 225.1 / -9.84 **BULK TRANSFER SYSTEMS INC**

(m)

11339 ALBION VAUGHAN RDRR 1 **KLEINBURG ON LOJ 1CO**

FST

FST

FST

Order No: 20200206257

Instance No: 11502331 Cont Name:

Instance Type: FS Liquid Fuel Tank

Fuel Type: Diesel Status: Active 22700 Capacity: Tank Material: Steel

Corrosion Protection: Sacrificial anode Single Wall UST Tank Type:

Install Year: 1990

29 of 63

Fuels Safety Private Fuel Outlet - Self Serve Parent Facility Type:

ESE/207.3

Facility Type: FS Liquid Fuel Tank

225.1/-9.84

BULK TRANSFER SYSTEMS INC 11339 ALBION VAUGHAN RDRR 1

KLEINBURG ON L0J 1C0

Instance No: 10815624

Cont Name:

203

FS Liquid Fuel Tank Instance Type:

Gasoline Fuel Type: Status: Active 22700 Capacity: Tank Material: Steel

Sacrificial anode **Corrosion Protection:** Single Wall UST Tank Type:

Install Year: 1990

30 of 63

Fuels Safety Private Fuel Outlet - Self Serve Parent Facility Type:

Facility Type: FS Liquid Fuel Tank

ESE/207.3 225.1 / -9.84 **BULK TRANSFER SYSTEMS INC**

11339 ALBION VAUGHAN RDRR 1 **KLEINBURG ON LOJ 1CO**

Instance No: 10815639

Cont Name:

203

Instance Type: FS Liquid Fuel Tank

Fuel Type: Diesel Status: Active 45400 Capacity: Tank Material: Steel

Corrosion Protection: Sacrificial anode Tank Type: Single Wall UST

1990 Install Year:

Parent Facility Type: Fuels Safety Private Fuel Outlet - Self Serve

Facility Type: FS Liquid Fuel Tank Map Key Number of Direction/ Elev/Diff Site DB
Records Distance (m) (m)

203 31 of 63 ESE/207.3 225.1 / -9.84 TransCanada Pipelines LTD

11339 Albion Vaughan Road Kleinburg, Ontario ON L0J 1C0

Generator No: ON9514807 PO Box No: Status: Country:

Approval Years: 2012 Choice of Contact:
Contam. Facility: Co Admin:
MHSW Facility: Phone No Admin:

SIC Code: 486210

SIC Description: Pipeline Transportation of Natural Gas

Detail(s)

Waste Class: 269

Waste Class Desc: NON-HALOGENATED PESTICIDES

Waste Class: 112

Waste Class Desc: ACID WASTE - HEAVY METALS

Waste Class: 212

Waste Class Desc: ALIPHATIC SOLVENTS

Waste Class: 221

Waste Class Desc: LIGHT FUELS

Waste Class: 251

Waste Class Desc: OIL SKIMMINGS & SLUDGES

Waste Class: 211

Waste Class Desc: AROMATIC SOLVENTS

Waste Class: 121

Waste Class Desc: ALKALINE WASTES - HEAVY METALS

Waste Class: 222

Waste Class Desc: HEAVY FUELS

Waste Class: 134

Waste Class Desc: SULPHIDE-CONTAINING WASTES

Waste Class: 213

Waste Class Desc: PETROLEUM DISTILLATES

Waste Class: 243
Waste Class Desc: PCBS

Waste Class: 262

Waste Class Desc: DETERGENTS/SOAPS

Waste Class: 232

Waste Class Desc: POLYMERIC RESINS

Waste Class: 331

Waste Class Desc: WASTE COMPRESSED GASES

Waste Class: 114

Waste Class Desc: OTHER INORGANIC ACID WASTES

Waste Class: 148

Waste Class Desc: INORGANIC LABORATORY CHEMICALS

Waste Class: 146

GEN

Map KeyNumber of
RecordsDirection/
Distance (m)Elev/Diff
(m)SiteDB

Waste Class Desc: OTHER SPECIFIED INORGANICS

Waste Class: 268
Waste Class Desc: AMINES

Waste Class: 241

Waste Class Desc: HALOGENATED SOLVENTS

Waste Class: 145

Waste Class Desc: PAINT/PIGMENT/COATING RESIDUES

Waste Class: 267

Waste Class Desc: ORGANIC ACIDS

Waste Class: 242

Waste Class Desc: HALOGENATED PESTICIDES

Waste Class: 123

Waste Class Desc: ALKALINE PHOSPHATES

Waste Class: 252

Waste Class Desc: WASTE OILS & LUBRICANTS

Waste Class: 263

Waste Class Desc: ORGANIC LABORATORY CHEMICALS

203 32 of 63 ESE/207.3 225.1/-9.84 National Helicopters Inc.

41230 Albien Voumber Board GEN

11339 Albion Vaughan Road Kleinburg ON L0J 1C0

Generator No: ON5662739 PO Box No: Status: Country:

Approval Years: 2012 Choice of Contact:
Contam. Facility: Co Admin:
MHSW Facility: Phone No Admin:

SIC Code: 481214, 481215

SIC Description: Non-Scheduled Chartered Air Transportation, Non-Scheduled Specialty Flying Services

Detail(s)

Waste Class: 252

Waste Class Desc: WASTE OILS & LUBRICANTS

203 33 of 63 ESE/207.3 225.1 / -9.84 Bulk Transfer Systems Inc

11339 Albion Vaughan Line

Order No: 20200206257

Kleiburg ON L0J 1C0

 Generator No:
 ON4242686
 PO Box No:

 Status:
 Country:

Approval Years: 2012 Choice of Contact:
Contam. Facility: Co Admin:
MHSW Facility: Phone No Admin:

SIC Code: 484232

SIC Description: Dry Bulk Materials Trucking Long Distance

Detail(s)

Waste Class: 252

Waste Class Desc: WASTE OILS & LUBRICANTS

203 34 of 63 ESE/207.3 225.1 / -9.84 TANK TRUCK TRANSPORT INC.
11339 ALBION VAUGHAN LINE GEN

Records Distance (m) (m)

VAUGHAN ON L0J 1C0

Generator No: ON0169705 PO Box No: Status: Country:

Approval Years: 2012 Choice of Contact:
Contam. Facility: Co Admin:
MHSW Facility: Phone No Admin:

SIC Code: 484221, 484222, 484231

SIC Description: Bulk Liquids Trucking Local, Dry Bulk Materials Trucking Local, Bulk Liquids Trucking Long Distance

Detail(s)

Waste Class: 263

Waste Class Desc: ORGANIC LABORATORY CHEMICALS

Waste Class: 252

Waste Class Desc: WASTE OILS & LUBRICANTS

203 35 of 63 ESE/207.3 225.1/-9.84 Best Choice Express & Delivery, Ltd

GEN

11339 Albion Vaughan Road

Kleinburg ON LOJ 1C0

 Generator No:
 ON5280772
 PO Box No:

 Status:
 Country:

Approval Years: 2012 Choice of Contact:
Contam. Facility: Co Admin:
MHSW Facility: Phone No Admin:

SIC Code: 484110

SIC Description: General Freight Trucking Local

Detail(s)

Waste Class: 252

Waste Class Desc: WASTE OILS & LUBRICANTS

203 36 of 63 ESE/207.3 225.1/-9.84 Best Choice Express & Delivery, Ltd

11339 Albion Vaughan Road

Kleinburg ON

 Generator No:
 ON5280772
 PO Box No:

 Status:
 Country:

Approval Years: 2013 Choice of Contact:
Contam. Facility: Co Admin:
MHSW Facility: Phone No Admin:

SIC Code: 484110

SIC Description: GENERAL FREIGHT TRUCKING, LOCAL

Detail(s)

Waste Class: 252

Waste Class Desc: WASTE OILS & LUBRICANTS

203 37 of 63 ESE/207.3 225.1/-9.84 TANK TRUCK TRANSPORT INC.

11339 ALBION VAUGHAN LINE

Order No: 20200206257

VAUGHAN ON

Generator No: ON0169705 PO Box No: Status: Country:

Approval Years: 2013 Choice of Contact:

Contam. Facility: Co Admin:

Records Distance (m) (m)

484221, 484222, 484231

MHSW Facility: Phone No Admin:

SIC Description: BULK LIQUIDS TRUCKING, LOCAL, DRY BULK MATERIALS TRUCKING, LOCAL, BULK LIQUIDS TRUCKING,

LONG DISTANCE

Detail(s)

SIC Code:

Waste Class: 252

Waste Class Desc: WASTE OILS & LUBRICANTS

Waste Class: 263

Waste Class Desc: ORGANIC LABORATORY CHEMICALS

203 38 of 63 ESE/207.3 225.1 / -9.84 TransCanada Pipelines LTD

11339 Albion Vaughan Road

GEN

Order No: 20200206257

Kleinburg, Ontario ON

Generator No: ON9514807 PO Box No:

Status: Country:

Approval Years: 2013 Choice of Contact:
Contam. Facility: Co Admin:
MHSW Facility: Phone No Admin:

SIC Code: 486210

SIC Description: PIPELINE TRANSPORTATION OF NATURAL GAS

Detail(s)

Waste Class: 252

Waste Class Desc: WASTE OILS & LUBRICANTS

Waste Class: 145

Waste Class Desc: PAINT/PIGMENT/COATING RESIDUES

Waste Class: 221

Waste Class Desc: LIGHT FUELS

Waste Class: 114

Waste Class Desc: OTHER INORGANIC ACID WASTES

Waste Class: 222

Waste Class Desc: HEAVY FUELS

Waste Class: 121

Waste Class Desc: ALKALINE WASTES - HEAVY METALS

Waste Class: 232

Waste Class Desc: POLYMERIC RESINS

Waste Class: 146

Waste Class Desc: OTHER SPECIFIED INORGANICS

Waste Class: 134

Waste Class Desc: SULPHIDE-CONTAINING WASTES

Waste Class: 148

Waste Class Desc: INORGANIC LABORATORY CHEMICALS

Waste Class: 241

Waste Class Desc: HALOGENATED SOLVENTS

Waste Class: 267

Waste Class Desc: ORGANIC ACIDS

Elev/Diff Site DB Map Key Number of Direction/ Records Distance (m) 212 Waste Class: Waste Class Desc: ALIPHATIC SOLVENTS Waste Class: Waste Class Desc: HALOGENATED PESTICIDES Waste Class: Waste Class Desc: **AMINES** Waste Class: 211 Waste Class Desc: AROMATIC SOLVENTS Waste Class: 331 Waste Class Desc: WASTE COMPRESSED GASES Waste Class: 262 Waste Class Desc: **DETERGENTS/SOAPS** Waste Class: 263 Waste Class Desc: ORGANIC LABORATORY CHEMICALS Waste Class: Waste Class Desc: NON-HALOGENATED PESTICIDES Waste Class: 243 **PCBS** Waste Class Desc: Waste Class: ACID WASTE - HEAVY METALS Waste Class Desc: Waste Class: 213 PETROLEUM DISTILLATES Waste Class Desc: Waste Class: 123 Waste Class Desc: ALKALINE PHOSPHATES Waste Class: Waste Class Desc: OIL SKIMMINGS & SLUDGES 203 39 of 63 225.1 / -9.84 **Bulk Transfer Systems Inc** ESE/207.3 **GEN** 11339 Albion Vaughan Line Kleiburg ON ON4242686 Generator No: PO Box No: Status: Country: Choice of Contact: Approval Years: 2013 Contam. Facility: Co Admin: Phone No Admin: MHSW Facility: 484232 SIC Code: SIC Description: Detail(s) Waste Class: 252 Waste Class Desc: WASTE OILS & LUBRICANTS Waste Class: 213 Waste Class Desc: PETROLEUM DISTILLATES

203 40 of 63 ESE/207.3 225.1 / -9.84

National Helicopters Inc. 11339 Albion Vaughan Road

Kleinburg ON

Order No: 20200206257

Number of Direction/ Elev/Diff Site DB Map Key

Records Distance (m) (m)

Generator No: Status:

ON5662739 PO Box No: Country:

Approval Years:

2013

Contam. Facility: MHSW Facility:

Choice of Contact: Co Admin: Phone No Admin:

481214, 481215 SIC Code:

SIC Description: NON-SCHEDULED CHARTERED AIR TRANSPORTATION, NON-SCHEDULED SPECIALTY FLYING SERVICES

Detail(s)

Waste Class: 252

Waste Class Desc: WASTE OILS & LUBRICANTS

203 41 of 63 ESE/207.3 225.1 / -9.84 TITAN DISPOSAL LTD. **EASR** 11339 ALBION VAUGHAN RD

KLEINBURG ON LOJ 1C0

R-004-3579119123 Approval No: SWP Area Name: Toronto REGISTERED MOE District: York-Durham Status: 2016-03-31 **KLEINBURG** Date: Municipality: Record Type: **EASR** Latitude: 43.84388889 Link Source: **MOFA** Longitude: -79.62805556

Project Type: Full Address:

Approval Type: **EASR-Waste Management System**

Waste Management System

Full PDF Link: http://www.accessenvironment.ene.gov.on.ca/AEWeb/ae/ViewDocument.action?documentRefID=2020888

203 42 of 63 ESE/207.3 225.1/-9.84 Best Choice Express & Delivery, Ltd

11339 Albion Vaughan Road

GEN

Order No: 20200206257

Kleinburg ON L0J1C0

Geometry X:

Geometry Y:

Generator No: ON5280772 PO Box No:

Status: Country: Canada 2016 Choice of Contact: CO_OFFICIAL Approval Years: Anthony Wan Contam. Facility: No Co Admin: 905-893-0030 Ext.307 MHSW Facility: No Phone No Admin:

484110 SIC Code:

SIC Description: GENERAL FREIGHT TRUCKING, LOCAL

Detail(s)

Waste Class: 252

Waste Class Desc: WASTE OILS & LUBRICANTS

ESE/207.3 225.1 / -9.84 National Helicopters Inc. 203 43 of 63 **GEN**

11339 Albion Vaughan Road Kleinburg ON L0J 1C0

Generator No: ON5662739 PO Box No:

Status: Country: Canada 2016 Choice of Contact: Approval Years: CO OFFICIAL Contam. Facility: Nο Co Admin: Andrew Dunt MHSW Facility: No Phone No Admin: 905-893-2727 Ext.

SIC Code: 481214, 481215

SIC Description: NON-SCHEDULED CHARTERED AIR TRANSPORTATION, NON-SCHEDULED SPECIALTY FLYING SERVICES

Detail(s)

Waste Class: 252

Waste Class Desc: WASTE OILS & LUBRICANTS

Records Distance (m) (m)

203 44 of 63 ESE/207.3 225.1 / -9.84 TransCanada Pipelines LTD 11339 Albion Vaughan Road GEN

Kleinburg, Ontario ON L0J 1C0

Order No: 20200206257

Generator No: ON9514807 PO Box No:

Status:Country:CanadaApproval Years:2016Choice of Contact:CO_OFFICIALContam. Facility:NoCo Admin:Ken LangerMHSW Facility:NoPhone No Admin:905-951-4340 Ext.

SIC Code: 486210

SIC Description: PIPELINE TRANSPORTATION OF NATURAL GAS

Detail(s)

Waste Class: 148

Waste Class Desc: INORGANIC LABORATORY CHEMICALS

Waste Class: 213

Waste Class Desc: PETROLEUM DISTILLATES

Waste Class: 134

Waste Class Desc: SULPHIDE-CONTAINING WASTES

Waste Class: 267

Waste Class Desc: ORGANIC ACIDS

Waste Class: 252

Waste Class Desc: WASTE OILS & LUBRICANTS

Waste Class: 269

Waste Class Desc: NON-HALOGENATED PESTICIDES

Waste Class: 241

Waste Class Desc: HALOGENATED SOLVENTS

Waste Class: 112

Waste Class Desc: ACID WASTE - HEAVY METALS

Waste Class: 242

Waste Class Desc: HALOGENATED PESTICIDES

Waste Class: 251

Waste Class Desc: OIL SKIMMINGS & SLUDGES

Waste Class: 123

Waste Class Desc: ALKALINE PHOSPHATES

Waste Class: 145

Waste Class Desc: PAINT/PIGMENT/COATING RESIDUES

Waste Class: 268
Waste Class Desc: AMINES

Waste Class: 243
Waste Class Desc: PCBS

Waste Class: 262

Waste Class Desc: DETERGENTS/SOAPS

Waste Class: 146

Waste Class Desc: OTHER SPECIFIED INORGANICS

Waste Class: 263

Records Distance (m) (m)

Waste Class Desc: ORGANIC LABORATORY CHEMICALS

Waste Class: 232

Waste Class Desc: POLYMERIC RESINS

Waste Class: 121

Waste Class Desc: ALKALINE WASTES - HEAVY METALS

Waste Class: 222

Waste Class Desc: HEAVY FUELS

Waste Class: 212

Waste Class Desc: ALIPHATIC SOLVENTS

Waste Class: 33°

Waste Class Desc: WASTE COMPRESSED GASES

Waste Class: 114

Waste Class Desc: OTHER INORGANIC ACID WASTES

Waste Class: 211

Waste Class Desc: AROMATIC SOLVENTS

Waste Class: 221

Waste Class Desc: LIGHT FUELS

203 45 of 63 ESE/207.3 225.1/-9.84 TANK TRUCK TRANSPORT INC.

11339 ALBION VAUGHAN LINE VAUGHAN ON LOJ 1C0

VAUGHAN ON LOJ 10

 Generator No:
 ON0169705
 PO Box No:

 Status:
 Country:
 Canada

Approval Years: 2016 Choice of Contact: CO_OFFICIAL

Contam. Facility:NoCo Admin:MHSW Facility:NoPhone No Admin:

SIC Code: 484221, 484222, 484231
SIC Description: BULK LIQUIDS TRUCKING, LOCAL, DRY BULK MATERIALS TRUCKING, LOCAL, BULK LIQUIDS TRUCKING,

LONG DISTANCE

Detail(s)

Waste Class: 263

Waste Class Desc: ORGANIC LABORATORY CHEMICALS

Waste Class: 252

Waste Class Desc: WASTE OILS & LUBRICANTS

203 46 of 63 ESE/207.3 225.1 / -9.84 Best Choice Express & Delivery, Ltd 11339 Albion Vaughan Road GEN

Kleinburg ON L0J1C0

Order No: 20200206257

Generator No: ON5280772 PO Box No:

Status: Country: Canada

 Approval Years:
 2015
 Choice of Contact:
 CO_OFFICIAL

 Contam. Facility:
 No
 Co Admin:
 Anthony Wan

 MHSW Facility:
 No
 Phone No Admin:
 905-893-0030 Ext.307

SIC Code: 484110

SIC Description: GENERAL FREIGHT TRUCKING, LOCAL

Detail(s)

Waste Class: 252

Waste Class Desc: WASTE OILS & LUBRICANTS

Records Distance (m) (m)

203 47 of 63 ESE/207.3 225.1 / -9.84 TransCanada Pipelines LTD 11339 Albion Vaughan Road GEN

Kleinburg, Ontario ON L0J 1C0

Order No: 20200206257

Generator No: ON9514807 PO Box No:

 Status:
 Country:
 Canada

 Approval Years:
 2015
 Choice of Contact:
 CO_OFFICIAL

 Contam. Facility:
 No
 Co Admin:
 Ken Langer

 MHSW Facility:
 No
 Phone No Admin:
 905-832-7325 Ext.

SIC Code: 486210

SIC Description: PIPELINE TRANSPORTATION OF NATURAL GAS

Detail(s)

Waste Class: 263

Waste Class Desc: ORGANIC LABORATORY CHEMICALS

Waste Class: 262

Waste Class Desc: DETERGENTS/SOAPS

Waste Class: 268
Waste Class Desc: AMINES

Waste Class: 213

Waste Class Desc: PETROLEUM DISTILLATES

Waste Class: 241

Waste Class Desc: HALOGENATED SOLVENTS

Waste Class: 121

Waste Class Desc: ALKALINE WASTES - HEAVY METALS

Waste Class: 252

Waste Class Desc: WASTE OILS & LUBRICANTS

Waste Class: 211

Waste Class Desc: AROMATIC SOLVENTS

Waste Class: 222

Waste Class Desc: HEAVY FUELS

Waste Class: 269

Waste Class Desc: NON-HALOGENATED PESTICIDES

Waste Class: 243
Waste Class Desc: PCBS

Waste Class: 221

Waste Class Desc: LIGHT FUELS

Waste Class: 331

Waste Class Desc: WASTE COMPRESSED GASES

Waste Class: 134

Waste Class Desc: SULPHIDE-CONTAINING WASTES

Waste Class: 123

Waste Class Desc: ALKALINE PHOSPHATES

Waste Class: 145

Waste Class Desc: PAINT/PIGMENT/COATING RESIDUES

Waste Class: 148

Records Distance (m) (m)

Waste Class Desc: INORGANIC LABORATORY CHEMICALS

Waste Class: 267

Waste Class Desc: ORGANIC ACIDS

Waste Class: 146

Waste Class Desc: OTHER SPECIFIED INORGANICS

Waste Class: 232

Waste Class Desc: POLYMERIC RESINS

Waste Class: 114

Waste Class Desc: OTHER INORGANIC ACID WASTES

Waste Class: 212

Waste Class Desc: ALIPHATIC SOLVENTS

Waste Class: 112

Waste Class Desc: ACID WASTE - HEAVY METALS

Waste Class: 251

Waste Class Desc: OIL SKIMMINGS & SLUDGES

Waste Class: 242

Waste Class Desc: HALOGENATED PESTICIDES

203 48 of 63 ESE/207.3 225.1/-9.84 TANK TRUCK TRANSPORT INC.

11339 ALBION VAUGHAN LINE

VAUGHAN ON LOJ 1CO

 Generator No:
 ON0169705
 PO Box No:

 Status:
 Country:
 Canada

 Approval Years:
 2015
 Choice of Contact:
 CO OFFICIAL

Approval Years:2015Choice of Contact:Contam. Facility:NoCo Admin:MHSW Facility:NoPhone No Admin:

SIC Code: 484221, 484222, 484231

SIC Description: BULK LIQUIDS TRUCKING, LOCAL, DRY BULK MATERIALS TRUCKING, LOCAL, BULK LIQUIDS TRUCKING,

LONG DISTANCE

Detail(s)

Waste Class: 263

Waste Class Desc: ORGANIC LABORATORY CHEMICALS

Waste Class: 252

Waste Class Desc: WASTE OILS & LUBRICANTS

203 49 of 63 ESE/207.3 225.1 / -9.84 National Helicopters Inc.
11339 Albion Vaughan Road GEN

Kleinburg ON L0J 1C0

Order No: 20200206257

Generator No: ON5662739 PO Box No:

Status: Country: Canada

Approval Years:2015Choice of Contact:CO_OFFICIALContam. Facility:NoCo Admin:Andrew DuntMHSW Facility:NoPhone No Admin:905-893-2727 Ext.

SIC Code: 481214, 481215

SIC Description: NON-SCHEDULED CHARTERED AIR TRANSPORTATION, NON-SCHEDULED SPECIALTY FLYING SERVICES

Detail(s)

Waste Class: 252

Waste Class Desc: WASTE OILS & LUBRICANTS

Elev/Diff Site DB Map Key Number of Direction/

225.1 / -9.84

(m)

TANK TRUCK TRANSPORT INC. 11339 ALBION VAUGHAN LINE

GEN

Order No: 20200206257

VAUGHAN ON LOJ 1CO

ON0169705 Generator No: PO Box No:

ESE/207.3

Distance (m)

Status: Country: Canada 2014 CO_OFFICIAL Choice of Contact: Approval Years:

Contam. Facility: No Co Admin: MHSW Facility: No Phone No Admin:

SIC Code: 484221, 484222, 484231

BULK LIQUIDS TRUCKING, LOCAL, DRY BULK MATERIALS TRUCKING, LOCAL, BULK LIQUIDS TRUCKING, SIC Description:

LONG DISTANCE

Detail(s)

203

Waste Class: 252

Records

50 of 63

Waste Class Desc: WASTE OILS & LUBRICANTS

Waste Class: 263

ORGANIC LABORATORY CHEMICALS Waste Class Desc:

203 51 of 63 ESE/207.3 225.1 / -9.84 TransCanada Pipelines LTD **GEN** 11339 Albion Vaughan Road

Kleinburg, Ontario ON L0J 1C0

Generator No: ON9514807 PO Box No:

Status: Country: Canada

CO_OFFICIAL Approval Years: 2014 Choice of Contact: No Ken Langer Contam. Facility: Co Admin: MHSW Facility: No Phone No Admin: 905-832-7325 Ext.

486210 SIC Code:

PIPELINE TRANSPORTATION OF NATURAL GAS SIC Description:

Detail(s)

Waste Class: 222

HEAVY FUELS Waste Class Desc:

Waste Class: 232

Waste Class Desc: POLYMERIC RESINS

Waste Class:

Waste Class Desc: OTHER INORGANIC ACID WASTES

Waste Class:

Waste Class Desc: ALKALINE WASTES - HEAVY METALS

Waste Class: 252

Waste Class Desc: WASTE OILS & LUBRICANTS

Waste Class:

Waste Class Desc: HALOGENATED SOLVENTS

Waste Class: 211

Waste Class Desc: AROMATIC SOLVENTS

Waste Class: 262

Waste Class Desc: **DETERGENTS/SOAPS**

Waste Class: Waste Class Desc: **AMINES**

DB Map Key Number of Direction/ Elev/Diff Site Records Distance (m)

(m)

145 Waste Class:

Waste Class Desc: PAINT/PIGMENT/COATING RESIDUES

Waste Class:

Waste Class Desc: INORGANIC LABORATORY CHEMICALS

Waste Class:

Waste Class Desc: ALKALINE PHOSPHATES

Waste Class: 242

HALOGENATED PESTICIDES Waste Class Desc:

Waste Class: 243 Waste Class Desc: **PCBS**

Waste Class: 213

Waste Class Desc: PETROLEUM DISTILLATES

Waste Class: 331

Waste Class Desc: WASTE COMPRESSED GASES

Waste Class:

OTHER SPECIFIED INORGANICS Waste Class Desc:

Waste Class: 221

LIGHT FUELS Waste Class Desc:

Waste Class: 267

ORGANIC ACIDS Waste Class Desc:

Waste Class: 134

SULPHIDE-CONTAINING WASTES Waste Class Desc:

Waste Class: 263

Waste Class Desc: ORGANIC LABORATORY CHEMICALS

Waste Class: 212

Waste Class Desc: ALIPHATIC SOLVENTS

Waste Class:

Waste Class Desc: **OIL SKIMMINGS & SLUDGES**

Waste Class:

ACID WASTE - HEAVY METALS Waste Class Desc:

Waste Class:

Waste Class Desc: NON-HALOGENATED PESTICIDES

203 52 of 63 ESE/207.3 225.1 / -9.84 National Helicopters Inc. **GEN**

11339 Albion Vaughan Road Kleinburg ON L0J 1C0

Order No: 20200206257

Generator No: ON5662739 PO Box No:

Country: Canada Status: Approval Years: 2014 Choice of Contact: CO OFFICIAL No Andrew Dunt Contam. Facility: Co Admin: MHSW Facility: 905-893-2727 Ext. No Phone No Admin:

SIC Code: 481214, 481215

SIC Description: NON-SCHEDULED CHARTERED AIR TRANSPORTATION, NON-SCHEDULED SPECIALTY FLYING SERVICES

Detail(s)

Waste Class: 252

WASTE OILS & LUBRICANTS Waste Class Desc:

Number of Direction/ Elev/Diff Site DB Map Key Records Distance (m) (m) ESE/207.3 225.1 / -9.84 Best Choice Express & Delivery, Ltd 203 53 of 63 **GEN** 11339 Albion Vaughan Road Kleinburg ON L0J1C0 ON5280772 Generator No: PO Box No: Status: Country: Canada CO_OFFICIAL 2014 Choice of Contact: Approval Years: Contam. Facility: No Co Admin: Anthony Wan 905-893-0030 Ext.307 MHSW Facility: No Phone No Admin: SIC Code: 484110 GENERAL FREIGHT TRUCKING, LOCAL SIC Description: Detail(s) Waste Class: 252 Waste Class Desc: WASTE OILS & LUBRICANTS 203 54 of 63 ESE/207.3 225.1 / -9.84 Best Choice Express & Delivery, Ltd Garage **GEN** 11339 Albion Vaughan Road Kleinburg ON L0J1C0 ON5280772 1213 Generator No: PO Box No: Status: Registered Country: Canada Choice of Contact: As of Dec 2018 Approval Years: Contam. Facility: Co Admin: Phone No Admin: MHSW Facility: SIC Code: SIC Description: Detail(s) Waste Class: 252 I Waste Class Desc: Waste crankcase oils and lubricants 203 55 of 63 ESE/207.3 225.1/-9.84 TransCanada Pipelines LTD **GEN** 11339 Albion Vaughan Road Kleinburg, Ontario ON L0J 1C0 ON9514807 Generator No: PO Box No: Registered Country: Canada Status: As of Dec 2018 Choice of Contact: Approval Years: Contam. Facility: Co Admin: MHSW Facility: Phone No Admin: SIC Code: SIC Description: Detail(s) Waste Class: 221 I Waste Class Desc: Light fuels

Waste Class: 252 L

56 of 63

Waste Class Desc: Waste crankcase oils and lubricants

TANK TRUCK TRANSPORT INC. 11339 ALBION VAUGHAN LINE

GEN

Order No: 20200206257

VAUGHAN ON LOJ 1CO

ON0169705 Generator No: PO Box No:

ESE/207.3

225.1 / -9.84

203

Direction/ Elev/Diff Site DB Map Key Number of Records Distance (m) (m)

Status: Registered Country: Canada

Contam. Facility: MHSW Facility: SIC Code: SIC Description:

Approval Years:

As of Jun 2017 Choice of Contact: Co Admin: Phone No Admin:

Detail(s)

Waste Class: 252 L

Waste Class Desc: Waste crankcase oils and lubricants

203 57 of 63 225.1 / -9.84 National Helicopters Inc. ESE/207.3 **GEN**

11339 Albion Vaughan Road Kleinburg ON L0J 1C0

ON5662739 Generator No: Registered Status: As of Dec 2018

Approval Years: Contam. Facility: MHSW Facility: SIC Code: SIC Description:

Country: Canada Choice of Contact:

Co Admin: Phone No Admin:

PO Box No:

Detail(s)

Waste Class:

Waste Class Desc: Waste crankcase oils and lubricants

203 58 of 63 ESE/207.3 225.1 / -9.84 11339 Albion Vaughan Road **EHS**

Kleinburg ON L0J 1C0

20180821202 Order No: Nearest Intersection: Municipality: Status:

Report Type: **Custom Report** Client Prov/State: ON Search Radius (km): Report Date: 28-AUG-18 .25

Date Received: 21-AUG-18 X: -79.694016 Y: 43.850875 Previous Site Name:

Lot/Building Size: Additional Info Ordered:

> 203 59 of 63 ESE/207.3 225.1 / -9.84 2030863 ONTARIO INC. **PES** 11339 ALBION VAUGHAN RD

> > Operator Box:

Operator No:

Operator Type:

Oper Area Code:

Oper Phone No:

Oper Concession: Operator Region:

Operator District: **Operator County:**

Order No: 20200206257

Operator Ext:

Operator Lot:

Operator Class:

KLEINBURG ON LOJ 1CO

Licence No: L-240-7035867869

Status: Active 2019-11-25 Approval Date: Report Source: **PEST-Operator** Licence Type: Operator

Licence Type Code: Licence Class: Licence Control:

Detail Licence No:

Latitude: 43.85111111

Longitude: -79.69638889 Lot: Concession:

Op Municipality: Region: Post Office Box: MOE District: York-Durham District:

County: SWP Area Name: Toronto

Number of Direction/ Elev/Diff Site DB Map Key (m)

Records Distance (m)

Trade Name: PDF Link: http://www.accessenvironment.ene.gov.on.ca/AEWeb/ae/ViewDocument.action?documentRefID=2195061

203 60 of 63 ESE/207.3 225.1 / -9.84 11339 Albion Vaughan Road **EHS** Kleinburg ON L0J 1C0

20181123056 Order No:

Status: С

Standard Report Report Type: Report Date: 29-NOV-18 Date Received: 23-NOV-18

Previous Site Name: Lot/Building Size:

Additional Info Ordered: City Directory Client Prov/State: ON Search Radius (km): .25 -79.694154 X:

Nearest Intersection:

Municipality:

Y: 43.850818

203 61 of 63 ESE/207.3 225.1 / -9.84 Best Choice Express & Delivery, Ltd Garage

GEN

Order No: 20200206257

11339 Albion Vaughan Road Kleinburg ON L0J1C0

Generator No: ON5280772 PO Box No: 1213 Registered Country: Canada Status: Approval Years: As of Oct 2019 Choice of Contact:

Contam. Facility: MHSW Facility: SIC Code: SIC Description:

Co Admin: Phone No Admin:

Detail(s)

252 L Waste Class:

Waste Class Desc: Waste crankcase oils and lubricants

203 62 of 63 ESE/207.3 225.1 / -9.84 TransCanada Pipelines LTD **GEN**

11339 Albion Vaughan Road Kleinburg, Ontario ON L0J 1C0

ON9514807 Generator No: Registered Status:

Approval Years: As of Oct 2019 Contam. Facility: MHSW Facility:

SIC Code:

PO Box No: Country: Canada

Choice of Contact: Co Admin: Phone No Admin:

Detail(s)

SIC Description:

Waste Class:

Waste crankcase oils and lubricants Waste Class Desc:

Waste Class: 221 I Waste Class Desc: Light fuels

203 63 of 63 ESE/207.3 225.1 / -9.84 National Helicopters Inc. **GEN** 11339 Albion Vaughan Road

Kleinburg ON L0J 1C0

Generator No: ON5662739 PO Box No:

Country: Registered Canada Status: Approval Years: As of Oct 2019 Choice of Contact:

Number of Direction/ Elev/Diff Site DB Map Key

Records Distance (m) (m)

Contam. Facility: MHSW Facility: SIC Code: SIC Description:

Co Admin: Phone No Admin:

Detail(s)

252 L Waste Class:

Waste Class Desc: Waste crankcase oils and lubricants

204 1 of 1 SE/83.8 224.9 / -10.05 **WWIS BOLTON ON**

7212292 Well ID: Data Entry Status:

Construction Date: Primary Water Use: Monitoring

Sec. Water Use: Final Well Status: **Observation Wells**

Water Type: Casing Material:

Audit No: Z182794 A158445 Tag:

Construction Method: Elevation (m): Elevation Reliability: Depth to Bedrock: Well Depth:

Overburden/Bedrock: Pump Rate: Static Water Level:

Flowing (Y/N): Flow Rate: Clear/Cloudy:

Data Src:

Date Received: 12/2/2013 Selected Flag: Yes

Abandonment Rec: Contractor:

Form Version: Owner:

Street Name: ALBION VAUGHAN ROAD & HWY 50

County:

CALEDON TOWN (ALBION) Municipality:

7472

Site Info: Lot: Concession: Concession Name: Easting NAD83: Northing NAD83:

Zone:

UTM Reliability:

Bore Hole Information

1004659818 226.235626 Bore Hole ID: Elevation:

DP2BR: Spatial Status: Code OB: Code OB Desc: Open Hole: Cluster Kind:

Date Completed: 6/12/2013

Remarks: Elevrc Desc:

Location Source Date:

Improvement Location Source: Improvement Location Method: **Source Revision Comment:**

Supplier Comment:

Elevrc:

Zone: 17 East83: 604840 North83: 4855812 Org CS: UTM83 **UTMRC**: 4

UTMRC Desc: margin of error: 30 m - 100 m

Order No: 20200206257

Location Method:

Overburden and Bedrock

Materials Interval

Formation ID: 1004996616

Layer: Color: 6 General Color: **BROWN** Mat1: FILL Most Common Material:

Mat2:

Map Key Number of Direction/ Elev/Diff Site DB
Records Distance (m) (m)

Other Materials:

Mat3:79Other Materials:PACKEDFormation Top Depth:0Formation End Depth:1.5Formation End Depth UOM:m

Overburden and Bedrock

Materials Interval

Formation ID: 1004996617

 Layer:
 2

 Color:
 6

 General Color:
 BROWN

 Mat1:
 06

 Most Common Material:
 SILT

 Mat2:
 05

 Other Materials:
 CLAY

 Mat3:
 11

Other Materials: GRAVEL
Formation Top Depth: 1.5
Formation End Depth: 7.6
Formation End Depth UOM: m

Annular Space/Abandonment

Sealing Record

Plug ID: 1004996624

 Layer:
 1

 Plug From:
 0

 Plug To:
 4.6

 Plug Depth UOM:
 m

Annular Space/Abandonment

Sealing Record

Plug ID: 1004996625

 Layer:
 2

 Plug From:
 4.6

 Plug To:
 7.6

 Plug Depth UOM:
 m

Method of Construction & Well

<u>Use</u>

Method Construction ID:
Method Construction Code:
Method Construction:

6
Boring

Other Method Construction:

Pipe Information

Pipe ID: 1004996615

Casing No:

Comment: Alt Name:

Construction Record - Casing

Casing ID: 1004996620

Layer: 1

Мар Кеу	Number Records		Direction/ Distance (m)	Elev/Diff (m)	Site		DB
Material: Open Hole or Depth From: Depth To: Casing Diame Casing Depth	eter: eter UOM:		5 PLASTIC 0 4.6 5.2 cm m				
Construction	Record - S	<u>Screen</u>					
Screen ID: Layer: Slot: Screen Top Do Screen End D Screen Materi Screen Depth Screen Diame Screen Diame	epth: ial: UOM: eter UOM:		1004996621 1 10 4.6 7.6 5 m cm 6.4				
Hole Diameter	<u>r</u>						
Hole ID: Diameter: Depth From: Depth To: Hole Depth UG Hole Diametel			1004996618 15 0 7.6 m cm				
205	1 of 1		SE/106.2	225.5 / -9.44	1544216 Ontario Ltd.		ECA
					Caledon ON M9V 1A1		
Approval No: Approval Date Status: Record Type: Link Source: SWP Area Nai Approval Type Project Type: Address:	me: e:	8503-9KI 2014-06- Approved ECA IDS Toronto	05			Halton-Peel -79.695889 43.847716999999996	
Full Address: Full PDF Link:			https://www.access	environment.ene.g	ov.on.ca/instruments/5526-	9KBJ4Y-14.pdf	
206	1 of 1		SE/218.4	226.9 / -8.05	TOMORE ON		wwis
Well ID: Construction Primary Water Sec. Water Us Final Well Sta Water Type: Casing Materi Audit No: Tag: Construction Elevation (m): Elevation Reli Depth to Bedr	r Use: se: itus: ial: Method: iability:	0	g and Test Hole g and Test Hole		Data Entry Status: Data Src: Date Received: Selected Flag: Abandonment Rec: Contractor: Form Version: Owner: Street Name: County: Municipality: Site Info: Lot: Concession:	4/19/2011 Yes 7241 7 HWY 50 & MAYFIELD RD PEEL BRAMPTON CITY (TORONTO GO X	DRE)

DB Number of Direction/ Elev/Diff Site Map Key Records Distance (m) (m)

Overburden/Bedrock: Pump Rate: Static Water Level: Flowing (Y/N): Flow Rate: Clear/Cloudy:

Concession Name: Easting NAD83: Northing NAD83:

Zone:

Elevation:

Elevrc:

UTM Reliability:

Bore Hole Information

Bore Hole ID: 1003501726

DP2BR: Spatial Status: Code OB: Code OB Desc: Open Hole: Cluster Kind:

Date Completed: 4/7/2011

Remarks: Elevrc Desc:

Location Source Date:

Improvement Location Source: Improvement Location Method: Source Revision Comment: Supplier Comment:

Overburden and Bedrock

Materials Interval

Formation ID: 1003877835

Layer: 2 Color: **GREY** General Color: Mat1: 06 Most Common Material: SILT Mat2: 05 Other Materials: CLAY Mat3: 77 Other Materials: LOOSE Formation Top Depth: 12 Formation End Depth: 20 Formation End Depth UOM: ft

Overburden and Bedrock

Materials Interval

1003877834 Formation ID:

Layer: Color: 6

BROWN General Color: Mat1: 06 Most Common Material: SILT 05 Mat2: Other Materials: CLAY Mat3: 77 LOOSE Other Materials: Formation Top Depth: 0 Formation End Depth: 12 Formation End Depth UOM: ft

Annular Space/Abandonment

Sealing Record

Zone: 17 East83: 604773 North83: 4855677 Org CS: UTM83 **UTMRC**:

UTMRC Desc: margin of error: 10 - 30 m

227.785308

Order No: 20200206257

Location Method:

Map Key	Number of Records	Direction/ Distance (m)	Elev/Diff (m)	Site	DB
Plug ID:		1003877845			
Layer:		3			
Plug From:		14			
Plug To:		20			
Plug Depth L	JOM:	ft			

Sealing Record

Plug ID: 1003877843

1 Layer: Plug From: 0 0.5 Plug To: Plug Depth UOM: ft

Annular Space/Abandonment

Sealing Record

Plug ID: 1003877844

Layer: 0.5 Plug From: Plug To: 14 Plug Depth UOM: ft

Method of Construction & Well

<u>Use</u>

Method Construction ID:

Method Construction Code:

Method Construction: Direct Push

D

Other Method Construction:

Pipe Information

Alt Name:

Pipe ID: 1003877833

Casing No: Comment:

Construction Record - Casing

Casing ID: 1003877838

Layer: Material: 5 Open Hole or Material: **PLASTIC** 0 Depth From: Depth To: 15 Casing Diameter: 2 Casing Diameter UOM: inch Casing Depth UOM: ft

Construction Record - Screen

Screen ID: 1003877839

Layer: 1 10 Slot: Screen Top Depth: 15 Screen End Depth: 20 Screen Material: 5 Screen Depth UOM: ft Screen Diameter UOM: inch Map Key Number of Direction/ Elev/Diff Site DB
Records Distance (m) (m)

Screen Diameter: 2.28

Hole Diameter

Hole ID: 1003877836

 Diameter:
 5.5

 Depth From:
 0

 Depth To:
 20

 Hole Depth UOM:
 ft

 Hole Diameter UOM:
 inch

207 1 of 2 SE/204.1 226.3 / -8.60 WWIS

Well ID: 7104307

Construction Date:

Primary Water Use: Not Used

Sec. Water Use:

Final Well Status: Observation Wells

Water Type:

Casing Material:

 Audit No:
 Z66392

 Tag:
 A062200

Construction Method:

Elevation (m): Elevation Reliability: Depth to Bedrock: Well Depth:

Overburden/Bedrock: Pump Rate:

Static Water Level: Flowing (Y/N): Flow Rate: Clear/Cloudy: Data Entry Status:

Data Src:

Date Received: 4/23/2008 Selected Flag: Yes

Abandonment Rec:

Contractor: 6032 Form Version: 3

Owner:

Street Name: MAYFIELD RD & HWY 50

County: PEEL BRAMPTON CITY

Site Info: Lot: Concession: Concession Name:

Easting NAD83: Northing NAD83:

Zone: UTM Reliability:

Elevation:

Elevrc:

East83:

North83:

Zone:

Bore Hole Information

Bore Hole ID: 1001579715

DP2BR: Spatial Status: Code OB: Code OB Desc:

Open Hole: Cluster Kind:

Date Completed: 4/8/2008

Remarks:

Elevrc Desc:

Location Source Date:

Improvement Location Source: Improvement Location Method: Source Revision Comment:

Supplier Comment:

Org CS: UTMRC:

UTMRC Desc: margin of error : 10 - 30 m

227.762924

17

604789

UTM83

4855689

Order No: 20200206257

Location Method: wwr

Overburden and Bedrock

Materials Interval

Formation ID: 1001625918

 Layer:
 1

 Color:
 6

 General Color:
 BROWN

 Mat1:
 05

Mat1: 05
Most Common Material: CLAY

DB Map Key Number of Direction/ Elev/Diff Site Records Distance (m) (m)

Mat2: 06 Other Materials: SILT

Mat3:

Formation Top Depth: 0 Formation End Depth: 6.1 Formation End Depth UOM: m

Annular Space/Abandonment

Sealing Record

Other Materials:

Plug ID: 1001625921

Layer: Plug From: 0 Plug To: 0.3 Plug Depth UOM: m

Annular Space/Abandonment

Sealing Record

1001625922 Plug ID:

Layer: 0.3 Plug From: 0.46 Plug To: Plug Depth UOM: m

Annular Space/Abandonment

Sealing Record

Plug ID: 1001625923

Layer: Plug From: 0.46 Plug To: 2.44 Plug Depth UOM: m

Method of Construction & Well

<u>Use</u>

Method Construction ID: Method Construction Code:

6 **Method Construction:** Boring

Other Method Construction:

Pipe Information

1001625917 Pipe ID:

Casing No:

Comment: Alt Name:

Construction Record - Casing

Casing ID: 1001625925

Layer: Material:

Open Hole or Material:

Depth From: Depth To: Casing Diameter:

Casing Diameter UOM: cm Casing Depth UOM:

Number of Direction/ Elev/Diff Site DB Map Key Records Distance (m) (m)

Construction Record - Screen

Screen ID: 1001625926

Layer: Slot:

Screen Top Depth: Screen End Depth: Screen Material: Screen Depth UOM: Screen Diameter UOM:

m cm

Screen Diameter:

Hole Diameter

Hole ID: 1001625920

20 Diameter: Depth From: 0 Depth To: 6.1 Hole Depth UOM: m Hole Diameter UOM: cm

207 2 of 2 SE/204.1 226.3 / -8.60 **WWIS BRAMPTON ON**

7113171 Well ID:

Construction Date: Primary Water Use:

Sec. Water Use:

Final Well Status: Abandoned-Other

Water Type: Casing Material:

Audit No: Z82198 A062200 Tag:

Construction Method: Elevation (m): Elevation Reliability: Depth to Bedrock:

Well Depth: Overburden/Bedrock: Pump Rate: Static Water Level:

Flowing (Y/N): Flow Rate: Clear/Cloudy:

Data Entry Status:

Data Src: 10/14/2008 Date Received: Selected Flag: Yes Abandonment Rec: Yes

6032 Contractor: Form Version:

Owner:

Street Name: HWY 50 & MAYFIELD RD.

County: **PEEL BRAMPTON CITY**

Municipality: Site Info: Lot: Concession: Concession Name: Easting NAD83: Northing NAD83:

Zone:

UTM Reliability:

Bore Hole Information

Bore Hole ID: 1001837555 Elevation:

DP2BR: Spatial Status: Code OB: Code OB Desc: Open Hole:

Cluster Kind: Date Completed: 8/27/2008

Remarks: Elevrc Desc:

Location Source Date:

Improvement Location Source: Improvement Location Method: Source Revision Comment:

227.762924

Elevrc:

17 Zone: 604789 East83: North83: 4855689 UTM83 Org CS: UTMRC:

margin of error : 10 - 30 m **UTMRC Desc:**

Location Method: wwr

DB Map Key Number of Direction/ Elev/Diff Site Records Distance (m) (m)

Supplier Comment:

Overburden and Bedrock

Materials Interval

Formation ID: 1002435254

Layer:

Color: General Color:

Mat1:

Most Common Material:

Mat2:

Other Materials:

Mat3:

Other Materials:

5.18 Formation Top Depth:

Formation End Depth:

Formation End Depth UOM: m

Overburden and Bedrock

Materials Interval

Formation ID: 1002435253

Layer:

Color:

General Color:

Mat1: 24

PREV. DRILLED Most Common Material:

Mat2:

Other Materials:

Mat3:

Other Materials:

0 Formation Top Depth: 5.18 Formation End Depth: Formation End Depth UOM: m

Pipe Information

1002435252 Pipe ID:

Casing No:

Comment: Alt Name:

Construction Record - Casing

Casing ID: 1002435258

Layer: Material:

Open Hole or Material:

Depth From: Depth To: Casing Diameter:

Casing Diameter UOM: cm Casing Depth UOM: m

Construction Record - Screen

Screen ID: 1002435259

Layer: Slot:

Screen Top Depth: Screen End Depth:

Direction/ Elev/Diff Site DB Map Key Number of Records Distance (m) (m)

Screen Material: Screen Depth UOM: m Screen Diameter UOM: cm

Screen Diameter:

Hole Diameter

1002435255 Hole ID:

Diameter: Depth From: Depth To:

Hole Depth UOM: m Hole Diameter UOM: cm

1 of 1 SE/157.8 224.9 / -10.05 11221 Highway 50 **208 EHS Bolton ON L7E 5R9**

20050501001 Order No:

Status: С

Report Type:

Report Date: 5/3/2005 Date Received: 5/1/2005

Previous Site Name:

Lot/Building Size: 0.81 hectares (2 acres)

Additional Info Ordered:

Nearest Intersection: Meyerside/Highway 50 Regional Municipality of York Municipality:

WWIS

Order No: 20200206257

Client Prov/State: ON Search Radius (km): 0.25 -79.694891 X: Y: 43.847783

209 1 of 1 SE/172.7 225.5 / -9.44

Well ID: 7162057 Construction Date:

Primary Water Use: Monitoring and Test Hole

Sec. Water Use:

Final Well Status: Monitoring and Test Hole

Water Type:

Casing Material:

Audit No: 7130949 A113525 Tag:

Construction Method: Elevation (m): Elevation Reliability: Depth to Bedrock: Well Depth:

Overburden/Bedrock: Pump Rate: Static Water Level: Flowing (Y/N): Flow Rate:

Clear/Cloudy:

TOMORE ON Data Entry Status:

Data Src:

Date Received: 4/19/2011 Selected Flag: Yes Abandonment Rec: Contractor: 7241

Form Version: 7 Owner:

Street Name: HWY 50 & MAYFIELD RD

County: PEEL

Municipality: **BRAMPTON CITY (TORONTO GORE)**

Site Info:

Lot: Concession: Concession Name: Easting NAD83: Northing NAD83: Zone: UTM Reliability:

Bore Hole Information

1003501728 227.334014 Bore Hole ID: Elevation:

DP2BR:

Elevrc: Spatial Status: Zone: 17 Code OB: East83: 604869 Code OB Desc: North83: 4855728 UTM83 Open Hole: Org CS: Cluster Kind: **UTMRC:** 3

4/7/2011 Date Completed:

margin of error: 10 - 30 m **UTMRC Desc:** Location Method:

Remarks: Elevrc Desc:

erisinfo.com | Environmental Risk Information Services

Map Key Number of Direction/ Elev/Diff Site DB Records Distance (m) (m)

Location Source Date:

Improvement Location Source: Improvement Location Method: Source Revision Comment: Supplier Comment:

Overburden and Bedrock Materials Interval

Formation ID: 1003877847

Layer: Color: 6 **BROWN** General Color: Mat1: 06 Most Common Material: SILT Mat2: 05 Other Materials: CLAY Mat3: 77 Other Materials: LOOSE Formation Top Depth: 0 12 Formation End Depth: Formation End Depth UOM: ft

Overburden and Bedrock

Materials Interval

Formation ID: 1003877848

2 Layer: Color: 2 General Color: **GREY** 06 Mat1: SILT Most Common Material: Mat2: 05 Other Materials: CLAY Mat3: 77 LOOSE Other Materials: Formation Top Depth: 12 Formation End Depth: 20 Formation End Depth UOM: ft

Annular Space/Abandonment

Sealing Record

Plug ID: 1003877857

 Layer:
 2

 Plug From:
 0.5

 Plug To:
 14

 Plug Depth UOM:
 ft

Annular Space/Abandonment

Sealing Record

Plug ID: 1003877858

 Layer:
 3

 Plug From:
 14

 Plug To:
 20

 Plug Depth UOM:
 ft

Annular Space/Abandonment

Sealing Record

Plug ID: 1003877856

Map Key Number of Direction/ Elev/Diff Site DB Records Distance (m) (m)

 Layer:
 1

 Plug From:
 0

 Plug To:
 0.5

 Plug Depth UOM:
 ft

Method of Construction & Well

<u>Use</u>

Method Construction ID: Method Construction Code:

Method Construction: Direct Push

Other Method Construction:

Pipe Information

Pipe ID: 1003877846

Casing No:

Comment: Alt Name:

Construction Record - Casing

Casing ID: 1003877851

Layer: 1 Material: 5

Open Hole or Material:PLASTICDepth From:0

Depth To: 15
Casing Diameter: 2
Casing Diameter UOM: inch
Casing Depth UOM: ft

Construction Record - Screen

Screen ID: 1003877852

 Layer:
 1

 Slot:
 10

 Screen Top Depth:
 15

 Screen End Depth:
 20

 Screen Material:
 5

 Screen Depth UOM:
 ft

 Screen Diameter UOM:
 inch

 Screen Diameter:
 2.28

Hole Diameter

 Hole ID:
 1003877849

 Diameter:
 5.5

 Depth From:
 0

 Depth To:
 20

Depth To: 20
Hole Depth UOM: ft
Hole Diameter UOM: inch

210 1 of 1 ESE/192.9 224.9 / -10.05 11245 Hwy. 50 Kleinburg ON

Order No: 20101130061

Status: C

Report Type: Standard Report **Report Date:** 12/9/2010

Date Received: 11/30/2010 2:18:28 PM

Nearest Intersection: Municipality:

Client Prov/State: ON Search Radius (km): 0.25

X: -79.693324

EHS

Number of Direction/ Elev/Diff Site DB Map Key Records Distance (m) (m)

Previous Site Name: Lot/Building Size:

Additional Info Ordered:

224.9 / -10.05 211 1 of 1 SE/169.3 lot 29 con 11 **WWIS** ON

Y:

Well ID: 6917561

Construction Date:

Primary Water Use: Commerical

Sec. Water Use:

Final Well Status: Water Supply

Water Type: Casing Material: Audit No:

Tag:

Construction Method:

Elevation (m): Elevation Reliability: Depth to Bedrock: Well Depth:

Overburden/Bedrock:

Pump Rate: Static Water Level: Flowing (Y/N): Flow Rate: Clear/Cloudy:

Data Entry Status:

Data Src:

Date Received: 7/23/1985 Selected Flag: Yes

Abandonment Rec:

Contractor: 1663 Form Version:

Owner: Street Name:

YORK County:

Municipality: VAUGHAN TOWN (VAUGHAN TWP)

43.848534

Site Info: Lot: 029 Concession: 11 CON

Concession Name: Easting NAD83: Northing NAD83:

Zone:

UTM Reliability:

Bore Hole Information

Bore Hole ID: 10507905 DP2BR: 118

Spatial Status:

Code OB:

Bedrock Code OB Desc:

Open Hole:

Cluster Kind:

Date Completed: 4/26/1984

Remarks:

Elevrc Desc:

Location Source Date:

Improvement Location Source: Improvement Location Method: Source Revision Comment:

Supplier Comment:

Overburden and Bedrock

Materials Interval

Formation ID: 932785908

Layer: 2 Color: 3 General Color: **BLUE** Mat1: 05 Most Common Material: CLAY Mat2: 11

GRAVEL Other Materials:

Mat3:

Other Materials:

15 Formation Top Depth: Formation End Depth: 64 Formation End Depth UOM: ft

Elevation: 225.383666

Elevrc:

Zone: 17 604947 East83: 4855780 North83:

Org CS:

UTMRC:

UTMRC Desc: margin of error: 3 - 10 m

Order No: 20200206257

Location Method:

Map Key Number of Direction/ Elev/Diff Site DB
Records Distance (m) (m)

Overburden and Bedrock

Materials Interval

Formation ID: 932785907

Layer: Color:

Color: 6
General Color: BROWN

Mat1: 05
Most Common Material: CLAY

Mat2:

Other Materials:

Mat3:

Other Materials:

Formation Top Depth: 0
Formation End Depth: 15
Formation End Depth UOM: ft

Overburden and Bedrock

Materials Interval

Formation ID: 932785910

Layer: 2 Color: General Color: **GREY** Mat1: 05 Most Common Material: CLAY Mat2: 28 Other Materials: SAND Mat3: 11 **GRAVEL** Other Materials: Formation Top Depth: 103 Formation End Depth: 111

Overburden and Bedrock

Formation End Depth UOM:

Materials Interval

Formation ID: 932785912

ft

 Layer:
 6

 Color:
 2

 General Color:
 GREY

 Mat1:
 17

 Most Common Material:
 SHALE

Mat2:

Other Materials:

Mat3:

Other Materials:

Formation Top Depth: 118
Formation End Depth: 157
Formation End Depth UOM: ft

Overburden and Bedrock

Materials Interval

Formation ID: 932785909

Layer: 3 **Color:** 6

 General Color:
 BROWN

 Mat1:
 05

 Most Common Material:
 CLAY

 Mat2:
 06

Map Key Number of Direction/ Elev/Diff Site DB
Records Distance (m) (m)

Other Materials: SILT Mat3: 74

Other Materials: LAYERED
Formation Top Depth: 64
Formation End Depth: 103
Formation End Depth UOM: ft

Overburden and Bedrock

Materials Interval

Formation ID: 932785911

 Layer:
 5

 Color:
 3

 General Color:
 BLUE

 Mat1:
 05

 Most Common Material:
 CLAY

Mat2:

Other Materials:

Mat3:

Other Materials:

Formation Top Depth: 111
Formation End Depth: 118
Formation End Depth UOM: ft

Method of Construction & Well

<u>Use</u>

Method Construction ID: Method Construction Code:

Method Construction: Rotary (Convent.)

Other Method Construction:

Pipe Information

Pipe ID: 11056475

Casing No:

Comment: Alt Name:

Construction Record - Casing

Casing ID: 930821398

Layer: 1
Material: 1
Open Hole or Material: ST

Open Hole or Material:
Depth From:
Depth To:
Casing Diameter:
Casing Diameter UOM:
Casing Depth UOM:

STEEL

120
6
casing Diameter inch
ft

Construction Record - Casing

Casing ID: 930821399

Layer: 2

Material: 4

Open Hole or Material: OPEN HOLE

Depth From:

Depth To: 157

Casing Diameter:

Casing Diameter UOM: inch Casing Depth UOM: ft

Direction/ Elev/Diff Site DB Map Key Number of Records Distance (m) (m)

Results of Well Yield Testing

Pump Test ID: 996917561

Pump Set At:

Static Level: 77 155 Final Level After Pumping: 155 Recommended Pump Depth: Pumping Rate: 1

Flowing Rate: Recommended Pump Rate: 1 Levels UOM: ft **GPM** Rate UOM: Water State After Test Code: Water State After Test: **CLEAR** Pumping Test Method: 2 Pumping Duration HR: 2

0 **Pumping Duration MIN:** Ν Flowing:

Draw Down & Recovery

Pump Test Detail ID: 934623290 Draw Down Test Type: Test Duration: 30 155 Test Level: Test Level UOM: ft

Water Details

934000495 Water ID: Layer: Kind Code: **FRESH** Kind: Water Found Depth: 150 Water Found Depth UOM: ft

212 1 of 1 SE/202.7 225.9 / -9.05 **WWIS TOMORE ON**

7162058 Well ID:

Construction Date:

Primary Water Use: Monitoring and Test Hole Sec. Water Use:

Final Well Status: Monitoring and Test Hole

Water Type: Casing Material:

Audit No: Z130950

A113526 Tag:

Construction Method: Elevation (m):

Elevation Reliability: Depth to Bedrock: Well Depth:

Overburden/Bedrock: Pump Rate:

Static Water Level: Flowing (Y/N): Flow Rate: Clear/Cloudy:

Contractor: 7241 Form Version: Owner:

Street Name:

HWY 50 & MAYFIELD RD County: **PEEL**

Municipality: BRAMPTON CITY (TORONTO GORE)

Order No: 20200206257

4/19/2011

Yes

Site Info:

Lot: Concession: Concession Name: Easting NAD83: Northing NAD83: Zone:

Data Entry Status: Data Src:

Abandonment Rec:

Date Received:

Selected Flag:

UTM Reliability:

Bore Hole Information

Map Key Number of Direction/ Elev/Diff Site DB Records Distance (m) (m)

Elevation:

Elevrc:

East83:

North83:

Org CS:

UTMRC:

UTMRC Desc:

Location Method:

Zone:

227.109664

17

604877

UTM83

4855699

margin of error: 10 - 30 m

Order No: 20200206257

Bore Hole ID: 1003501730

DP2BR: Spatial Status: Code OB: Code OB Desc: Open Hole: Cluster Kind:

Date Completed: 4/7/2011

Remarks: Elevrc Desc:

Location Source Date:

Improvement Location Source: Improvement Location Method: Source Revision Comment:

Supplier Comment:

Overburden and Bedrock

Materials Interval

Formation ID: 1003877861

Layer: 2 2 Color: General Color: **GREY** Mat1: 06 SILT Most Common Material: Mat2: 05 CLAY Other Materials: Mat3: 77 Other Materials: LOOSE Formation Top Depth: 12 Formation End Depth: 28 Formation End Depth UOM: ft

Overburden and Bedrock

Materials Interval

Formation ID: 1003877860

Layer: 1 Color: 6

General Color: **BROWN** Mat1: 06 Most Common Material: SILT Mat2: 05 Other Materials: CLAY Mat3: 77 Other Materials: LOOSE Formation Top Depth: 0 12 Formation End Depth: Formation End Depth UOM: ft

Annular Space/Abandonment

Sealing Record

Plug ID: 1003877869

 Layer:
 1

 Plug From:
 0

 Plug To:
 0.5

 Plug Depth UOM:
 ft

Annular Space/Abandonment

Sealing Record

Map Key Number of Direction/ Elev/Diff Site DB Records Distance (m) (m)

Plug ID: 1003877871

 Layer:
 3

 Plug From:
 22

 Plug To:
 28

 Plug Depth UOM:
 ft

Annular Space/Abandonment

Sealing Record

Plug ID: 1003877870

 Layer:
 2

 Plug From:
 0.5

 Plug To:
 22

 Plug Depth UOM:
 ft

Method of Construction & Well

<u>Use</u>

Method Construction ID: Method Construction Code:

D

ft

Method Construction: Direct Push

Other Method Construction:

Pipe Information

Pipe ID: 1003877859

Casing No:

Comment: Alt Name:

Construction Record - Casing

Casing ID: 1003877864

 Layer:
 1

 Material:
 5

 Open Hole or Material:
 PLASTIC

 Depth From:
 0

 Depth To:
 23

 Casing Diameter:
 2

 Casing Diameter UOM:
 inch

Construction Record - Screen

Casing Depth UOM:

Screen ID: 1003877865

Layer: 1 Slot: 10 23 Screen Top Depth: Screen End Depth: 28 Screen Material: 5 Screen Depth UOM: ft Screen Diameter UOM: inch Screen Diameter: 2.28

Hole Diameter

Hole ID: 1003877862

 Diameter:
 5.5

 Depth From:
 0

 Depth To:
 28

Number of Direction/ Elev/Diff Site DB Map Key Records Distance (m) (m)

Hole Depth UOM: ft Hole Diameter UOM: inch

> 213 1 of 1 SE/186.3 224.9 / -10.05 lot 28 con 11 **WWIS** ON

Well ID: 6916207

Construction Date: Primary Water Use: Domestic

Sec. Water Use:

Final Well Status: Water Supply

Water Type: Casing Material: Audit No: Tag:

Elevation Reliability: Depth to Bedrock: Well Depth:

Overburden/Bedrock: Pump Rate: Static Water Level:

Construction Method: Elevation (m):

Flowing (Y/N): Flow Rate: Clear/Cloudy:

Data Entry Status:

Data Src:

Date Received: 4/19/1982 Selected Flag: Yes

Abandonment Rec:

Contractor: 1663 Form Version: 1

Owner: Street Name:

YORK County:

Municipality: VAUGHAN TOWN (VAUGHAN TWP)

Site Info: Lot:

Concession: 11 CON Concession Name:

Easting NAD83: Northing NAD83:

Zone:

UTM Reliability:

Bore Hole Information

Bore Hole ID: 10506737 118

DP2BR: Spatial Status:

Code OB: Code OB Desc: Bedrock

Open Hole: Cluster Kind:

Date Completed: 11/3/1981

Remarks: Elevrc Desc:

Location Source Date:

Improvement Location Source: Improvement Location Method: Source Revision Comment:

Supplier Comment:

Overburden and Bedrock **Materials Interval**

932779444 Formation ID:

Layer: Color: 2 **GREY** General Color: Mat1: 17 Most Common Material: SHALE

Mat2:

Other Materials:

Mat3:

Other Materials:

Formation Top Depth: 118 Formation End Depth: 126 Formation End Depth UOM: ft

Elevation: 225.26184

Elevrc:

Zone: East83: 604964.6 4855773 North83:

Org CS:

5 **UTMRC**:

UTMRC Desc: margin of error: 100 m - 300 m

Order No: 20200206257

Location Method: р5 Map Key Number of Direction/ Elev/Diff Site DB
Records Distance (m) (m)

Overburden and Bedrock

Materials Interval

Formation ID: 932779439

 Layer:
 2

 Color:
 6

 General Color:
 BROWN

Mat1: 05
Most Common Material: CLAY

Mat2:

Other Materials:

Mat3:

Other Materials:
Formation Top Depth: 1
Formation End Depth: 16
Formation End Depth UOM: ft

Overburden and Bedrock

Materials Interval

Formation ID: 932779441

 Layer:
 4

 Color:
 6

 General Color:
 BROWN

 Mat1:
 05

 Most Common Material:
 CLAY

 Mat2:
 28

 Other Materials:
 SAND

Mat3:

Other Materials:

Formation Top Depth: 59
Formation End Depth: 80
Formation End Depth UOM: ft

Overburden and Bedrock

Materials Interval

Formation ID: 932779442

Layer: 5 Color: General Color: **GREY** Mat1: 28 Most Common Material: SAND Mat2: 05 Other Materials: CLAY Mat3: 11 GRAVEL Other Materials: Formation Top Depth: 80 104 Formation End Depth: Formation End Depth UOM: ft

Overburden and Bedrock

Materials Interval

Formation ID: 932779440

 Layer:
 3

 Color:
 2

 General Color:
 GREY

 Mat1:
 05

 Most Common Material:
 CLAY

 Mat2:
 11

 Other Materials:
 GRAVEL

Mat3:

Map Key Number of Direction/ Elev/Diff Site DB Records Distance (m) (m)

Other Materials:

Formation Top Depth: 16
Formation End Depth: 59
Formation End Depth UOM: ft

Overburden and Bedrock

Materials Interval

Formation ID: 932779443

 Layer:
 6

 Color:
 2

 General Color:
 GREY

 Mat1:
 28

 Most Common Material:
 SAND

 Mat2:
 11

 Other Materials:
 GRAVEL

Mat3:

Other Materials:

Formation Top Depth: 104
Formation End Depth: 118
Formation End Depth UOM: ft

Overburden and Bedrock

Materials Interval

Formation ID: 932779438

Layer: 1 Color: 6

General Color: BROWN
Mat1: 02
Most Common Material: TOPSOIL

Mat2:

Other Materials:

Mat3:

Other Materials:
Formation Top Depth: 0
Formation End Depth: 1
Formation End Depth UOM: ft

Method of Construction & Well

<u>Use</u>

Method Construction ID:

Method Construction Code:

Method Construction: Rotary (Convent.)

Other Method Construction:

Pipe Information

Pipe ID: 11055307

Casing No:

Comment: Alt Name:

Construction Record - Casing

Casing ID: 930819983

Layer: 1
Material: 1
Open Hole or Material: STEEL

Depth From:

Depth To: 111

Map Key Number of Direction/ Elev/Diff Site DB
Records Distance (m) (m)

Casing Diameter:6Casing Diameter UOM:inchCasing Depth UOM:ft

Construction Record - Screen

Screen ID: 933394368

 Layer:
 1

 Slot:
 012

 Screen Top Depth:
 111

 Screen End Depth:
 115

 Screen Material:

Screen Depth UOM: ft
Screen Diameter UOM: inch
Screen Diameter: 5

Results of Well Yield Testing

Pump Test ID: 996916207

Pump Set At:

Static Level:79Final Level After Pumping:108Recommended Pump Depth:110Pumping Rate:6

Flowing Rate:

Recommended Pump Rate: 6 Levels UOM: ft Rate UOM: **GPM** Water State After Test Code: Water State After Test: **CLEAR** Pumping Test Method: 2 **Pumping Duration HR:** 1 30 **Pumping Duration MIN:** Flowing: Ν

Draw Down & Recovery

 Pump Test Detail ID:
 934361610

 Test Type:
 Draw Down

 Test Duration:
 15

 Test Level:
 108

Test Level: 10 Test Level UOM: ft

Water Details

214

 Water ID:
 933999376

 Layer:
 1

 Kind Code:
 1

 Kind:
 FRESH

 Water Found Depth:
 104

 Water Found Depth UOM:
 ft

Order No: 20080310016

Status: C

1 of 1

Report Type:Complete ReportReport Date:3/19/2008Date Received:3/10/2008

Previous Site Name: Lot/Building Size: Part of Broken Lot 17, Concession 12 Brampton ON

Nearest Intersection:

Municipality:
Client Prov/State:
ON
Soarch Padius (km):
0.25

 Search Radius (km):
 0.25

 X:
 -79.695773

 Y:
 43.846536

SE/237.7

225.9 / -9.05

EHS

Map Key Number of Direction/ Elev/Diff Site DB Records Distance (m) (m)

Additional Info Ordered:

Fire Insur. Maps And /or Site Plans

Unplottable Summary

Total: 80 Unplottable sites

DB	Company Name/Site Name	Address	City	Postal
CA		Part of the East Half of Lot 4, Concession 6	Caledon ON	
CA	TONY MAZZATENTA	HEALEY RD.	CALEDON TOWN ON	
CA	The Regional Municipality of Peel	Mayfield Road	Brampton ON	
CA	BOLTON BUILDERS SUPPLY	INDUSTRIAL RD.	CALEDON TOWN ON	
CA	R.M. OF PEEL - LOT 3, CONC. 7	INDUSTRIAL ROAD	CALEDON TOWN ON	
CA	CALEDON TOWN	HEALEY RD., VILLAGE OF BOLTON	CALEDON TOWN ON	
CA		Part of Lot 4, Concession 6	Caledon ON	
CA		Mayfield Road	Caledon ON	
CA	Bolton/Brampton Trunk Sewer	Highway No. 50	Brampton ON	
CA		part of Lot 5 Concession 7	CALEDON ON	
CA	Bolton South Industrial Lands	Lot 3, Conc. 6, George Bolton Parkway South	Caledon ON	
CA	Canadian Tire Corporation, Limited		Brampton ON	
CA	Mayfield & Fifty Developments Inc.		Caledon ON	
CA	The Regional Municipality of Peel	Mayfield Rd	Brampton ON	
CA	Mayfield & Fifty Developments Inc.		Caledon ON	
CA	Mayfield & Fifty Developments Inc.		Caledon ON	
CA	The Regional Municipality of Peel	Mayfield Road	Brampton ON	

CA	Penretail Management Limited	Healey Road, McEwan Drive, Loring Drive, and Easements	Caledon ON	
CA	The Regional Municipality of Peel	Mayfield Rd	Brampton ON	
CA	The Regional Municipality of Peel	Mayfield Road	Brampton ON	
CA		part of Lot 5 Concession 7	CALEDON ON	
CA	CALEDON TOWN	HEALEY RD., VILLAGE OF BOLTON	CALEDON TOWN ON	
CONV	Maratek Environmental Inc.		Caledon ON	
CONV	MARANATHA ENVIRONMENTAL SERVICES INCORPORATED		BOLTON ON	
ECA	The Regional Municipality of Peel	Healey Road The Gore Road Humber Station Rd	Caledon ON	L6T 4B9
ECA	The Regional Municipality of Peel	Mayfield Rd	Brampton ON	L6T 4B9
ECA	The Regional Municipality of Peel	Mayfield Rd	Brampton ON	L6T 4B9
ECA	The Regional Municipality of Peel	Mayfield Rd	Brampton ON	L6T 4B9
ECA	The Regional Municipality of Peel	Mayfield Rd	Brampton ON	L6T 3Y3
ECA	The Regional Municipality of Peel	Mayfield Rd	Brampton ON	L6T 3Y3
ECA	Bolton Gateway Developments Inc.		Caledon ON	L5V 1B5
ECA	The Regional Municipality of Peel	Mayfield Rd	Brampton ON	L6T 3Y3
ECA	The Regional Municipality of Peel	Mayfield Rd	Brampton ON	L6T 3Y5
ECA	Mayfield Road Portfolio Inc.	Mayfield Rd	Caledon ON	M3K 1N4
ECA	The Regional Municipality of Peel	Mayfield Rd	Brampton ON	L6T 4B9
ECA	The Regional Municipality of Peel	Healey Road The Gore Road Humber Station Rd	Caledon ON	
ECA	Penretail Management Limited	Healey Road, McEwan Drive, Loring Drive, and Easements	Caledon ON	M5J 2H7
EHS		Highway 50 - no municipal address	Bolton ON	
FST	NATIONAL HELICOPTERS INC	PRT LOTS 29 & 30CON 11	KLEINBURG ON	L0J 1C0
FSTH	NATIONAL HELICOPTERS INC	PRT LOTS 29 & 30 CON 11	KLEINBURG ON	

FSTH	NATIONAL HELICOPTERS INC	PRT LOTS 29 & 30 CON 11	KLEINBURG ON	
GEN	CALEDON HYDR0 ELECTRIC COMMISSION	PART OF LOT 5, CONCESSION 6 HARDWICK ROAD	BOLTON ON	L7E 5R2
GEN	J.C.H. CONTRACTING LTD.	Lot 1 concession 6	Brampton ON	L6Y0B3
GEN	The Regional Municipality of Peel waste water	Mayfield Rd	Brampton ON	L7A 0C4
PES	SANT'S COLD CREEK NURSERY	R. R. #2, HWY. 50	BOLTON ON	L7E5R8
PES	SAINT'S COLD CREEK NURSERY	R.R. #2, HWY. 50	BOLTON ON	L7E 5R8
PES	SANT'S COLD CREEK NURSERY	R. R. #2, HWY. 50	BOLTON ON	L7E5R8
PRT	NATIONAL HELICOPTERS INC	PRT LOTS 29 & 30 CON 11	KLEINBURG ON	
PRT	623088 ONTARIO LIMITED	LOT 2 CON 7 HWY 50	BOLTON ON	
PTTW	TransCanada PipeLines Limited		ON	
SCT	JAMES DICK CONCRETE AGGREGATES	HWY 50	BOLTON ON	L7E 5T4
SCT	CALEDON SAND & GRAVEL INC.	HIGHWAY 50 RR 1	BOLTON ON	L7E 5Z7
SCT	James Dick Concrete Aggregates - Div. of James Dick Construction Ltd.	Hwy 50	Bolton ON	L7E 5T4
SCT	Caledon Sand & Gravel Inc.	Hwy 50	Bolton ON	L7E 5Z7
SPL	LODWICK TRANSPORT	HWY 50 JUST SOUTH OF BOLTON TRANSPORT TRUCK (CARGO)	PEEL R.M. ON	
SPL	PRIVATE OWNER	HWY 50 N OF BOLTON-TOP OF HILL ACROSS FROM PETRO CANADA STORAGE TANK/BARREL	PEEL R.M. ON	
SPL	FIRE DEPARTMENT	KIRBY RD MOTOR VEHICLE (OPERATING FLUID)	VAUGHAN CITY ON	
SPL	UNKNOWN	HWY 50,BOLTON	CALEDON TOWN ON	
SPL	TransCanada Pipelines Limited		Vaughan ON	
SPL	TransCanada Pipelines Limited		Vaughan ON	NA
SPL	TransCanada Pipelines Limited		Vaughan ON	

SPL		Highway 50, between Healey Road and McEwan Road	Caledon ON	
SPL		Healey Road The Gore Road Humber Station Rd	Caledon ON	NA
SPL	Hydro One Brampton Networks Inc.		Brampton ON	
WWIS		con 6	ON	
WWIS		con 6	ON	
WWIS		con 6	ON	
WWIS		con 6	ON	
WWIS		con 6	ON	
WWIS		con 6	ON	
WWIS		con 6	ON	
WWIS		con 6	ON	
WWIS		con 6	ON	
WWIS		con 6	ON	
WWIS		con 6	ON	
WWIS			BOLTON ON	
WWIS		con 6	ON	
WWIS		con 6	ON	
WWIS		con 6	ON	

ON

Order No: 20200206257

con 6

WWIS

Unplottable Report

Site: Part of the East Half of Lot 4, Concession 6 Caledon ON Database:

CA

Certificate #: 1534-4HTSV5

Application Year: 00 3/31/00 Issue Date:

Approval Type:

Municipal & Private sewage

Status: Approved

New Certificate of Approval Application Type: Client Name: Di Gregorio Investments Ltd. Client Address: 4 Holland Drive Units 8 & 9

Client City: Bolton L7E 1G1 Client Postal Code:

Project Description: Storm sewers to be constructed in conjunction with project No. C-02.0.

Contaminants: **Emission Control:**

TONY MAZZATENTA Site:

HEALEY RD. CALEDON TOWN ON

Database: CA

7-1041-88-Certificate #: Application Year: 88 7/13/1988 Issue Date: Municipal water Approval Type: Status: Approved

Application Type: Client Name: Client Address: Client City: Client Postal Code: Project Description: Contaminants:

Emission Control:

Site: The Regional Municipality of Peel

Mayfield Road Brampton ON

1649-6PLNAN Certificate #: Application Year: 2006

Municipal and Private Sewage Works Approval Type:

6/13/2006

Approved Status:

Application Type: Client Name: Client Address: Client City: Client Postal Code: Project Description: Contaminants: **Emission Control:**

Issue Date:

Site: **BOLTON BUILDERS SUPPLY**

INDUSTRIAL RD. CALEDON TOWN ON

Certificate #: 3-2205-87Database: CA

Database: CA

Application Year: 87

Issue Date: 12/18/1987
Approval Type: Municipal sewage
Status: Approved

Application Type: Client Name: Client Address: Client City: Client Postal Code: Project Description: Contaminants: Emission Control:

Site: R.M. OF PEEL - LOT 3, CONC. 7

INDUSTRIAL ROAD CALEDON TOWN ON

TOWN ON CA

Certificate #:3-2085-90-Application Year:90Issue Date:11/16/1990Approval Type:Municipal sewageStatus:Approved

Application Type:
Client Name:
Client Address:
Client City:
Client Postal Code:
Project Description:
Contaminants:
Emission Control:

Site: CALEDON TOWN

HEALEY RD., VILLAGE OF BOLTON CALEDON TOWN ON

Certificate #: 3-1342-94Application Year: 94
Issue Date: 10/21/1994
Approval Type: Municipal sewage
Status: Cancelled

Status: Application Type: Client Name: Client Address: Client City: Client Postal Code:

Client Postal Code: Project Description: Contaminants: Emission Control:

Site:
Part of Lot 4, Concession 6 Caledon ON

Database:
CA

Certificate #: 5356-4SZHVS

Application Year: 02
Issue Date: 2/18/02

Approval Type: Municipal & Private sewage

Status: Approved

Application Type:New Certificate of ApprovalClient Name:Di Gregorio Investments Ltd.Client Address:4 Holland Drive Units 8 & 9

Client City: Bolton
Client Postal Code: L7E 1G1

Project Description: This application is for a Stormwater Management Facility.

Contaminants: Emission Control:

erisinfo.com | Environmental Risk Information Services

663

Order No: 20200206257

Database:

Database:

CA

Site: Database: CA

Mayfield Road Caledon ON

Certificate #: 3357-56AJB5 02 Application Year: Issue Date: 1/17/02

Approval Type: Municipal & Private water

Approved Status:

Application Type: New Certificate of Approval

Client Name: The Corporation of the Regional Municipality of Peel

10 Peel Centre Drive. Fourth Floor Client Address:

Client City: Brampton L6T 4B9 Client Postal Code:

Project Description: This application is for approval to install a watermain on Mayfield Road

Contaminants: **Emission Control:**

Site: Bolton/Brampton Trunk Sewer

Highway No. 50 Brampton ON

Certificate #: 7514-5A2PTM

Application Year: 02 5/13/02 Issue Date:

Approval Type: Municipal & Private sewage

Approved Status:

New Certificate of Approval Application Type:

The Corporation of the Regional Municipality of Peel Client Name:

Client Address: 10 Peel Centre Drive, Fourth Floor

Client City: Brampton L6T 4B9 Client Postal Code:

Project Description: Install Storm Sewers on Highway No. 50

Contaminants: **Emission Control:**

Site: Database: CA part of Lot 5 Concession 7 CALEDON ON

Certificate #: 6661-4FNLTD

Application Year: 00 Issue Date: 1/19/00

Approval Type: Municipal & Private water

Status: Approved

Application Type: New Certificate of Approval 1329871 Ontario Inc. Client Name: Client Address: 7501 Keele St. Client City: Concord

Client Postal Code:

Construction of Watermains along Archbury Circle and Landsbridge St. Project Description:

Contaminants: **Emission Control:**

Site: **Bolton South Industrial Lands**

Lot 3, Conc. 6, George Bolton Parkway South Caledon ON

Certificate #: 1184-4WTPFT

Application Year: 01 Issue Date: 10/31/01

Approval Type: Municipal & Private sewage

Approved Status:

Application Type: New Certificate of Approval Client Name: Corporation of the Town of Caledon Client Address: 6311 Old Church Road, Box 1000

erisinfo.com | Environmental Risk Information Services

Database: CA

Order No: 20200206257

Database:

CA

Client City: Caledon Client Postal Code: Colent Postal Code: Colent Postal Code: Colent Postal Code: Colent Code: Colent Code: Colent Code: Colent Code: Colent Code: Colent Code: C

Project Description: This application is for the construction of storm water management ponds A & B to serve Bolton South industrial

lands immediately south of George Bolton Parkway.

Contaminants: Emission Control:

<u>Site:</u> Canadian Tire Corporation, Limited Brampton ON Database:

 Certificate #:
 7232-7KUP5J

 Application Year:
 2009

 Issue Date:
 1/30/2009

Approval Type: Industrial Sewage Works

Status:

Approved

Application Type: Client Name: Client Address: Client City: Client Postal Code:

Project Description: Contaminants: Emission Control:

<u>Site:</u> Mayfield & Fifty Developments Inc. Caledon ON

Database:

 Certificate #:
 7140-74UNSF

 Application Year:
 2007

 Issue Date:
 7/11/2007

Approval Type: Municipal and Private Sewage Works

Status: Approved

Application Type: Client Name: Client Address: Client City: Client Postal Code

Client Postal Code: Project Description: Contaminants: Emission Control:

Site: The Regional Municipality of Peel

Mayfield Rd Brampton ON

Database:

 Certificate #:
 5805-776MMT

 Application Year:
 2007

 Issue Date:
 9/19/2007

Approval Type: Municipal and Private Sewage Works

Status: Approved

Application Type: Client Name: Client Address: Client City: Client Postal Code: Project Description: Contaminants: Emission Control:

Site: Mayfield & Fifty Developments Inc.

Caledon ON

Database:

Order No: 20200206257

Certificate #: 5418-7GCPNW

2008 Application Year: 7/17/2008 Issue Date:

Municipal and Private Sewage Works Approval Type:

Status:

Application Type: Client Name: Client Address: Client City: Client Postal Code: Project Description: Contaminants:

Emission Control:

Approved

Database: CA

Database:

CA

Mayfield & Fifty Developments Inc. Site:

Caledon ON

Certificate #: 3027-6PNQDN 2006 Application Year: 5/13/2006 Issue Date:

Municipal and Private Sewage Works Approval Type:

Approved Status:

Application Type: Client Name: Client Address: Client City: Client Postal Code: **Project Description:** Contaminants: **Emission Control:**

The Regional Municipality of Peel Site:

Mayfield Road Brampton ON

2749-5URJLL Certificate #: Application Year: 2004 Issue Date: 4/8/2004

Municipal and Private Sewage Works Approval Type:

Status: Approved

Application Type: Client Name: Client Address: Client City: Client Postal Code:

Project Description: Contaminants: **Emission Control:**

Site: Penretail Management Limited

Healey Road, McEwan Drive, Loring Drive, and Easements Caledon ON

Certificate #: 2038-79UP4J 2007 Application Year: Issue Date: 12/13/2007

Municipal and Private Sewage Works Approval Type:

Status: Approved

Application Type: Client Name: Client Address: Client City:

Client Postal Code: Project Description: Contaminants: **Emission Control:**

> Order No: 20200206257 erisinfo.com | Environmental Risk Information Services

Database: CA

Site: The Regional Municipality of Peel

Mayfield Rd Brampton ON

Database: CA

Database:

CA

 Certificate #:
 0859-7E8RF4

 Application Year:
 2008

 Issue Date:
 5/2/2008

Approval Type: Municipal and Private Sewage Works

Status: Approved

Application Type: Client Name: Client Address: Client City: Client Postal Code: Project Description: Contaminants: Emission Control:

Site: The Regional Municipality of Peel

Mayfield Road Brampton ON

 Certificate #:
 0496-5SQMXP

 Application Year:
 2003

 Issue Date:
 10/28/2003

Approval Type: Municipal and Private Sewage Works

Status: Approved

Application Type: Client Name: Client Address: Client City: Client Postal Code: Project Description: Contaminants: Emission Control:

Site:

Database: CA

part of Lot 5 Concession 7 CALEDON ON

Certificate #: 5680-4FNLCJ

Application Year:00Issue Date:1/19/00

Approval Type: Municipal & Private sewage

Status: Approved

Application Type:New Certificate of ApprovalClient Name:1329871 Ontario Inc.Client Address:7501 Keele St.Client City:Concord

Client Postal Code:

Project Description: Construction of storm and sanitary sewers along Archbury Circle

Contaminants: Emission Control:

Site: CALEDON TOWN

HEALEY RD., VILLAGE OF BOLTON CALEDON TOWN ON

Certificate #: 3-1342-94-006

Application Year: 94
Issue Date: 11/2/94

Approval Type:Municipal sewageStatus:Approved

Application Type: Client Name: Client Address: Database: CA

Client City: Client Postal Code: Project Description: Contaminants: Emission Control:

<u>Site:</u> Maratek Environmental Inc.

Caledon ON

Database:
CONV

File No:103574Location:Crown Brief No:Region:

Court Location: Ministry District:

Publication City: Publication Title:

Act:
Act(s):
First Matter:
Second Matter:
Investigation 1:
Investigation 2:
Penalty Imposed:
Description:

A Caledon company was fined \$5,000 for being a carrier in possession of waste without a manifest. 'Polluters should be aware that the ministry's Investigations and Enforcement Branch will vigorously pursue charges when our environmental laws are broken,' Environment Minister Jim Bradley. Maratek Environmental Inc. operates a waste processing facility in the Town of Caledon. The company operates under ministry approval to collect wastes for bulking and shipping to disposal sites. A ministry inspection revealed that the company was picking up and transporting waste without a prepared manifest from the generator. Maratek Environmental Inc. was fined \$5,000 plus a victim fine surcharge of \$1,250 and was given one year to pay the fine.

Background:

January 7, 2014

Background: URL:

Additional Details

Publication Date:

Count:

Act: OWRA

Regulation: Section:

Act/Regulation/Section: OWRA

Date of Offence:
Date of Conviction:

Date Charged:

Charge Disposition: fine, victim fine surcharge

Fine: \$25,000

Synopsis:

Additional Details

Publication Date:

Count: Act: Regulation: Section:

Act/Regulation/Section: Date of Offence: Date of Conviction:

Date Charged: February 27, 2013
Charge Disposition: February 27, 2013

Fine: \$5,000

Synopsis:

Site:

MARANATHA ENVIRONMENTAL SERVICES INCORPORATED

BOLTON ON

File No: Location:

Database: CONV

Crown Brief No: Region: CENTRAL REGION Ministry District:

Court Location:

Publication City: Publication Title:

Act: Act(s): First Matter: Second Matter: Investigation 1: Investigation 2: Penalty Imposed:

Description: POSSESSION OF WASTE WITHOUT MANIFEST COMPLETED BY GENERATOR

Background:

URL:

Additional Details

Publication Date:

Count: **EPA** Act: Regulation: 309 Section: 186

Act/Regulation/Section: EPA-309-186

Date of Offence:

Date of Conviction:

Date Charged: 2/11/93

Charge Disposition:

Fine: \$500

Synopsis:

The Regional Municipality of Peel Site:

Healey Road The Gore Road Humber Station Rd Caledon ON L6T 4B9

Database: **ECA**

Order No: 20200206257

5415-5YXLX8 **MOE District:** Approval No: Approval Date: 2004-05-28 City: Status: Approved Longitude: ECA Record Type: Latitude: Link Source: **IDS** Geometry X: SWP Area Name: Geometry Y:

Approval Type: ECA-Municipal Drinking Water Systems

Project Type: Municipal Drinking Water Systems

Healey Road The Gore Road Humber Station Rd Address:

Full Address: Full PDF Link:

Site: The Regional Municipality of Peel Database: Mayfield Rd Brampton ON L6T 4B9 **ECA**

Approval No: 0496-5SQMXP **MOE District:** Approval Date: 2003-10-28 City: Approved Status: Longitude: Record Type: ECA Latitude: Link Source: **IDS** Geometry X: Geometry Y: SWP Area Name:

Approval Type: ECA-MUNICIPAL AND PRIVATE SEWAGE WORKS MUNICIPAL AND PRIVATE SEWAGE WORKS Project Type:

Address: Mayfield Rd

Full Address:

Full PDF Link: https://www.accessenvironment.ene.gov.on.ca/instruments/9149-5RXP2L-14.pdf

The Regional Municipality of Peel Database: Site: **ECA** Mayfield Rd Brampton ON L6T 4B9

2387-63TNAQ Approval No: **MOE District:**
 Approval Date:
 2004-08-16
 City:

 Status:
 Approved
 Longitude:

 Record Type:
 ECA
 Latitude:

 Link Source:
 IDS
 Geometry X:

 SWP Area Name:
 Geometry Y:

Approval Type: ECA-Municipal Drinking Water Systems
Project Type: Municipal Drinking Water Systems

Address: Mayfield Rd

Full Address: Full PDF Link:

Site: The Regional Municipality of Peel Database:
Mayfield Rd Brampton ON L6T 4B9

Database:
ECA

2749-5URJLL Approval No: MOE District: Approval Date: 2004-04-08 City: Status: Approved Longitude: ECA Record Type: Latitude: Link Source: **IDS** Geometry X: SWP Area Name: Geometry Y:

Approval Type: ECA-MUNICIPAL AND PRIVATE SEWAGE WORKS
Project Type: MUNICIPAL AND PRIVATE SEWAGE WORKS

Address: Mayfield Rd

Full Address:

Full PDF Link: https://www.accessenvironment.ene.gov.on.ca/instruments/6795-5SSMKA-14.pdf

Site: The Regional Municipality of Peel Database:

Mayfield Rd Brampton ON L6T 3Y3

ECA

Approval No: **MOE District:** 7236-6LRLZD 2006-02-07 Approval Date: City: Approved Longitude: Status: ECA Latitude: Record Type: **IDS** Link Source: Geometry X: SWP Area Name: Geometry Y:

Approval Type:ECA-Municipal Drinking Water SystemsProject Type:Municipal Drinking Water Systems

Address: Mayfield Rd

Full Address: Full PDF Link:

Site: The Regional Municipality of Peel Database:

Mayfield Rd Brampton ON L6T 3Y3

ECA

Approval No: 1649-6PLNAN **MOE District:** Approval Date: 2006-06-13 City: Approved Status: Longitude: Record Type: ECA Latitude: Link Source: **IDS** Geometry X: SWP Area Name: Geometry Y:

Approval Type: ECA-MUNICIPAL AND PRIVATE SEWAGE WORKS
Project Type: MUNICIPAL AND PRIVATE SEWAGE WORKS

Address: Mayfield Rd

Full Address:

Full PDF Link: https://www.accessenvironment.ene.gov.on.ca/instruments/2054-6LRVLW-14.pdf

Site: Bolton Gateway Developments Inc.
Caledon ON L5V 1B5
Database: ECA

Order No: 20200206257

 Approval No:
 0753-A4BPYU
 MOE District:

 Approval Date:
 2015-11-30
 City:

 Status:
 Approved
 Longitude:

 Record Type:
 ECA
 Latitude:

 Link Source:
 IDS
 Geometry X:

 SWP Area Name:
 Geometry Y:

Approval Type: ECA-MUNICIPAL AND PRIVATE SEWAGE WORKS
Project Type: MUNICIPAL AND PRIVATE SEWAGE WORKS

Address: Full Address:

Full PDF Link: https://www.accessenvironment.ene.gov.on.ca/instruments/1310-9WPQYA-14.pdf

Site: The Regional Municipality of Peel Database:

Mayfield Rd Brampton ON L6T 3Y3

ECA

6843-75WN48 **MOE District:** Approval No: Approval Date: 2007-08-10 City: Approved Status: Longitude: Record Type: ECA Latitude: Link Source: **IDS** Geometry X: SWP Area Name: Geometry Y:

Approval Type:ECA-Municipal Drinking Water SystemsProject Type:Municipal Drinking Water Systems

Address: Mayfield Rd

Full Address: Full PDF Link:

Site: The Regional Municipality of Peel Database:

Mayfield Rd Brampton ON L6T 3Y5

ECA

5805-776MMT **MOE District:** Approval No: 2007-09-19 Approval Date: City: Approved Longitude: Status: ECA Latitude: Record Type: Link Source: **IDS** Geometry X: Geometry Y: SWP Area Name:

Approval Type: ECA-MUNICIPAL AND PRIVATE SEWAGE WORKS
Project Type: MUNICIPAL AND PRIVATE SEWAGE WORKS

Address: Mayfield Rd

Full Address:
Full PDF Link: https://www.accessenvironment.ene.gov.on.ca/instruments/2880-76HKZU-14.pdf

Site: Mayfield Road Portfolio Inc. Database:
Mayfield Rd Caledon ON M3K 1N4 ECA

Approval No:5859-96UQU5MOE District:Approval Date:2013-04-30City:Status:Revoked and/or ReplacedLongitude:Record Type:ECALatitude:Link Source:IDSGeometry X:

SWP Area Name:

Approval Type:

Project Type:

Geometry Y:

ECA-MUNICIPAL AND PRIVATE SEWAGE WORKS

MUNICIPAL AND PRIVATE SEWAGE WORKS

Address: Mayfield Rd

Full Address:

Full PDF Link: https://www.accessenvironment.ene.gov.on.ca/instruments/5271-96TLGJ-14.pdf

Site: The Regional Municipality of Peel Database:
Mayfield Rd Brampton ON L6T 4B9

Database:
ECA

 Approval No:
 6524-AZRR3X
 MOE District:

 Approval Date:
 2018-07-10
 City:

 Status:
 Approved
 Longitude:

 Record Type:
 ECA
 Latitude:

 Link Source:
 IDS
 Geometry X:

SWP Area Name: Geometry Y: ECA-MUNICIPAL AND PRIVATE SEWAGE WORKS Approval Type:

MUNICIPAL AND PRIVATE SEWAGE WORKS Project Type:

Mayfield Rd Address:

Full Address:

Full PDF Link: https://www.accessenvironment.ene.gov.on.ca/instruments/7493-AYMR4T-14.pdf

Site: The Regional Municipality of Peel

Healey Road The Gore Road Humber Station Rd Caledon ON

Database: **ECA**

1882-6A4JBG **MOE District:** Approval No: Approval Date: 2005-03-02 City: Approved Status: Longitude: Record Type: **ECA** Latitude: IDS Link Source: Geometry X: SWP Area Name: Geometry Y:

ECA-Municipal Drinking Water Systems Approval Type: Municipal Drinking Water Systems Project Type:

Healey Road The Gore Road Humber Station Rd Address:

Full Address: Full PDF Link:

Site: Penretail Management Limited

Healey Road, McEwan Drive, Loring Drive, and Easements Caledon ON M5J 2H7

2038-79UP4J Approval No: **MOE District:**

2007-12-13 Approval Date: City: Status: Approved Longitude: Record Type: **ECA** Latitude: IDS Link Source: Geometry X: SWP Area Name: Geometry Y:

Approval Type: ECA-MUNICIPAL AND PRIVATE SEWAGE WORKS Project Type: MUNICIPAL AND PRIVATE SEWAGE WORKS

Address: Healey Road, McEwan Drive, Loring Drive, and Easements

Full Address:

Full PDF Link: https://www.accessenvironment.ene.gov.on.ca/instruments/9431-79RL25-14.pdf

Site: Highway 50 - no municipal address Bolton ON

> 20041222004 Nearest Intersection:

Order No: Status: C Municipality:

Client Prov/State: ON Report Type: Complete Report 1/3/05 0.5 Report Date: Search Radius (km): Date Received: 12/22/04 X: -79.723944 Previous Site Name: Y: 43.8557

Lot/Building Size: Additional Info Ordered:

NATIONAL HELICOPTERS INC Site:

PRT LOTS 29 & 30CON 11 KLEINBURG ON LOJ 1C0

Instance No: 10815657

Cont Name:

FS Liquid Fuel Tank Instance Type:

Fuel Type: Diesel Active Status: Capacity: 25000 Steel Tank Material:

Corrosion Protection: Impressed Current Single Wall UST Tank Type:

Install Year: 1989

erisinfo.com | Environmental Risk Information Services

Database: **ECA**

Database: **FST**

Database:

EHS

Order No: 20200206257

672

Parent Facility Type: Fuels Safety Private Fuel Outlet - Self Serve

Facility Type: FS Liquid Fuel Tank

Site: NATIONAL HELICOPTERS INC

PRT LOTS 29 & 30 CON 11 KLEINBURG ON

Database: FSTH

License Issue Date:9/14/1990Tank Status:LicensedTank Status As Of:December 2008Operation Type:Private Fuel Outlet

Facility Type: Gasoline Station - Self Serve

--Details--

Status:ActiveYear of Installation:1989Corrosion Protection:25000

Tank Fuel Type: Liquid Fuel Single Wall UST - Diesel

Site: NATIONAL HELICOPTERS INC

PRT LOTS 29 & 30 CON 11 KLEINBURG ON

Database: FSTH

License Issue Date:9/14/1990Tank Status:LicensedTank Status As Of:August 2007Operation Type:Private Fuel Outlet

Facility Type: Gasoline Station - Self Serve

--Details--

Status: Active Year of Installation: 1989

Corrosion Protection:

Capacity: 25000

Tank Fuel Type: Liquid Fuel Single Wall UST - Diesel

Site: CALEDON HYDRO ELECTRIC COMMISSION

PART OF LOT 5, CONCESSION 6 HARDWICK ROAD BOLTON ON L7E 5R2

Database: GEN

Generator No: Status: Approval Years: ON1806800

PO Box No: Country:

Approval Years:

Contam. Facility:

Co Admin: Phone No Admin:

MHSW Facility:

SIC Code: 4911

SIC Description: ELECT. POWER SYS.

Detail(s)

Waste Class: 243
Waste Class Desc: PCB'S

Site: J.C.H. CONTRACTING LTD.

Lot 1 concession 6 Brampton ON L6Y0B3

Database: GEN

Order No: 20200206257

Generator No: ON3646365 Status: Registered

Approval Years: As of Dec 2017
Contam. Facility:
MHSW Facility:

Country: Choice of Contact: Co Admin: Phone No Admin: Canada

PO Box No:

SIC Code: SIC Description:

Detail(s)

146 L Waste Class:

Waste Class Desc: Other specified inorganic sludges, slurries or solids

Site: The Regional Municipality of Peel waste water

Mayfield Rd Brampton ON L7A 0C4

PO Box No: Canada Country:

Database: **GEN**

Database:

PES

Order No: 20200206257

ON9207702 Generator No: Registered Status: Approval Years:

As of Jun 2018

Choice of Contact: Co Admin: Phone No Admin:

Contam. Facility: MHSW Facility: SIC Code: SIC Description:

Detail(s)

Waste Class: 251 L

Waste Class Desc: Waste oils/sludges (petroleum based)

Waste Class:

Waste crankcase oils and lubricants Waste Class Desc:

SANT'S COLD CREEK NURSERY Database: Site: R. R. #2, HWY. 50 BOLTON ON L7E5R8 **PES**

Detail Licence No:

Operator Box: Licence No: 09418 Operator Class: Status: Operator No: Approval Date:

Legacy Licenses (Excluding TS) Report Source:

Retail Vendor Class 03 Licence Type: Licence Type Code: 21

Licence Class: 03 Licence Control: Latitude:

Longitude: Lot: Concession: Region: District: County: Trade Name:

PDF Link:

Status:

Operator Type: Oper Area Code: 416 8570416 Oper Phone No:

Operator Lot: Oper Concession: Operator Region: Operator District: **Operator County:** Op Municipality: Post Office Box: **MOE District:** SWP Area Name:

Operator Ext:

Site: SAINT'S COLD CREEK NURSERY

R.R. #2, HWY. 50 BOLTON ON L7E 5R8

Detail Licence No: Licence No:

Approval Date: Report Source: Licence Type: Vendor

Licence Type Code: Licence Class: Licence Control: Latitude: Longitude: Lot: Concession:

Operator Box: Operator Class: Operator No: Operator Type: Oper Area Code: Oper Phone No: Operator Ext: Operator Lot: Oper Concession: Operator Region:

Operator District: **Operator County:** Op Municipality: Post Office Box:

Region:

District: County: Trade Name: PDF Link:

MOE District: SWP Area Name:

SANT'S COLD CREEK NURSERY Site:

R. R. #2, HWY. 50 BOLTON ON L7E5R8

Database: **PES**

Detail Licence No: 23-01-09418-0

Licence No: 09418

Status: Approval Date:

Legacy Licenses (Excluding TS) Report Source: Licence Type: Limited Vendor

Licence Type Code: 23 Licence Class: 01 Licence Control: 0 Latitude:

Longitude: Lot: Concession:

Region: 3 District: 1 County: 49

Trade Name: PDF Link:

Operator Box: Operator Class:

Operator No: Operator Type:

Operator Ext:

416 Oper Area Code: Oper Phone No: 8570416

Operator Lot: Oper Concession: Operator Region: Operator District: **Operator County:** Op Municipality:

3

1

49

Post Office Box: **MOE District:** SWP Area Name:

Decision Posted:

Section:

Act 1:

Act 2:

Exception Posted:

Site Location Map:

NATIONAL HELICOPTERS INC Site:

PRT LOTS 29 & 30 CON 11 KLEINBURG ON

7411 Location ID: Type: private

Expiry Date: Capacity (L):

25000.00 0001030121 Licence #:

Site: 623088 ONTARIO LIMITED

LOT 2 CON 7 HWY 50 BOLTON ON

Location ID: 21352 retail Type: 1995-10-31 Expiry Date: Capacity (L): 113650 0076404409 Licence #:

Site: TransCanada PipeLines Limited

EBR Registry No: 012-5755 Ministry Ref No: 4057-A3SGUQ Instrument Decision Notice Type:

Notice Stage:

Notice Date: March 09, 2016 November 17, 2015 Proposal Date:

2015 Year:

Instrument Type:

Off Instrument Name:

Posted By:

Company Name: TransCanada PipeLines Limited Site Address:

Location Other: Proponent Name: Database: **PRT**

Database: PRT

Database:

Order No: 20200206257

erisinfo.com | Environmental Risk Information Services

(OWRA s. 34) - Permit to Take Water

Proponent Address: Comment Period:

URL:

450 1st Street Southwest, Calgary Alberta, Canada T2P 5H1

Site Location Details:

Site #1: Vaughn Concession 9 and 10 Lot: 2,3,4,7,8,9,11,12,13,14,15,18, Concession: 9, Lot 21 and 22 with concession 10, Geographic Township: Vaughan, City of Vaughan, Regional Municipality of York Site #2: Brampton Trench 6 Lot: 15/39, Concession: 9 SD/3 4 FTH, Geographic Township: Peel, City of Brampton, Regional Municipality of Peel Site #3: Toronto Lot 39 Lot: 39, Concession: 3-4 FTH, Geographic Township: Toronto, City of Toronto Site #4: Brampton 407 entry Lot: 15, Concession: 9 southern division, Geographic Township: Peel, City of Brampton, Regional Municipality of Peel Site #5: Brampton Lot 39 Lot: 39, Concession: 3-4 FTH, Geographic Township: Peel, City of Brampton, Regional Municipality of Peel Site #6: Toronto Concession 4 FTH Lot: 39, Concession: 4 FTH, Geographic Township: Toronto, City of Toronto Site #7: Toronto Trench 7 and 8 Lot: 39, Concession: 3 - 4 FTH, Geographic Township: Toronto, City of BRAMPTON CITY OF TORONTO CITY OF VAUGHAN PEEL REGIONAL MUNICIPALITY OF PEEL REGIONAL MUNICIPALITY OF YORK TORONTO VAUGHAN

<u>Site:</u> JAMES DICK CONCRETE AGGREGATES

HWY 50 BOLTON ON L7E 5T4

Database: SCT

 Established:
 1964

 Plant Size (ft²):
 10000

 Employment:
 250

--Details--

Description: Ready-Mix Concrete Manufacturing

SIC/NAICS Code: 327320

Description: All Other Non-Metallic Mineral Product Manufacturing

SIC/NAICS Code: 327990

Site: CALEDON SAND & GRAVEL INC.

HIGHWAY 50 RR 1 BOLTON ON L7E 5Z7

Database:

Established: 1966
Plant Size (ft²): 0
Employment: 47

--Details--

Description: MINERALS AND EARTHS, GROUND OR OTHERWISE TREATED

SIC/NAICS Code: 3295

<u>Site:</u> James Dick Concrete Aggregates - Div. of James Dick Construction Ltd.

Hwy 50 Bolton ON L7E 5T4

Database:

 Established:
 1964

 Plant Size (ft²):
 10000

 Employment:
 250

--Details--

Description: All Other Non-Metallic Mineral Product Manufacturing

SIC/NAICS Code: 327990

Site: Caledon Sand & Gravel Inc.

Hwy 50 Bolton ON L7E 5Z7

Database: SCT

Order No: 20200206257

Established: 1966 Plant Size (ft²):

Employment: 47

--Details--

Description: All Other Non-Metallic Mineral Product Manufacturing

SIC/NAICS Code: 327990

Description: Other Specialty-Line Building Supplies Wholesaler-Distributors

SIC/NAICS Code: 416390

Site: LODWICK TRANSPORT

HWY 50 JUST SOUTH OF BOLTON TRANSPORT TRUCK (CARGO) PEEL R.M. ON

OTHER TRANSPORTATION ACCIDENT

Database: **SPL**

Ref No: 39013 Site No:

Incident Dt: 8/9/1990

Year:

Incident Cause: Incident Event:

Contaminant Code: Contaminant Name:

Contaminant Limit 1: Contam Limit Freq 1: Contaminant UN No 1:

Environment Impact: **POSSIBLE** Nature of Impact:

Receiving Medium:

Receiving Env: MOE Response:

Dt MOE Arvl on Scn:

MOE Reported Dt: Dt Document Closed: Incident Reason:

Site Name: Site County/District:

Site Geo Ref Meth: Contaminant Qty:

8/9/1990

UNKNOWN

Incident Summary:

LAND

Site Conc: Northing: Easting:

Site Lot:

Site Geo Ref Accu:

Site Map Datum: SAC Action Class: Source Type:

Discharger Report:

Health/Env Conseq:

Agency Involved:

Site Postal Code:

Site Municipality:

Site Geo Ref Accu:

SAC Action Class:

Site Map Datum:

Source Type:

Nearest Watercourse:

Material Group:

Client Type:

Sector Type:

Site Address: Site District Office:

Site Region:

Site Lot:

Site Conc:

Northing:

Easting:

Discharger Report:

Health/Env Conseq:

Nearest Watercourse:

Site District Office:

Site Postal Code:

Site Municipality:

21000

21000

OPP, FD, PEEL R.M.

Material Group:

Client Type:

Sector Type: Agency Involved:

Site Address:

Site Region:

LODWICK TRANSPORT - 150 L CAR PAINT TO DITCH.

Site: PRIVATE OWNER

HWY 50 N OF BOLTON-TOP OF HILL ACROSS FROM PETRO CANADA STORAGE TANK/BARREL PEEL R.M. ON

Ref No: 38095

Site No: Incident Dt: 7/23/1990

Vear-

Incident Cause: PIPE/HOSE LEAK Incident Event:

Contaminant Code: Contaminant Name: Contaminant Limit 1: Contam Limit Freq 1:

Contaminant UN No 1: Environment Impact:

CONFIRMED Nature of Impact: Soil contamination

LAND

7/23/1990

CORROSION

Receiving Env: MOE Response:

Receiving Medium:

Dt MOE Arvl on Scn: MOE Reported Dt: Dt Document Closed:

Site Name: Site County/District: Site Geo Ref Meth:

Incident Reason:

Incident Summary: Contaminant Qty:

FURNACE OIL TO GROUND

Database: SPL

Order No: 20200206257

erisinfo.com | Environmental Risk Information Services

Site: FIRE DEPARTMENT

KIRBY RD MOTOR VEHICLE (OPERATING FLUID) VAUGHAN CITY ON

Database: SPL

27101

21401

FD

Ref No: 88860 Discharger Report: Site No: Material Group:

7/24/1993 Health/Env Conseq: Incident Dt: Year: Client Type: Incident Cause: OTHER TRANSPORTATION ACCIDENT

Sector Type: Incident Event: Agency Involved: Contaminant Code: Nearest Watercourse: Contaminant Name: Site Address: Contaminant Limit 1: Site District Office: Site Postal Code: Contam Limit Freg 1:

Contaminant UN No 1: Site Region: CONFIRMED

Site Municipality: **Environment Impact:** Nature of Impact: Soil contamination Site Lot: Receiving Medium: LAND Site Conc:

Receiving Env: Northing: MOE Response: Easting:

Dt MOE Arvl on Scn: Site Geo Ref Accu: 7/24/1993 **MOE** Reported Dt: Site Map Datum: **Dt Document Closed:** SAC Action Class: Incident Reason: **EQUIPMENT FAILURE** Source Type:

Site Name:

Site County/District: Site Geo Ref Meth:

Contaminant Qty:

Incident Summary: VAUGHAN F.D: 40 L DIESEL FUEL FROM FUEL TANK ONTO GRAVEL SHOULDER OF ROAD.

Site: **UNKNOWN** Database:

Ref No: 106027 Discharger Report: Site No: Material Group:

HWY 50, BOLTON CALEDON TOWN ON

Incident Dt: 10/6/1994 Health/Env Conseq: Client Type: Year: Incident Cause: **UNKNOWN** Sector Type: Agency Involved: Incident Event: Contaminant Code: Nearest Watercourse: Contaminant Name: Site Address: Contaminant Limit 1: Site District Office:

Contam Limit Freq 1: Site Postal Code: Contaminant UN No 1: Site Region: **Environment Impact: NOT ANTICIPATED** Site Municipality:

Nature of Impact: Site Lot: Receiving Medium: LAND Site Conc:

Receiving Env: Northing: MOE Response: Easting:

Dt MOE Arvl on Scn: Site Geo Ref Accu: 10/6/1994 **MOE** Reported Dt: Site Map Datum:

Dt Document Closed: SAC Action Class: **UNKNOWN** Incident Reason: Source Type:

Site Name:

Site County/District: Site Geo Ref Meth:

SOURCE UNKNOWN-UKN QTY DIESEL TO HWY 50, POOLED AT BTM OF HILL, CLEANED. Incident Summary: Contaminant Qty:

TransCanada Pipelines Limited

Vaughan ON

Ref No: Discharger Report: 3203-ALANX5 Material Group: Site No:

Incident Dt: 4/10/2017 Health/Env Conseq: 2 - Minor Environment

Client Type: Corporation Year:

Order No: 20200206257

678

Site:

SPL

Database:

Incident Cause: Sector Type: Unknown / N/A

Overflow/Surcharge Incident Event: Agency Involved:

Contaminant Code:

BENTONITE SLURRY Contaminant Name:

Contaminant Limit 1: Site District Office: York-Durham

Site Postal Code: Contam Limit Freq 1:

Contaminant UN No 1: n/a Site Region: Central Environment Impact: Site Municipality: Vaughan Nature of Impact: Site Lot: 31 Receiving Medium: Site Conc:

Receiving Env: Northing: 4857459 Land MOE Response: Easting: 607106

Dt MOE Arvl on Scn: Site Geo Ref Accu: 4/10/2017 Site Map Datum: MOE Reported Dt:

Dt Document Closed: SAC Action Class: **Drilling Operation** Incident Reason: Unknown / N/A Source Type:

Site Name: spill location <UNOFFICIAL> Site County/District: Regional Municipality of York

Site Geo Ref Meth:

TransCanda Pipeline VME Project: 1500 m3 clay/water to grnd, cntd, clng Incident Summary:

Contaminant Qty: 1500 m³

TransCanada Pipelines Limited Database: Site: SPL Vaughan ON NA

Nearest Watercourse:

Site Address:

6474-AKWPMJ Ref No: Discharger Report: Site No: Material Group: NA

3/29/2017 2 - Minor Environment Incident Dt: Health/Env Conseq:

Year: Client Type: Corporation Incident Cause: Sector Type: Unknown / N/A

Leak/Break Agency Involved: Incident Event: Contaminant Code: Nearest Watercourse:

DRILL MUD (BENTONITE & WATER) Contaminant Name: Site Address:

York-Durham Contaminant Limit 1: Site District Office:

Contam Limit Freq 1: Site Postal Code:

Site Region: Contaminant UN No 1: n/a Central **Environment Impact:** Site Municipality: Vaughan

22, 23, 24, 25, 27, 28, 29, 30, 31, 32, 33, 34 Nature of Impact: Site Lot:

Receiving Medium: Site Conc: 7, 8, 9, 10 Receiving Env: Land Northing: NA

NA MOE Response: Easting: Dt MOE Arvl on Scn: Site Geo Ref Accu: NA 3/29/2017 **MOE** Reported Dt: Site Map Datum: NA

Dt Document Closed: SAC Action Class:

Incident Reason: Unknown / N/A Source Type: Unknown / N/A

Vaughan Mainline Expansion Site Name: Site County/District: Regional Municipality of York

Site Geo Ref Meth: NA

Incident Summary: Transcanada Pipeline: drilling mud frac-out to ground.

Contaminant Qty: 10 m³

TransCanada Pipelines Limited Site: Database: SPL Vaughan ON

Order No: 20200206257

Ref No: 6414-A84RJ4 Discharger Report: Site No: NA Material Group: 2016/03/16 Incident Dt: Health/Env Conseq:

Client Type: Year:

Incident Cause: Sector Type: Miscellaneous Industrial Agency Involved: Incident Event: Unknown / N/A

Contaminant Code: Nearest Watercourse: Contaminant Name: BENTONITE SLURRY Site Address: Contaminant Limit 1: Site District Office:

Contam Limit Freg 1: Site Postal Code: Contaminant UN No 1: Site Region:

Environment Impact: Site Municipality: Vaughan Nature of Impact: Site Lot:
Receiving Medium: Site Conc:

Receiving Env:LandNorthing:4851052MOE Response:NoEasting:608951

Dt MOE Arvl on Scn:Site Geo Ref Accu:MOE Reported Dt:2016/03/16Site Map Datum:

Dt Document Closed: 2016/06/18 SAC Action Class: Land Spills

Incident Reason: Unknown / N/A Source Type:
Site Name: Lot 15 Conc 9<UNOFFICIAL>

Site County/District:

Site Geo Ref Meth: 1-10 metres eg. Good Quality GPS

Incident Summary: Trans Canada Pipe. - 60m³ bentonite slurry to ground, cleaning

Contaminant Qty: 60 m³

<u>Site:</u> Database:

Highway 50, between Healey Road and McEwan Road Caledon ON

 Ref No:
 3030-9Z5VFT
 Discharger Report:

 Site No:
 NA
 Material Group:

 Incident Dt:
 8/6/2015
 Health/Env Conseq:

Year: Client Type:

Incident Cause: Sector Type: Unknown / N/A
Incident Event: Agency Involved:

Incident Event: Agency Involved:
Contaminant Code: 15 Nearest Watercourse:

Contaminant Name: MOTOR OIL Site Address: Highway 50, between Healey Road and

McEwan Road

Caledon

SPL

Contaminant Limit 1: Site District Office:
Contam Limit Freq 1: Site Postal Code:
Contaminant UN No 1: Site Region:
Environment Impact: Site Municipality:

Nature of Impact: Site Lot:
Receiving Medium: Site Conc:
Receiving Env: Northing:

MOE Pagenose: No Fasting:

MOE Response:NoEasting:Dt MOE Arvl on Scn:Site Geo Ref Accu:MOE Reported Dt:8/6/2015Site Map Datum:

Dt Document Closed:9/22/2015SAC Action Class:Land SpillsIncident Reason:Unknown / N/ASource Type:

Site Name: MVA<UNOFFICIAL>

Site County/District: Site Geo Ref Meth:

Incident Summary: MVA- Oil to road/cb

Contaminant Qty: 0 other - see incident description

Site:
Healey Road The Gore Road Humber Station Rd Caledon ON NA
Database:
SPL
SPL

 Ref No:
 3414-9YHRSB
 Discharger Report:

 Site No:
 5487-5YNHGG
 Material Group:

 Incident Dt:
 7/17/2015
 Health/Env Conseq:

Year: Health/Env Conseq: Client Type:

 Incident Cause:
 Sector Type:
 Unknown / N/A

 Incident Event:
 Agency Involved:

Contaminant Code: 98 Nearest Watercourse:

Contaminant Name: UNKNOWN Site Address: Healey Road The Gore Road Humber Station Rd

Contaminant Limit 1: Site District Office:

Contam Limit Freq 1: Site Postal Code: NA
Contaminant UN No 1: Site Region:

Environment Impact: Site Municipality: Caledon
Nature of Impact: Site Lot:

Receiving Medium: Site Conc:

 Receiving Env:
 Northing:
 4854843

 MOE Response:
 Yes
 Easting:
 600102

 Dt MOE Arvl on Scn:
 7/17/2015
 Site Geo Ref Accu:
 NA

 MOE Reported Dt:
 7/17/2015
 Site Map Datum:
 NA

erisinfo.com | Environmental Risk Information Services Order No: 20200206257

7/28/2015 Dt Document Closed: SAC Action Class: Land Spills

Incident Reason: Other Source Type: Healey Road The Gore Road Humber Station Road Site Name:

Site County/District:

Site Geo Ref Meth:

Incident Summary: Caledon - misc. meth lab paraphenalia, seems contained

Contaminant Qty: 0 n/a

Site: Hydro One Brampton Networks Inc. Database: **SPL** Brampton ON

Ref No: 7214-8TYJ8Z Discharger Report: Material Group: Site No:

Incident Dt: 01-MAY-12 Health/Env Conseq:

Year: Client Type:

Incident Cause: Other Transport Accident Sector Type: Transformer

Incident Event: Agency Involved: Nearest Watercourse: Contaminant Code: 15

TRANSFORMER OIL (N.O.S.) Contaminant Name: Site Address: Contaminant Limit 1: Site District Office: Site Postal Code: Contam Limit Freg 1: Contaminant UN No 1: Site Region:

Environment Impact: Confirmed Site Municipality: Brampton

Nature of Impact: Soil Contamination Site Lot: Receiving Medium: Sewage - Municipal/Private and Commercial Site Conc:

Receiving Env: Northing: MOE Response: No Field Response Easting:

Dt MOE Arvl on Scn: Site Geo Ref Accu: **MOE** Reported Dt: 04-MAY-12 Site Map Datum:

Dt Document Closed: 31-MAY-12 SAC Action Class: Land Spills

Incident Reason: Unknown - Reason not determined Source Type:

Site Name: 11 Tobey Terrace<UNOFFICIAL>

Site County/District: Site Geo Ref Meth:

Incident Summary: Hydro One-75 L X-former Oil to Grass/asphalt.

Contaminant Qty:

Database: Site: con 6 ON

4908778 Well ID: Data Entry Status:

Construction Date: Data Src:

6/13/2001 Primary Water Use: Date Received: Sec. Water Use: Selected Flag: Yes Final Well Status: Abandonment Rec:

Water Type: Contractor: 4011 Casing Material: Form Version: 1 Audit No: 229046 Owner:

Tag: Street Name:

PEEL Construction Method: County:

Elevation (m): Municipality: CALEDON TOWN (CALEDON TWP) Elevation Reliability: Site Info:

Order No: 20200206257

Lot: Depth to Bedrock:

Well Depth: Concession: 06 HS E Overburden/Bedrock: Concession Name:

Pump Rate: Easting NAD83: Static Water Level: Northing NAD83: Flowing (Y/N): Zone: UTM Reliability: Flow Rate: Clear/Cloudy:

Bore Hole Information

10323312 Elevation: Bore Hole ID: DP2BR: Elevrc:

Spatial Status:

Code OB:

No formation data

Code OB Desc: Open Hole:

Cluster Kind:

Date Completed:

Remarks:

4/24/2001

Elevrc Desc:

Location Source Date:

Improvement Location Source: Improvement Location Method: Source Revision Comment: Supplier Comment:

Annular Space/Abandonment

Sealing Record

933171398 Plug ID:

Layer: 2 Plug From: Plug To: 4 ft Plug Depth UOM:

Annular Space/Abandonment

Sealing Record

Plug ID: 933171399

Layer: 3 Plug From: 4 Plug To: 5 Plug Depth UOM: ft

Annular Space/Abandonment

Sealing Record

933171397 Plug ID:

Layer: Plug From: 0 Plug To: Plug Depth UOM: ft

Method of Construction & Well

<u>Use</u>

Method Construction ID:

Method Construction Code:

Method Construction: Not Known

0

Other Method Construction:

Pipe Information

10871882 Pipe ID:

Casing No:

Comment: Alt Name:

Site:

con 6 ON

Well ID: 4908773

Construction Date: Primary Water Use: Sec. Water Use:

Final Well Status: Abandoned-Other Data Entry Status:

Data Src:

6/13/2001 Date Received: Selected Flag: Yes

Abandonment Rec:

erisinfo.com | Environmental Risk Information Services

17

East83: North83:

Zone:

Org CS:

UTMRC:

UTMRC Desc: unknown UTM

Location Method: na

Database: **WWIS**

Order No: 20200206257

Water Type: Casing Material:

229047 Audit No:

Tag:

Construction Method:

Elevation (m): Elevation Reliability: Depth to Bedrock: Well Depth:

Overburden/Bedrock:

Pump Rate: Static Water Level: Flowing (Y/N): Flow Rate: Clear/Cloudy:

4011 Contractor: Form Version:

Owner: Street Name:

PEEL County:

Municipality: CALEDON TOWN (CALEDON TWP)

Order No: 20200206257

Site Info:

Lot:

Concession: 06 Concession Name: HS E

Easting NAD83: Northing NAD83: Zone: UTM Reliability:

Bore Hole Information

Bore Hole ID: 10323307

DP2BR:

Spatial Status:

Code OB:

Code OB Desc: No formation data

Open Hole:

Cluster Kind:

Date Completed: 4/24/2001

Remarks: Elevrc Desc:

Location Source Date:

Improvement Location Source: Improvement Location Method: Source Revision Comment:

Supplier Comment:

Annular Space/Abandonment

Sealing Record

Plug ID: 933171384 Layer: 3 4 Plug From: Plug To: 5 Plug Depth UOM: ft

Annular Space/Abandonment

Sealing Record

933171382 Plug ID: Layer: Plug From: 0 Plug To: Plug Depth UOM: ft

Annular Space/Abandonment

Sealing Record

Plug ID: 933171383 Layer: 2 Plug From: 1 Plug To: 4 Plug Depth UOM: ft

Method of Construction & Well

<u>Use</u>

Method Construction ID:

Elevation: Elevrc:

17 Zone:

East83:

North83: Org CS:

UTMRC:

UTMRC Desc: unknown UTM

Location Method: na Method Construction Code: 0

Method Construction: Not Known

Other Method Construction:

Pipe Information

 Pipe ID:
 10871877

 Casing No:
 1

Comment: Alt Name:

<u>Site:</u>

con 6 ON

Database:

WWIS

Data Entry Status:

9

Order No: 20200206257

Well ID: 4908772

Construction Date:Data Src:1Primary Water Use:Date Received:6/13/2001

Sec. Water Use:Selected Flag:YesFinal Well Status:Abandoned-OtherAbandonment Rec:

Water Type: Contractor: 4011
Casing Material: Form Version: 1

Audit No: 229042 Owner:
Tag: Street Name:

Construction Method: County: PEEL

 Elevation (m):
 Municipality:
 CALEDON TOWN (CALEDON TWP)

 Elevation Reliability:
 Site Info:

Depth to Bedrock:

Well Depth:

Concession:

06

Overburden/Bedrock:Concession Name:HS EPump Rate:Easting NAD83:Static Water Level:Northing NAD83:

Flowing (Y/N): Rortiling NA

Flow Rate: UTM Reliability: Clear/Cloudy:

Bore Hole Information

 Bore Hole ID:
 10323306
 Elevation:

 DP2BR:
 Elevrc:

Spatial Status: Zone: 17
Code OB: East83:

Code OB Desc:No formation dataNorth83:Open Hole:Org CS:Cluster Kind:UTMRC:

Date Completed: 4/26/2001 UTMRC Desc: unknown UTM

Remarks: Location Method: na
Elevrc Desc:
Location Source Date:

<u>Annular Space/Abandonment</u> <u>Sealing Record</u>

Improvement Location Source: Improvement Location Method: Source Revision Comment: Supplier Comment:

 Plug ID:
 933171379

 Layer:
 1

 Plug From:
 0

 Plug To:
 1

 Plug Depth UOM:
 ft

Annular Space/Abandonment

Sealing Record

933171380 Plug ID:

Layer: 2 Plug From: 1 3 Plug To: Plug Depth UOM: ft

Annular Space/Abandonment

Sealing Record

Plug ID: 933171381

3 Layer: Plug From: 3 Plug To: 4 ft Plug Depth UOM:

Method of Construction & Well

<u>Use</u>

Method Construction ID:

Method Construction Code:

Method Construction: Not Known

Other Method Construction:

Pipe Information

Pipe ID: 10871876

Casing No: Comment: Alt Name:

Site: Database: con 6 ON **WWIS**

Abandonment Rec:

4011

Order No: 20200206257

Well ID: 4908771 Data Entry Status:

Construction Date: Data Src:

6/13/2001 Primary Water Use: Date Received: Sec. Water Use: Selected Flag: Yes

Final Well Status: Abandoned-Other

Water Type:

Contractor: Casing Material: Form Version: 1

Audit No: 229055 Owner: Street Name: Tag:

Construction Method: County: **PEEL**

CALEDON TOWN (CALEDON TWP) Elevation (m): Municipality: Elevation Reliability: Site Info:

Depth to Bedrock: Lot: Well Depth: Concession: 06

Concession Name: HS E Overburden/Bedrock: Pump Rate: Easting NAD83:

Static Water Level: Northing NAD83: Flowing (Y/N): Zone:

UTM Reliability: Flow Rate:

Clear/Cloudy:

Bore Hole Information

10323305 Bore Hole ID: Elevation: DP2BR: Elevrc:

Spatial Status: Zone: 17 Code OB: East83:

Code OB Desc: No formation data North83: Open Hole: Org CS:

Cluster Kind: **UTMRC**:

Date Completed: 4/24/2001 **UTMRC Desc:** unknown UTM

Remarks: Location Method: na Elevrc Desc:

Location Source Date:

Improvement Location Source: Improvement Location Method: Source Revision Comment:

Supplier Comment:

Annular Space/Abandonment

Sealing Record

Plug ID: 933171376

 Layer:
 1

 Plug From:
 0

 Plug To:
 1

 Plug Depth UOM:
 ft

Annular Space/Abandonment

Sealing Record

Plug ID: 933171377

 Layer:
 2

 Plug From:
 1

 Plug To:
 4

 Plug Depth UOM:
 ft

Annular Space/Abandonment

Sealing Record

Plug ID: 933171378

 Layer:
 3

 Plug From:
 4

 Plug To:
 5

 Plug Depth UOM:
 ft

Method of Construction & Well

<u>Use</u>

Method Construction ID:

Method Construction Code:

Method Construction: Not Known

Other Method Construction:

Pipe Information

Pipe ID: 10871875

Casing No:

Comment: Alt Name:

Site:

con 6 ON

Database:

Order No: 20200206257

Well ID: 4908770 Data Entry Status:

Construction Date: Data Src:

Primary Water Use:Date Received:6/13/2001Sec. Water Use:Selected Flag:Yes

Final Well Status: Abandoned-Other Abandonment Rec:

Water Type: Contractor: 4011
Casing Material: Form Version: 1

 Audit No:
 229073
 Owner:

 Tag:
 Street Name:

Construction Method: County: PEEL

Elevation (m): Municipality: CALEDON TOWN (CALEDON TWP)

Elevation Reliability: Site Info:

erisinfo.com | Environmental Risk Information Services

Depth to Bedrock: Well Depth:

Overburden/Bedrock:

Pump Rate: Static Water Level: Flowing (Y/N): Flow Rate:

Clear/Cloudy:

Lot:

06 Concession: HS E Concession Name:

Easting NAD83: Northing NAD83:

Zone: UTM Reliability:

Bore Hole Information

Bore Hole ID: 10323304

DP2BR: Spatial Status: Code OB:

No formation data Code OB Desc:

Open Hole: Cluster Kind:

Date Completed: 4/24/2001

Remarks: Elevrc Desc:

Location Source Date:

Improvement Location Source: Improvement Location Method: Source Revision Comment:

Supplier Comment:

Annular Space/Abandonment

Sealing Record

933171373 Plug ID: Layer: Plug From: 0

4 Plug To: Plug Depth UOM: ft

Annular Space/Abandonment

Sealing Record

Plug ID: 933171374 Layer: 2 Plug From: 4

5 Plug To: Plug Depth UOM: ft

Annular Space/Abandonment

Sealing Record

933171375 Plug ID:

3 Layer: Plug From: 5 Plug To: 9 Plug Depth UOM: ft

Method of Construction & Well

<u>Use</u>

Method Construction ID:

Method Construction Code:

Not Known **Method Construction:**

Other Method Construction:

Pipe Information

Elevation: Elevrc:

17 Zone:

East83: North83: Org CS:

UTMRC:

UTMRC Desc: unknown UTM

Order No: 20200206257

Location Method: na Pipe ID: 10871874

Casing No: Comment: Alt Name:

Clear/Cloudy:

Site: Database: con 6 ON **WWIS**

Data Entry Status:

Order No: 20200206257

4908768 Well ID:

Construction Date: Data Src:

Primary Water Use: Date Received: 6/13/2001 Sec. Water Use: Selected Flag: Yes

Final Well Status: Abandoned-Other Abandonment Rec:

4011 Water Type: Contractor: Casing Material: Form Version: 1

229070 Audit No: Owner: Street Name: Tag: **Construction Method:** County:

Municipality: CALEDON TOWN (CALEDON TWP) Elevation (m):

Elevation Reliability: Site Info: Depth to Bedrock: Lot:

Well Depth: Concession: 06 Overburden/Bedrock: Concession Name: HS E

Pump Rate: Easting NAD83: Static Water Level: Northing NAD83:

Flowing (Y/N): Zone: UTM Reliability: Flow Rate:

Bore Hole Information

10323302 Bore Hole ID: Elevation: DP2BR: Elevrc:

17 Spatial Status: Zone: Code OB: East83:

No formation data Code OB Desc: North83: Org CS: Open Hole: Cluster Kind: UTMRC:

Date Completed: UTMRC Desc: unknown UTM 4/24/2001

Remarks: Location Method: na Elevrc Desc:

Improvement Location Source: Improvement Location Method:

Source Revision Comment:

Annular Space/Abandonment Sealing Record

Location Source Date:

Supplier Comment:

Plug ID: 933171369 Layer: 3

Plug From: 4 Plug To: 11 Plug Depth UOM: ft

Annular Space/Abandonment Sealing Record

933171367 Plug ID:

Layer: 0 Plug From: Plug To: 3 Plug Depth UOM: ft

Annular Space/Abandonment

Sealing Record

933171368 Plug ID:

Layer: Plug From: 3 Plug To: 4 Plug Depth UOM: ft

Method of Construction & Well

Method Construction ID:

Method Construction Code:

Method Construction: Not Known

Other Method Construction:

Pipe Information

Pipe ID: 10871872

Casing No:

Comment: Alt Name:

Site: Database: con 6 ON **WWIS**

Well ID: 4908765

Construction Date: Primary Water Use:

Sec. Water Use:

Final Well Status: Abandoned-Other

Water Type: Casing Material:

Audit No: 229054

Tag:

Construction Method:

Elevation (m): Elevation Reliability:

Depth to Bedrock: Well Depth:

Overburden/Bedrock:

Pump Rate:

Static Water Level:

Flowing (Y/N): Flow Rate:

Clear/Cloudy:

Data Entry Status:

Data Src:

6/13/2001 Date Received: Selected Flag: Yes

Abandonment Rec:

Contractor: 4011 Form Version: 1

Owner:

Street Name:

County: **PEEL**

Municipality: CALEDON TOWN (CALEDON TWP)

Site Info:

Lot:

Concession: 06 Concession Name: HS E

Easting NAD83: Northing NAD83:

Zone:

UTM Reliability:

Bore Hole Information

Bore Hole ID: 10323299

DP2BR: Spatial Status:

Code OB:

Code OB Desc: No formation data

Open Hole:

Cluster Kind:

Date Completed: 4/24/2001

Remarks: Elevrc Desc:

Location Source Date:

Improvement Location Source: Improvement Location Method: **Source Revision Comment:**

Supplier Comment:

Elevation:

Elevrc:

Zone: 17

East83: North83: Org CS:

UTMRC:

unknown UTM UTMRC Desc:

Order No: 20200206257

Location Method:

Annular Space/Abandonment Sealing Record

Plug ID: 933171360

 Layer:
 3

 Plug From:
 4

 Plug To:
 5

 Plug Depth UOM:
 ft

Annular Space/Abandonment

Sealing Record

 Plug ID:
 933171358

 Layer:
 1

 Plug From:
 0

 Plug To:
 1

Plug To: 1
Plug Depth UOM: ft

Annular Space/Abandonment

Sealing Record

 Plug ID:
 933171359

 Layer:
 2

 Plug From:
 1

 Plug To:
 4

ft

n

Plug Depth UOM:

Method of Construction & Well

<u>Use</u>

Method Construction ID:

Method Construction Code:

Method Construction: Not Known

Other Method Construction:

Pipe Information

Pipe ID: 10871869

Casing No:

Comment: Alt Name:

Site:

con 6 ON

Database:

WWIS

Well ID: 4908764 Data Entry Status:

Construction Date: Data Src: 1

 Primary Water Use:
 Date Received:
 6/13/2001

 Sec. Water Use:
 Selected Flag:
 Yes

 Final Well Status:
 Abandoned-Other
 Abandonment Rec:

Water Type: Contractor: 4011
Casing Material: Form Version: 1
Audit No: 229053 Owner:

 Audit No:
 229053
 Owner:

 Tag:
 Street Name:

Construction Method: County: PEEL

Elevation (m): Municipality: CALEDON TOWN (CALEDON TWP)
Elevation Reliability: Site Info:

Order No: 20200206257

Depth to Bedrock: Lot:

 Well Depth:
 Concession:
 06

 Overburden/Bedrock:
 Concession Name:
 HS E

Pump Rate:Easting NAD83:Static Water Level:Northing NAD83:Flowing (Y/N):Zone:

Flow Rate: UTM Reliability:

Clear/Cloudy:

Bore Hole Information

Bore Hole ID: 10323298

DP2BR:

Spatial Status:

Code OB:

Code OB Desc: No formation data

Open Hole:

Cluster Kind:

Date Completed: 4/24/2001

Remarks:

Elevrc Desc:

Location Source Date:

Improvement Location Source: Improvement Location Method: Source Revision Comment:

Supplier Comment:

Annular Space/Abandonment

Sealing Record

933171355 Plug ID:

Layer: Plug From: 0 Plug To: 1 Plug Depth UOM: ft

Annular Space/Abandonment

Sealing Record

Plug ID: 933171356

Layer: 2 Plug From: 1 2 Plug To: Plug Depth UOM: ft

Annular Space/Abandonment

Sealing Record

933171357 Plug ID:

Layer: 3 2 Plug From: Plug To: 7 ft Plug Depth UOM:

Method of Construction & Well

<u>Use</u>

Method Construction ID:

Method Construction Code:

Method Construction: Not Known

Other Method Construction:

Pipe Information

Pipe ID: 10871868

Casing No:

Comment: Alt Name:

Site: Database:

Elevation:

17

9

unknown UTM

Elevrc:

East83:

North83:

Org CS:

UTMRC:

UTMRC Desc:

Location Method:

Zone:

con 6 ON

Well ID: 4908769

Construction Date: Primary Water Use:

Sec. Water Use:

Final Well Status: Abandoned-Other

Water Type: Casing Material:

Audit No: 229052

Tag:

Construction Method: Elevation (m): Elevation Reliability:

Depth to Bedrock: Well Depth:

Overburden/Bedrock: Pump Rate: Static Water Level: Flowing (Y/N): Flow Rate: Clear/Cloudy: Data Entry Status:

Data Src: 1

Date Received: 6/13/2001 Selected Flag: Yes

Abandonment Rec:

Contractor: 4011 Form Version: 1

Owner: Street Name:

County: PEEL

Municipality: CALEDON TOWN (CALEDON TWP)

Order No: 20200206257

Site Info:

Lot:

Concession: 06
Concession Name: HS E

Easting NAD83: Northing NAD83:

Zone:

UTM Reliability:

Bore Hole Information

Bore Hole ID: 10323303

DP2BR: Spatial Status:

Code OB:

Code OB Desc: No formation data

Open Hole:

Cluster Kind:

Date Completed: 1/24/2001

Remarks: Elevrc Desc:

Location Source Date:

Improvement Location Source: Improvement Location Method: Source Revision Comment:

Supplier Comment:

Elevation:

Elevrc:

Zone: 17

East83: North83: Org CS:

UTMRC: 9
UTMRC Desc: unknown UTM

Location Method: na

Annular Space/Abandonment

Sealing Record

Plug ID: 933171372

 Layer:
 3

 Plug From:
 4

 Plug To:
 5

 Plug Depth UOM:
 ft

Annular Space/Abandonment

Sealing Record

 Plug ID:
 933171371

 Layer:
 2

 Plug From:
 1

 Plug To:
 4

 Plug Depth UOM:
 ft

Annular Space/Abandonment

Sealing Record

 Plug ID:
 933171370

 Layer:
 1

 Plug From:
 0

Plug To:

ft Plug Depth UOM:

Method of Construction & Well

<u>Use</u>

Method Construction ID:

Method Construction Code:

Method Construction: Not Known

Other Method Construction:

Pipe Information

Pipe ID: 10871873 Casing No:

Comment: Alt Name:

Site: Database: con 6 ON **WWIS**

Well ID: 4908726

Construction Date:

Primary Water Use: Domestic

Sec. Water Use:

Final Well Status: Water Supply

Water Type:

Casing Material:

Audit No: 194175

Tag:

Construction Method:

Elevation (m): Elevation Reliability:

Depth to Bedrock:

Well Depth: Overburden/Bedrock:

Pump Rate: Static Water Level: Flowing (Y/N): Flow Rate:

Clear/Cloudy:

Data Entry Status:

Data Src:

4/6/2001 Date Received: Yes Selected Flag:

Abandonment Rec:

Contractor: 3132 Form Version: 1

Owner: Street Name:

County: PEEL

Municipality: CALEDON TOWN (CALEDON TWP)

Site Info:

Lot:

06 Concession: Concession Name: HS E

Easting NAD83: Northing NAD83: Zone:

UTM Reliability:

Bore Hole Information

Bore Hole ID: 10323261 DP2BR: 139

Spatial Status:

Code OB:

Mixed in a Layer

Code OB Desc: Open Hole:

Cluster Kind:

Date Completed: 10/6/2000

Remarks: Elevrc Desc:

Location Source Date:

Improvement Location Source: Improvement Location Method: Source Revision Comment:

Supplier Comment:

Overburden and Bedrock

Materials Interval

Formation ID: 932064697

Layer: 3 Color:

Elevation: Elevrc:

Zone: 17

East83: North83:

Org CS:

UTMRC: 9

UTMRC Desc: unknown UTM

Order No: 20200206257

Location Method: na General Color: **BLUE** 05 Mat1: Most Common Material: CLAY Mat2: 28 Other Materials: SAND Mat3: 12 **STONES** Other Materials: Formation Top Depth: 31 Formation End Depth: 126 Formation End Depth UOM:

Overburden and Bedrock Materials Interval

Formation ID: 932064699

 Layer:
 4

 Color:
 3

 General Color:
 BLUE

 Mat1:
 05

 Most Common Material:
 CLAY

 Mat2:
 18

Other Materials: SANDSTONE

Mat3:85Other Materials:SOFTFormation Top Depth:139Formation End Depth:150Formation End Depth UOM:ft

Overburden and Bedrock

Materials Interval

Formation ID: 932064696

 Layer:
 1

 Color:
 6

 General Color:
 BROWN

 Mat1:
 05

 Most Common Material:
 CLAY

 Mat2:
 12

 Other Materials:
 STONES

 Mat3:
 66

Mat3:66Other Materials:DENSEFormation Top Depth:0Formation End Depth:31Formation End Depth UOM:ft

Overburden and Bedrock

Materials Interval

Formation ID: 932064698

 Layer:
 3

 Color:
 3

 General Color:
 BLUE

 Mat1:
 08

Most Common Material: FINE SAND

Mat2: 77
Other Materials: LOOSE

Mat3:

Other Materials:

Formation Top Depth: 126
Formation End Depth: 139
Formation End Depth UOM: ft

Annular Space/Abandonment

Sealing Record

Order No: 20200206257

Plug ID: 933171309

Layer: Plug From: 0 16 Plug To: Plug Depth UOM: ft

Method of Construction & Well

<u>Use</u>

Method Construction ID: Method Construction Code:

Method Construction: Cable Tool

Other Method Construction:

Pipe Information

Pipe ID: 10871831 Casing No:

Comment: Alt Name:

Construction Record - Casing

Casing ID: 930532977

Layer: 1 Material: Open Hole or Material: STEEL

Depth From:

Depth To: Casing Diameter:

6 Casing Diameter UOM: inch Casing Depth UOM: ft

Construction Record - Casing

Casing ID: 930532978 2

Layer:

Material:

Open Hole or Material: **OPEN HOLE**

Depth From: Depth To:

6 Casing Diameter: Casing Diameter UOM: inch Casing Depth UOM: ft

Construction Record - Screen

Screen ID: 933360735

Layer: 800 Slot: Screen Top Depth: 132 Screen End Depth: 140

Screen Material:

Screen Depth UOM: ft Screen Diameter UOM: inch Screen Diameter:

Results of Well Yield Testing

994908726 Pump Test ID:

Pump Set At:

Static Level: 24

Final Level After Pumping:

Recommended Pump Depth: 75

Order No: 20200206257

Pumping Rate: 15 Flowing Rate: Recommended Pump Rate: 10 Levels UOM: ft Rate UOM: **GPM** Water State After Test Code: Water State After Test: **CLEAR** Pumping Test Method: 2 **Pumping Duration HR:** 1 **Pumping Duration MIN:** 30 Ν Flowing:

Draw Down & Recovery

Pump Test Detail ID: 934526226

Test Type:

30 Test Duration: Test Level: 52 Test Level UOM: ft

Draw Down & Recovery

Pump Test Detail ID: 934779752

Test Type:

Test Duration: 45 Test Level: 65 Test Level UOM: ft

Draw Down & Recovery

Pump Test Detail ID: 935045715

Test Type:

Test Duration: 60 65 Test Level: Test Level UOM: ft

Draw Down & Recovery

Pump Test Detail ID: 934260338

Test Type:

Test Duration: 15 48 Test Level: Test Level UOM: ft

Water Details

933796825 Water ID:

Layer: Kind Code: **FRESH** Kind: Water Found Depth: 135 Water Found Depth UOM: ft

Database: Site: **WWIS** con 6 ON

Abandonment Rec:

Well ID: 4908775 Data Entry Status: Data Src:

Construction Date: 6/13/2001 Primary Water Use: Date Received: Sec. Water Use: Selected Flag: Yes

Final Well Status: Abandoned-Other

4011 Water Type: Contractor: Casing Material: Form Version: 1

Audit No: 229050 Owner:

erisinfo.com | Environmental Risk Information Services

Tag:

Construction Method:

Elevation (m): Elevation Reliability: Depth to Bedrock: Well Depth:

Overburden/Bedrock:

Pump Rate: Static Water Level: Flowing (Y/N):

Flow Rate: Clear/Cloudy: Street Name:

PEEL County:

Municipality: CALEDON TOWN (CALEDON TWP)

Site Info: Lot:

06 Concession: HS E Concession Name:

Easting NAD83: Northing NAD83:

Zone:

UTM Reliability:

Bore Hole Information

10323309 Bore Hole ID:

DP2BR: Spatial Status:

Code OB:

Code OB Desc: No formation data

Open Hole:

Cluster Kind:

Date Completed: 4/24/2001

Remarks: Elevrc Desc:

Location Source Date:

Improvement Location Source: Improvement Location Method: Source Revision Comment: Supplier Comment:

Annular Space/Abandonment

Sealing Record

933171390 Plug ID: Layer: 3 Plug From: 6

Plug To: 7 ft Plug Depth UOM:

Annular Space/Abandonment

Sealing Record

933171388 Plug ID:

Layer: 1 Plug From: 0 Plug To: 1 Plug Depth UOM:

Annular Space/Abandonment

Sealing Record

933171389 Plug ID:

Layer: 2 Plug From: 1 6 Plug To: Plug Depth UOM: ft

Method of Construction & Well

<u>Use</u>

Method Construction ID:

Method Construction Code: 0

Method Construction: Not Known

Other Method Construction:

Elevation:

Elevrc:

Zone: 17

East83: North83: Org CS:

UTMRC: 9

UTMRC Desc: unknown UTM

Order No: 20200206257

Location Method: na

Pipe Information

 Pipe ID:
 10871879

 Casing No:
 1

Comment: Alt Name:

Well ID:

Site:
BOLTON ON
Database:
WWIS

4909998 Data Entry Status:

Construction Date: Data Src:

Primary Water Use:Date Received:12/20/2005Sec. Water Use:Selected Flag:Yes

Final Well Status: Observation Wells Abandonment Rec:
Water Type: Contractor: 7201

Casing Material: Form Version: 3
Audit No: Z41333 Owner:

 Tag:
 NO_TAG
 Street Name:
 HWY 50

 Construction Method:
 County:
 PEEL

 Elevation (m):
 Municipality:
 CALEDON TOWN (BOLTON)

 Elevation Reliability:
 Site Info:

UTM Reliability:

Elevation:

North83:

Org CS:

Order No: 20200206257

Depth to Bedrock:

Well Depth:

Overburden/Bedrock:

Pump Rate:

Static Water Level:

Flowing (Y/N):

Lot:

Concession:

Concession Name:

Easting NAD83:

Northing NAD83:

Zone:

Bore Hole Information

Flow Rate: Clear/Cloudy:

Bore Hole ID: 11323731 **DP2BR:**

DP2BR: Elevrc: Spatial Status: Zone: Code OB: 0 East83:

Code OB Desc: Overburden
Open Hole:

Cluster Kind: UTMRC:
Date Completed: 8/17/2005 UTMRC Desc:

Remarks: Location Method: na Elevro Desc:

Location Source Date:

Improvement Location Source: Improvement Location Method: Source Revision Comment: Supplier Comment:

Overburden and Bedrock

Materials Interval

 Formation ID:
 933021963

 Layer:
 3

Color: 2
General Color: GREY
Mat1: 05
Most Common Material: CLAY
Mat2: 06
Other Materials: SILT

Mat3:

Other Materials:

Formation Top Depth: 4.2
Formation End Depth: 8.2
Formation End Depth UOM: m

Overburden and Bedrock

Materials Interval

Formation ID: 933021961

Layer: 6 Color:

General Color: **BROWN** 01 Mat1: Most Common Material: **FILL**

28 Mat2: Other Materials: SAND Mat3: 69

Other Materials: FINE-GRAINED

Formation Top Depth: 0.9 Formation End Depth: Formation End Depth UOM: m

Overburden and Bedrock

Materials Interval

933021962 Formation ID:

Layer: 6 Color: General Color: **BROWN** Mat1: 06 SILT Most Common Material: Mat2:

FILL

Mat3:

Other Materials: Other Materials:

0.9 Formation Top Depth: Formation End Depth: 4.2 Formation End Depth UOM: m

Annular Space/Abandonment

Sealing Record

Plug ID: 933283602

Layer: Plug From: 0 8.0 Plug To: Plug Depth UOM: m

Method of Construction & Well

<u>Use</u>

Method Construction ID: **Method Construction Code:** Boring **Method Construction:**

Other Method Construction:

Pipe Information

11338586 Pipe ID:

Casing No:

Comment: Alt Name:

Construction Record - Casing

Casing ID: 930866784

Layer: 1 Material: 5

Order No: 20200206257

PLASTIC Open Hole or Material:

Depth From: Depth To:

Casing Diameter: 3.2 Casing Diameter UOM: cm Casing Depth UOM: m

Construction Record - Screen

Screen ID: 933416141

Layer: Slot: 10

Screen Top Depth: Screen End Depth:

Screen Material: 5 Screen Depth UOM: m Screen Diameter UOM: cm Screen Diameter: 3.2

Hole Diameter

11543600 Hole ID: Diameter: 20 0 Depth From: 8.2 Depth To: Hole Depth UOM: m Hole Diameter UOM: cm

Site: Database: **WWIS** con 6 ON

Well ID: 4908780 Construction Date:

6/13/2001 Primary Water Use: Date Received: Sec. Water Use: Selected Flag: Yes Final Well Status: Abandoned-Other Abandonment Rec:

Water Type:

Casing Material:

Audit No: 229041

Tag:

Construction Method:

Elevation (m): Elevation Reliability: Depth to Bedrock:

Well Depth:

Overburden/Bedrock:

Pump Rate: Static Water Level: Flowing (Y/N): Flow Rate:

Clear/Cloudy:

Data Entry Status:

Data Src:

Contractor: 4011 Form Version: 1

Owner: Street Name:

County:

Municipality: CALEDON TOWN (CALEDON TWP)

17

Order No: 20200206257

Site Info: Lot:

06 Concession: Concession Name: HS E

Easting NAD83: Northing NAD83: Zone: UTM Reliability:

Bore Hole Information

Bore Hole ID: 10323314 Elevation:

DP2BR: Elevrc: Spatial Status: Zone:

Code OB: East83:

Code OB Desc: No formation data North83: Open Hole: Org CS:

Cluster Kind: **UTMRC**: 9

Date Completed: 4/24/2001 **UTMRC Desc:** unknown UTM Remarks: Location Method: na

Elevrc Desc:

Location Source Date:

Improvement Location Source:

Improvement Location Method: Source Revision Comment: Supplier Comment:

Annular Space/Abandonment

Sealing Record

Plug ID: 933171405

Layer: 3 Plug From: 3 4 Plug To: Plug Depth UOM: ft

Annular Space/Abandonment

Sealing Record

933171403 Plug ID:

Layer: 0 Plug From: Plug To: 1 Plug Depth UOM: ft

Annular Space/Abandonment

Sealing Record

Plug ID: 933171404

2 Layer: Plug From: 3 Plug To: Plug Depth UOM: ft

Method of Construction & Well

<u>Use</u>

Method Construction ID:

Method Construction Code:

Method Construction: Not Known

Other Method Construction:

Pipe Information

10871884 Pipe ID:

Casing No: 1

Comment: Alt Name:

Site: Database: **WWIS** con 6 ON

4908779 Well ID: Data Entry Status:

Construction Date: Data Src:

6/13/2001 Primary Water Use: Date Received: Selected Flag: Sec. Water Use: Yes

Final Well Status: Abandoned-Other Abandonment Rec:

4011 Water Type: Contractor: Casing Material: Form Version: 1

Audit No: 229059 Owner: Street Name: Tag:

Construction Method: County:

PEEL Elevation (m): Municipality: CALEDON TOWN (CALEDON TWP) Site Info:

Order No: 20200206257

Elevation Reliability: Depth to Bedrock: Lot:

Well Depth: 06 Concession:

Overburden/Bedrock: Concession Name: HS E Pump Rate: Static Water Level: Flowing (Y/N): Flow Rate: Clear/Cloudy:

Easting NAD83: Northing NAD83:

Zone:

UTM Reliability:

Bore Hole Information

Bore Hole ID: 10323313

DP2BR: Spatial Status:

Code OB:

Code OB Desc: No formation data

Open Hole:

Cluster Kind:

Date Completed: 4/24/2001

Remarks: Elevrc Desc:

Location Source Date:

Improvement Location Source: Improvement Location Method: **Source Revision Comment: Supplier Comment:**

Annular Space/Abandonment

Sealing Record

Plug ID: 933171400

Layer: 1 Plug From: 0 Plug To: Plug Depth UOM: ft

Annular Space/Abandonment

Sealing Record

933171401 Plug ID:

2 Layer: Plug From: 1 Plug To: 6 Plug Depth UOM: ft

Annular Space/Abandonment

Sealing Record

933171402 Plug ID:

Layer: 3 Plug From: 6 Plug To: 7 ft Plug Depth UOM:

Method of Construction & Well

<u>Use</u>

Method Construction ID:

Method Construction Code:

Method Construction: Not Known

Other Method Construction:

Pipe Information

Pipe ID: 10871883

Casing No:

Comment:

East83: North83:

Elevation:

Elevrc:

Zone:

Org CS:

UTMRC:

UTMRC Desc: unknown UTM

17

Location Method: na

CONTO CIV

Well ID: 4908774 Data Entry Status: Construction Date: Data Src:

Primary Water Use: Date Received: 6/13/2001

 Sec. Water Use:
 Selected Flag:
 Yes

 Final Well Status:
 Abandoned-Other
 Abandonment Rec:

Water Type: Contractor: 4011
Casing Material: Form Version: 1

Casing Material: Form Version:
Audit No: 229051 Owner:
Tag: Street Name:

Construction Method: County: PEEL

 Elevation (m):
 Municipality:
 CALEDON TOWN (CALEDON TWP)

 Elevation Reliability:
 Site Info:

 Depth to Bedrock:
 Lot:

9

Order No: 20200206257

 Well Depth:
 Concession:
 06

 Overburden/Bedrock:
 Concession Name:
 HS E

Overburden/Bedrock:Concession Name:HS EPump Rate:Easting NAD83:Static Water Level:Northing NAD83:

Flowing (Y/N): Zone:
Flow Rate: UTM Reliability:

Clear/Cloudy:

Bore Hole ID: 10323308 Elevation:

DP2BR: Elevrc:
Spatial Status: Zone: 17

Code OB: East83:
Code OB Desc: No formation data North83:

Open Hole: Org CS:
Cluster Kind: UTMRC:

Date Completed:1/24/2001UTMRC Desc:unknown UTM

Remarks: Location Method: na
Elevro Desc:

Annular Space/Abandonment Sealing Record

Bore Hole Information

Location Source Date: Improvement Location Source: Improvement Location Method: Source Revision Comment: Supplier Comment:

Plug ID: 933171385

 Layer:
 1

 Plug From:
 0

 Plug To:
 2

 Plug Depth UOM:
 ft

Annular Space/Abandonment

Sealing Record

 Plug ID:
 933171387

 Layer:
 3

 Plug From:
 4

Plug To: 5
Plug Depth UOM: ft

Annular Space/Abandonment

Sealing Record

933171386 Plug ID:

Layer: 2 2 Plug From: 4 Plug To: Plug Depth UOM: ft

Method of Construction & Well

Method Construction ID:

0 **Method Construction Code:**

Method Construction: Not Known

Other Method Construction:

Pipe Information

Pipe ID: 10871878 Casing No:

Comment: Alt Name:

Site:

Database: con 6 ON **WWIS**

4908776 Well ID:

Construction Date:

Primary Water Use: Sec. Water Use:

Final Well Status: Abandoned-Other

Water Type: Casing Material:

229049 Audit No:

Tag:

Construction Method:

Elevation (m): Elevation Reliability: Depth to Bedrock: Well Depth:

Overburden/Bedrock:

Pump Rate: Static Water Level: Flowing (Y/N):

Flow Rate: Clear/Cloudy: Data Entry Status:

Data Src:

6/13/2001 Date Received: Selected Flag: Yes

Abandonment Rec:

4011 Contractor: Form Version:

Owner: Street Name:

PEEL County:

Municipality: CALEDON TOWN (CALEDON TWP)

Site Info: Lot:

Concession: 06 Concession Name: HS E

Easting NAD83: Northing NAD83:

Zone:

UTM Reliability:

Bore Hole Information

Bore Hole ID: 10323310

DP2BR: Spatial Status:

Code OB:

Code OB Desc:

No formation data

Open Hole: Cluster Kind:

Date Completed: 4/24/2001

Remarks: Elevrc Desc:

Location Source Date:

Improvement Location Source: Improvement Location Method: Source Revision Comment:

Supplier Comment:

Elevation:

Elevrc:

17 Zone:

East83: North83: Org CS:

UTMRC:

UTMRC Desc: unknown UTM

Order No: 20200206257

Location Method: na

Annular Space/Abandonment

Sealing Record

Plug ID: 933171393

 Layer:
 3

 Plug From:
 1

 Plug To:
 1

 Plug Depth UOM:
 ft

Annular Space/Abandonment

Sealing Record

Plug ID: 933171392

 Layer:
 2

 Plug From:
 1

 Plug To:
 1

 Plug Depth UOM:
 ft

Annular Space/Abandonment

Sealing Record

Plug ID: 933171391

 Layer:
 1

 Plug From:
 0

 Plug To:
 1

 Plug Depth UOM:
 ft

Method of Construction & Well

<u>Use</u>

Method Construction ID:

Method Construction Code:

Method Construction: Not Known

Other Method Construction:

Pipe Information

Pipe ID: 10871880

Casing No:

Comment: Alt Name:

Order No: 20200206257

Appendix: Database Descriptions

Environmental Risk Information Services (ERIS) can search the following databases. The extent of historical information varies with each database and current information is determined by what is publicly available to ERIS at the time of update. **Note:** Databases denoted with " * " indicates that the database will no longer be updated. See the individual database description for more information.

Abandoned Aggregate Inventory:

Provincial

AAGR

The MAAP Program maintains a database of abandoned pits and quarries. Please note that the database is only referenced by lot and concession and city/town location. The database provides information regarding the location, type, size, land use, status and general comments.*

Government Publication Date: Sept 2002*

Aggregate Inventory:

Provincial AGR

The Ontario Ministry of Natural Resources maintains a database of all active pits and quarries. The database provides information regarding the registered owner/operator, location name, operation type, approval type, and maximum annual tonnage.

Government Publication Date: Up to Sep 2019

Abandoned Mine Information System:

Provincial

AMIS

The Abandoned Mines Information System contains data on known abandoned and inactive mines located on both Crown and privately held lands. The information was provided by the Ministry of Northern Development and Mines (MNDM), with the following disclaimer: "the database provided has been compiled from various sources, and the Ministry of Northern Development and Mines makes no representation and takes no responsibility that such information is accurate, current or complete". Reported information includes official mine name, status, background information, mine start/end date, primary commodity, mine features, hazards and remediation.

Government Publication Date: 1800-Oct 2018

Anderson's Waste Disposal Sites:

Private

ANDR

The information provided in this database was collected by examining various historical documents which aimed to characterize the likely position of former waste disposal sites from 1860 to present. The research initiative behind the creation of this database was to identify those sites that are missing from the Ontario MOE Waste Disposal Site Inventory, as well as to provide revisions and corrections to the positions and descriptions of sites currently listed in the MOE inventory. In addition to historic waste disposal facilities, the database also identifies certain auto wreckers and scrap yards that have been extrapolated from documentary sources. Please note that the data is not warranted to be complete, exhaustive or authoritative. The information was collected for research purposes only.

Government Publication Date: 1860s-Present

Aboveground Storage Tanks:

Provincial

AST

Historical listing of aboveground storage tanks made available by the Department of Natural Resources and Forestry. Includes tanks used to hold water or petroleum. This dataset has been retired as of September 25, 2014 and will no longer be updated.

Government Publication Date: May 31, 2014

Automobile Wrecking & Supplies:

Private

AUWR

Order No: 20200206257

This database provides an inventory of known locations that are involved in the scrap metal, automobile wrecking/recycling, and automobile parts & supplies industry. Information is provided on the company name, location and business type.

Government Publication Date: 1999-Jul 31, 2019

Borehole: Provincial BORE

A borehole is the generalized term for any narrow shaft drilled in the ground, either vertically or horizontally. The information here includes geotechnical investigations or environmental site assessments, mineral exploration, or as a pilot hole for installing piers or underground utilities. Information is from many sources such as the Ministry of Transportation (MTO) boreholes from engineering reports and projects from the 1950 to 1990's in Southern Ontario. Boreholes from the Ontario Geological Survey (OGS) including The Urban Geology Analysis Information System (UGAIS) and the York Peel Durham Toronto (YPDT) database of the Conservation Authority Moraine Coalition. This database will include fields such as location, stratigraphy, depth, elevation, year drilled, etc. For all water well data or oil and gas well data for Ontario please refer to WWIS and OOGW.

Government Publication Date: 1875-Jul 2018

Certificates of Approval:

Provincial CA

This database contains the following types of approvals: Air & Noise, Industrial Sewage, Municipal & Private Sewage, Waste Management Systems and Renewable Energy Approvals. The MOE in Ontario states that any facility that releases emissions to the atmosphere, discharges contaminants to ground or surface water, provides potable water supplies, or stores, transports or disposes of waste, must have a Certificate of Approval before it can operate lawfully. Fields include approval number, business name, address, approval date, approval type and status. This database will no longer be updated, as CofA's have been replaced by either Environmental Activity and Sector Registry (EASR) or Environmental Compliance Approval (ECA). Please refer to those individual databases for any information after Oct.31, 2011.

Government Publication Date: 1985-Oct 30, 2011*

Dry Cleaning Facilities: Federal CDRY

List of dry cleaning facilities made available by Environment and Climate Change Canada. Environment and Climate Change Canada's Tetrachloroethylene (Use in Dry Cleaning and Reporting Requirements) Regulations (SOR/2003-79) are intended to reduce releases of tetrachloroethylene to the environment from dry cleaning facilities.

Government Publication Date: Jan 2004-Dec 2017

Commercial Fuel Oil Tanks:

Provincial CFOT

Locations of commercial underground fuel oil tanks. This is not a comprehensive or complete inventory of commercial fuel tanks in the province; this listing is a copy of records of registered commercial underground fuel oil tanks obtained under Access to Public Information.

Note that the following types of tanks do not require registration: waste oil tanks in apartments, office buildings, residences, etc.; aboveground gas or diesel tanks. Records are not verified for accuracy or completeness.

Government Publication Date: Feb 28, 2017

<u>Chemical Register:</u> Private CHEM

This database includes information from both a one time study conducted in 1992 and private source and is a listing of facilities that manufacture or distribute chemicals. The production of these chemical substances may involve one or more chemical reactions and/or chemical separation processes (i.e. fractionation, solvent extraction, crystallization, etc.).

Government Publication Date: 1999-Jul 31, 2019

Compressed Natural Gas Stations:

Private CNG

Canada has a network of public access compressed natural gas (CNG) refuelling stations. These stations dispense natural gas in compressed form at 3,000 pounds per square inch (psi), the pressure which is allowed within the current Canadian codes and standards. The majority of natural gas refuelling is located at existing retail gasoline that have a separate refuelling island for natural gas. This list of stations is made available by the Canadian Natural Gas Vehicle Alliance.

Government Publication Date: Dec 2012 - Nov 2019

Inventory of Coal Gasification Plants and Coal Tar Sites:

Provincial

This inventory includes both the "Inventory of Coal Gasification Plant Waste Sites in Ontario-April 1987" and the Inventory of Industrial Sites Producing or Using Coal Tar and Related Tars in Ontario-November 1988) collected by the MOE. It identifies industrial sites that produced and continue to produce or use coal tar and other related tars. Detailed information is available and includes: facility type, size, land use, information on adjoining properties, soil condition, site operators/occupants, site description, potential environmental impacts and historic maps available. This was a one-time inventory.*

Order No: 20200206257

COAL

Government Publication Date: Apr 1987 and Nov 1988*

Compliance and Convictions:

Provincial

CONV

This database summarizes the fines and convictions handed down by the Ontario courts beginning in 1989. Companies and individuals named here have been found guilty of environmental offenses in Ontario courts of law.

Government Publication Date: 1989-Nov 2019

Certificates of Property Use:

Provincial CPU

This is a subset taken from Ontario's Environmental Registry (EBR) database. It will include all CPU's on the registry such as (EPA s. 168.6) - Certificate of Property Use.

Government Publication Date: 1994-Dec 31, 2019

Drill Hole Database:

Provincial DRL

The Ontario Drill Hole Database contains information on more than 113,000 percussion, overburden, sonic and diamond drill holes from assessment files on record with the department of Mines and Minerals. Please note that limited data is available for southern Ontario, as it was the last area to be completed. The database was created when surveys submitted to the Ministry were converted in the Assessment File Research Image Database (AFRI) project. However, the degree of accuracy (coordinates) as to the exact location of drill holes is dependent upon the source document submitted to the MNDM. Levels of accuracy used to locate holes are: centering on the mining claim; a sketch of the mining claim; a 1:50,000 map; a detailed company map; or from submitted a "Report of Work".

Government Publication Date: 1886 - Sep 2019

Environmental Activity and Sector Registry:

EASR On October 31, 2011, a smarter, faster environmental approvals system came into effect in Ontario. The EASR allows businesses to register certain activities with the ministry, rather than apply for an approval. The registry is available for common systems and processes, to which preset rules of operation can be applied. The EASR is currently available for: heating systems, standby power systems and automotive refinishing. Businesses whose

Provincial

Provincial

Federal

Federal

Provincial

FCA

FFM

FIIS

EMHE

Order No: 20200206257

Government Publication Date: Oct 2011-Jan 31, 2020

Provincial **Environmental Registry: EBR**

activities aren't subject to the EASR may apply for an ECA (Environmental Compliance Approval), Please see our ECA database.

The Environmental Registry lists proposals, decisions and exceptions regarding policies, Acts, instruments, or regulations that could significantly affect the environment. Through the Registry, thirteen provincial ministries notify the public of upcoming proposals and invite their comments. For example, if a local business is requesting a permit, license, or certificate of approval to release substances into the air or water; these are notified on the registry. Data includes: Approval for discharge into the natural environment other than water (i.e. Air) - EPA s. 9, Approval for sewage works - OWRA s. 53(1), and EPA s. 27 - Approval for a waste disposal site. For information regarding Permit to Take Water (PTTW), Certificate of Property Use (CPU) and (ORD) Orders please refer to those individual databases.

Government Publication Date: 1994-Dec 31, 2019

Environmental Compliance Approval:

On October 31, 2011, a smarter, faster environmental approvals system came into effect in Ontario. In the past, a business had to apply for multiple approvals (known as certificates of approval) for individual processes and pieces of equipment. Today, a business either registers itself, or applies for a single approval, depending on the types of activities it conducts. Businesses whose activities aren't subject to the EASR may apply for an ECA. A single ECA addresses all of a business's emissions, discharges and wastes. Separate approvals for air, noise and waste are no longer required. This database will also include Renewable Energy Approvals. For certificates of approval prior to Nov 1st, 2011, please refer to the CA database. For all Waste Disposal Sites please refer to the WDS database.

Government Publication Date: Oct 2011-Jan 31, 2020

Environmental Effects Monitoring:

The Environmental Effects Monitoring program assesses the effects of effluent from industrial or other sources on fish, fish habitat and human usage of fisheries resources. Since 1992, pulp and paper mills have been required to conduct EEM studies under the Pulp and Paper Effluent Regulations. This database provides information on the mill name, geographical location and sub-lethal toxicity data.

Government Publication Date: 1992-2007*

Private ERIS Historical Searches: **EHS**

ERIS has compiled a database of all environmental risk reports completed since March 1999. Available fields for this database include: site location, date of report, type of report, and search radius. As per all other databases, the ERIS database can be referenced on both the map and "Statistical Profile" page.

Government Publication Date: 1999-Oct 31, 2019

Environmental Issues Inventory System:

The Environmental Issues Inventory System was developed through the implementation of the Environmental Issues and Remediation Plan. This plan was established to determine the location and severity of contaminated sites on inhabited First Nation reserves, and where necessary, to remediate those that posed a risk to health and safety; and to prevent future environmental problems. The EIIS provides information on the reserve under investigation, inventory number, name of site, environmental issue, site action (Remediation, Site Assessment), and date investigation completed.

Government Publication Date: 1992-2001*

Emergency Management Historical Event:

List of locations of historical occurrences of emergency events, including those assigned to the Ministry of Natural Resources by Order-In-Council (OIC) under the Emergency Management and Civil Protection Act, as well as events where MNR provided requested emergency response assistance. Many of these events will have involved community evacuations, significant structural loss, and/or involvement of MNR emergency response staff. These events fall into one of ten (10) type categories: Dam Failure; Drought / Low Water; Erosion; Flood; Forest Fire; Soil and Bedrock Instability; Petroleum Resource Center Event, EMO Requested Assistance, Continuity of Operations Event, Other Requested Assistance. EMHE record details are reproduced by ERIS under License with the Ontario Ministry of Natural Resources © Queen's Printer for Ontario, 2017.

Government Publication Date: Dec 31, 2016

Environmental Penalty Annual Report:

Provincial **EPAR**

This database contains data from Ontario's annual environmental penalty report published by the Ministry of the Environment and Climate Change. These reports provide information on environmental penalties for land or water violations issued to companies in one of the nine industrial sectors covered by the Municipal Industrial Strategy for Abatement (MISA) regulations.

Government Publication Date: Jan 1, 2011 - Dec 31, 2018

erisinfo.com | Environmental Risk Information Services

List of Expired Fuels Safety Facilities:

Provincial

XP

List of facilities and tanks for which there was once a fuel registration. This is not a comprehensive or complete inventory of expired tanks/tank facilities in the province; this listing is a copy of previously registered tanks and facilities obtained under Access to Public Information. Includes private fuel outlets, bulk plants, fuel oil tanks, gasoline stations, marinas, propane filling stations, liquid fuel tanks, piping systems, etc; includes tanks which have been removed from the ground.

Notes: registration was not required for private fuel underground/aboveground storage tanks prior to January 1990, nor for furnace oil tanks prior to May 1, 2002; registration is not required for waste oil tanks in apartments, office buildings, residences, etc., or aboveground gas or diesel tanks. Records are not verified for accuracy or completeness.

Government Publication Date: Feb 28, 2017

Federal Convictions: Federal FCON

Environment Canada maintains a database referred to as the "Environmental Registry" that details prosecutions under the Canadian Environmental Protection Act (CEPA) and the Fisheries Act (FA). Information is provided on the company name, location, charge date, offence and penalty.

Government Publication Date: 1988-Jun 2007*

Contaminated Sites on Federal Land:

Federal

FCS

The Federal Contaminated Sites Inventory includes information on known federal contaminated sites under the custodianship of departments, agencies and consolidated Crown corporations as well as those that are being or have been investigated to determine whether they have contamination arising from past use that could pose a risk to human health or the environment. The inventory also includes non-federal contaminated sites for which the Government of Canada has accepted some or all financial responsibility. It does not include sites where contamination has been caused by, and which are under the control of, enterprise Crown corporations, private individuals, firms or other levels of government.

Government Publication Date: Jun 2000-Nov 2019

Federal Identification Registry for Storage Tank Systems (FIRSTS):

Federal

FED TANKS

A list of federally regulated Storage tanks from the Federal Identification Registry for Storage Tank Systems (FIRSTS). FIRSTS is Environment and Climate Change Canada's database of storage tank systems subject to the Storage Tank for Petroleum Products and Allied Petroleum Products Regulations. The main objective of the Regulations is to prevent soil and groundwater contamination from storage tank systems located on federal and aboriginal lands. Storage tank systems that do not have a valid identification number displayed in a readily visible location on or near the storage tank system may be refused product delivery.

Government Publication Date: May 31, 2018

Fisheries & Oceans Fuel Tanks:

Federal

FOFT

Fisheries & Oceans Canada maintains an inventory of aboveground & underground fuel storage tanks located on Fisheries & Oceans property or controlled by DFO. Our inventory provides information on the site name, location, tank owner, tank operator, facility type, storage tank location, tank contents & capacity, and date of tank installation.

Government Publication Date: 1964-Sep 2018

Fuel Storage Tank:

Provincial

FST

List of registered private and retail fuel storage tanks. This is not a comprehensive or complete inventory of private and retail fuel storage tanks in the province; this listing is a copy of registered private and retail fuel storage tanks, obtained under Access to Public Information.

Notes: registration was not required for private fuel underground/aboveground storage tanks prior to January 1990, nor for furnace oil tanks prior to May 1, 2002; registration is not required for waste oil tanks in apartments, office buildings, residences, etc., or aboveground gas or diesel tanks. Records are not verified for accuracy or completeness.

Government Publication Date: Feb 28, 2017

Fuel Storage Tank - Historic:

Provincial

FSTH

The Fuels Safety Branch of the Ontario Ministry of Consumer and Commercial Relations maintained a database of all registered private fuel storage tanks. Public records of private fuel storage tanks are only available since the registration became effective in September 1989. This information is now collected by the Technical Standards and Safety Authority.

Government Publication Date: Pre-Jan 2010*

Ontario Regulation 347 Waste Generators Summary:

Provincial

GEN

Order No: 20200206257

Regulation 347 of the Ontario EPA defines a waste generation site as any site, equipment and/or operation involved in the production, collection, handling and/or storage of regulated wastes. A generator of regulated waste is required to register the waste generation site and each waste produced, collected, handled, or stored at the site. This database contains the registration number, company name and address of registered generators including the types of hazardous wastes generated. It includes data on waste generating facilities such as: drycleaners, waste treatment and disposal facilities, machine shops, electric power distribution etc. This information is a summary of all years from 1986 including the most currently available data. Some records may contain, within the company name, the phrase "See & Use..." followed by a series of letters and numbers. This occurs when one company is amalgamated with or taken over by another registered company. The number listed as "See & Use", refers to the new ownership and the other identification number refers to the original ownership. This phrase serves as a link between the 2 companies until operations have been fully transferred.

Government Publication Date: 1986-Oct 31, 2019

Greenhouse Gas Emissions from Large Facilities:

Federal

GHG

List of greenhouse gas emissions from large facilities made available by Environment Canada. Greenhouse gas emissions in kilotonnes of carbon dioxide equivalents (kt CO2 eq).

Government Publication Date: 2013-Dec 2017

TSSA Historic Incidents:

Provincial HINC

List of historic incidences of spills and leaks of diesel, fuel oil, gasoline, natural gas, propane, and hydrogen recorded by the TSSA in their previous incident tracking system. The TSSA's Fuels Safety Program administers the Technical Standards & Safety Act 2000, providing fuel-related safety services associated with the safe transportation, storage, handling and use of fuels such as gasoline, diesel, propane, natural gas and hydrogen. Under this Act, the TSSA regulates fuel suppliers, storage facilities, transport trucks, pipelines, contractors and equipment or appliances that use fuels. Records are not verified for accuracy or completeness. This is not a comprehensive or complete inventory of historical fuel spills and leaks in the province. This listing is a copy of the data captured at one moment in time and is hence limited by the record date provided here.

Government Publication Date: 2006-June 2009*

Indian & Northern Affairs Fuel Tanks:

ederal

ΙΔFΤ

The Department of Indian & Northern Affairs Canada (INAC) maintains an inventory of aboveground & underground fuel storage tanks located on both federal and crown land. Our inventory provides information on the reserve name, location, facility type, site/facility name, tank type, material & ID number, tank contents & capacity, and date of tank installation.

Government Publication Date: 1950-Aug 2003*

Fuel Oil Spills and Leaks:

Provincial INC

Listing of spills and leaks of diesel, fuel oil, gasoline, natural gas, propane, and hydrogen reported to the Spills Action Centre (SAC). This is not a comprehensive or complete inventory of fuel-related leaks, spills, and incidents in the province; this listing in a copy of incidents reported to the SAC, obtained under Access to Public Information. Includes incidents from fuel-related hazards such as spills, fires, and explosions. Records are not verified for accuracy or completeness.

Government Publication Date: Feb 28, 2017

<u>Landfill Inventory Management Ontario:</u>

Provincial

LIMO

The Landfill Inventory Management Ontario (LIMO) database is updated every year, as the ministry compiles new and updated information. The inventory will include small and large landfills. Additionally, each year the ministry will request operators of the larger landfills complete a landfill data collection form that will be used to update LIMO and will include the following information from the previous operating year. This will include additional information such as estimated amount of total waste received, landfill capacity, estimated total remaining landfill capacity, fill rates, engineering designs, reporting and monitoring details, size of location, service area, approved waste types, leachate of site treatment, contaminant attenuation zone and more. The small landfills will include information such as site owner, site location and certificate of approval # and status.

Government Publication Date: Feb 28, 2019

<u>Canadian Mine Locations:</u>

Private MINE

This information is collected from the Canadian & American Mines Handbook. The Mines database is a national database that provides over 290 listings on mines (listed as public companies) dealing primarily with precious metals and hard rocks. Listed are mines that are currently in operation, closed, suspended, or are still being developed (advanced projects). Their locations are provided as geographic coordinates (x, y and/or longitude, latitude). As of 2002, data pertaining to Canadian smelters and refineries has been appended to this database.

Government Publication Date: 1998-2009*

Mineral Occurrences:

Provincial MNR

In the early 70's, the Ministry of Northern Development and Mines created an inventory of approximately 19,000 mineral occurrences in Ontario, in regard to metallic and industrial minerals, as well as some information on building stones and aggregate deposits. Please note that the "Horizontal Positional Accuracy" is approximately +/- 200 m. Many reference elements for each record were derived from field sketches using pace or chain/tape measurements against claim posts or topographic features in the area. The primary limiting factor for the level of positional accuracy is the scale of the source material. The testing of horizontal accuracy of the source materials was accomplished by comparing the plan metric (X and Y) coordinates of that point with the coordinates of the same point as defined from a source of higher accuracy.

Government Publication Date: 1846-Jan 2019

National Analysis of Trends in Emergencies System (NATES):

Federal

NATE

Order No: 20200206257

In 1974 Environment Canada established the National Analysis of Trends in Emergencies System (NATES) database, for the voluntary reporting of significant spill incidents. The data was to be used to assist in directing the work of the emergencies program. NATES ran from 1974 to 1994. Extensive information is available within this database including company names, place where the spill occurred, date of spill, cause, reason and source of spill, damage incurred, and amount, concentration, and volume of materials released.

Government Publication Date: 1974-1994*

Non-Compliance Reports:

Provincial NCPL

The Ministry of the Environment provides information about non-compliant discharges of contaminants to air and water that exceed legal allowable limits, from regulated industrial and municipal facilities. A reported non-compliance failure may be in regard to a Control Order, Certificate of Approval, Sectoral Regulation or specific regulation/act.

Government Publication Date: Dec 31, 2018

National Defense & Canadian Forces Fuel Tanks:

Federal

NDFT

The Department of National Defense and the Canadian Forces maintains an inventory of all aboveground & underground fuel storage tanks located on DND lands. Our inventory provides information on the base name, location, tank type & capacity, tank contents, tank class, date of tank installation, date tank last used, and status of tank as of May 2001. This database will no longer be updated due to the new National Security protocols which have prohibited any release of this database.

Government Publication Date: Up to May 2001*

National Defense & Canadian Forces Spills:

Federal

NDSP

The Department of National Defense and the Canadian Forces maintains an inventory of spills to land and water. All spill sites have been classified under the "Transportation of Dangerous Goods Act - 1992". Our inventory provides information on the facility name, location, spill ID #, spill date, type of spill, as well as the quantity of substance spilled & recovered.

Government Publication Date: Mar 1999-Apr 2018

National Defence & Canadian Forces Waste Disposal Sites:

Federal

NDWD

The Department of National Defence and the Canadian Forces maintains an inventory of waste disposal sites located on DND lands. Where available, our inventory provides information on the base name, location, type of waste received, area of site, depth of site, year site opened/closed and status.

Government Publication Date: 2001-Apr 2007*

National Energy Board Pipeline Incidents:

Federal

NEBI

Locations of pipeline incidents from 2008 to present, made available by the Canada Energy Regulator (CER) - previously the National Energy Board (NEB). Includes incidents reported under the Onshore Pipeline Regulations and the Processing Plant Regulations related to pipelines under federal jurisdiction, does not include incident data related to pipelines under provincial or territorial jurisdiction.

Government Publication Date: 2008-Dec 31, 2019

National Energy Board Wells:

Federal

NEBP

The NEBW database contains information on onshore & offshore oil and gas wells that are outside provincial jurisdiction(s) and are thereby regulated by the National Energy Board. Data is provided regarding the operator, well name, well ID No./UWI, status, classification, well depth, spud and release date

Government Publication Date: 1920-Feb 2003*

National Environmental Emergencies System (NEES):

Federal

NEES

In 2000, the Emergencies program implemented NEES, a reporting system for spills of hazardous substances. For the most part, this system only captured data from the Atlantic Provinces, some from Quebec and Ontario and a portion from British Columbia. Data for Alberta, Saskatchewan, Manitoba and the Territories was not captured. However, NEES is also a repository for previous Environment Canada spill datasets. NEES is composed of the historic datasets 'or Trends' which dates from approximately 1974 to present. NEES Trends is a compilation of historic databases, which were merged and includes data from NATES (National Analysis of Trends in Emergencies System), ARTS (Atlantic Regional Trends System), and NEES. In 2001, the Emergencies Program determined that variations in reporting regimes and requirements between federal and provincial agencies made national spill reporting and trend analysis difficult to achieve. As a consequence, the department has focused efforts on capturing data on spills of substances which fall under its legislative authority only (CEPA and FA). As such, the NEES database will be decommissioned in December 2004.

Government Publication Date: 1974-2003*

National PCB Inventory:

ederal

NPCB

Environment Canada's National PCB inventory includes information on in-use PCB containing equipment in Canada including federal, provincial and private facilities. Federal out-of-service PCB containing equipment and PCB waste owned by the federal government or by federally regulated industries such as airlines, railway companies, broadcasting companies, telephone and telecommunications companies, pipeline companies, etc. are also listed. Although it is not Environment Canada's mandate to collect data on non-federal PCB waste, the National PCB inventory includes some information on provincial and private PCB waste and storage sites. Some addresses provided may be Head Office addresses and are not necessarily the location of where the waste is being used or stored.

Government Publication Date: 1988-2008*

National Pollutant Release Inventory:

Federal

NPRI

Order No: 20200206257

Environment Canada has defined the National Pollutant Release Inventory ("NPRI") as a federal government initiative designed to collect comprehensive national data regarding releases to air, water, or land, and waste transfers for recycling for more than 300 listed substances.

Government Publication Date: 1993-May 2017

Oil and Gas Wells:

The Nickle's Energy Group (publisher of the Daily Oil Bulletin) collects information on drilling activity including operator and well statistics. The well information database includes name, location, class, status and depth. The main Nickle's database is updated on a daily basis, however, this database is updated on a monthly basis. More information is available at www.nickles.com.

Government Publication Date: 1988-Aug 31, 2019

Ontario Oil and Gas Wells:

Provincial OOGW

In 1998, the MNR handed over to the Ontario Oil, Gas and Salt Resources Corporation, the responsibility of maintaining a database of oil and gas wells drilled in Ontario. The OGSR Library has over 20,000+ wells in their database. Information available for all wells in the ERIS database include well owner/operator, location, permit issue date, and well cap date, license No., status, depth and the primary target (rock unit) of the well being drilled. All geology/stratigraphy table information, plus all water table information is also provide for each well record.

Government Publication Date: 1800-Jun 2019

Inventory of PCB Storage Sites:

Provincial

OPCB

The Ontario Ministry of Environment, Waste Management Branch, maintains an inventory of PCB storage sites within the province. Ontario Regulation 11/82 (Waste Management - PCB) and Regulation 347 (Generator Waste Management) under the Ontario EPA requires the registration of inactive PCB storage equipment and/or disposal sites of PCB waste with the Ontario Ministry of Environment. This database contains information on: 1) waste quantities; 2) major and minor sites storing liquid or solid waste; and 3) a waste storage inventory.

Government Publication Date: 1987-Oct 2004; 2012-Dec 2013

Orders:

Provincial ORD

This is a subset taken from Ontario's Environmental Registry (EBR) database. It will include all Orders on the registry such as (EPA s. 17) - Order for remedial work, (EPA s. 18) - Order for preventative measures, (EPA s. 43) - Order for removal of waste and restoration of site, (EPA s. 44) - Order for conformity with Act for waste disposal sites, (EPA s. 136) - Order for performance of environmental measures.

Government Publication Date: 1994-Dec 31, 2019

<u>Canadian Pulp and Paper:</u> Private PAP

This information is part of the Pulp and Paper Canada Directory. The Directory provides a comprehensive listing of the locations of pulp and paper mills and the products that they produce.

Government Publication Date: 1999, 2002, 2004, 2005, 2009-2014

Parks Canada Fuel Storage Tanks:

Federal

PCFT

Canadian Heritage maintains an inventory of known fuel storage tanks operated by Parks Canada, in both National Parks and at National Historic Sites. The database details information on site name, location, tank install/removal date, capacity, fuel type, facility type, tank design and owner/operator.

Government Publication Date: 1920-Jan 2005*

Pesticide Register: Provincial PES

The Ontario Ministry of the Environment and Climate Change maintains a database of licensed operators and vendors of registered pesticides.

Government Publication Date: 1988-Jan 2020

Provincial PINC Provincial PINC

List of pipeline incidents (strikes, leaks, spills). This is not a comprehensive or complete inventory of pipeline incidents in the province; this listing in an historical copy of records previously obtained under Access to Public Information. Records are not verified for accuracy or completeness.

Government Publication Date: Feb 28, 2017

Private and Retail Fuel Storage Tanks:

Provincial

PRT

Order No: 20200206257

The Fuels Safety Branch of the Ontario Ministry of Consumer and Commercial Relations maintained a database of all registered private fuel storage tanks and licensed retail fuel outlets. This database includes an inventory of locations that have gasoline, oil, waste oil, natural gas and/or propane storage tanks on their property. The MCCR no longer collects this information. This information is now collected by the Technical Standards and Safety Authority (TSSA).

Government Publication Date: 1989-1996*

Permit to Take Water: Provincial PTTW

This is a subset taken from Ontario's Environmental Registry (EBR) database. It will include all PTTW's on the registry such as OWRA s. 34 - Permit to take water

Government Publication Date: 1994-Dec 31, 2019

Ontario Regulation 347 Waste Receivers Summary:

Provincial

Part V of the Ontario Environmental Protection Act ("EPA") regulates the disposal of regulated waste through an operating waste management system or a waste disposal site operated or used pursuant to the terms and conditions of a Certificate of Approval or a Provisional Certificate of Approval. Regulation 347 of the Ontario EPA defines a waste receiving site as any site or facility to which waste is transferred by a waste carrier. A receiver of regulated waste is required to register the waste receiving facility. This database represents registered receivers of regulated wastes, identified by registration number, company name and address, and includes receivers of waste such as: landfills, incinerators, transfer stations, PCB storage sites, sludge farms and water pollution control plants. This information is a summary of all years from 1986 including the most currently available data.

Government Publication Date: 1986-2016

Provincial Record of Site Condition: **RSC**

The Record of Site Condition (RSC) is part of the Ministry of the Environment's Brownfields Environmental Site Registry. Protection from environmental cleanup orders for property owners is contingent upon documentation known as a record of site condition (RSC) being filed in the Environmental Site Registry. In order to file an RSC, the property must have been properly assessed and shown to meet the soil, sediment and groundwater standards appropriate for the use (such as residential) proposed to take place on the property. The Record of Site Condition Regulation (O. Reg. 153/04) details requirements related to site assessment and clean up.

RSCs filed after July 1, 2011 will also be included as part of the new (O.Reg. 511/09).

Government Publication Date: 1997-Sept 2001, Oct 2004-Nov 2019

Private Retail Fuel Storage Tanks: **RST**

This database includes an inventory of retail fuel outlet locations (including marinas) that have on their property gasoline, oil, waste oil, natural gas and / or propane storage tanks.

Government Publication Date: 1999-Jul 31, 2019

Scott's Manufacturing Directory:

Private

SCT

Scott's Directories is a data bank containing information on over 200,000 manufacturers across Canada. Even though Scott's listings are voluntary, it is the most comprehensive database of Canadian manufacturers available. Information concerning a company's address, plant size, and main products are included in this database.

Government Publication Date: 1992-Mar 2011*

Ontario Spills: Provincial SPL

This database identifies information such as location (approximate), type and quantity of contaminant, date of spill, environmental impact, cause, nature of impact, etc. Information from 1988-2002 was part of the ORIS (Occurrence Reporting Information System). The SAC (Spills Action Centre) handles all spills reported in Ontario. Regulations for spills in Ontario are part of the MOE's Environmental Protection Act, Part X.

Government Publication Date: 1988-Jun 2019

Wastewater Discharger Registration Database:

Provincial

SRDS

Information under this heading is combination of the following 2 programs. The Municipal/Industrial Strategy for Abatement (MISA) division of the Ontario Ministry of Environment maintained a database of all direct dischargers of toxic pollutants within nine sectors including: Electric Power Generation; Mining; Petroleum Refining; Organic Chemicals; Inorganic Chemicals; Pulp & Paper; Metal Casting; Iron & Steel; and Quarries. All sampling information is now collected and stored within the Sample Result Data Store (SRDS).

Government Publication Date: 1990-Dec 31, 2017

Anderson's Storage Tanks: Private **TANK**

The information provided in this database was collected by examining various historical documents, which identified the location of former storage tanks, containing substances such as fuel, water, gas, oil, and other various types of miscellaneous products. Information is available in regard to business operating at tank site, tank location, permit & installation type, no. of tanks installed & configuration and tank capacity. Data contained within this database pertains only to the city of Toronto and is not warranted to be complete, exhaustive or authoritative. The information was collected for research purposes only.

Government Publication Date: 1915-1953*

Transport Canada Fuel Storage Tanks:

Federal

TCFT

Order No: 20200206257

List of fuel storage tanks currently or previously owned or operated by Transport Canada. This inventory also includes tanks on The Pickering Lands, which refers to 7,530 hectares (18,600 acres) of land in Pickering, Markham, and Uxbridge owned by the Government of Canada since 1972; properties on this land has been leased by the government since 1975, and falls under the Site Management Policy of Transport Canada, but is administered by Public Works and Government Services Canada. This inventory provides information on the site name, location, tank age, capacity and fuel type.

Government Publication Date: 1970-Aug 2018

Variances for Abandonment of Underground Storage Tanks:

Provincial

VAR

Listing of variances granted for storage tank abandonment. This is not a comprehensive or complete inventory of tank abandonment variances in the province; this listing is a copy of tank abandonment variance records previously obtained under Access to Public Information. In Ontario, registered underground storage tanks must be removed within two years of disuse; if removal of a tank is not feasible, an application may be sought for a variance from this code requirement.

Records are not verified for accuracy or completeness.

Government Publication Date: Feb 28, 2017

Waste Disposal Sites - MOE CA Inventory:

Provincial

WDS

The Ontario Ministry of Environment, Waste Management Branch, maintains an inventory of known open (active or inactive) and closed disposal sites in the Province of Ontario. Active sites maintain a Certificate of Approval, are approved to receive and are receiving waste. Inactive sites maintain Certificate(s) of Approval but are not receiving waste. Closed sites are not receiving waste. The data contained within this database was compiled from the MOE's Certificate of Approval database. Locations of these sites may be cross-referenced to the Anderson database described under ERIS's Private Source Database section, by the CA number. All new Environmental Compliance Approvals handed out after Oct 31, 2011 for Waste Disposal Sites will still be found in this database.

Government Publication Date: Oct 2011-Jan 31, 2020

Waste Disposal Sites - MOE 1991 Historical Approval Inventory:

Provincial

WDSH

In June 1991, the Ontario Ministry of Environment, Waste Management Branch, published the "June 1991 Waste Disposal Site Inventory", of all known active and closed waste disposal sites as of October 30st, 1990. For each "active" site as of October 31st 1990, information is provided on site location, site/CA number, waste type, site status and site classification. For each "closed" site as of October 31st 1990, information is provided on site location, site/CA number, closure date and site classification. Locations of these sites may be cross-referenced to the Anderson database described under ERIS's Private Source Database section, by the CA number.

Government Publication Date: Up to Oct 1990*

Water Well Information System:

Provincial

WWIS

Order No: 20200206257

This database describes locations and characteristics of water wells found within Ontario in accordance with Regulation 903. It includes such information as coordinates, construction date, well depth, primary and secondary use, pump rate, static water level, well status, etc. Also included are detailed stratigraphy information, approximate depth to bedrock and the approximate depth to the water table.

Government Publication Date: Feb 28, 2019

Definitions

<u>Database Descriptions:</u> This section provides a detailed explanation for each database including: source, information available, time coverage, and acronyms used. They are listed in alphabetic order.

<u>Detail Report</u>: This is the section of the report which provides the most detail for each individual record. Records are summarized by location, starting with the project property followed by records in closest proximity.

<u>Distance:</u> The distance value is the distance between plotted points, not necessarily the distance between the sites' boundaries. All values are an approximation.

Direction: The direction value is the compass direction of the site in respect to the project property and/or center point of the report.

<u>Elevation:</u> The elevation value is taken from the location at which the records for the site address have been plotted. All values are an approximation. Source: Google Elevation API.

Executive Summary: This portion of the report is divided into 3 sections:

'Report Summary'- Displays a chart indicating how many records fall on the project property and, within the report search radii.

'Site Report Summary'-Project Property'- This section lists all the records which fall on the project property. For more details, see the 'Detail Report' section.

'Site Report Summary-Surrounding Properties'- This section summarizes all records on adjacent properties, listing them in order of proximity from the project property. For more details, see the 'Detail Report' section.

<u>Map Key:</u> The map key number is assigned according to closest proximity from the project property. Map Key numbers always start at #1. The project property will always have a map key of '1' if records are available. If there is a number in brackets beside the main number, this will indicate the number of records on that specific property. If there is no number in brackets, there is only one record for that property.

The symbol and colour used indicates 'elevation': the red inverted triangle will dictate 'ERIS Sites with Lower Elevation', the yellow triangle will dictate 'ERIS Sites with Higher Elevation' and the orange square will dictate 'ERIS Sites with Same Elevation.'

<u>Unplottables:</u> These are records that could not be mapped due to various reasons, including limited geographic information. These records may or may not be in your study area, and are included as reference.

Order No: 20200206257





Project Property: Highway 50 Drainage Improvements

Highway 50

Bolton ON

Project No: 28262

Requested By: Thurber Engineering Ltd-Toronto

Order No: 20200206257

Date Completed: February 12, 2020

Decade	Year	Image Scale	Source
1920	Not Available		
1930	Not Available		
1940	1946	20000	NAPL
1940	1946	20000	NAPL
1950	1954	10000	Hunting Survey Corporation Limited
1960	1960	25000	NAPL
1970	1974	25000	NAPL
1980	1985	40000	NAPL
1990	1995	10000	York Region
2000	2005	10000	York Region
2010	2015	13000	DigitalGlobe

Aerial Maps included in this report are produced by the sources list above and are to be used for research purposes including a phase I report. Maps are not to be resold as commercial property. No warranty of Accuracy or Liability for ERIS: The information contained in this report has been produced by ERIS Information Inc.(in the US) and ERIS Information Limited Partnership (in Canada), both doing business and ERIS Information Limited Partnership (in Canada), both doing business as 'ERIS', using Topographic Maps produced by the USGS. This maps contained does not purport to be and does not constitute a guarantee of the accuracy of the information contained herein. Although ERIS has endeavored to present you with information that is accurate, ERIS disclaims, any and all liability for any errors, omissions, or inaccuracies in such information and data, whether attributable to inadvertence, negligence or otherwise, and for any consequences arising therefrom. Liability on the part of ERIS is limited to the monetary value paid for this report.

Environmental Risk Information Services



Year: 1946 Source: NAPL Map Scale: 1: 13411

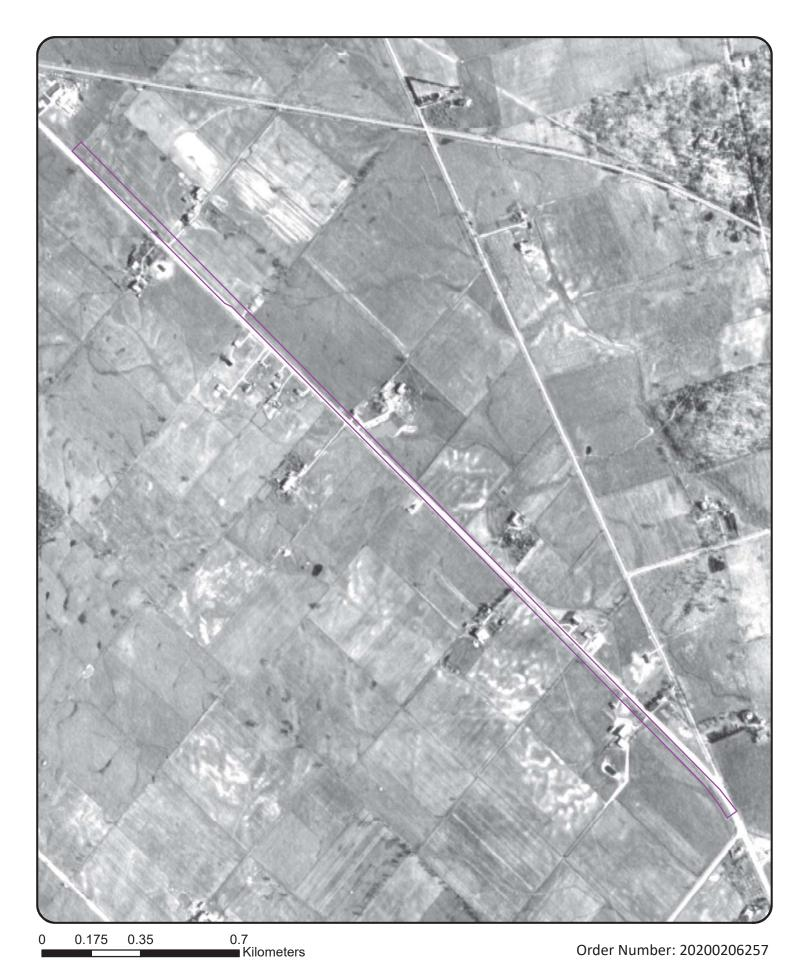




Source: Hunting Survey Corporation Limited

Map Scale: 1: 13416





Year: 1960 Source: NAPL Map Scale: 1: 13416





Year: 1974 Source: NAPL Map Scale: 1: 13416





Year: 1985 Source: NAPL Map Scale: 1: 13416





Source: York Region Map Scale: 1: 13416





Source: York Region Map Scale: 1: 13416





Source: DigitalGlobe Map Scale: 1: 13416







Photo 1: Highway 50 facing north at Healey Road intersection. The road raises several meters for a bridge structure over a CP Rail line below. Grass / vegetated ditches are visible on both sides of the road.



Photo 2: Highway 50 facing south at Healey Road intersection. Overhead hydro wires and associated transformers are visible. Commercial buildings exist at the south west quadrant of the intersection.



Photo 3: Active Green + Ross auto service garage located at 15 Healey Road.



Photo 4: Bolton Tire Sales Inc auto service garage located at 770 Hardwick Road. Pole mounted hydro transformers are visible in the photo.



Photo 5: 780 Hardwick Road, historically used as a metal fabrication and manufacturing building and housed a wholesaler / distributor of industrial machinery and chemicals.



Photo 6: Viper Precision located at 760 Hardwick Road. The company was listed as a machine shop and a waste generator of oil skimmings and sludges.



Photo 7: Cooper rental located at 750 Hardwick Road. Machinery, generators, compressors and fuel receptor storage cabinets were observed outside of the building.



Photo 8: Lithoweb located at 730 Hardwick Road is a printing shop with trucking terminals located at the rear of the building.



Photo 9: CP Owned Rail lines crossing beneath Highway 50, located at the northern portion of the Phase I Study Area.



Photo 10: Maratek was located at 64 Healey Road. Maratek was listed as a waste disposal site, and waste generator. Waste disposal trucks are visible loading into the building.



Photo 11: The Home Depot was located at 12760 Highway 50. Machinery, trucks, stockpiles of treated wood and cementitious stone were visible at the property. The Home Depot was listed as a waste generator and was listed as having a back-up diesel generator at the location. The diesel generator was not observed during the site visit.



Photo 12: Home Hardware was located at 12833 Highway 50 at the north limit of the Site. A large propane storage tank was visible at the south west corner of the building, along with the storage of other unknown gas cylinders. Large stockpiles of treated lumber were visible at the rear of the store which neighbors the CP Rail corridor.



Photo 13: Monterra Lumber Mills Limited was located at 12833 Highway 50 at the north limit of the Site. Large stockpiles of treated lumber were visible to the north and east of the building. Wood product manufacturing was evident.



Photo 14: A commercial building located at 12788 Highway 50. Multiple commercial and retail strip malls were located along properties adjacent to the Site. Typically, the buildings appeared to be restaurants, banks, or retail stores. Large piles of snow and sand were visible in most commercial building parking lots indicating that snow removal and salting operations likely occurred through the winter season.



Photo 15: National Iron Works was located at 10 McEwan Drive. The property has been historically used as an automotive shop, manufacturing space for electronic components, metal fabrication, spraying of paints and coatings for automotive applications and has housed several waste generators.



Photo 16: Fastenal and the National Marine Manufacturers Association of Canada were located at 14 McEwan Drive along with several other commercial and industrial companies. Fastenal lists abrasives, metalworking and chemicals, lubricants and coolants at the facility.



Photo 17: A Canadian Tire Gas Station was located at 59 McEwan Drive. Several fuel storage tanks were reported at this location. A large propane storage and re-fill tank was observed in the south west quadrant of the property. A car wash also operated at the location.



Photo 18: Several autobody and automotive garages were observed at 12621 Highway 50, located south of the Canadian Tire Gas Station. Companies observed to be operating at this location include Speedy Glass, Bargain Tire and Auto, German Fine Cars, Batteries Experts and Fine Detailers.



Photo 19: A Canadian Tire store with associated automotive garage was observed at 99 McEwan Drive. A large green pad transformer was observed in the south west quadrant of the property. A fenced enclosure was observed to the west of the automotive center with visible 205 L drums and oil containers being stored.



Photo 20: CSV Holding Corp. was observed at 68 Commercial Road. Propane and fuel storage tanks were observed within the yard as well as multiple waste disposal bins with construction wastes. Several large pieces of construction machinery were observed on the property as well as many commercial trucks. A servicing garage is also shown in the photo.



Photo 21: Armstrong Propane Limited was observed at 50 Commercial Road. This location appears to be at or past the limits of the Study Area and was not noted on the City Directory or Database Search. Multiple above ground fuel storage tanks were observed along with multiple commercial tanker trucks.



Photo 22: Bolton Community Recycling Centre was located at 109 Industrial Road. This facility included a hazardous waste depot and large waste receptacles for garbage and recycling. Evolve Lifestyle was also observed to be located at the facility, which produces printing and screening for clothing marketing materials.



Photo 23: A drainage ditch located at the intersection of Industrial Road and Highway 50 at the north east corner of the intersection. The drainage ditch meanders from properties to the north east past the highly industrial areas (Armstrong fuels and hazardous waste depot) towards the Site. A spill was also reported at this location which impacted the drainage ditch.



Photo 24: A car dealership and automotive garage located at 12525 Highway 50. The neighboring property to the north 12543 Highway contains an autobody repair shop and vehicle fluid change shop. Both properties are located adjacent to the Site.



Photo 25: An Esso gas station is located at 12476 Highway 50 at the north west corner of the Highway 50 and George Bolton Parkway intersection.



Photo 26: Princess Auto was located at 8865 George Bolton Parkway. Princess auto was listed as a waste generator of multiple parameters. Master Mechanics was located in the adjoining building to the south with multiple garage doors and vehicle lifts for automotive repairs.



Photo 27: An Oil Changers automotive garage was located at 8895 George Bolton Parkway. The business is located adjacent to the Site.



Photo 28: Rafat General Contracting was located at 8850 George Bolton Parkway. Commercial trucks and machinery were stored along the perimeter of the building to the north, east and west. Several fuel transportation trucks were noted as well as fuel storage trailers.



Photo 29: Pactiv Canada Inc. was located at 70 Pillsworth Road. The building appeared to be a commercial trucking terminal and warehouse.



Photo 30: A large commercial warehouse and trucking terminal was observed at 86 Pillsworth Road. At the south of the building in the central region a large pad transformer and possible generator were observed.



Photo 31: A corrugated steel culvert was observed at the entrance to 12275 Highway 50, where an RV sales and servicing center was located. The drainage ditch shown flows to the south on the east side of Highway 50.



Photo 32: Highway 50 at Parr Boulevard facing to the north. Several car dealerships and service centers are visible and located on the west side of Highway 50 adjacent to the Site.



Photo 33: Enterprise Rent-a-Car was located at 12393 Highway 50. The property was historically used as a gas station and auto repair garage.



Photo 34: A Shell Gas Station was located at 12182 Highway 50. Several fuel storage tanks were reported for the property. The gas station is located adjacent to the Site.



Photo 35: While completing reconnaissance at the Shell Gas Station, two drums were noted at the north east corner of the property adjacent to the fuel storage tanks and the Site. The drums appear to be filled with a dyed fuel. It was also noted that a small pump was inserted into an observation well around the fuel storage tanks and was discharging water directly into a neighboring catch basin in the parking lot. The drums, pump and discharge water are visible in the photo.



Photo 36: A commercial trucking yard was located at 11339 Albion Vaughan Road. Diesel storage tanks were observed on the property and advertisements for lubrications and truck servicing were noted. A large number of commercial trucks, trailers and containers were observed on the site.



Photo 37: National Helicopters was located at 11339 Albion Vaughan Road. Two fuel storage tanks were observed on the property as well as fuel transfer trucks. Signs for helicopter servicing and garage doors were noted at the location.



Photo 38: Toyota and Hyundai car dealerships and servicing centers were located at 12050 and 12080 Albion Vaughan Road. Automotive repairs and parking and storage of many vehicles were noted. The properties are adjacent to the southern portion of the Site.